

WESTMINSTER COLORADO

#### AGENDA PLANNING COMMISSION PRE-MEETING

#### Tuesday, February 14, 2023 A light dinner for Commissioners and staff will be served from 5:45-6:10 p.m. in the kitchen off City Council Chambers

#### Pre-Meeting Begins at 6:30 p.m. Council Chambers Board Room Main Level, City Hall

#### ITEM NO. 1: Items for Planning Commission Discussion

- a. Concept Plan Review for City Council Study Session on March 6, 2023
- b. Planning Commission Meeting Protocols Updates

#### ITEM NO. 2: Upcoming Planning Commission Meeting Agenda Items

February 28, 2023 Rezoning, PDP and ODP for Huron Farm, PDP and ODP for Tri-State (Acadia Behavioral Health Hospital), and Annexations for City owned properties

#### ITEM NO. 3: Items on This Evening's Agenda

- a. Election of Chair and Vice-Chair
- b. Public Hearing and Recommendation on the revised 2040 Comprehensive Plan

Prepared by: Andrew Spurgin, Principal Planner



WESTMINSTER

Tuesday, February 14, 2023, at 7:00 p.m.

#### PLANNING COMMISSION MEETING AGENDA

- 1. ROLL CALL
- 2. CONSIDERATION OF PREVIOUS MEETING MINUTES Meeting Minutes of November 8, 2022
- 3. CONSIDERATION OF NEW BUSINESS a. Election of Chair and Vice-Chair for Planning Commission
  - b. Public Hearing and Recommendation on the revised 2040 Comprehensive Plan

Prepared by: Andrew Spurgin, Principal Planner

- 4. OLD BUSINESS
- 5. MISCELLANEOUS BUSINESS
- 6. ADJOURNMENT

#### PLEASE NOTE

The following are the procedures used by the Planning Commission for in-person meetings. For virtual participation guidelines please visit www.cityofwestminster.us/pc

- 1. Staff will present agenda items. The Developer may present after Staff.
- 2. Those in attendance who favor the proposed development may address the Commission, followed by those who do not favor the proposed development. The Chair may impose time limits on speakers. **PLEASE SIGN THE SHEET IN THE FRONT OF THE COUNCIL CHAMBERS WHEN YOU SPEAK.**
- 3. All questions shall be addressed to the Chair of the Planning Commission. The Chair will call on Staff to address questions at the end of the hearing. Planning Commission reserves the right to question anyone at any time during the Public Hearing.
- 4. The Commission is charged with the review of Comprehensive Plan Amendments, Rezonings, Preliminary Development Plans, Amended Preliminary Development Plans, Official Development Plans, Amended Official Development Plans, Preliminary Plats and Amended Preliminary Plats that are not approved administratively by the City Manager.
- 5. There are two different procedures involved in the review of applications for development plan approval and the procedure depends on the type of plan under consideration:
  - a. After review and a public hearing, the Planning Commission may recommend approval of an application, approval subject to specified conditions, or denial of an application. The Planning Commission is **not** the final authority on these applications. The City Council is the final decision maker.
  - b. On applications for Official Development Plans and Amended Official Development Plans, the Planning Commission **does** make the final decision, unless the decision of the Planning Commission is appealed to the City Council within 10 days of the Planning Commission decision by a "party-in-interest," as described in Section 11-5-13(B.1) of the Westminster Municipal Code. If a decision of the Planning Commission is properly appealed to the City Council, the City Council will schedule the item for consideration at one of their upcoming meetings and, after holding a public hearing, make a final decision on the application.

If you need further information regarding this process, or any other matter related to the City's development review process, please contact the City Planning Division at 303-658-2092.

**NOTE:** Persons needing an accommodation, such as an interpreter for another language, or who have an impairment that requires accommodation, must notify the Planning Aide no later than noon on the Thursday prior to the scheduled Planning Commission hearing to allow adequate time to discuss arrangements. Please

call 303-658-2092/TTY711 or State Relay or email <u>jbaden@cityofwestminster.us</u> to make a reasonable accommodation request.



CITY OF WESTMINSTER PLANNING COMMISSION Meeting Minutes November 8, 2022-DRAFT

1. ROLL CALL

The regular meeting was called to order at 7:00 pm by Chair Jim Boschert. Present were Commissioners David Carpenter, Tracy Colling and Chennou Xiong. Excused from attendance were Vice-Chair Joe McConnell, Commissioners David Tomecek, Lawrence Dunn, and Rick Mayo. Not excused from attendance was Commissioner Elisa Torrez. Also present: Staff members, John McConnell, Interim Planning Manager, Patrick Caldwell Senior Planner, Greg Graham, Deputy City Attorney, Mark Barons, Code Compliance Coordinator, Hilarie Watters, Construction Inspector and Jennifer Baden, Associate Planner. Virtually attending were Amy Johnson, Senior Planner and Mike Jones, Building Inspection Supervisor. With the roll called, Chair Boschert stated that the alternate would be voting.

#### **CONSIDERATION OF MINUTES**

Meeting Minutes from October 11, 2022.

Commissioner Carpenter made a motion to accept the minutes from the October 11, 2022, Planning Commission meeting. Commissioner Xiong seconded the motion. The minutes were unanimously accepted (4-0).

#### 2. CONSIDERATION OF NEW BUSINESS AND PUBLIC HEARINGS

3a) Public Hearing and Action on a Request for Variance from the 20-foot Minimum Rear Setback to Allow a 19-foot Encroach in the R-A Zone District at 7201 Bryant St

Patrick Caldwell, Senior Planner, entered into the record the agenda memorandum, attachments, and public notice affidavit of publication from the *Westminster Window* on November 27, 2022. Mr. Caldwell narrated a PowerPoint presentation for the proposal to:

- a. Hold a public hearing.
- b. Recommend that the Planning Commission deny the Request by Maria Posada for a Variance from the 20-foot Minimum Rear Setback Requirement in the R-A Zone District for a Structure at 7201 Bryant Street. Such a Denial would require that both the recent addition and the connection between the original house and garage be removed and restored to make the detached garage an accessory structure.

The applicant, Maria Posada, was present and spoke to the Planning Commission.

Chair Boschert opened the floor for discussion and questions from the Commissioners to the Staff and to the applicant.

Commissioner Carpenter asked staff how the City assisted the applicant to try to resolve these issues. Mr. Caldwell responded that he sent the applicant a detailed email with instructions regarding the public hearing which she followed completely.

Commissioner Carpenter asked staff to confirm that the original garage was there prior to the applicant's purchase of the property. Mr. Caldwell confirmed that this is what the City believes due to photographic evidence and the City assumes the curb cut for the two-car garage was also there at the time of the purchase. Commissioner Carpenter asked staff to confirm that if the variance is approved, part of the approval would be a formal property survey done. Mr. Caldwell confirmed that a property survey would be required if approved.

Commissioner Colling asked staff about the permitting process. Mr. Caldwell stated that the City does not have any record of any building permits or fees paid for the new garage addition. Commissioner Colling asked staff why the garage that backs to 72<sup>nd</sup> Avenue was never discovered by the City. Mr. Caldwell stated years ago this type of garage backing to a residential street was not monitored so it was not discovered until recently. Mr. McConnell added that conditions changed since the 1950's when the house was built and the garage could have originally been facing 72<sup>nd</sup> but at a greater distance and these are the types of things the City cannot confirm, but it is safe to assume a great deal of change over time has happened. Commissioner Colling asked if adding the second garage makes backing out of 72<sup>nd</sup> more or less dangerous. Mr. McConnell stated the distance is the same. Commissioner Colling asked if the building was built over a utility easement, was there a safety issue with this. Mr. Caldwell stated this is the City's assumption, but Xcel Energy did not provide specific information on what utility is contained in the easement. Mr. Caldwell stated that if a building permit had been applied for, this would have been discovered at this time and confirmed that the utility easement affects the entire subdivision (41 lots).

Commissioner Xiong asked staff if there was a possibility of a loop. Mr. Caldwell responded that the lot in question is not big enough. Commissioner Xiong asked staff if the City is aware of any traffic incidents at this residence. Mr. Caldwell stated he is not aware of any. Commissioner Xiong asked Mr. McConnell if it would be possible to obtain the information tonight and Mr. McConnell responded no. Commissioner Xiong asked staff if there was a photo in the PowerPoint presentation that was not included in the packet that was posted online. Staff responded that yes, it is possible.

Commissioner Xiong asked the applicant to confirm their understanding of liabilities of any damage to utility lines. The applicant responded yes; she is aware of her liability.

Commissioner Xiong asked if the damage to the fence shown on page 44 of the packet, was caused by the garage construction. Mr. Caldwell stated he does not know as the photo was provided by a homeowner. Mr. McConnell and Mr. Caldwell explained the orientation of the photo and what is shown but could not provide details on damage.

The applicant stated that the fence belongs to the applicant and when the applicant purchased the house, a neighbor had the area fenced off. The applicant stated that when the neighboring property was sold, the new property owner began using that fenced area that is on the applicant's property, so the applicant removed the fenced area.

Chair Boschert opened the public hearing at 7:56 pm.

Public testimony heard was not in support of the approval of the variance.

Chair Boschert closed the public hearing at 8:01 pm.

Chair Boschert offered staff and applicant an opportunity for rebuttal. The applicant offered apologies to the City as well as the neighbor for any inconveniences these issues have caused. The applicant wanted to clarify that the fence belongs to the applicant.

Vice-Chair Colling motioned that the Planning Commission deny the variance request for the garage additions to encroach into the 20-foot rear setback for primary structures. Commissioner Carpenter seconded the motion.

Commissioner Carpenter stated he will oppose the motion he seconded because he believes the original garage predates the applicant's purchase of the property. He stated he is torn about the other garage because it is dangerous to build that close to a power line and if Xcel needed access to the property, it would cause damage to the garage. He also stated that he sympathizes with the applicant over the theft of their property. Commissioner Xiong stated he is also conflicted with the motion. He stated that he is sorry the applicant's property was damaged and ultimately stolen. He also stated that he is concerned about the new addition and the liability that the applicant is assuming if Xcel Energy needs to do work on the easement.

Commissioner Colling stated that she lends her sympathy to the applicant over the theft of their property and hope there is another solution to protect her property. She also stated a big concern for her is the risk of an accident over the backing out onto 72<sup>nd</sup> Avenue. She stated she has a hard time granting a variance given the work was done without a permit.

Chair Boschert asked staff if this motion passes does the applicant have to remove both structures. Mr. McConnell stated that the motions provided give options.

Commissioner Colling made a motion to rescind her previous motion. Commissioner Carpenter seconded the motion.

Commissioner Xiong asked Commissioner Colling if a traffic study was provided would that alleviate her concerns for the backing onto 72<sup>nd</sup> Ave. Commissioner Colling says she does not feel a traffic study would eliminate her concerns because a traffic study only looks back in time.

Commissioner Carpenter stated he believes that the additional concrete in the driveway provides some safety for backing. He also stated that the aerial on page 31/32 show a lot of outbuildings that encroach into the easement. Staff responded that there are encroachments into the easement but none of the structures are habitable and likely pre-date the building of the second garage.

Chair Boschert noted that the other encroachments that are noted affects 41 other homes and the garage, and the concrete must also be removed so that the easement can be accessed. Staff responded that flatwork could encroach into easements.

Commissioner Xiong asked the applicant if they understood the discussion over encroachments, easements and what her liability is. The applicant responded that she is confused about the removal of the first and second garage because the first garage was already there when the applicant purchased the property. The applicant stated she purchased the home in 2001 and she should not be responsible for the traffic flow on 72<sup>nd</sup>.

Mr. McConnell clarified for the applicant that after the applicant purchased the house, based on the imagery obtained from Google, the pitched roof added to the connection between the original house and the detached garage that was not there when the applicant purchased the property, the imagery showed the roof as being flat and then a pitch roof was added in the years after the applicant purchased the house. The City does not have a record of permitting this work and thus no inspection was done so the work needs to be inspected for safety issues. Thus, the condition of approval is that the work that was done without a permit after the applicant purchased the house needs to be permitted and inspected. The applicant confirmed that she understands.

Commissioner Colling motioned that the Planning Commission deny the most recent garage addition which encroaches into the rear setback for primary structures and approve only the encroachment of the original garage and connection to the original house with the condition that the earlier connection be brought into compliance with building and safety code requirements as stated in the first alternative of the agenda memo.

The applicant stated she has a permit for the roof pitch. Mr. McConnell acknowledged that the City has a record of a permit being applied for, but the work was never inspected and the permit was never closed out. He went on to say that the City is asking the applicant, as the

property owner, to follow through with the inspections of the work and complete the permit process.

Commissioner Xiong seconded the motion.

Mr. McConnell clarified in regard to the flat roof that there was a failed inspection notice on October 15, 2009 that stated that the existing flat roof section is over habitable space being used as a bedroom. There is no record of the original construction of this flat roofed area. Building Inspector Frank Schaul met with the owner and looked at the existing construction. Problems were discovered with the framing of the roof, in that the ceiling joists were connected to the house rafter tails on one side and are also over-spanned. Chief Building Official, Dave Horras, would require the flat roof framing to be redone to provide proper load transfer and adequate span, then tapered insulation and roof membrane installed, and a reinspection. The inspection notice continues with on May 25, 2010, and expiration notice was sent to the property owner stating that this permit has not passed final inspection(s) and is about to expire. If the City does not receive a response to this notice within 15 days, your permit will be removed from our active database and placed in the archive file as an unapproved project.

The motion passed unanimously (4-0).

3b) Adoption of Planning Commission Bylaws

Commissioner Carpenter moved that the Planning Commission approve the Bylaws. Commissioner Colling seconded the motion.

The motion passed unanimously (4-0).

4. ADJOURNMENT

The meeting was adjourned at 9:02 p.m.

THE WESTMINSTER PLANNING COMMISSION

James Boschert, Chairperson

A full recording of the meeting has been posted on The City of Westminster website. <u>www.cityofwestminster.us/pc</u>



#### Agenda Memorandum

#### Planning Commission Meeting February 14, 2022



#### Strategic Priority 1: Preparedness and Resilience

Build a system of intentional support for residents, businesses and the environment that mitigates risks and proactively seeks out ways to ensure the community not only endures, but thrives.



#### **Strategic Priority 2: Proactive Public Safety**

Enhance public safety to emphasize both prevention and enforcement, engage the community through education and outreach and provide the resources necessary to ensure safety and well-being throughout Westminster.



#### Strategic Priority 3: Shared Sense of Community Foster equitable opportunities that help residents feel at home au

Foster equitable opportunities that help residents feel at home and connected in their community and empowered to live their best lives.

ê₽ ₽
---------

#### Strategic Priority 4: Quality of Life

Ensure that Westminster offers a diverse range of amenities and activities for residents, businesses and visitors that honor the city's history and support the arts, parks, recreation, open spaces, and libraries.



#### Strategic Priority 5: Robust Infrastructure

Provide safe and equitable access to core services and amenities by safeguarding, maintaining and improving the city's water, wastewater, stormwater, mobility and roadway systems.

SUBJECT: Revised 2040 Comprehensive Plan Public Hearing and Recommendation

PREPARED BY: Andrew Spurgin, AICP; Principal Planner

#### **RECOMMENDED ACTION:**

- 1. Hold a public hearing.
- 2. Recommend City Council approve an ordinance adopting the 2040 Comprehensive Plan. This recommendation is based on a finding that the 2040 Plan meets the criteria established in Section 11-3-2 of the Westminster Municipal Code.

#### SUMMARY STATEMENT:

• The 2040 Comprehensive Plan (2040 Plan) updates the existing Comprehensive Plan adopted in 2013 and results from a coordinated community engagement effort that

included the Parks, Recreation and Libraries Plan (PRL Plan); Sustainability Plan; Transportation & Mobility Plan (TMP); and Water Supply Plan.

- The Planning Commission considered a prior version of the 2040 Plan on September 14, 2021, and recommended approval in a 5-2 vote. Subsequently, on October 11, 2021, the City Council considered, but on a 3-3 vote did not approve the 2040 Plan.
- Since inauguration of the current City Council in November 2021, a series of discussions have occurred to rework the 2040 Plan, as well has holding additional workshops on water supply, to inform a revised 2040 Plan that provides greater opportunities for employment development, reduces opportunities for higher-density multi-family development, reduces anticipated water demand, and expands on policy areas of concern to City Council including water and financial sustainability, all contained within a slimmer and more concise document.
- Staff recommendation for approval of the revised 2040 Plan is in accordance with the criteria established in Section 11-3-2 of the Westminster Municipal Code (W.M.C.) that focus on the appropriateness of plan goals, community engagement and incorporation of comments from across the City organization and external referral agency partners.

#### FISCAL IMPACT:

\$0 in expenditures.

#### SOURCE OF FUNDS:

Not applicable.

#### POLICY ISSUE(S):

Should the Planning Commission recommend to City Council to approve an ordinance to adopt the 2040 Comprehensive Plan?

#### ALTERNATIVE(S):

- Pursuant to Section 11-3-2(A) of the W.M.C., the Planning Commission may choose to consider separate sections of the Plan at different hearings. Staff recommends considering the Plan all at one time due to the interrelatedness of Plan content as described below in the Background Information section.
- The Planning Commission could recommend modifications to the 2040 Plan for City Council to consider including, but not limited to, those identified below in the section titled "Property Specific Requests." Such modifications would need to be clearly identified during the Planning Commission meeting and supported by a majority of the Commission's voting members. Examples of modifications include recommending changes to a goal or policy with revised language or recommending a land use type on a particular property that differs from the staff recommendation.

 The Planning Commission could choose to not recommend Plan adoption, thus favoring to leave the existing 2013 Comprehensive Plan in place. The existing Plan is noteworthy for reconciling different considerations such as transportation, parks, utilities, and public safety into one document and shifting from maximum flexibility to more focused land uses at key locations. The existing 2013 Plan, however, is less responsive to the City's changing needs in areas such as housing, economic and financial sustainability, neighborhood services and public health. Furthermore, the 2040 Plan has been developed in tandem with the Sustainability Plan, TMP and Water Supply Plan; thus, organizational alignment in policies would not be achieved by continuing to use the existing 2013 Plan.

#### **BACKGROUND INFORMATION:**

The purpose of this agenda memo is to provide background information regarding the development of 2040 Plan, the shift in direction proposed with the revised 2040 Plan, and the approval criteria in W.M.C. 11-3-2. In support of the criteria of approval, some content in this agenda memo reemphasizes information previously provided to the Planning Commission.

An executive summary is provided as Attachment 1 to illustrate the organization of the 2040 Plan document and how the four Plan Cornerstones of Thriving City, Healthy Places, Great Neighborhoods, and Managed Growth influence overall content. The revised 2040 Plan is included in Attachment 2, and a summary of key changes is described within this memo.

The 2040 Plan responds to challenges facing the community, identifies solutions, and provides guidance on planning-related decisions. The goal and policy framework of the 2040 Plan is housed in Chapters 2 through 7, with each tied to common themes for symmetry with the Sustainability Plan, see Attachment 3. Goals are broad statements to help realize the four Plan Cornerstones. Policies define subcomponents of each goal with more specific recommendations to achieve the goals.

#### Plan Process

Community engagement was critical to development of the 2040 Plan and is summarized in Attachment 4. Community engagement consisted of larger community events, focused meetings, stakeholder interviews, outreach to targeted audiences, online activities, text polling, and publicity through a variety of communication avenues.

The 2040 Plan was being prepared for presentation to City Council in spring 2020. With the onset of the COVID-19 pandemic and the need to prioritize immediate needs, the planning process was slowed, which provided the opportunity to revisit content to ensure the long-term nature of the document, changing employment patterns, and considering the needs of future residents relative to healthy living including access to recreational and human services. The first public hearings on the proposed Uplands development also occurred in 2020, and concerned residents understandably confused the 2040 Plan with the entitlements requested by Uplands that fall under the existing 2013 Comprehensive Plan.

Also in 2020, the City's Vision Statement changed. Removal of the "Next Urban Center" from the City's Vision Statement is embodied in both the Comprehensive and Sustainability Plans with a new emphasis on supporting existing neighborhoods, preservation of housing stock, recommendations to enhance sustainability programs and human services, and a reduced focus on new development. Dialogue with the City Council since November 2021 has built upon the earlier community engagement to rework the 2040 Plan for alignment with the City's revised

Vision Statement and input from City Council on critical topics such as a housing, employment, and water supply.

The Sustainability Plan, TMP, and Water Supply Plan are complete. It is sensible for the 2040 Plan to precede the PRL Plan as the anticipated location and amount of residential development inform the placement, acquisition, and programming of parks, recreation, and library services as well trail connections and access to other community services offered by the Department. Residential development is how the City obtains Public Land Dedication (PLD) and receives Park Development Fees; hence, developing a PRL Plan without knowing the amount of residential development may result in a flawed plan. Proposed 2040 Plan content relative to public health, wellness, and the need for policies in areas such as support for local food production and access to healthy foods will also inform future discussions regarding the PRL Plan.

#### Revised 2040 Plan

As a result of dialogue with the City Council since November 2021, revisions have been made to the proposed 2040 Plan, as compared to the prior version of the 2040 Plan that the Planning Commission recommended for adoption in September 2021. These updates primarily encompass land uses, housing, and economic development strategies and a commitment to reducing water demand caused by new development. The City Council also identified a desire for a focused document that is more concise and easier to read and interpret. The February 14 presentation to the Planning Commission will also demonstrate the water supply tool used to inform the development of the lower-water-using proposal with the revised 2040 Plan.

The general direction of the revised 2040 Plan supports opportunities for employment development by both ensuring sufficient lands are available for such uses but also by ensuring the provisions of the 2040 Plan are supportive of emerging industry trends including research and development (R&D), life sciences, biotech and similar land uses that are in demand in the region. Adjustments to land uses on vacant, developable land also curtailed higher density residential formats and mixed-use development. A breakdown of the proposed land uses on vacant, developable land is shown below:

Vacant Developable Lands					
Land Use	Prior Proposal	Revised Proposal			
Employment/Office	42%	50%			
Commercial	14%	15%			
Public/Quasi-Public	7%	11%			
Open Space	1%	1%			
Total Area for Non-Residential Uses	64%	77%			
Residential Estate/Residential Low	5%	10%			
Residential Medium/Mixed-Use Neighborhood	13%	7%			
Multi-Family	0%	0%			
Mixed-Use Activity Ctr/Specific Plan	18%	6%			
Total Area for Residential or Mixed-Uses	36%	23%			

To complement the change in vision for vacant, developable land, the revised 2040 Plan also proposes changes to previously developed locations where redevelopment and/or infill development could occur. The existing 2013 Plan designated many commercial sites as mixed-use to allow such sites to evolve and change with the market and future demographics. The mixed-use designations could allow for higher density multi-family development at locations that residents may not expect, such as what occurred recently at Brookhill and the Promenade. In further dialogue with the City Council, there was an interest in being more strategic with

redevelopment and infill to ensure vision alignment and thrift of limited water resources. A few previously designated Mixed-Use sites are retained in the revised 2040 Plan due to vested entitlements approved by prior City Councils. As the vesting periods of these prior entitlements expire, and if no development plans have been submitted, then Comprehensive Plan Amendments may be initiated to revise the land use designations in line with the revised 2040 Plan.

The land use changes resulting from recent City Council discussions are applied to 27 different locations throughout the City, consisting of over 475 acres of land and an associated reduction in projected water demand of 507 acre-feet using the median values for the "business as usual" water assumptions, see Attachment 5. Noteworthy changes include allowances for 77 additional acres of employment development and removing the potential for multi-family development at 19 different locations consisting of 387 acres. Land use changes from the prior 2021 draft that are maintained with the revised 2023 draft also result in 106 acre-feet of reduced water demand, which, combined with the revised 2040 Plan's reduction of 507 acre-feet, results in a savings of 613 acre-feet. There are few opportunities for additional land use changes that could result in significant additional water demand reductions given the built-out nature of the City, with only 2.5 percent of the City's land area vacant and not already subject to a development application.

The resulting distribution of land uses, on a citywide scale, is shown in Attachment 6. Open space, parks and golf courses constitute the greatest amount of land area, at 40%. This is followed by low-density residential uses constituting 29% of the land area. Mixed-Use Activity Center and Specific Plan are the greatest densities, and these comprise the smallest land area at just 2%. This pattern of land use ensures the continued commitment to integrating green spaces with suburban development patterns.

In addition to the land use changes described above, a text change is proposed for the Mixed-Use Activity Center designation to limit maximum density to 36 units per acre, which otherwise has unlimited density and contributes to this designation being the highest expected water use, see Attachment 7. The unlimited density results in challenges to effectively anticipate future water demand and infrastructure, while also creating unrealistic expectations for development potential without accounting for municipal requirements such as PLD, parking, stormwater management and infrastructure limitations. This change would limit the potential for density higher than 36 units per acre at any location other than where a Specific Plan is in place, which is currently only Downtown Westminster and Westminster Station.

The policy content of the 2040 Plan is further revised ensure alignment between the land use element and other statements within the document, and new policy content has been added relative to urban design, corridor planning, schools, commercial and retail revitalization, planning for municipal facilities, water supply, and right of way management. These additions complement 2040 Plan policies carried over from the prior draft that support a range of considerations related to the physical planning and development of the City over the next 20 years. Additional language also emphasizes that the 2040 Plan is a "living document" that will be monitored, revisited regularly, and can be amended as future needs and opportunities arise.

Finally, discussions with the City Council identified a desire to reduce the overall length of the document and improve its readability. The document is organized around different topical chapters and had included background narrative of existing conditions and known challenges for the 2040 Plan to address, followed by a series of goals and policies that inform administration and implementation of the 2040 Plan. Most of the background narrative and challenges have been removed from the document into a separate standalone document titled

Existing Conditions and Planning Issues, see Attachment 8, resulting in a reduction in length of the 2040 Plan by over 50 percent, from 318 to 154 pages. This also provided the opportunity to remove content that was potentially distracting or not directly related to the goals and policies of the 2040 Plan. Additional formatting changes further improve the appearance, accessibility, and readability of the document and its graphics. A glossary of terms is provided in Appendix B to further facilitate interpretation of the 2040 Plan.

#### Effect of Plan Adoption

The 2040 Plan's Chapter 9, Plan Administration, identifies how the Plan is administered upon adoption. Of consequence is a requirement of W.M.C. Section 11-3-2 requiring mandatory compliance for new development applications. This supports a thoughtful and deliberate development pattern as well as alignment with considerations made for companion plans such as the TMP and Water Supply Plan relative to resources and infrastructure. This differs from most municipalities in the area whose Comprehensive Plans are more advisory in nature without mandatory compliance. This also creates a system where Comprehensive Plan Amendments will occur, since the 2040 Plan cannot be disregarded when considering a development proposal.

The revised 2040 Plan for consideration by the Planning Commission reduces the number of locations allowing higher density multi-family formats and increases locations commercial and employment development. While some commercial locations may have merit for future mixed-use redevelopment, removing these from the 2040 Plan afford the Planning Commission and the City Council the opportunity to review these sites case by case to ensure vision alignment, an evaluation of water supply impacts, and further engagement with surrounding neighborhoods to ensure redevelopment is sensitive to existing suburban contexts.

Based on property owner representative comments, staff believes it is important to emphasize that adoption of the 2040 Plan does not change the zoning on any property nor does it authorize any development. At such time that development is proposed, a valid Preliminary Development Plan (PDP) and Official Development Plan (ODP) will be required, which function as the zoning entitlement documents for a particular property. Land use changes on a PDP can only be approved through separate Planning Commission and City Council action. Pursuant to Resolution #27 dated August 8, 2022, only City Council can approve multi-family ODPs, further providing the opportunity for resident input and an understanding of project impacts. The parallel Unified Development Code process will identify updates to zoning, design standards and development requirements to support the change in direction with the 2040 Plan and will be presented to the City Council separately. The Water Supply Plan does not rely upon any future code changes to achieve the conclusions previously presented to City Council.

Separate from the 2040 Plan document is an *Implementation Action Plan* to ensure actionable items are planned to complement the goals and policies of the 2040 Plan, see Attachment 9. Due to the frequency of updates to the *Implementation Action Plan* based on budgets, workplan priorities, staff capacity, and external variables, the implementation document will be maintained by City staff outside of the 2040 Plan. Any implementation activities with funding requirements will be subject to future municipal budget appropriations. Chapter 9 of the 2040 Plan includes the following statement, "There is no specific financial commitment for implementation of the Plan but will be regularly consulted as a guide for decision making."

The 2040 Plan will be regularly monitored to include a biennial report to assess plan progress and report on the 32 quantitative plan indicators established in Chapter 9. The report will be informed by the biennial community survey results and support future budgeting decisions. By having a regular reporting process, the City Council and the public will have the benefit of an assessment of plan progress, monitoring of important trends such as water usage, and identification of where

adjustments may be needed. Facilitating an implementation program and establishing a reporting process are noteworthy changes from the existing 2013 Plan and will help ensure the enduring relevance of the 2040 Plan in future years.

#### Criteria of Approval

W.M.C. Section 11-3-2(B) provides criteria for adopting the Comprehensive Plan, see Attachment 11. Staff's overall analysis finds the 2040 Plan is in conformance with the criteria. The first four criteria relate plan contents:

1. The Plan identifies goals that are consistent with adopted City policies, plans and regulations.

Development of the 2040 Plan started with an inventory and review of 48 different plans from throughout the City organization. Following this baseline analysis, the 2040 Plan developed as part of a coordinated process to support development of five citywide plans and new development regulations. The 2040 Plan is cognizant of the City's vision statement, as revised in 2022, and expands upon the concepts of the Strategic Plan through five topical chapters described earlier in this agenda memo. Chapter 9, Section 9.7 (page 121) further describes the relationship of the 2040 Plan with other City plans and external partner plans.

2. The Plan is appropriate for future consultation and reference by the City Council, departments, boards and commissions.

As a long-range plan, the 2040 Plan identifies goals and policies responsive to changing demographics and development trends and anticipates changing technologies. Five topic areas organize the proposed goals and policies. The interdisciplinary nature of the 2040 Plan, and its coordination with other municipal planning efforts, makes it suitable for future consultation and reference by the City Council, City departments, and City boards and commissions. The Implementation Action Plan and biennial reporting process will ensure the 2040 Plan remains relevant and will identify where amendments may be needed.

3. Comments and recommendations from pertinent City departments and referral agencies have been considered.

The language within the 2040 Plan is a direct result of input from staff of the City Attorney's Office and City Manager's Office and the Departments of Community Development, Economic Development, Finance, Fire, General Services, Parks, Recreation and Libraries, Police, and Public Works and Utilities. The prior draft incorporated changes identified by Westminster Public Schools, City of Thornton, Rocky Mountain Metropolitan Airport, City of Arvada, Growing Home, (former) Tri-County Health, and the Colorado Department of Transportation (CDOT). The revised draft includes additional input from City Departments and additional comments received from Adams 12 Five Star Schools and CDOT resulting from recirculation of the 2040 Plan in December 2022.

4. Issues raised by stakeholders that are outside of the City's jurisdiction have been identified.

The Plan's organization is closely tied to municipal operations, but Chapters 2 through 7 all identify areas where partnerships from outside the City will be necessary to support the Plan. Chapter 9, Plan Administration, identifies the need for partnerships with other governmental entities, nonprofits, businesses, and Westminster residents. Examples include partnerships with school districts, counties, non-City utilities, and other governmental and non-governmental entities. Consultation with these external partners will help inform development of the biennial report.

The second three criteria of W.M.C. 11-3-2(B) relate to the planning process:

1. The public was afforded opportunities to participate in the development of the Plan.

A coordinated community engagement program, as described in Attachment 4, was critical to its development. This included a presence at nine large public events such as Movies in the Park and Harvest Festival, 12 additional community meetings, six online activities, 32 stakeholder interviews, and communication to raise awareness of the 2040 Plan through City Edition/Westy Connection, The Weekly/The Westy, the former Westminster Forward newsletter, displays at the City's library and recreation facilities, announcements on the City's social media platforms, and over 20,000 website views. Targeted outreach included Latino Festival, a meeting with the Hmong community, the Mayor's Youth Advisory Panel, a presentation to the Save the Farm organization, notification to all registered Homeowner Associations in Westminster, the Westminster Chamber of Commerce, and the Homebuilders Association of Greater Denver. Spanish translation services were available at community meetings, online surveys were available in Spanish and a Hmong interpreter accompanied staff to the Westminster Garden. During the COVID-19 pandemic, a meetingin-a-box tool was available for interested residents to offer input. Individual comments received are included in Attachment 10. Additional Study Sessions were held with the City Council to update and refine the 2040 Plan in 2022.

2. Appropriate municipal departments and referral agencies have reviewed the Plan.

The 2040 Plan results from input from the City Attorney's Office and City Manager's Office and the Departments of Community Development, Economic Development, Finance, Fire, General Services, Parks, Recreation and Libraries, Police, and Public Works and Utilities.

Referral agencies were provided the 2040 Plan for review and comment. Notified agencies include Adams County, Adams 12 Five Star schools, Apex Parks & Recreation District, City of Arvada, City/County of Broomfield, CenturyLink, CDOT, Comcast, Crestview Water, City of Federal Heights, Growing Home, Hyland Hills Parks & Recreation District, Jefferson County, City of Northglenn, Rocky Mountain Metropolitan Airport, Regional Transportation District, City of Thornton, Tri-County Health, Westminster Public Schools, Jefferson County Public Schools, Xcel Energy, Denver Regional Council of Governments, Mile High Connects, Commuting Solutions, and Smart Commute North. Responses were received from Adams 12 Five Star schools, City of Arvada, City/County of Broomfield, CDOT, Jefferson County, Rocky Mountain Metropolitan Airport, City of Thornton, Tri-County Health, Westminster Public Schools, Tri-County Health, Westminster North. Responses were received from Adams 12 Five Star schools, City of Arvada, City/County of Broomfield, CDOT, Jefferson County, Rocky Mountain Metropolitan Airport, City of Thornton, Tri-County Health, Westminster Public Schools, and Smart Commute North.

With development of a revised 2040 Plan, referral agencies were offered an additional opportunity in December 2022 to comment, through which staff received additional responses from Adams 12 Five Star schools and CDOT resulting in updates to the proposed policies in the 2040 Plan.

3. The Planning Commission has properly considered the Plan.

The February 14, 2022, Planning Commission hearing was duly noticed in accordance with W.M.C. Section 11-3-2(A). The agenda and accompanying materials were posted in accordance with municipal policies. Attachment 11 incorporates the review criteria from W.M.C. 11-3-2(B) to facilitate review by the Planning Commission.

#### Property Specific Requests

Many property owners and potential developers are impacted by the changes to land uses resulted in the revised 2040 Plan proposal. Some of these owners and developers, or their

representatives, have proposed alternatives to support their intended developments with modification and/or reduced scales, see Attachment 12. It is cautioned that a specific development plan is not under review for any of these locations. For this reason, any land use changes made by means of the 2040 Plan may not result in a specific project that may be identified in these supporting materials. If a site-specific development plan is desired, it is suggested to direct the requestor to submit an individual Comprehensive Plan Amendment in lieu of establishing a specific land use through the citywide Comprehensive Plan. This would allow a PDP to be brought as a companion to better define land uses, evaluate project impacts, and allow for participation from surrounding residents in the decision making for these sites.

#### Summary of Staff Recommendation

The revised 2040 Plan results from extensive and meaningful input to ensure vision alignment while responding to trends and challenges impactful to Westminster. As a consensus document resulting from a variety of points of input, the final draft may be imperfect to some readers, but represents the City's documentation of general points of consensus and limitations of land use law when creating a vision document anticipating the City's needs over the next twenty years. Staff's recommendation to approve an ordinance adopting the Plan is based on the criteria set forth in W.M.C. Section 11-3-2(B) and that the public good is advanced by Plan goals and policies complementary with the City's Vision.

#### STRATEGIC PLAN:

The 2040 Plan complements the City's Vision for a city of safe, well-maintained neighborhoods and destinations with a vibrant, diverse economy, rich and resilient environment, and a strong sense of community and belonging and meets all 2022 Strategic Priorities. Preparedness and Resilience is supported by promotion of resilience in economic vitality, natural resources, and great neighborhoods. Proactive Public Safety is supported by input from the Fire and Police Departments, including the Emergency Management Coordinator, by correlating decisions about the physical development of the City with public safety considerations and known hazards. Shared Sense of Community is demonstrated through concepts supporting great neighborhoods, housing opportunities and content regarding public health and human services. Quality of Life is promoted through protection of 40 percent of the City's land area for parks, open space and golf courses and goals to support arts, parks, culture, open spaces, and libraries in the Health and Wellness chapter of the 2040 Plan. Robust Infrastructure is supported by a realistic land use element that can be supported by the City's water, wastewater, stormwater, mobility, and roadway systems, as well as the additional discussion in the 2040 Plan about proactive planning to fund and replace municipal infrastructure.

Respectfully submitted,

- me com

John McConnell, AICP Interim Planning Manager

Attachments:

- 1. Executive Summary
- 2. 2040 Comprehensive Plan, dated January 2023
- 3. Sustainability Plan crosswalk
- 4. Summary of community engagement

- 5. Summary of land use changes
- 6. Land use distribution
- 7. Water demand by land use type
- 8. Existing Conditions & Planning Challenges report
- 9. Implementation Action Plan
- 10. Comments received
- 11. Criteria of approval
- 12. Requested alternatives



# CITY OF WESTMINSTER

The Comprehensive Plan (Plan) is an official policy document of the City of Westminster. It establishes a consistent statement of the city's plans and policies for future development, and is meant to be a living document that is updated over time to respond to changing conditions and the evolving needs of the community. All parts of the Plan, in conjunction with partner plans, work together towards the realization of the city's vision for the future.

### WESTMINSTER VISION

Westminster is a city of beautiful, safe, well-maintained neighborhoods and destinations with a vibrant, diverse economy, rich and resilient environment, and a strong sense of community and belonging. We are a thriving community of safe neighborhoods and beautiful open space that is sustainable and inclusive.

## **PLAN CORNERSTONES**

Four guiding principles serve as the aspirational platform for the goals and policies of this Plan.

**THRIVING CITY:** Westminster has a strong identity that values being bold, innovative, and different. We promote diversity and inclusiveness, and celebrate cultural and artistic expression. Westminster cultivates a diverse, healthy, and resilient economy with an emphasis on financial sustainability, leveraging the city's role in the region and adapting to changing trends and technologies.

**HEALTHY PLACES:** Westminster embraces the outdoors through a comprehensive, integrated parks and open space system. Westminster strives to be one of the most sustainable, safe, and healthy cities in America.

**GREAT NEIGHBORHOODS:** Westminster has a strong sense of local pride in our well-designed and attractive neighborhoods. Westminster is a leader in affordable housing, providing a balanced mix of housing opportunities for a range of incomes, age groups, and lifestyle choices.

**MANAGED GROWTH:** Westminster is a mature city that will continue to evolve and thrive through targeted infill and redevelopment opportunities. Westminster supports an inclusive and comprehensive multimodal transportation network that provides safe and well-connected transportation and mobility choices to connect people to local and regional destinations. Westminster responsibly manages water and natural resources, prioritizing environmental stewardship and understanding feasibility of infrastructure and resource availability.

### **CROSS-CUTTING TOPICS**

Through the planning process, five additional topics were identified that impact each of the Comprehensive Plan themes. These cross-cutting topics are integrated within each theme chapter.

#### EDUCATION

The city is committed to equitable access to education by supporting literacy, community engagement and empowerment, and public outreach and education.



#### EQUITY, DIVERSITY, AND INCLUSION

As part of the Welcoming America's Welcoming Cities and Counties Initiative, the city strives to be more than merely diverse—it strives for equity and inclusion.

#### HEALTH

To support the community's health, safety, and wellbeing, this Plan emphasizes the relationship between the built environment and public health, with intentional design practices and land use planning.

#### RESILIENCE

Westminster strives to maintain its fiscal resilience despite the low points in economic cycles, and pro-actively plans for natural hazards.

#### SAFETY

Working to ensure a safe and secure living and working environment is a city priority, as is reflected in the partnerships with the municipal police and fire departments, as well as Westminster's built environment.

#### CLIMATE



With the desire to be an environmentally responsible city, Westminster strives to reduce greenhouse gas (GHG) emissions and the impacts of climate change.

#### PLAN PURPOSE AND ORGANIZATION

The Comprehensive Plan builds on key concepts from the prior Comprehensive Plan with updated goals and policies relative to housing, proactively addressing changing demographics and employment trends, and supporting existing neighborhoods.

**Chapter 1: Introduction & Vision** includes the purpose and overall planning context for the Plan, as well as the guiding principles that provide the framework for the goals and policies in the following chapters.

**Chapter 2: Utilities & Resources** outlines policies to support the sustainability and resiliency of existing and future neighborhoods with the provision and availability of city utilities, infrastructure systems and public service. Functional plans that supplement these policies include the Sustainability Plan, Water Efficiency Plan, and Water Supply Plan.

**Chapter 3: Land Use & Development** provides direction for a balanced mix of land uses, sustainable design, development standards and regional collaboration. This chapter includes high-level direction for this element, with more detailed standards for development included with Code Forward.

**Chapter 4: Transportation, Mobility & Connections** includes direction for all modes of travel in the city, ensuring that vehicle, bicycle, pedestrian, and transit movement is balanced and coordinated. This chapter includes high-level direction for this element, with more detailed goals, actions, and policies included within the city's Transportation & Mobility Plan.

**Chapter 5: Health, Wellness & Community Services** outlines the framework for provision, creation, and maintenance of parks, open space, recreation and library facilities, and arts and culture in the city. This chapter also identifies needs associated with schools, health and human services, and public safety. Chapter 5 includes high-level direction for this element, with more detailed goals and policies included within the Parks, Recreation & Libraries Plan.

**Chapter 6: Economic & Financial Resilience** establishes high-level economic goals and introduces financial policies to promote economic health, opportunity and diversity in the community that are necessary to generate the revenue to maintain a stable fiscal base at the municipal level, ensuring long-term financial sustainability.

**Chapter 7: Housing & Neighborhoods** supplements policies in the Sustainability Plan relative to neighborhood services and addressing housing needs with additional context on city identity and heritage.

**Chapter 8: Community Places** provides a planning framework for key areas in the city, and references specific area plans that include more specific goals and policies to guide future planning and development in these areas.

**Chapter 9: Plan Compliance & Implementation** delineates the applicability, administration and toolkit of city programs that are interrelated with the Comprehensive Plan.

For more information on the Draft Plan and to provide comments, please visit the city's website. If you have questions about the Comprehensive Plan, please email planning@cityofwestminster.us



1 Anniholde

S LEW A

1. 4. 1. A.M. 2. 1

111

## CITY OF WESTMINSTER COMPREHENSIVE PLAN

(1) they and

· hereit

**FEBRUARY 2023** 

## ACKNOWLEDGEMENTS

#### **CITY COUNCIL**

Nancy McNally, Mayor David DeMott, Mayor Pro Tem Bruce Baker Lindsey Emmons Obi Ezeadi Sarah Nurmela Rich Seymour

#### PLANNING COMMISSION

James Boschert, Chairperson Joe McConnell, Vice-Chair David Carpenter Tracy Colling Lawrence Dunn Rick Mayo David Tomecek Elisa Torrez (Alternate) Chennou Xiong (Alternate)

#### **CITY STAFF**

Mark Freitag, City Manager Barbara Opie, Deputy City Manager Jody Andrews, Deputy City Manager Larry Dorr, Deputy City Manager Dave Downing, Community Development Director John McConnell, AICP, Interim Planning Manager Andrew Spurgin, AICP, Project Manager Sean McCartney, City Urban Designer Sarah Borgers, Public Works and Utilities

#### **PROJECT CONSULTANTS**

Logan Simpson Felsburg, Holt & Ullevig (FHU) Root Policy Research Gruen Gruen + Associates TischlerBise

#### **Contributing Staff**

Stephanie Ashmann, Community Development Jennifer Baden, Community Development Debra Baskett, Community Development Drew Beckwith, Public Works and Utilities Erik Birk, Fire Department Jamie Boelstler, Community Development John Burke, Economic Development Patrick Caldwell, Community Development Dave Frankel, City Attorney Dave German, Community Development Andrew Hawthorne, Community Development Dave Horras, Community Development Amy Johnson, Community Development Jacob Kasza, Community Development Fred Kellam, City Manager's Office Lindsey Kimball, Economic Development Heath Klein, Community Development Bob Krugmire, Public Works and Utilities Nathan Lawrence, Community Development Andy Le, City Manager's Office Dave Lester, Police Department Chris Lindsey, City Manager's Office Dave Loseman, Community Development Kristen May, Parks, Recreation and Libraries Anjelica McMahon, General Services Logan Morley, Community Development Greg Moser, Emergency Management Coordinator Rich Neumann, Parks, Recreation and Libraries Tom Ochtera, General Services Aric Otzelberger, Community Development Seth Plas, Community Development Paul Schmiechen, City Manager's Office Kate Skarbek, Parks, Recreation and Libraries Sarah Stehr, Community Development Molly Tayer, Economic Development Stephanie Troller, Economic Development John Vann, Parks, Recreation and Libraries Josh Vaughn, Community Development Sherri Young, Finance Department

## **TABLE OF CONTENTS**

	1.0	INTRODUCTION AND VISION.	1
		<ul> <li>1.1 Purpose of the Comprehensive Plan</li> <li>1.2 A Community–Driven Plan</li> <li>1.3 Vision &amp; Plan Cornerstones</li> <li>1.4 Plan Themes &amp; Cross-Cutting Topics</li> <li>1.5 How to Use This Plan</li> </ul>	3 4 8 12
	2.0		
Ī		2.1 Goals & Policies	17
	3.0	LAND USE AND DEVELOPMENT	35
		3.1 Neighborhood Unit	
		3.2 Land Use Framework	
		3.3 Goals & Policies	60
80	4.0	TRANSPORTATION, MOBILITY, AND CONNECTIONS	65
		4.1 Goals & Policies	66
	5.0	HEALTH, WELLNESS, AND COMMUNITY SERVICES	73
		5.1 Goals & Policies	74
	6.0		79
	0.0	6.1 Goals & Policies	
	7.0		
	7.0		
		7.1 Community Design & Built Form      7.2 Goals & Policies	
$(\mathbf{Q})$	8.0		
		8.1 Focus & Transition Areas      8.2 Mixed-Use Places	
		8.3 Employment Places	
(ch)	0.0		
	9.0	PLAN ADMINISTRATION         9.1 Legal Effect of Plan Adoption	
		9.2 Comprehensive Plan Compliance	
		9.3 Plan Management	
		9.4 Implementation Strategies	117
		9.5 Growth Management	
		<ul><li>9.6 Specific Plans</li><li>9.7 Relationship with Other Plans &amp; Policy Documents</li></ul>	
		9.7 Relationship with Other Plans & Policy Documents	
	Α	ANNEXATION ANALYSIS	
	В	GLOSSARY OF TERMS	27

## LIST OF MAPS

Мар 2-1.	Focus Areas and Transition Areas
Мар 3-1.	Existing Land Use Map
Мар 3-2.	Land Use Diagram
Мар 4-1.	Existing Street Classification
Мар 4-2.	Existing On-Street Bike Routes and Trails
Мар 4-3.	RTD Bus and Rail Service
Мар 5-1.	Parks, Open Space, and Trails System
Мар 5-2.	Community Facilities
Мар 7-1.	City Structure
Мар 7-2.	Viewshed, Gateways, and Historic Context

## **LIST OF FIGURES**

Downtown Westminster & Vicinity Framework	20
Harris Park Community Vision Plan	22
Westminster Station Transition Area Framework	22
North I-25 Focus Area Framework	24
Church Ranch Focus Area Framework	26
Brookhill Focus Area Framework	27
Westminster Heights Transition Area Framework	30
Park 1200 Transition Area Framework	32
Park Centre Transition Area Framework	32
Westmoor & Vicinity Employment Area Framework	34
	Harris Park Community Vision PlanWestminster Station Transition Area FrameworkNorth I-25 Focus Area FrameworkChurch Ranch Focus Area FrameworkBrookhill Focus Area FrameworkBrookhill Focus Area FrameworkWestminster Heights Transition Area FrameworkPark 1200 Transition Area FrameworkPark Centre Transition Area Framework

#### MAP DISCLAIMER:

The City of Westminster has attempted to assure the accuracy of this data for its internal uses and no other purposes. The city did not develop this data as a commercial product. Consequently, the city makes no warranty, representation or guaranty as to the content, sequence, accuracy, timeliness or completeness of all or any part of this data. The user shall not rely on the data provided for any reason unless and until the user independently verifies the accuracy of any such data to the user's personal satisfaction. The city explicitly disclaims any representations and warranties, including, without limitation, the implied warranties of merchantability and fitness for a particular purpose. The city assumes no liability for any errors, omission or inaccuracies in the data provided regardless of how caused. The city assumes no liability for any decisions made or actions taken or not taken by the user of this data in reliance upon any data furnished hereunder. The use of this data indicates your unconditional acceptance of all risks associated with the use of this data. INTRODUCTION AND VISION

The 2040 Comprehensive Plan is an official policy document of the City of Westminster. The Comprehensive Plan establishes a consistent statement of the city's plans and policies for future development, and is meant to be a living document that is updated over time to respond to changing conditions and the evolving needs of the community. All parts of the Plan, in conjunction with partner plans, work together towards the realization of the city's vision for the future.

This chapter provides information about development of the Plan, the legal foundation and relationship to other city planning efforts, establishes plan cornerstones for the Plan document, and highlights planning influences critical to Plan formation and its 2040 planning horizon.



## 1.1 PURPOSE OF THE COMPREHENSIVE PLAN

The 2040 Comprehensive Plan outline's the community's vision for the future through a framework of goals and policies that support a thriving and healthy community comprised of great neighborhoods. The Comprehensive Plan (referred to as the Plan through the remainder of this document) establishes guidance to help move closer to the community's vision. The long-range policies of the Plan provide a basis for evaluating specific development opportunities and public projects, with coordination among all city departments. Plan policies also provide the basis for establishing and setting priorities for more detailed plans and implementation programs including specific and area plans, the Capital Improvement Program, and the Unified Development Code. The achievement of the vision and goals of the Plan relies on guidance and decisionmaking of the city Council and implementation by city staff and many other local and regional partners.

#### WATER SUPPLY INFLUENCES GROWTH

Westminster's water supply is finite and all decisions related to the physical development of the city are grounded in water supply. Remaining opportunities to increase water supply yield of the system are primarily centered on increasing operational efficiency and expanding reservoir storage. To be truly sustainable, the city must live within available resources, which may be further constrained by drought and the extent of conservation activities. To meet this Vision a variety of factors, including water supply and infrastructure, is weighed and thoughtfully balanced in the 2040 Comprehensive Plan.

#### A LIVING PLAN

The Plan is intended to be a living document that city staff, elected officials, and community partners use to drive the city towards its vision. As a living document the Plan should be flexible to incorporate changes as the community evolves over time and, as needed, updated over time to remain relevant to changing conditions and evolving needs of the community. Chapter 9 establishes a biennial reporting process to facilitate this review process.

Photo: Anton Mayer



## 1.2 A COMMUNITY– DRIVEN PLAN

The Plan update process kicked off in Summer 2018, with the Imagine Westminster event, stakeholder and agency interviews, and the first online survey. This initial phase focused on understanding key issues, opportunities, and challenges that would influence policy direction in the Plan. The most common themes that were initially brought up centered on sustainably managing resources, balancing urban and suburban environments, and being an inclusive community. Responses showed that the Westminster community values the parks, recreation, open space, trail network, and mountain views in Westminster, while indicating that improvements could be made in regard to transit service, walkability, and support for local businesses. Input from the public and city staff helped articulate the key components of the city vision, which were then translated into the Plan's Plan Cornerstones.

Online questionnaires, public event activities, and city staff workshops helped identify areas in the city that had the most opportunity for new development, infill or redevelopment. These areas were analyzed based on quantitative and qualitative data and were referenced consistently throughout the planning process to understand future desired character and how city policies and strategies might influence these areas. This analysis and process updated the Focus Areas and highlighted additional Transition Areas that merit special considerations for future planning.

Going into 2019, city staff continued the process to actively engage Westminster's residents, business owners, and local and regional partners to assist with the development of city policies. With the preliminary visioning priorities and opportunities identified, the outreach activities were constructed to dive deeper into each issue. Questionnaire results, written comments, and in-person discussions were synthesized and insights translated into the Plan's goals, policies, and potential strategic actions. This process took an iterative approach with multiple city staff workshops focusing on each section of the Plan and revisions to the Future Land Use Diagram. Ultimately, these draft goals and policies were presented for public review in 2021.

Direct involvement with city officials was also an essential element of this planning process. At major milestones of Plan development, City Council and Planning Commission provided input and direction. All documents, presentations, and analysis produced during the planning process, including presentations to the Council, were posted on the city's Comprehensive Plan webpage.

#### PLANNING PROCESS BY THE NUMBERS

- 12 Public Events
- **10** Small Community Meetings
- 8 Online Activities

54 Interviews

**9** Study Sessions with City Council

**20,000+** Unique Website Views

- 9 City Edition Articles
- **4** Meeting-In-A-Box Events

#### CITY OF WESTMINSTER VISION

The Westminster City Council has established a vision for the future. This vision provides a foundation for this Comprehensive Plan.

Westminster is a city of beautiful, safe, well-maintained neighborhoods and destinations with a vibrant, diverse economy, rich and resilient environment, and a strong sense of community and belonging.

## 1.3 VISION & PLAN CORNERSTONES

The intent of the Comprehensive Plan is to guide decisions to support a thriving and healthy community, manage growth, and foster great neighborhoods. The following Plan Cornerstones, in alignment with the City of Westminster Vision, serve as the platform for the goals and policies of this Plan. They express a community vision for an active, diverse, and livable city.

#### **THRIVING CITY**

#### Westminster has a strong identity that values being bold, innovative, and different. We promote diversity and inclusiveness, and celebrate cultural and artistic expression.

Westminster is a community recognized along the Front Range for its extensive open space network, well-designed infrastructure, and high-quality built environment. The Plan will continue to emphasize the community's identity and presence both locally and regionally. The continuation of small business support throughout the city and programming of arts and cultural activities, as well as the infusion of private investment and new development in Focus Areas, will enhance the community's image and establish it as a desirable place to live, conduct business, recreate, and visit. The Plan also emphasizes the city's natural amenities and views to the mountains and Downtown Denver as distinctive qualities to be preserved and celebrated. Finally, Westminster will continue to develop and strengthen its identity through special events, embracing diversity, and a sense of belonging for all voices within the community.

#### Westminster cultivates a diverse, healthy, and resilient economy with an emphasis on financial sustainability, leveraging the city's role in the region and adapting to changing trends and technologies.

With its central location between Denver and Boulder, the City of Westminster is strategically positioned to capitalize on economic growth opportunities along the US 36 technology corridor, as well as the northern I-25 corridor linking Denver to Fort Collins and beyond. The Denver metro region is growing and attracting new talent, presenting opportunities for Westminster to expand and diversify the city's unique neighborhoods, open space and recreational amenities, and access to transit. This contributes to making Westminster a desirable place in which to live, work, and visit. Furthermore, the proximity to Denver and Boulder provides an ideal location for employers wishing to attract and retain a high-quality labor force. Building on the city's assets, the Plan will focus on growth and diversification of the city's employment and commercial bases to create a resilient local economy. Employment development efforts will focus on establishing and reinforcing business and industry clusters, allowing for flexibility to adapt to the next generation of jobs, workspace, and technologies.

#### **HEALTHY PLACES**

## Westminster has a built environment that embraces the outdoors through a comprehensive, integrated parks and open space system.

Westminster's pattern of development protects the network of open space, trails and high-quality parks, and defines the physical character and image of the community. The extensive network of trails, open space corridors, and conservation areas weaves through the fabric of the city, connecting with parks, neighborhoods, schools, community facilities, employment centers, and activity districts. Residents, workers, and visitors have access to a range of recreation opportunities and benefit from the protection of sensitive environmental habitats, water quality, and view corridors. The network also connects residents to regional trails, on-street pedestrian and bicycle routes, neighboring jurisdictions, and transit stations in support of air quality. The Comprehensive Plan supports active living through both recreational and multimodal travel opportunities.

## Westminster strives to be one of the most sustainable, safe, and healthy cities in America.

Westminster enjoys a high quality of life that is supported by a sense of safety and confidence throughout the community. The ability to enjoy the city's natural amenities, residential neighborhoods, employment and activity centers, and transit connections in a safe, secure environment is a key priority. Being a sustainable community means ensuring that Westminster is a desirable place in which to live, work, visit, and play for current and future generations. Additionally, the Plan supports the ability of police and fire departments to maintain high standards for service response and emergency preparedness. The Plan will promote access to a healthy lifestyle by promoting connectivity to and use of the city's open space, trail, and park network; a wide range of recreation and library facilities for all ages and abilities; and ensuring residents and workers have access to health and human services and nutritious foods.

#### **GREAT NEIGHBORHOODS**

#### Westminster has a strong sense of local pride in our welldesigned and attractive neighborhoods.

Westminster is defined by its distinctive and varied neighborhoods and integrated network of parks and trails. The city's range of choices and character in neighborhoods provides a diverse mix of



#### NEIGHBORHOOD UNIT

One of the strategies to ensure the Plan Cornerstones are followed through in future investments by the city and private parties is the "Neighborhood Unit." Through public engagement there was a preference for mixed-use development patterns, but in strategic locations and composition. Diversity of housing types—supported by nearby activities such as restaurants, retail and a park for community gathering—was identified as an element of the ideal neighborhood. This involves incorporating parks as social spaces and civic hubs. There was also an interest in walkable, well-connected environments with smaller. neighborhood services closer to housing. Westminster neighborhoods should also plan to address changing demographics and associated housing needs for households with various compositions and multiple generations.

For more details about how to implement the Neighborhood Unit concept, see chapter 3: Land Use & Development. settings and environments. The Plan will continue to foster a range of high-quality living options that support the city's active lifestyle. Parks, recreation facilities, libraries, neighborhood shopping and services, schools, and other community facilities will serve the needs of residents, reinforcing neighborhood character and cultural identity. Connections from residential neighborhoods to employment centers, transit, commercial centers, and the city's open space and trails system will be emphasized. Where new neighborhoods are planned, a mix of uses, and interconnected street network will further foster an active, walkable environment throughout the city.

## Westminster provides a balanced mix of housing opportunities for a range of incomes, age groups, and lifestyle choices.

Providing a balanced mix of housing opportunities in the city will continue to be a focus of planning efforts. Accommodating a wide range of age groups and lifestyle choices will reinforce the city's identity as a diverse, attractive place in which to live and work. The Plan will focus on maintaining the quality of the existing housing inventory, support opportunities for home ownership, as well as locating complementary land uses and infrastructure to serve the needs of all community members. Policies that integrate housing with economic opportunity, a sense of belonging, and attention to the physical and mental health of residents will be supported throughout the Plan.

#### MANAGED GROWTH

#### Westminster is a mature city that will continue to evolve and thrive through further employment development and vision-aligned infill and redevelopment.

The city is quickly approaching its physical build out of existing vacant land. As Westminster continues to evolve and grow, much of the future development will focus on employment development. The Plan provides a framework for balancing economic



Neighborhood Unit conceptual illustration


development with preservation of established neighborhoods. New mixed-use development will be limited to key locations with access to a supporting transportation system and transit. Attention will be paid to fostering an active public realm with blocks sized for walkability, building design that shapes and activates the pedestrian environment, and parks and public spaces that reinforce and foster community identity. Supporting policies and implementation efforts will ensure future neighborhoods are vibrant and viable.

#### Westminster supports a multimodal transportation network that provides safe and well-connected transportation and mobility choices to connect people to local and regional destinations.

The City of Westminster supports a comprehensive transportation system that allows for safe and efficient travel for drivers, pedestrians, bicyclists, and transit riders. The Westminster Transportation & Mobility Plan provides a framework for travel through the city with a network of streets, sidewalks, bicycle lanes, and trails. The Comprehensive Plan integrates land use and transportation planning efforts to ensure mobility options throughout the city. The existing street network will be maintained and improved for safety and comfort of users. New street and trail connections and alignments will ensure the city's employment and activity centers are easy to access both locally and regionally. "First Mile, Final Mile" concepts will be supported by bicycle and pedestrian connections to transit stations, as well as development adjacent to stations, which will support and encourage transit ridership within the city.

#### Westminster responsibly manages water and natural resources, prioritizing environmental stewardship and understanding feasibility of infrastructure and resource availability.

The city's integration of land use with water supply and ongoing stewardship of resources, including water, energy, habitat, and natural areas, provide the framework for a sustainable environment that will continue to impact all aspects of physical planning in the city. The Plan emphasizes management of the city's water supply, with policies and land use planning that will maintain water availability at citywide buildout. Because Westminster is largely built out, the sustainability and resiliency of existing neighborhoods will become a more central focus as development of the few remaining vacant lands becomes less critical with time. In the few locations where new development is anticipated the city will encourage the efficient use of land and resources. These measures will all contribute to environmental resilience and public health.



## 1.4 PLAN THEMES & CROSS-CUTTING TOPICS

In alignment with the Plan Cornerstones and Vision, the Plan is organized by six themes. Each of these themes is encompassed in a chapter of the Plan, which includes context and background and set of goals and policies. Through community engagement and the planning process, six additional topics were identified that impact each of the Comprehensive Plan themes. These cross-cutting topics are integrated within each theme chapter.

### CROSS-CUTTING TOPICS Education

The City of Westminster is committed to equitable access to education in a number of ways, even as the city does not

have direct authority over school districts or educational institutions. Many municipal facilities, departments, and programs are dedicated to supporting literacy, community engagement and empowerment, and public outreach and education. This includes the Westminster library system but also the city's recreation programs for educational enrichment, interpretive and educational signs in natural areas, and even public education campaigns related to recycling, water conservation, and hazard mitigation. The city also supports workforce training through partnerships and scholarships for employees of small businesses. This Plan supports opportunities for lifelong learning, workforce training, and personal growth, as well as the technology, infrastructure, and built environment necessary to support these opportunities.

#### Equity, Diversity, and Inclusion

The 2022 update to the city's vision statement values a sense of community and belonging. As part of the Welcoming America's *Welcoming Cities and Counties Initiative*, the City of Westminster strives to

be more than merely diverse—it strives for inclusion. With the formation of the Inclusivity Board in 2015, a dedication to ensuring that all people can take part in economic, civic, and social life became a standard to embed in planning efforts. The city's pursuit of equitable processes is grounded in providing opportunity for all voices to be heard and drawing upon community diversity in decision-making.



As Westminster's population grows, the city is gaining greater diversity in its residents. This includes residents born in another country or whose parents were born in another country, speak a language other than English at home, or identify as Hispanic/ Latinx. To address the future needs of the city, preferences and specific challenges for various populations need to be considered. Westminster is making strides in the right direction with Equity, Diversity & Inclusion initiatives throughout the organization as well as extensive cultural programming that celebrates the diverse communities of Westminster and opportunities for cross-cultural connections. Considerations such as cultural expectations, age, and physical and mental ability are necessary in order to create a sense of community and belonging.

#### Health

The City of Westminster is committed to the health, safety, and wellbeing of its residents. Public health is closely linked to the intentional design practices and land use planning that increase public safety and opportunities for physical activity and healthy eating.

Specifically, this Plan emphasizes the interrelationship between the built environment and public health by focusing on policy questions such as how land use supports active transportation; how neighborhood design and development patterns improve walkability and safe, convenient pedestrian access to services like schools, parks, healthcare, and fresh food; how parks, open space and trails can connect to bicycle and pedestrian systems; and how land use can improve transit access, especially for those most in need.

The 2019 American Community Survey shows that 10.5%—11,865 persons—of the city's population have at least one disability. An even higher percentage of those over age 65 report some type of a disability, with 34% or 5,053 seniors living with a disability that requires planning for access to essential services and amenities. Not all disabilities are visible or related to mobility impairments, so while it is important to consider physical mobility and accessibility, it is also critical to make allowances for sensory impairments and cognitive disabilities.

This Plan integrates health language and policies that resonate locally, creating opportunities for people of all ages and abilities to make choices that allow them to live a long, healthy life. An improved built environment leads to improved public health at the community level. The Plan also provides support for factors that influence health like aging in place, walkable/bikeable neighborhoods, and easy access to daily goods and services, all of which ultimately contribute to reduced healthcare costs.



Photo credit: Gena Bloemendaal



Parking Lot Bioswale



#### Resilience

Residents all along the Front Range are accustomed to change. A booming population, shifting demographics, economic cycles, and the threats of natural disasters are among the myriad factors to which residents must continually anticipate and adapt to

regionally. While community resilience is typically defined as the ability to bounce back and adapt to shocks and stresses, these disruptive events can be felt in the physical environment as well as in the pocketbook. As an institution, Westminster strives to maintain its fiscal resilience despite the low points in economic cycles. Westminster also pro-actively plans for natural hazards, primarily through the Hazard Mitigation Plan (HMP), which identifies the range of hazards and prioritizes strategies to mitigate those risks.

In the context of city's infrastructure, including utilities, streets, and drainage, resiliency refers to the ability of the systems (including their interconnected natural processes and social systems) to absorb disturbance and still retain functionality and structural capacity. Essential maintenance of the system must be maintained to ensure public safety and resiliency from hazards and disruptions.

Westminster is currently at a crossroads: most of the city was developed in the 1970s and 1980s, and the infrastructure established at that time is nearing the end of its useful life and will be less reliable without extensive repair and replacement work to ensure safe operations in future years As the city nears buildout, there will be less opportunity to collect tap fees from new development As Westminster transitions from this developmentdriven system to that of rate payers contributing the bulk of revenue, financial challenges will need to be reconciled to ensure reliability of essential infrastructure in future years.

Planning for community resiliency is a dynamic cycle that must build on past experiences, while also preparing the community to respond and adapt to future opportunities, changes, and threats. Not only is community resiliency the ability to recover after a change such as a disaster event, but it is also enhancing the ability of Westminster's people, places, and economy to prepare for and thrive when change occurs. It involves activities such as supporting the health of natural systems like watersheds and air; managing and reinforcing elements of the built environment such as utility infrastructure, mobility, and buildings; and strengthening the economic and social fabric of the community.

#### Safety



Working to ensure a safe and secure living and working environment is a priority for Westminster, as "safe neighborhoods" are a component of the city's vision statement. This is reflected in the support and partnerships with the municipal police and fire departments, but extends also to Westminster's built environment—how we build transportation connections and our public spaces, and where we locate critical infrastructure.

A multimodal transportation network includes all the ways people move around the city. It is important to provide a transportation system that is safe and comfortable for all users, focusing on minimizing conflicts between cars, transit, bikes, and pedestrians. This understanding is introduced in the Comprehensive Plan and further articulated in the Transportation & Mobility Plan.

The practice of ensuring a safe community also extends to disaster preparedness and the resiliency of critical infrastructure. Assessment and mitigation of risks are key roles for the city in land use and emergency management planning, whether that means locating municipal facilities out of the floodplain, or regulating building codes for fire protection.

#### Climate

The City of Westminster is committed to being an environmentally responsible city and in 2019 completed its first ever greenhouse gas (GHG) emissions inventory as part of the planning process for the Sustainability Plan. Increasing GHG emissions

lead to climate change that may significantly affect human and environmental health, along with economic and social wellbeing. Warmer temperatures lead to heat waves and increased concentrations of air and water pollutants, and can exacerbate demand impacts on water supply. Given the city's proximity to the foothills and extensive open space, portions of the city are at risk for wildfires from steadily rising temperatures and a drier climate.

The city's residents are also affected by increasing air pollution from vehicle emissions and other sources. Key findings from the GHG inventory indicate that emissions from on-road transportation (emissions from gasoline and diesel vehicles), building electricity (burning fossil fuels to produce electricity) and natural gas consumption are the three largest sources of emissions. Together these sources comprise 86% of total emissions. Most of the remaining emission sources are from aviation (estimated air travel for Westminster residents from Denver International Airport). Managing air pollution and developing climate change resilience is critical to the human, economic, and environmental health of communities.

By understanding how the community contributes to GHG emissions and poor air quality, changes can be made in daily activities that can positively impact the climate and reduce air



Westminster Firefighter



pollutants. Air quality may be enhanced using multiple techniques, such as expanding the urban tree canopy, providing convenient multimodal transportation options and alternative vehicle fueling infrastructure, and incorporating green building practices and green infrastructure (e.g., natural stormwater features) throughout the community. The strategies and actions identified in the Sustainability Plan can lead to reduction in GHG emissions. These are complemented throughout the Comprehensive Plan with goals and policies that support a mix of land uses serviced by multimodal transportation, sustainable development practices that reduce carbon footprints in businesses, access to health resources and recreation opportunities, and convenient access to places of employment and services to fulfill the daily needs of residents.

## **1.5 HOW TO USE THIS PLAN**

#### ORGANIZATION

The Plan Cornerstones introduced in Section 1.3 establish the long-term aspirations for what the Comprehensive Plan is intended to accomplish. In any instance where an aspect of the Plan is unclear, the Plan Cornerstones should be liberally interpreted to inform the desired action. The chapters of the Plan organize content around common topic areas. Chapters 3 through 8 reflect goals and policies related to the themes introduced in Section 1.4. Each chapter is organized around a series of goals and policies. While the narrative provides context, the goals and policies have priority in interpreting and applying the Plan over other content. Goals are broad statements to help realize the Plan Cornerstones. Policies define subcomponents of each goal with more specific recommendations to achieve the goals.

Two separate documents accompany this Comprehensive Plan: an Existing Conditions & Planning Challenges Report and an Implementation Action Plan. The Existing Conditions & Planning Challenges Report highlights trends and data analysis that established the foundation and starting point for this Plan.

The Implementation Action Plan was developed to complement this document. It identifies future actions the city and non-city partners may undertake to carry out Plan concepts. Because of the frequency of updates to the action plan based on budgets, workplan priorities, staff capacity, and external variables, that document is maintained outside of this Plan.

Gateway Feature

**Chapter 1: Introduction & Vision** includes the purpose and overall planning context for the Plan, as well as the Plan Cornerstones that provide the framework for the goals and policies in the following chapters.

**Chapter 2: Utilities & Resources** outlines policies to support the sustainability and resiliency of existing and future neighborhoods with the provision and availability of city utilities, infrastructure systems and public service. Functional plans that supplement these policies include the Sustainability Plan, Water Efficiency Plan, and Water Supply Plan.

**Chapter 3: Land Use & Development** provides direction for a balanced mix of land uses, sustainable design, development standards, and regional collaboration. This chapter includes high-level direction for this element, with more detailed standards for development included with Code Forward.

**Chapter 4: Transportation, Mobility & Connections** includes direction for all modes of travel in the city, ensuring that vehicle, bicycle, pedestrian, and transit movement is balanced and coordinated. This chapter includes high-level direction for this element, with more detailed goals, actions, and policies included within the city's Transportation & Mobility Plan.

**Chapter 5: Health, Wellness & Community Services** outlines the framework for provision, creation, and maintenance of parks, open space, recreation and library facilities, and arts and culture in the city. This chapter also identifies considerations for education, health, human services, and public safety. Chapter 5 includes high-level direction for this element, with more detailed goals, actions, and policies included within the Parks, Recreation & Libraries Plan.

**Chapter 6: Economic & Financial Resilience** establishes high-level economic goals and introduces financial policies to promote economic health, opportunity and diversity in the community that are necessary to generate the revenue to maintain a stable fiscal base at the municipal level, ensuring long-term financial sustainability.

**Chapter 7: Housing & Neighborhoods** supplements policies in the Sustainability Plan relative to neighborhood services and addressing housing needs with additional context on city identity and heritage.

**Chapter 8: Community Places** provides a planning framework for key areas in the city, and references specific area plans that include more specific goals and policies to guide future planning and development in these areas.

**Chapter 9: Plan Administration** delineates the applicability, administration and toolkit of city programs that are interrelated with the Comprehensive Plan.



#### WHO CAN USE THIS PLAN?

A wide range of users will find meaning in the 2040 Comprehensive Plan. Westminster residents and property owners, businesses and developers, and city staff, leaders, and partners all use the Comprehensive Plan to guide and realize the future success of our city.

**Residents and Property Owners:** To document values and vision for the future of Westminster, in a way that allows them to participate as informed and active citizens in the overall physical development of the city, including decisions about land use that impact them most directly.

**Businesses and Developers:** To provide guidance on how to best achieve the community's vision in ways that allow them to grow, adapt, and implement their development and business plans.

**City Staff:** To work with applicants and stakeholders to review development proposals and to provide decision-makers with information about how the proposals align with the intention, vision, and policies of the Plan.

- To create and implement city initiatives including Code changes and process improvements that advance the goals and recommendations of this Plan.
- To work collaboratively with stakeholders on the more detailed plans and projects necessary to implement and achieve the goals of this Plan.

**City Leaders:** To position Westminster for the future by establishing annual work plan priorities, developing partnerships, ensuring accountability of city departments, and making thoughtful and informed decisions in harmony with the goals of this Plan.

**City Partners:** To provide information to governmental, non-profit, and private sector partners on the city's future development and infrastructure, including surrounding communities, transportation providers, regional planning groups, and other key regional players.



Public utilities and resources are an essential element of a city's quality of life and livability. Water quality and availability, the efficient removal and treatment of waste and waste water, and stormwater management are all essential to the function and quality of service in the city. These elements provide the foundation upon which the community is built and are critical to maintaining quality of services and emergency response. This chapter provides direction for continued high-quality public utility provision and resource use and management. Additional services not provided by the city are also addressed here, such as solid waste collection, electricity, gas, and telecommunications.

#### **OVERVIEW**

A key focus of the Comprehensive Plan is to ensure that the city is able to continue to provide adequate water supply and delivery to the Westminster community as it continues to grow in population and development intensity. This is embodied in both the *Healthy Places* and *Managed Growth* plan cornerstones. Water availability and utility infrastructure are essential considerations of future land use choices moving forward. Utility sizing and availability will also be important for higher-intensity redevelopment areas.

As a full service community, Westminster owns and maintains its own water, wastewater and, stormwater utilities. The associated infrastructure system is valued at over \$4 billion, plus a water supply portfolio valued at \$1 billion. This system includes water treatment plants, wastewater treatment, a reclaimed water system, hundreds of stormwater treatment ponds, thousands of miles of pipes, fire hydrants, pumps, tanks, valves, and other critical infrastructure to ensure exceptional water, wastewater, and stormwater service for the entire city.

Provision of utilities and services outside of the city's purview, such as solid waste, energy, and telecommunications, will be evaluated for adequacy and potential improvements as new development is proposed.

Through recent and ongoing utility planning efforts, Westminster hopes to harness momentum to promote water smart principles and increase sustainable planning. These goals will be balanced with the need to address current market challenges while allowing enough flexibility to accommodate future market trends. The Comprehensive Plan and companion plans, such as the Water Supply Plan, Sustainability Plan, and Unified Development Code (UDC), should continue to be evaluated and updated as needed to ensure alignment.



# 2.1 GOALS & POLICIES

The following goals and policies provide direction for all aspects of physical planning. Goals are defined as desired ideals and a value to be sought. Policies articulate a course of action that guides governmental decision-making to meet the goal. To further define how policies can be implemented in the short- and long-term, specific strategies can be found in chapter 9, Plan Compliance & Implementation. They are not inclusive of all actions and options.

#### WATER SUPPLY



Goal UR-1 Ensure current customers and new development maintain a balance between water demand and supply.

- 1.1 Appropriately coordinate the Comprehensive Plan and Water Supply Plan to ensure existing and future customers have a safe and reliable water supply.
- 1.2 Responsibly manage and conserve the city's limited water resources in both existing and new development.
- 1.3 Continue implementation of water conservation strategies identified in the Sustainability Plan and Water Conservation & Efficiency Plan.
- 1.4 Monitor demographic, development, water supply, and usage trends with regular reporting to City Council and proactively identify where adjustments to the Comprehensive Plan may be needed should water use increase.
- 1.5 Continue to strengthen the integration of land use and water planning and policies to meet the needs of future growth and development.

#### **RELEVANT PLANS**

The following plans are incorporated by reference and are not repeated in detail:

- Drought Management Plan
- Transportation & Mobility Plan
- Sustainability Plan
- Water Supply Plan
- Water Conservation
   & Efficiency Plan

#### **CROSS-CUTTING TOPICS**



#### LANDSCAPE ORDINANCE

The landscape ordinance balances the need for aesthetic enhancement, promoting plant diversity, and tree canopy with the need to conserve water resources and minimize costs of long-term maintenance.

#### RECLAIMED WATER SYSTEM

Reclaimed water is wastewater that has been further treated and disinfected to provide a supply that is safe and suitable for landscape irrigation. Use of reclaimed water allows a sustainable water supply for parks and golf courses. Some additional advantages of this system include:

- Reduced demand on drinking water and scarce raw water supplies.
- Efficient use of existing facilities and city employees.
- City growth can be maintained in a responsible manner.

#### WATER AND WASTEWATER INFRASTRUCTURE

Goal UR-2 Plan, budget, operate and maintain, and construct our infrastructure to protect public health and safety.

- 2.1 Provide service consistent with established Levels of Service referencing the 2017 FOCUS Project Results or successor and applicable requirements of state regulations, Clean Water Act and the Safe Drinking Water Act.
- 2.2 Monitor the Utility Condition Index (UCI) as a measurement of the amount of useful life remaining in the utility system and use the UCI to guide the Minimally Responsible Capital Improvements Project (CIP) package.
- 2.3 Prioritize public health and safety through strategic and proactive efforts to protect water quality and the environment.
- 2.4 Support coordination between city departments to maintain a link between infrastructure and various planning efforts.
- 2.5 Incorporate equity considerations, including location and costs, into infrastructure and service improvements.

#### COST OF SERVICE



Goal UR-3 Ensure the long-term financial viability and sustainability of water and wastewater utilities.

3.1 Maintain a tap fee and rate structure sufficient for future utility-related needs as determined by City Council.



#### STORMWATER MANAGEMENT



Goal UR-4 Protect the community from adverse flooding and pollution impacts of runoff with efficient and progressive stormwater management practices.

- 4.1 Encourage development of regional stormwater management facilities for higher intensity land uses.
- 4.2 Encourage green stormwater infrastructure measures to reduce pollutants from development and redevelopment.
- 4.3 Coordinate storm drainage and flood management with appropriate agencies, including the Mile High Flood District (MHFD) and Federal Emergency Management Agency (FEMA).
- 4.4 Ensure that development and redevelopment activities are compliant with the city's Storm Drainage Design and Technical Criteria and the State's Municipal Separate Storm Sewer System (MS4) requirements.
- 4.5 Establish and maintain floodplain buffers to ensure compliance with FEMA required floodplain regulations, to promote water quality and to improve riparian habitat.
- 4.6 Ensure the long-term financial viability and sustainability of the stormwater utility.



#### SOLID WASTE

Goal UR-5 Cultivate improved waste and materials management that supports source reduction, sustainable diversion, and regulatory compliance through accessible services and programs for residential and commercial land uses. Also refer to the Sustainability Plan for additional and more specific policies.

- 5.1 Incorporate the Sustainability Plan's goal to increase reduction and recycling efforts within the city to divert solid waste from landfills.
- 5.2 Promote the importance of recycling industrial and construction waste.

#### LOW IMPACT DEVELOPMENT / GREEN INFRASTRUCTURE

Low impact development (LID), also commonly referred to as "green stormwater infrastructure" is an approach to surface water runoff treatment and management that protects, restores, or mimics the natural water cycle.

#### SUSTAINABLE SOLID WASTE MANAGEMENT

In Front Range communities like Westminster, reducing waste at the source and increasing diversion efforts have the potential to produce substantial environmental and economic benefits. By recycling and composting. communities can reduce greenhouse gas emissions and energy associated with the extraction and production of new materials and the decomposition of organic waste in landfills. Material reuse and waste diversion also have the potential to boost Westminster's economic resilience by creating new jobs. (2020 Sustainability Plan)

UTILITIES AND SERVICES FROM OTHER PROVIDERS (NON-CITY)

Goal UR-6 Ensure all residents and businesses have access to high-quality and resilient utility systems.

- 6.1 Coordinate development review with all utility providers to ensure site improvements accommodate current and future needs for residents and businesses.
- 6.2 Continue efforts to underground electric utilities as new development occurs throughout the city.
- 6.3 Provide low-cost, effective, secure, and resilient information and communication technologies citywide.
- 6.4 Minimize surface telecommunications infrastructure site proliferation and visual impacts.
- 6.5 Expand right of way management policies to incorporate power and broadband to support evolving transportation technologies.

# 3.0 LAND USE AND DEVELOPMENT

buildout.

As a long range plan to *Manage Growth* and development of Westminster with a year 2040 outlook, the goal of this Plan is to support *Great Neighborhoods* and to build a sense of place in neighborhoods and commercial districts. One of the methods in this Plan for helping to achieve this goal is to focus the "land use" discussion on the creation and maintenance of recognizable places throughout the city. This chapter establishes goals and polices as well as locational considerations through the Land Use Diagram for a balanced mix of development, redevelopment, and neighborhood stabilization that anticipates future needs. These goals and policies express the intents and actions necessary to guide planning for neighborhoods of all types as the city approaches buildout.



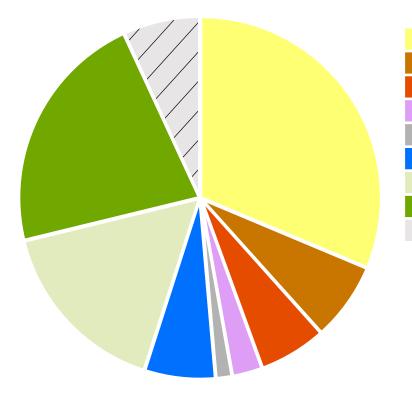
Big Dry Creek Trail

#### **OVERVIEW**

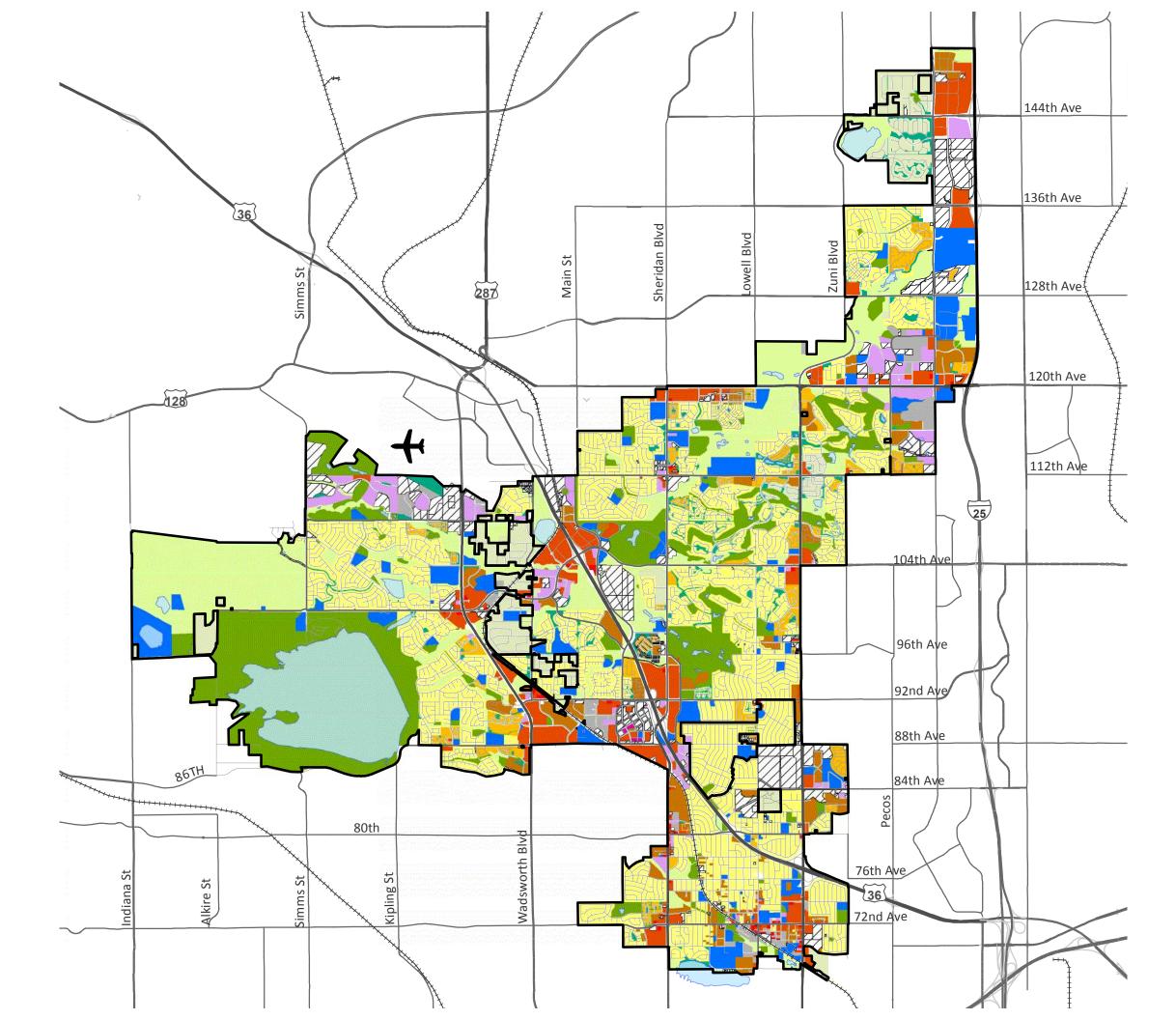
The 2040 Comprehensive Plan update builds on the planning paradigm from the 2013 Comprehensive Plan to identify strategic growth on remaining vacant land and redevelopment areas, and provides guidance on anticipated uses and building forms. Emphasis is placed on connecting residential areas with a range of employment opportunities in support of a *Thriving City* and convenient access to activities and services that fulfill the daily needs of a household in support of *Healthy Places*.

Rather than focusing on individual land uses, the 2040 Comprehensive Plan focuses on the character of development in different areas. Whereas land use focuses on the type of use on a given parcel, the land use framework described in this chapter focuses on the overall look and feel of an area such as low density or high density, urban or suburban, auto-oriented or mixed-use, and illustrates this through the Land Use Diagram as a companion to the goals and policies. The overall land use framework combines concepts of land use with building form and intensity to describe the character of the area. Collectively, these elements function to guide the location and amount of development and inform programming of infrastructure, resources, and public services to support quality of life. This chapter of the Plan defines these character types envisioned for the city and illustrates their locations.

#### Chart 3-1. Existing Distribution of Land Uses by Area (2020)



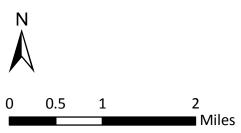
Residential (31%) High/Medium Density Residential (7%) Commercial (6%) Office (3%) Industrial (1%) Public/Institutional (6%) Open Space (16%) Parks and Recreation (22%) Vacant (7%)



#### Map 3-1. Existing Land Use Map For future land use see Map 3-2, p. 43

#### Legend

	Very Low Density Residential
	Low Density Residential
	Medium Density Residential
	High Density Residential
	Mixed-Use
	Office
	Retail Commercial
	Service Commercial
	Industrial
	Public / Institutional
	Open Space
	Parks and Recreation
	Private Park / Private Open Space
	Vacant
	Highway
	Major Roads
	Local Roads
+++++++++++++++++++++++++++++++++++++++	Railroad
	Water
	Westminster



#### PAGE INTENDED TO BE BLANK.



# **3.1 NEIGHBORHOOD UNIT**

Through public engagement a preference for mixed-use development patterns was identified, but in strategic locations and composition. Diversity of housing types, supported by nearby activities such as restaurants, retail, and a park for community gathering were identified as elements of the ideal neighborhood. This included the desire to incorporate parks as social spaces and civic hubs. There was also an interest in walkable, well-connected environments with smaller, neighborhood services closer to housing. Other feedback indicated the need to address changing demographics and associated housing needs such as housing formats for varying household types and ages.

The 2040 Comprehensive Plan responds to the interest in neighborhood planning with a "Neighborhood Unit" concept. Rather than a geographical designation, the Neighborhood Unit is a framework for evaluating uses and activities in a context beyond a particular parcel or development site.

Neighborhood Units are generally defined by a quarter-mile or five minute walk, though in very low density areas this may extend up to one mile. A neighborhood unit may extend beyond a particular subdivision or development boundary to incorporate uses and activities to fulfill daily needs of residents. While primarily



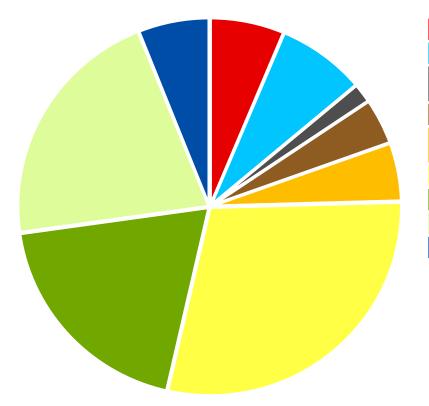
Bradburn Village



composed of low density housing, Neighborhood Units may feature mixed-use areas along the edges or at key access points where transportation hubs support higher densities and commercial uses. An interconnected street pattern minimizes distances for pedestrians, cyclists, seniors, children, and those with disabilities to access amenities and services in and around the neighborhood. Access to parks, open spaces, and other areas to gather and play are key attributes, typically with a focal point located near the center of the Neighborhood Unit. Pedestrian and bicycle infrastructure and access to outdoors also promote public health in support of the Health & Wellness element (Chapter 5) of the Comprehensive Plan.

The components within a Neighborhood Unit may be developed on different timelines, therefore the Neighborhood Unit concept may be used to evaluate future development and the degree to which development proposals complement the area with missing services, commerce, amenities or housing types in support of the *Thriving City* and *Great Neighborhoods* plan cornerstones. The Neighborhood Unit concept will provide a lens for evaluating future development proposals as further detailed in Chapter 9, Plan Administration.

#### Chart 3-2. Distribution of Future Land Uses by Area



Commercial (6%) Employment/Office (8%) Mixed-Use Activity Center/ Specific Area Plan (2%) Multi-Family (4%) Residential Medium/Mixed-Use Neighborhood (5%) Residential Low/Large Lot (29%) Parks/Golf Course (19%) Open Space/Creek Corridor (21%) Public/Quasi-Public (6%)



## **3.2 LAND USE FRAMEWORK**

The land use framework embodies the community's vision of how Westminster should evolve over the next 20 years and support the city's financial resiliency. The intent of the framework is to establish the direction and tools with which to realize this vision. Key elements of the framework include character patterns to support existing neighborhoods with locations for new housing and centers with complementary non-residential uses. The location and description of different land use character types is based on existing uses and development patterns, community discussions, data analysis, and coordination with other city planning efforts. Generally, the most intensive types of land uses occur in clusters or nodes, adjacent to supporting transportation infrastructure.

#### LAND USE DIAGRAM

The Comprehensive Plan Land Use Diagram (Map 3-2) identifies where retention of existing uses is desired, where existing neighborhoods are identified for stabilization, and locations of opportunities for new types of uses in the future. The diagram does this through designation of the location, type and distribution of land uses throughout the city. Land use character types —shown as colors and graphic patterns on the diagram—allow for a range of activities within each type. The diagram is a graphic representation of policies contained in this Comprehensive Plan and is to be used and interpreted in conjunction with goals and policies throughout the Plan. Focus and Transition Areas identified in Chapter 8, Community Places, each feature a framework graphic to further guide development in these locations beyond the more general designation on the Land Use Diagram.

#### FINANCIAL SUSTAINABILITY

A key consideration with the 2040 Comprehensive Plan is the interrelationship of land use and the city's financial sustainability. Because land uses have different impacts on municipal finances, a balanced mix of land use types is needed to ensure future resiliency. An analysis of the Land Use Diagram was conducted to model net revenues or deficits resulting from build out. This analysis identified a positive revenue position for the city. The model separately considered a "stress test" scenario with only residential development occurring with no new commercial development; this scenario was roughly neutral with neither a positive nor negative fiscal outcome. For this reason, the Land Use Diagram balances both residential and commercial character types in support of greater future resiliency.

#### DENSITY AND FLOOR AREA RATIOS (FAR)

#### Calculation

Calculation of both density (expressed as dwelling units per gross acre) and FAR (expressed as gross building square footage to land square footage) is based on the gross site. See graphic on next page.

The calculation of FAR only includes gross building area; basements and parking structures area are excluded. FAR may be calculated using the total of all lots within the development of a PDP or ODP.

#### Minimums

A development plan must demonstrate compliance with the minimum FAR throughout all phases, as applicable.

#### Maximums

The maximum density or FAR may not be achievable on all sites due to site constraints such as topography or site area.

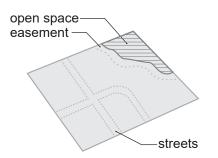
#### DENSITY AND INTENSITY

The Comprehensive Plan establishes density and intensity expectations for each land use character type. Residential densities are expressed as dwelling units (DU) per gross acre (DU/AC), including land for public streets, storm drainage, and other rights of way or dedications. This does not include land located within a designated 100-year floodplain. It is noted that while consideration has been given to general known constraints in the Land Use Diagram, the particular uses and densities on a site may be limited due to specific site constraints such as topography, drainage patterns, floodplains, required rights-of-way, water supply, sewer impact, the city's adopted design standards, public land dedication, or other public improvements.

To address the city's varied housing needs, three avenues are provided that modify provisions of the land use character types.

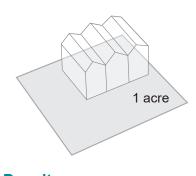
- Accessory dwelling units (ADU) may be permitted on single-family lots, subject to applicable provisions of the Development Code and PUD for a given location. The ADU shall be considered accessory to the primary dwelling unit and, therefore, will not add to the number of units tabulated for purposes of maximum density.
- Special needs or congregate senior housing facilities with beds rather than individual housekeeping units with kitchens may calculate density at a ratio of 2.5 beds per one dwelling unit. For example a 4-acre site with a character type that allows 18.0 units per acre could be allowed a congregate care facility with 180 beds or 72 individual housekeeping units.
- 3. Employment land uses may include an internally housed caretaker unit when subordinate to the primary employment use.

A maximum permitted floor area ratio (FAR) is specified for mixed-use and non-residential uses. FAR expresses the ratio of total building square footage to land square footage. For example, an FAR of 2.0 means that for every square foot of land, a developer may build two square feet of building space. Where an FAR is specified for mixed-use classifications, the FAR applies to both residential and non-residential building space, excluding basements, structured or surface parking. Similar to residential densities, maximum FARs may not be achievable due to site constraints. Basement level space is not included in FAR calculations.



#### **Gross Site Acreage/Area**

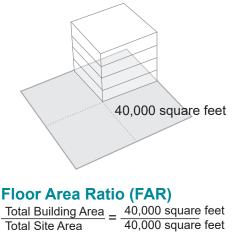
The gross site acreage (or area) encompasses the entire site, including area dedicated for open space, streets, and public easements, as illustrated above. The full acreage of the site (gray area above) is used in the calculation of density or FAR.



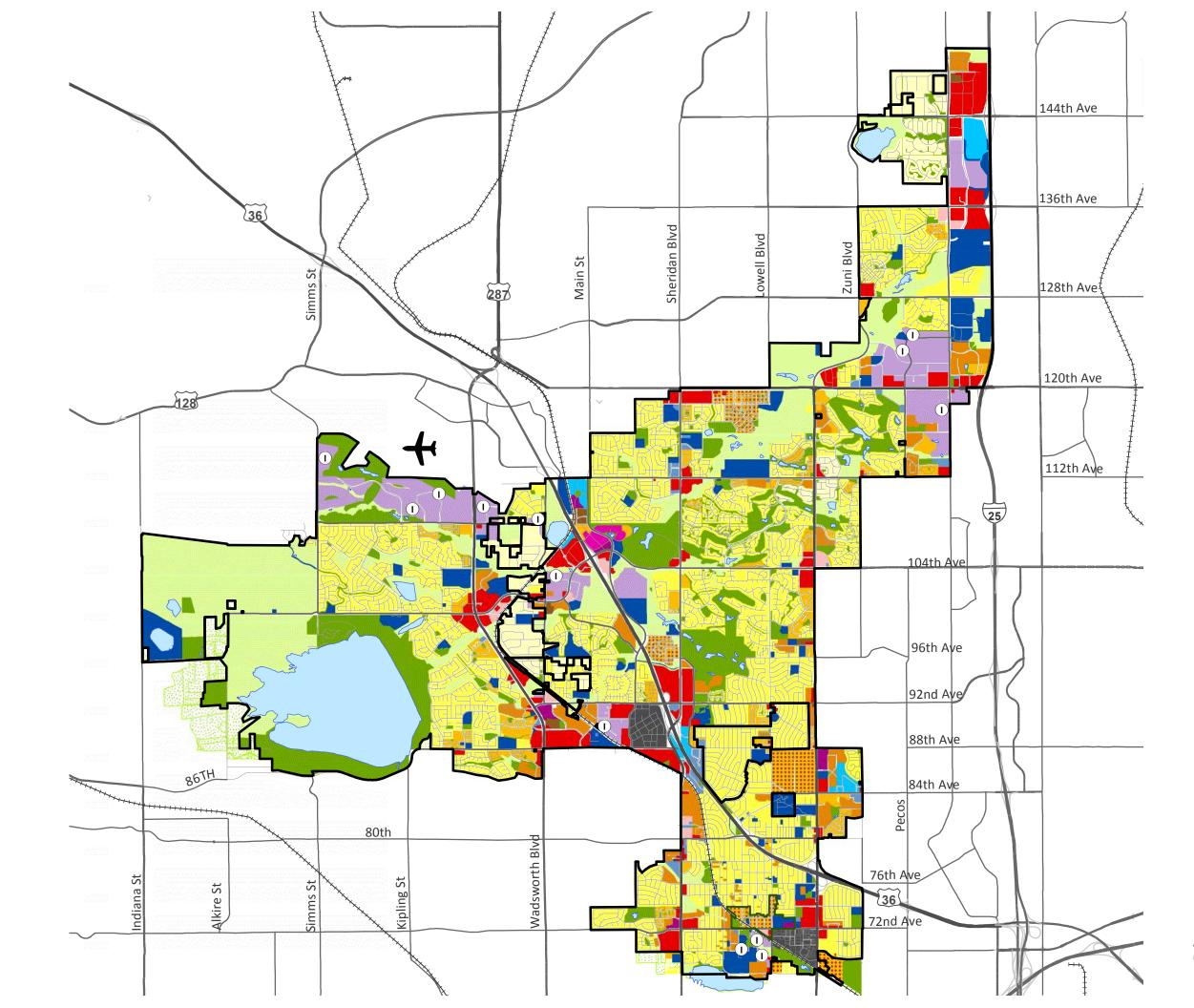


 $\frac{\text{Dwelling Units}}{\text{Total Site Acres}} = \frac{3 \text{ DU}}{1 \text{ acre}}$ 

Shown above, 3.0 DU/AC, where 3 dwelling units (DU) sit on one acre of gross site acreage.



Shown above, an FAR of 1.0 where a building with 4 floors of 10,000 square feet each (40,000 square feet total) sits on a parcel of 40,000 square feet gross site area.



#### Map 3-2. Land Use Diagram

Res	sidential Large Lot
Res	sidential Low Density
Res	sidential Medium Density
Sul	ourban Multi-Family
Urt	oan Multi-Family
Mix	ed-Use Neighborhood
Spe	ecific Area Plan
Em	ployment-Flex
Nei	ghborhood Office
Em	ployment-Office/Institutional Campus
Pul	olic/Quasi Public
Co	mmercial
Ser	vice Commercial
Co	mmercial Mixed-Use
Mix	ed-Use Activity Center
Par	ks/Golf Courses
Ор	en Space/Creek Corridor
Agı	ricultural/Conservation Area
l Lig	ht Industrial
Hai	ris Park Community Vision Plan
—— Hig	hway
—— Мај	jor Roads
Loo	cal Roads
····· Rai	Iroad
Wa	ter
We	stminster



#### PAGE INTENDED TO BE BLANK.



#### LAND USE CHARACTER TYPES

Land use character types are the tools used to define the city's vision and intent for development citywide. They provide overarching direction for land use on a specific site. For the majority of the city's established development, more specific uses are delineated on a property's approved Planned Unit Development (PUD), which must be consistent with the property's Comprehensive Plan land use designation. For properties that are conventionally zoned (such as Commercial C-1, Business B-1, etc.), the Westminster Municipal Code provides greater detail on specific uses permitted within each zoning district.

This section describes each of the land use character types shown in Map 3-2: Land Use Diagram. Each type is described by representative images and text, with a "Development Standards" table that addresses land use and development characteristics. Within the table, land uses are listed as:

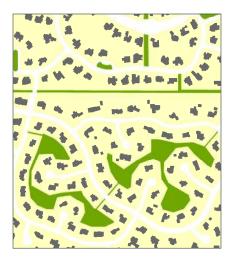
- **Primary.** Primary Uses are intended to be predominant and reflect either existing or anticipated land uses. These uses define the character of an area and support fiscal resilience as the city nears buildout. In residential character types, a listing of housing product types is provided to assist in interpretation of the classification. These product types are based on typical building patterns within Westminster relative to format and scale but do not distinguish housing tenure.
- Secondary. Upon substantial establishment of primary uses within a given character type, secondary uses may be considered. Secondary Uses are not intended to be dominant within a character type and are evaluated on a case by case basis to determine appropriateness. These uses may be limited based on the location and compatibility with adjacent land uses. Limitations may include building area or proportion of a project, recommended format or placement on a property. In general, secondary uses shall not exceed 25% of the land area of the character type. Secondary Uses may not be viable or appropriate on a given property but rather considered within the intent of the land use character type as it is applied across the city, the degree to which they will strengthen the viability of primary uses in the immediate area, and not overwhelm any one location with a preponderance of secondary uses.

Development characteristics in the table include maximum and minimum densities and/or floor area ratios (FARs), minimum lot size (for residential uses), and distribution of uses.

In addition to the uses described in each character type to follow, public/quasi-public uses—including government offices, police and fire stations, public and state-chartered schools, non-commercial agriculture, and places of worship—are permitted in all land use types except for park and open space classifications, subject to the development review process. Private schools and child care facilities are permitted in all residential land use types. Individual land uses may also be subject to additional review or permitting processes as required by the Westminster Municipal Code.

#### **Potentially Prohibited Uses**

A number of uses that rarely occur in Westminster are identified as potentially prohibited within any land use character type because such uses may have negative economic, social or physical impacts on existing and planned neighborhoods or community gathering locations. These uses include pawn shops, tattoo parlors, video and other arcades, night clubs, off-track betting, auction houses, thrift stores, massage parlors, used merchandise sales, day labor services, billiard/pool halls, gun shops, adult businesses, check cashing facilities, payday lending, dollar stores, and day labor services. These businesses generally are not permitted, but may be considered on commercial and mixed-use sites in select circumstances. Size of the proposed use, visibility of the use, and its proximity to economic growth areas (identified in Chapter 8), residential uses, parks and open spaces, and public or quasipublic uses are key considerations for such uses.



#### **RESIDENTIAL LARGE LOT**

This character type provides for single-family detached residences developed at densities lower than typically found in urban areas Residential Large Lot is generally appropriate in areas distant from activity centers where development characteristics feature large lots. This designation may serve as a transition between rural and more urban areas. The prevailing lot size on adjacent lots shall inform the allowable density on a given site.

Examples: Lexington, Quail Hill, Wadsworth Estates



#### Table 3-1. Residential Large Lot Development Standards

Land Use	
Primary Uses	Single-Family Detached Residences; Non-Commercial Agriculture
Secondary Uses	Non-Commercial Recreational Uses; Child Care Facilities; Group Homes
<b>Development Characteristics</b>	
Form and Guidelines	Buildings 1 to 2 stories (not including basements);
	Large setbacks;
	Large block pattern
Density	Typically 1.0 DU/AC but allowed up to 2.5 DU/AC where the adjacent established prevailing lot sizes are compatible.
Minimum Lot Size	17,500 square feet; may be reduced to 10,000 square feet where the adjacent prevailing lot pattern is compatible.

#### **RESIDENTIAL LOW DENSITY**

This character type provides primarily for single-family detached residences and paired homes. Residential Low Density is generally appropriate in locations outside of activity centers in areas where development characteristics are suburban. The prevailing lot size and densities on adjacent lots shall inform the allowable density on a given site.

Examples: Countryside, Harmony Park, Sheridan Green





#### Table 3-2. Residential Low Density Development Standards

Land Use	
Primary Uses	Single-Family Detached Residences; Paired Homes
Secondary Uses	Duplexes; Patio Homes; Townhomes; Group Homes; Non-Commercial Recreational Uses; Child Care Facilities; Senior Housing
<b>Development Characteristics</b>	
Form and Guidelines	Buildings 1 to 2 stories (not including basements);
	Front and rear setbacks sufficient to provide recreation/leisure space;
	Access to community parks, trails and/open space;
	Interconnected street system with alleys
Density	Typically up to 3.5 DU/AC; allowed up to 5.0 DU/AC upon City Council approval where the adjacent established prevailing lot sizes and densities are greater than 3.5 per gross acre.



#### **RESIDENTIAL MEDIUM DENSITY**

This character type accommodates a mix of housing types from single-family residences (attached and detached) and duplexes to townhomes. This designation is appropriate for bypassed parcels surrounded by existing development within one half-mile of activity centers and transit. Single-family homes are expected to be in alley-loaded format. This designation may be used as a transitional buffer between lower density residential uses and nonresidential uses, major roadways, or parks and open spaces. Sites 10 acres or greater are expected to incorporate a mix of different product types and reflect the spirit of a Mixed-Use Neighborhood. The prevailing lot size on adjacent lots as well as access to transit, employment and services shall inform the allowable density on a given site.

Examples: Connections, Gallery at the Ranch, Legacy Ridge Patio Villas



#### Table 3-3. Residential Medium Density Development Standards

Land Use	
Primary Uses	Single-Family Detached; Single-Family Attached; Paired Homes; Duplexes; Triplexes; Fourplexes; Patio Homes; Townhomes
Secondary Uses	Non-Commercial Recreational Uses; Child Care Facilities; Congregate Care Facilities; Senior Housing
<b>Development Characteristics</b>	
Form and Guidelines	Buildings 1 to 2 stories (not including basements), but allowed up to 3 stories where the existing established context is supportive;
	Setbacks sufficient for a degree of private open space on each lot, or for townhomes aggregated into a neighborhood scale park;
	Interconnected street system with alleys
Density	Typically up to 8.0 DU/AC; upon City Council approval allowed up to 12.0 DU/AC: (1) where located within a Focus Area identified in Chapter 8; or (2) within one-half mile of a transit station shown in Map 7-1; or (3) where the existing adjacent residential land uses are greater than 8.0 DU/AC. The analysis of compatibility for increased density shall include, but is not limited to the following factors: the presence of residential densities in the surrounding area greater than 8.0 DU/AC, the presence of commercial or mixed-use areas, or access to parks, trails, and open space.

#### SUBURBAN MULTI-FAMILY

This character type accommodates a mix of moderate density housing types including townhomes and multi-family housing. Suburban Multi-Family shall be located along arterial streets, adjacent to transit, and within or near activity centers with a mix of supportive uses. Suburban Multi-Family may function as an edge treatment around Focus Areas to provide a transition to lower density development. Suburban Multi-Family shall incorporate pedestrian and bicycle infrastructure with connectivity to adjacent commercial services, parks, open spaces, and trail systems.

Examples: Arbor Square, Keystone Place, Westcliff Apartments





#### Table 3-4. Suburban Multi-Family Development Standards

Multi-Family; Townhomes; Single-Family Attached
Non-Commercial Recreational Uses; Child Care Facilities; Congregate Care Facilities; Senior Housing
Buildings 1 to 3 stories but allowed higher along arterial streets or within Focus Areas;
Access to community parks, trails and/open space;
Engaged street orientation;
Network of connected streets
Maximum 18.0 DU/AC
2.5 gross acres for multi-family uses



#### **URBAN MULTI-FAMILY**

This character type accommodates a range of higher density housing types from townhomes to apartments, condominiums and similar higher density typologies. Urban Multi-Family shall be located along arterial streets, adjacent to high capacity transit (commuter rail, express bus), and activity centers, where supportive neighborhood-serving uses and employment opportunities are available. Parking areas should primarily be contained in structured parking or located underneath housing. Urban Multi-Family shall be located with pedestrian and bicycle infrastructure with connectivity to adjacent commercial services, parks, open spaces, and trail system.

Examples: Curate Orchard Town Center, MAA Promenade, Westglenn





Table 3-5. U	Jrban Mult	i-Family	Develop	pment St	tandards
--------------	------------	----------	---------	----------	----------

Land Use	
Primary Uses	Multi-Family; Townhomes; Senior Housing
Secondary Uses	Non-Commercial Recreational Uses; Child Care Facilities; Group Homes; Live/Work Units
<b>Development Characteristics</b>	
Form and Guidelines	Buildings 1 to 4 stories but allowed higher along arterial streets or within Focus Areas and, in all cases, lower heights on edge locations abutting lower density residential uses;
	Access to community parks, trails and/open space;
	Gridded street system;
	Engaged street orientation;
	Structured or tuck-under parking, with some on-street or surface parking
Density	Maximum 36.0 DU/AC
Minimum Lot Size	5.0 gross acres for multi-family

#### **MIXED-USE NEIGHBORHOOD**

This character type is intended for inclusive neighborhoods with a mix of residential and supportive non-residential uses in a walkable, pedestrian-oriented, village development pattern. Housing types range from medium and small-lot single-family homes to multifamily housing. Mixed or non-residential uses shall be blended with residential development to include offices, personal/business services, retail, and live/work development. An interconnected grid of streets, pedestrian connections and public parks is emphasized. Mixed-Use Neighborhoods incorporate high quality architecture and design elements such as enhanced streetscapes, parks and plaza spaces, and buildings featuring a street orientation. Single-family homes are expected to be in alley-loaded format. The maximum density and intensity for this designation may be applied to an entire master planned development on contiguous parcels with the Mixed-Use Neighborhood designation as opposed to specific sites.



Examples: Bradburn Village, Hyland Village



Table 3-6.         Mixed-Use Neighborhood Development Standards
---

Land Use	
Primary Uses	Single-Family Detached; Single-Family Attached; Townhomes; Professional Offices; Personal Services; Retail Commercial; Live/Work Units
Secondary Uses	Multi-Family; Non-Commercial Recreational Uses; Senior Housing; Child Care Facilities; Live Entertainment; Assembly Uses
<b>Development Characteristics</b>	
Form and Guidelines	Predominantly 1 to 2 stories but up to 4 stories at key edge locations where higher density is compatible;
	Civic, park and recreation spaces located throughout the neighborhood;
	Limited use of boundary walls, and internal fencing is predominantly open;
	Engaged street orientation, including at entrances;
	Alley-loaded format within a gridded street network;
	Blocks feature a mix of housing types
Density	Maximum 18.0 DU/AC
Density	Maximum 18.0 DU/AC



#### **MIXED-USE ACTIVITY CENTER**

This character type establishes future activity centers in the city with access to transit and amenities. Uses may include a mix of residential, retail, office and hotel uses. Along pedestrian-oriented street frontages, ground floor uses should be active, such as retail stores, restaurants, and cafes. A vertical mix of uses is encouraged with retail at the ground level and office, hotel and/or residential on upper floors. Parking is typically structured or below grade, with minimal surface parking and which should be located away from public view. Auto-oriented uses and new standalone uses with drive-throughs are not permitted.

Examples: Downtown Westminster, The Promenade



#### Table 3-7. Mixed-Use Activity Center Development Standards

Land Use	
Primary Uses <sup>1</sup>	Multi-Family; Townhomes; Professional Offices; Personal Services; Retail Commercial; Live/Work Units; Eating Establishments; Hotels
Secondary Uses	Senior Housing; Medical Facilities; Child Care Facilities; Microbreweries; Live Entertainment
<b>Development Characteristics</b>	
Form and Guidelines	Buildings 1 to 4 stories where abutting lower density residential, but allowed higher along arterial streets, adjacent to major transit centers, or within Focus Areas;
	Parking at rear, below grade or in structures;
	Direct linkages between residential and commercial uses;
	Gridded street network;
	Engaged street orientation
Density	Maximum 36.0 DU/AC <sup>2</sup>
Floor Area Ratio	Minimum 0.75 FAR Residential and Commercial;
	Maximum 2.5 FAR Residential and Commercial <sup>3</sup>

<sup>1</sup> Auto-oriented uses and stand-alone uses with vehicle drive-throughs are prohibited, however, formerly established drive-through uses may be permitted within a larger new development where buildings engage the street and the drive-through use is screened from view.

<sup>2</sup> Greater density may be allowed pursuant to adoption of a Specific Plan, see Chapter 9, Section 9.6.

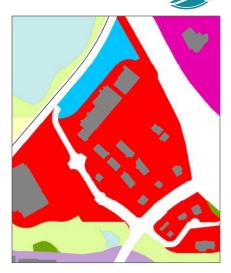
<sup>3</sup> Greater maximum FAR may be permitted if otherwise determined by Specific Plan.

#### COMMERCIAL

This character type serves a variety of neighborhood and regional commercial needs and can be comprised of retail stores, eating establishments, banks, supermarkets, and business and professional offices. This character type is primarily intended for retail commercial uses, however, two sub-types of Commercial exist: Service Commercial and Commercial Mixed-use, which are further described below. This section describes the predominant Commercial character type.

Retail uses shall be located within walking distances of residential neighborhoods or in areas where retail uses are already established. Smaller-scale neighborhood commercial development is allowed on collector streets.

Auto service stations, convenience stores, drive-through facilities, and other similar uses may be permitted when incorporated into a larger commercial development but may be limited in quantity and scale and may be prohibited in locations that directly abut residential uses, public/quasi-public or institutional uses, or parks and open spaces if their impacts cannot be sufficiently mitigated. Where allowed, such facilities shall use contextual architectural design and be compatible with surrounding uses. Additionally, the site design shall orient outdoor activities such as gas pumps, lighting, outdoor menu boards and speakers, and vacuums away from residences. Such uses shall incorporate provisions on-site for changing vehicle technologies.





Examples: Country Club Village, Walnut Creek, Westminster Plaza

Land Use	
Primary Uses	Retail Stores; Eating Establishments; Banks; Supermarkets; Professional Offices
Secondary Uses	Auto-Oriented Uses; Stand-alone uses with vehicle drive- throughs; Hotels; Child Care Facilities; Microbreweries; Live Entertainment; Medical Facilities
<b>Development Characteristics</b>	
Form and Guidelines	Buildings 1 to 3 stories depending on context, however, certain secondary uses may allow greater height;
	Parking preferred at rear, though some parking in front is typical;
	Direct linkages between residential and commercial uses;
	Employee and customer amenity spaces
Floor Area Ratio	Maximum 0.45 FAR

#### Table 3-8. Commercial Development Standards



#### SERVICE COMMERCIAL

Locations identified for Service Commercial on the Land Use Diagram, allow the Commercial character type uses but also accommodate stand-alone auto-oriented and general commercial uses including auto sales and service, self-storage, nurseries, and wholesale establishments with a lesser degree of limitations as compared to the Commercial character type. High standards for architecture apply to such uses to ensure compatibility with other types of development. Development is generally limited to arterial streets away from gateway locations and major intersections.

Examples: Church Ranch Crossing, Quail Crossing



#### Table 3-9. Service Commercial Development Standards

Land Use				
Primary Uses	Auto-oriented uses including sales and services; Convenience Stores; Wholesale; Nurseries; Retail Stores; Eating Establishments; Banks			
Secondary Uses	Rental Car Facilities; Automotive paint/body repair facilities; Self-Storage; Child Care Facilities; Live Entertainment			
<b>Development Characteristics</b>				
Form and Guidelines	Buildings 1 to 2 stories, however, certain secondary uses may allow greater height;			
	Loading, service or storage areas screened from view;			
	Employee and customer amenity spaces			
Floor Area Ratio	Maximum 0.35 FAR			

#### **COMMERCIAL MIXED-USE**

This is a commercial character type, however, the Land Use Diagram has designated locations where a commercial property may support the concepts of the 2040 Comprehensive Plan by adding residential uses to activate commercial areas and contribute to revitalization of commercial corridors. Stand-alone commercial use or a combination of residential with commercial use is permitted. Where residential development is proposed, a mix of uses is required to achieve the maximum allowed density with a minimum 0.10 FAR of commercial use (retail, offices or personal/ business services). Vertical mixed-use is preferred; however, where not feasible, residential development may be horizontally integrated with commercial uses up to 24 units per acre within an ODP. Parking should be located behind buildings, below grade or in structures to ensure active uses face onto public streets. New autooriented uses and drive-throughs are not permitted when a mixeduse project includes residential uses.

Examples: Orchard Town Center, Shoenberg Farm

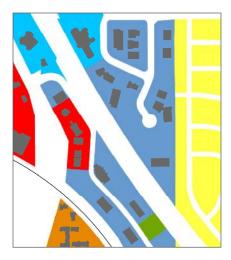




Land Use				
Primary Uses	Multi-Family; Townhomes; Single-Family Attached; Professional Offices; Personal Services; Retail Commercial; Live/Work Units; Eating Establishments			
Secondary Uses	Hotels; Senior Housing; Medical Facilities; Auto-Oriented Uses <sup>1</sup> ; Child Care Facilities; Microbreweries; Live Entertainment			
<b>Development Characteristics</b>				
Form and Guidelines	Buildings 1 to 3 story depending on context where abutting lower density residential but allowed higher along arterial streets or in Focus Areas;			
	Parking at rear, below grade or in structures;			
	Direct linkages between residential and commercial uses;			
	Engaged street orientation;			
	Employee and customer amenity spaces			
Density	Maximum 24.0 DU/AC (horizontal mixed-use);			
	36.0 DU/AC (vertical mixed-use)			
Floor Area Ratio	Minimum 0.10 FAR Commercial with Residential			
	Maximum 2.0 FAR			

#### Table 3-10. Commercial Mixed-Use Development Standards

<sup>1</sup> New auto-oriented uses are not permitted as part of a mixed-use project that includes residential uses.



#### **NEIGHBORHOOD OFFICE**

This character type accommodates offices for medical, legal, banking, insurance, and similar professional office uses. This designation is intended to be compatible with abutting residential and other sensitive uses. A limited amount of retail uses integrated into the office building is permitted as a portion of the project gross floor area, or GFA.

Examples: Sheridan Park, Westpark Center







#### Table 3-11. Neighborhood Office Development Standards

Land Use				
Primary Uses	Professional Offices			
Secondary Uses <sup>1</sup>	Support Commercial (eating establishments; pharmacies, personal and business services, office supply); Medical Facilities			
<b>Development Characteristics</b>				
Form and Guidelines	Buildings 1 to 3 story however certain primary uses may be allowed greater height;			
	Maximum 15% of GFA support commercial uses or 10,000 square feet, whichever is less;			
	Employee and customer amenity spaces			
Floor Area Ratio	Maximum 0.35 FAR			

<sup>1</sup> May be allowed through the city's development review process when developed in conjunction with, and accessory to, office buildings.

#### **EMPLOYMENT - FLEX**

This character type provides and protects land for flexible employment uses including offices, research and development facilities, and supportive uses. In general, office uses predominate this category. Light industrial uses (including warehouses, distribution, and wholesalers) may be allowed when located away from residential areas and adequately buffered from sensitive land uses, as shown in Map 3-2, or Flex/Light Industrial designated locations in the prior Comprehensive Plan. Manufacturing and assembly space is permitted when inclusive of storefront/showroom space for offices, sales or customer service. Uses that create objectionable levels of noise, vibration, odor, glare or hazards are not permitted. Outdoor storage must be screened from view. Hotel uses that support employment uses may be permitted through a master planned development. Support commercial uses integrated into employment buildings are permitted up to 10% of GFA. The city may impose stricter design standards for more intense uses.

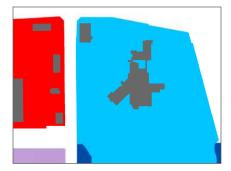


Examples: Church Ranch Corporate Center, Park Centre, Westmoor



Table 3-12. Employment - Flex Development Standards

Land Use				
Primary Uses	Professional Offices; Research and Development Labs; Flex Office; Incubator Space			
Secondary Uses	Manufacturing; Warehousing; Fabrication; Repair Shops; Wholesale Distributors; Production; Medical Facilities; Hotels; Support Commercial (eating establishments, pharmacies, business services, office supply)			
<b>Development Characteristics</b>				
Form and Guidelines	Buildings 1 to 4 stories but may be allowed higher in Focus or Transition Areas or where adjacent to expressways;			
	Employee and customer amenity spaces;			
	Loading, service or storage areas screened from view;			
	Architectural detailing for elevations within public view;			
	Maximum 10% of GFA for support commercial or 15,000 square feet, whichever is less			
Floor Area Ratio	Maximum 1.0 FAR (primary uses)			
	Maximum 0.5 FAR (standalone secondary uses)			





#### **EMPLOYMENT - OFFICE/INSTITUTIONAL CAMPUS**

This character type identifies areas where destination employment and institutional uses are appropriate. These areas are located along major transportation corridors with high visibility and accessibility. Employment uses are emphasized, including high-rise or campuslike office developments, medical centers, and supportive research and development uses. Accessory or small-scale supporting retail or personal/business service uses integrated into office buildings are permitted up to 10% of GFA. Hotel uses that support employment uses may be permitted through a master planned development. Strategically located assisted living/long term care facilities may be permitted through a master planned development where a fullservice community hospital is established, subject to resource and infrastructure availability, and such residential uses may be limited in consideration of the composition of the employment area and sensitivity of adjacent uses. The desired type of development is multistory buildings served by a mix of structured and surface parking.

Examples: Circle Point, St. Anthony North

······································					
Land Use					
Primary Uses	Professional Offices; Research and Development Labs; Hospitals; Medical Facilities				
Secondary Uses	Hotel; Manufacturing <sup>1</sup> ; Warehouse <sup>1</sup> ; Production <sup>1</sup> ; Support Commercial (eating establishments, pharmacies, business services, office supply); Overnight Stays; Rehabilitation Facilities; Hospice; Long-Term Nursing/Care Facilities (up to 18.0 DU/AC)				
<b>Development Characteristics</b>					
Form and Guidelines	Buildings 2 to 6 stories but may be allowed higher in Focus Areas or adjacent to expressways;				
	Maximum 10% of GFA for support commercial or 15,000 square feet whichever is less;				
	Buildings arranged to create a walkable environment;				
	Limited surface parking;				
	Employee and customer amenity spaces;				
	Loading, service or storage areas screened from view				
Floor Area Ratio	Minimum 0.3 FAR				
	Maximum 2.0 FAR				

			-		-
Table 2 12	Employment	<ul> <li>Office/Institutional</li> </ul>	Compus	Dovolonmont	Standarda
Idule 3-13.	EIIIDIOVIIIeIIL	- Unice/institutional	Callibus	Development	Stanuarus

<sup>1</sup> Max 10% of GFA for manufacturing, warehouse, and/or production uses unless otherwise authorized by City Council

#### **OPEN SPACE/MAJOR CREEK CORRIDOR**

This character type identifies publicly-owned and managed areas preserved for passive recreational use and protection of natural habitat. Passive public use includes hiking, biking, nature study, and photography. Open spaces may include scenic vistas, floodplains, trail corridors, farmlands, and highly visible natural areas. These lands are preserved and managed in a natural condition. Major Creek Corridors are locations within the 100-year floodplain located on private land. Flood corridor areas remain undeveloped to protect property from flood damage, and to preserve the riparian habitat and wildlife associated with the area.

#### **PARKS/GOLF COURSES**

This character type applies to public or private parks, golf courses or greenbelts. These lands serve both active and passive recreation needs of the community with play areas, fields, trails and natural features, and amenities.

#### **PUBLIC/QUASI-PUBLIC**

This character type is intended for uses related to general community services, such as public safety facilities, schools and institutions of higher learning, child care facilities, places of worship, community centers, hospitals, municipal facilities, and cemeteries. Future public and quasi-public uses such as private schools, places of worship and recreation facilities, although not shown specifically on the Land Use Diagram, are generally allowed in all residential character types subject to city review and approval.

#### **AGRICULTURE/CONSERVATION AREA**

This character type is identified only in locations outside of municipal boundaries to inform consideration of future annexation requests. These areas provide for preservation of crop agriculture, ranching and related agri-business practices. Where residential uses are permitted, densities should be sufficiently low to allow continuation of agricultural uses. Limited commercial uses directly serving agricultural uses such as farmers markets, feed stores, nurseries, and agri-tourism facilities may be permitted.











#### RELEVANT PLANS

The following plans are incorporated by reference and are not repeated in detail:

- Transportation & Mobility Plan
- Sustainability Plan
- Specific Area Plans

See complete list of plans and policy documents in Ch. 9.

#### **CROSS-CUTTING TOPICS**



### 3.3 GOALS & POLICIES

The following goals and policies provide direction for all aspects of physical planning. Goals are defined as desired ideals and a value to be sought. Policies articulate a course of action that guides governmental decision making to meet the goal. To further define how policies can be implemented in the short- and long-term, specific strategies can be found in the Implementation Action Plan. They are not inclusive of all actions and options.

#### **BALANCED LAND USES**



Goal LU-1 Achieve a balance of uses in the city, including employment, residential, cultural, destination attractions, and retail, as well as a full range of amenities necessary to support a vibrant and resilient community.

- 1.1 Ensure land uses and zoning districts are consistent with the Land Use Diagram in Map 3-2 and land use character types in Section 3.2.
- 1.2 Evaluate the impact of new development to the city's future water supply and infrastructure system, considering land use, intensity, and proposed conservation measures.

#### Goal LU-2 Support a broad range of employment, service, and office land uses to strengthen the city's economic base and opportunities for economic growth.

- 2.1 Continue to diversify commercial, light industrial, and institutional uses in the city to insulate the city's fiscal base from downturns in individual markets.
- 2.2 Promote the development of employment uses in areas with convenient access to commercial and business services, employee housing opportunities, transit, and mixed-use-activity centers with an emphasis on Focus Areas and employment-oriented Transition Areas.
- 2.3 Provide opportunities for greater use of flex employment spaces through appropriately mapped land use character types.
- 2.4 Support options for home-based work activities including accessory dwelling units and live/work units through updates to codes and design standards.



# Goal LU-3 Foster a sustainable mix of commercial and institutional uses accessible to neighborhoods and business districts.

- 3.1 Establish and support community and neighborhood activity centers that provide access to commercial and professional services, dining and shopping options, and an identifiable center (public space, intensification or focus of activity within a defined area).
- 3.2 Attract experiential retail uses to the city that draw additional businesses, development investment, employers, and visitors.
- 3.3 Support the Neighborhood Unit concept through characteristics of a 20-minute neighborhood, where residents have access to retail services, schools, and other services.

#### 20-MINUTE NEIGHBORHOOD

20-minute neighborhoods are places where residents have easy, convenient access to many of the places and services they use daily including grocery stores, restaurants, schools, and parks. They are characterized by an accessible mix of commercial, recreational, civic, and residential uses that are generally within a one-mile walking distance.

# FOCUS AREAS AND ACTIVITY CENTERS

# Goal LU-4 Create and foster unique districts and internally cohesive employment and activity areas throughout the city.

- 4.1 Ensure that commercial and business centers have a distinct identity and character, and are generally compatible through cohesive site planning, landscaping, and architectural design.
- 4.2 Encourage local, unique shopping and dining options, particularly in Focus and Transition Areas and smaller, mixed-use neighborhood centers like those in Bradburn Village.
- 4.3 Encourage the establishment and intensification of activity centers that provide a mix of uses, transit, and attractive, walkable environments.

#### Goal LU-5 Cultivate activity centers that create a sense of place and concentrated nodes to support transit per the Transportation and Mobility Plan.

- 5.1 Integrate a range of housing types, supportive commercial uses, and ample public amenities and spaces to create and reinforce neighborhood units.
- 5.2 Encourage a mix of uses in the heart of activity centers. Providing an active frontage along major pedestrian connections and corridors should be a priority.
- 5.3 Create a sense of place both through placement of active uses and through the design of frontages, plazas and the public realm.

#### LEED (LEADERSHIP IN ENERGY AND ENVIRONMENTAL DESIGN)

"LEED" is a rating system that integrates the principles of smart growth, urbanism, and green building into a national system for neighborhood design. LEED certification provides independent, third-party verification that a development's location and design meet accepted high levels of environmentally responsible, sustainable development.

#### SUSTAINABLE DESIGN

Goal LU-6 Encourage sustainable design practices and construction in all aspects of physical planning in the city, with a focus on site, landscape, and building design. (Also see conservation and sustainability goals in Ch. 2: Utilities and Resources)

- 6.1 Promote development that is walkable, accessible to transit, and supportive of the locational concepts of LEED-ND (Neighborhood Development) through the Neighborhood Unit concept and 20-minute communities.
- 6.2 Encourage a resilient, equitable, and reliable energy future powered by renewable energy as described in the Westminster Sustainability Plan.
- 6.3 Perpetuate the legacy of Westminster's natural resources by conserving and maintaining thriving natural systems and enhancing city infrastructure.
- 6.4 Integrate and implement sustainable design principles throughout the Westminster Municipal Code, Sustainability Plan, and future planning efforts to include waste management, building safety, energy efficiency, universal design, and access for pedestrians and bicyclists.
- 6.5 Encourage green building practices to the extent practicable and financially feasible, including elements such as green infrastructure, energy efficiency, solar access, and construction techniques to ensure resistance to moisture, wind, and fire damage.

#### Goal LU-7 Develop a built environment that is integrated with open spaces and allows for the preservation of natural areas and creek corridors.

- 7.1 Pursue development patterns that can preserve open space lands and natural areas.
- 7.2 Limit impact to water quality and natural habitat through land acquisition, watershed protection, and annexations adjacent to Standley Lake and other water resources.
- 7.3 Integrate the parks, open space, and trails network into new development, infill, and redevelopment areas to encourage walkable neighborhoods with access to parks and trails.





#### DEVELOPMENT STANDARDS

Goal LU-8 Support a consistent and predictable development process with a high level of clarity in standards, combined with innovative development practices.

- 8.1 Maintain land development regulations and processes that result in quality development and address needs and concerns of the community.
- 8.2 Increase transparency to the greater community through opportunities to learn about new development at an early stage and codify design standards in an accessible format.
- 8.3 Incorporate concern for long-term costs of maintenance for owners and/or tenants in the development of new standards relative to sustainability, resiliency, and energy.

# Goal LU-9 Maintain the city's high-quality design and development character.

- 9.1 Promote excellence in site planning, architecture, and the design of landscaping, lighting and signage in all types of development by means of design standards for each type of use.
- 9.2 Use development standards and guidelines to promote development of neighborhood units with access to amenities and services, and ensure high quality of design.
- 9.3 Encourage development that maintains the enhanced public realm and architectural character of the community while considering limited natural resources and issues of diversity, equity, and inclusivity.
- 9.4 Provide pedestrian-oriented and accessible amenities and design in new development, such as outdoor seating, plazas, public art, ground-floor retail, shade facilities, and enhanced transit shelters and amenities.

REGIONAL COLLABORATION

Goal LU-10 Coordinate planning efforts with surrounding communities, counties, regional agencies, and special districts to support regional needs.

- 10.1 Ensure new development and land uses are consistent with applicable area and regional plans and regulations.
- 10.2 Work with Jefferson County to ensure existing development and proposed development is compatible with Rocky Mountain Metropolitan Airport operations.
- 10.3 Continue to work with partnering communities in the Denver Regional Council of Governments Mile High Compact to plan for the long-term growth vision established by the Metro Vision 2040.
- 10.4 Consider strategic annexations on a case-by-case basis, taking into consideration alignment with city objectives, fiscal impacts, viability of municipal services within accepted standards, availability of infrastructure and utilities to serve the area, connectivity between new developments, economic diversity, and compatibility of land uses with contiguous development. See Appendix A Annexation Analysis.
- 10.5 Actively participate in regional efforts to address issues of housing affordability and homelessness through initiatives that integrate land use and transportation planning, as well as access to employment, education, and health services in a comprehensive manner.
- 10.6 Work with Adams County and/or Hyland Hills Parks and Recreation District to identify potential park and recreation sites for unincorporated areas south of 92nd Avenue.

## TRANSPORTATION, MOBILITY, AND CONNECTIONS

This chapter provides an overview of Westminster's transportation network including services and infrastructure, with a more detailed evaluation of the current and future conditions of Westminster's transportation network included in the Transportation & Mobility Plan (TMP). This chapter also includes transportation-supportive goals and policies relevant to the Comprehensive Plan; additional goals policies, and strategies are established in related plans including the TMP, Parks, Recreation & Libraries Plan, and Sustainability Plan. The most current transportation-related data, goals and actions included in the Comprehensive Plan will be reflected in the TMP, superseding those listed in the Comprehensive Plan. The Comprehensive Plan will be updated periodically to reflect the current TMP.

WESTMINSTER'S TRANSPORTATION VISION

Westminster is supported by an inclusive and equitable multimodal transportation network that provides safe and well-connected transportation and mobility choices to connect all people to local and regional destinations.

This transportation vision was developed as part of the Transportation & Mobility Plan.

#### **CROSS-CUTTING TOPICS**



### 4.1 GOALS & POLICIES

The following seven goals were created through the development of the TMP, using elements of existing transportation plans, Westminster's Strategic Plan, community and staff input, and transportation industry best practices.

The goals will help guide the development of policies, recommendations, and implementation. The goals will also be used to inform the prioritization of projects and resources.

- **Connect:** Develop a comprehensive multimodal transportation network that includes convenient, safe, and accessible transportation options for all and integrates land use.
- **Thrive:** Support the community's economic resilience, environment, public health, and quality of life for all community members.
- **Protect:** Reduce traffic-related deaths and injuries by improving the safety and comfort for all modes of transportation.
- **Maintain:** Maintain the city's transportation assets and optimize the use of the transportation network.
- Fund: Pursue revenue resources to build, maintain, and operate new and existing transportation infrastructure and services.
- Collaborate: Identify and utilize opportunities to coordinate projects and funding with local, regional, state, and private partners.
- **Innovate:** Apply creative, sustainable, and cost-effective solutions to address transportation and mobility needs.

The Comprehensive Plan will be updated periodically to mirror any revisions to the goals or policies in the TMP.

This section provides comprehensive planning policies to move each TMP goal forward, in addition to the policies, strategies, and actions established in the TMP. Goals are defined as desired ideals and a value to be sought. Policies in this Comprehensive Plan articulate a course of action that guides governmental decision making to meet the goal. To further define how to achieve the goals and how policies can be implemented in the short- and long-term, specific strategies can be found in the Implementation Action Plan, a companion document to the 2040 Comprehensive Plan.





#### CONNECT

Goal TM-1 Develop a comprehensive multimodal transportation network that includes convenient, safe, and accessible transportation options for all and integrates land use.

- 1.1 Implement safe and connected access for all users, regardless of age, ability, or mode of travel, as described in the Complete Streets policy in the TMP.
- 1.2 Continue development of a multimodal transportation network that supports the movement of people, goods, and services.
- 1.3 Develop a safe, comprehensive, and connected onand off-street bicycle network consistent with the TMP recommendations.
- 1.4 Create and enhance a safe and accessible pedestrian network that ensures walkability and connectivity within the city and to adjacent communities.
- 1.5 Build new development and retrofit existing infrastructure and services to accommodate all modes of transportation to ensure accessibility, connectivity, and safety.
- 1.6 Recognize the importance of regional and local partnerships to connect adjacent communities.
- 1.7 Ensure private partners support access to transit, sidewalk and trails through implementation of first and last mile connections and services.
- 1.8 Continue corridor planning efforts to correlate existing community needs, future development and the functional integrity of the key travel corridors.



#### THRIVE

Goal TM-2 Support the community's economic resilience, environment, public health, and quality of life for all community members.

- 2.1 Link new development to safe and accessible sidewalks that connect to adjacent bus stops and community destinations and amenities.
- 2.2 Provide a transportation network that supports the reliable movement of goods and services.
- 2.3 Incorporate transit stops into the design and function of adjacent land uses and through other placemaking opportunities.

#### NORTHWEST RAIL

The first section of the Northwest Rail, known as the B Line, currently operates between Denver and Westminster Station, RTD continues to identify options to extend Northwest Rail up to 35 miles through Broomfield. Louisville, and Boulder to Longmont. A station is planned at 88th Avenue adjacent to Downtown Westminster and a station has been studied in the vicinity of Church Ranch. The timing to establish this service as well as the frequency of operations will determine when and what types of land use changes may be appropriate around these stations to support the goals of this and other chapters of the Plan.

#### FIRST AND LAST MILE

Travel to/from a transit stop or station is just as important as the transit trip. If potential transit riders are unable to access a stop or station due to poor infrastructure quality or missing pedestrian or bicycle connections, transit becomes ineffective. More communities, including Westminster, are focusing on ways to improve the first and final mile transportation options for transit users to ensure they can easily access stops and stations. RTD, in coordination with agencies and jurisdictions, including Westminster, developed a First and Last Mile Strategic Plan which identifies way to improve first and final mile trips.

- 2.4 Create a strong sense of entry into and passage through the city at key locations and along key corridors identified on Map 7-1.
- 2.5 Develop and maintain enhanced, cohesive streetscaping along major corridors, with consideration of the visual and physical character.
- 2.6 Provide and improve transportation options that protect the environment, support public health, and enhance the quality of life for residents and businesses.
- 2.7 Explore and identify partnerships to implement strategies that ensure socially equitable transportation.

#### PROTECT

Goal TM-3 Reduce traffic-related deaths and injuries by improving the safety and comfort for all modes of transportation.

- 3.1 Implement street design and improvements that enhance safety and comfort for all users.
- 3.2 Ensure existing and future transportation improvements support accessibility for all users by meeting or exceeding standards including the Americans with Disabilities Act.
- 3.3 Coordinate within the city and with other agencies to reduce and eliminate traffic deaths and severe injuries across all modes, as identified in the TMP and Vision Zero plans, goals, and initiatives.

#### MAINTAIN

### Goal TM-4 Maintain the city's transportation assets and optimize the use of the transportation network.

- 4.1 Invest in the maintenance of the city's transportation system and supporting infrastructure and technology.
- 4.2 Incorporate Transportation Demand Management (TDM) programs and strategies that maximize existing transportation infrastructure (including the power and broadband utilities within rights of way), as part of development plan review and implementation, capital improvements programming, and preparation of specific and area plans and corridor plans.
- 4.3 Ensure development is supported by appropriate vehicle and bicycle parking requirements as defined in city plans and standards.



#### FUND



## Goal TM-5 Pursue revenue resources to build, maintain, and operate new and existing transportation infrastructure and services.

- 5.1 Leverage existing partnerships and pursue new opportunities to maximize funding to improve transportation infrastructure, programs, and services.
- 5.2 Pursue new, sustainable, and innovative revenue resources for transportation infrastructure, programs, and services.
- 5.3 Require new development to provide multimodal transportation improvements necessary to accommodate trips generated by the project.



#### COLLABORATE

Goal TM-6 Identify and utilize opportunities to coordinate projects and funding with local, regional, state, and private partners.

- 6.1 Coordinate with other agencies, such as CDOT, RTD, DRCOG, and adjacent communities, to implement a seamless and safe multimodal transportation network, as identified in the TMP.
- 6.2 Coordinate with public and private partners to support access to transit through implementation of first and last mile connections and services.
- 6.3 Pursue partnership and funding opportunities to expand and improve the transit network and service.

#### INNOVATE

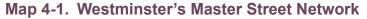
Goal TM-7 Apply creative, sustainable, and cost-effective solutions to address transportation and mobility needs.

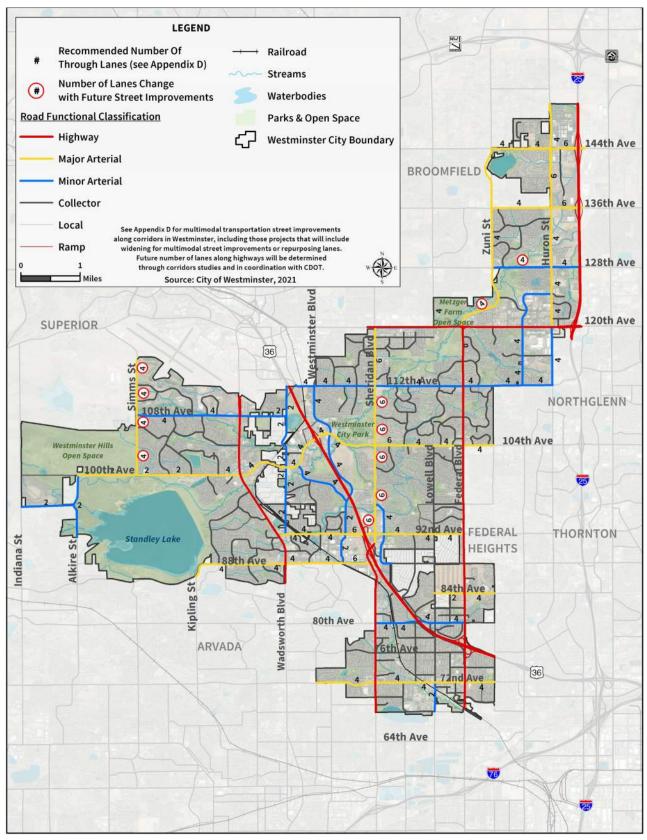
- 7.1 Explore and evaluate emerging technologies and their potential role in advancing Westminster's transportation system and maintenance of assets.
- 7.2 Pursue creative partnerships and funding sources to implement innovative transportation technologies.



#### TRANSPORTATION DEMAND MANAGEMENT (TDM)

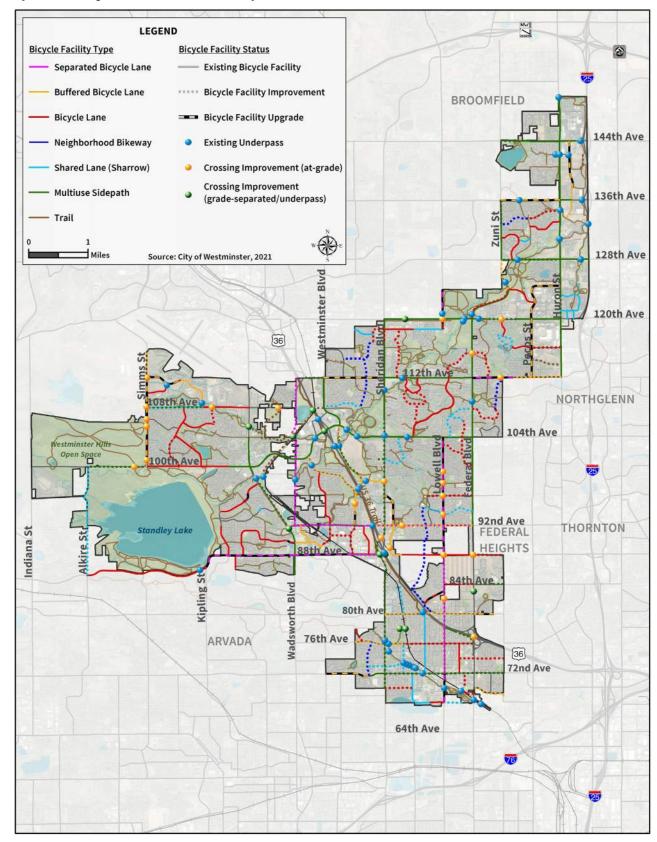
Transportation Demand Management (TDM) refers to strategies, policies, and programs that help people use the transportation system more efficiently, while reducing traffic congestion, vehicle emissions, and fuel consumption. By providing transportation options and amenities, TDM can encourage the use of modes of transportation other than single-occupant vehicles.





Transit, bicycle and pedestrian, other as well as additional details such as lane counts and street cross sections are found in the Transportation & Mobility Plan.

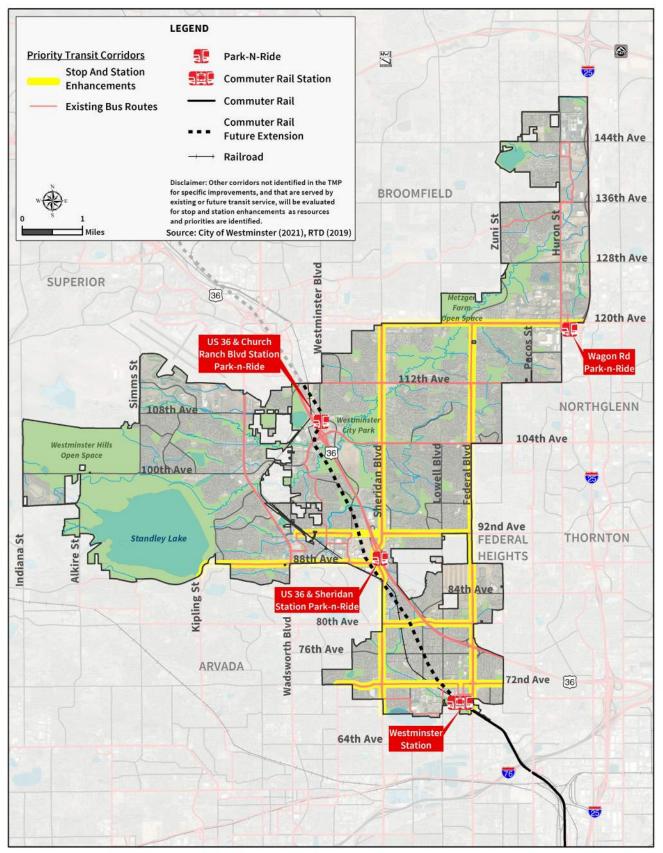




#### Map 4-2. Bicycle Network and Improvements

Lane counts and street cross sections will be found in the Transportation & Mobility Plan.





## HEALTH, WELLNESS, AM COMMUNITY SERVICES

Westminster promotes a high quality of life and fosters a safe, inclusive, and healthy community. Key elements of this include opportunities for residents, visitors and employees to improve their personal wellness-physically, emotionally and intellectually—as well as public safety services to support the city's neighborhoods and activity centers. Promoting arts and culture is also part of the city's overall strategy to create a unique sense of place. Poverty, food insecurity, affordable housing, and homelessness continue to be a challenge to overall quality of life, resilience, and sense of community in Westminster and this Plan, as well as the Sustainability Plan and various city programs, identify strategies to support vulnerable populations. Many of these objectives are achieved through collaborative partnerships with public, private or nonprofit entities. This chapter supports the Healthy Places plan cornerstone and establishes a policy framework for the management of Westminster's parks, open space, recreation and libraries, arts and culture, and public safety to ensure the city's core services continue to support the needs of the community.

### 5.1 GOALS & POLICIES

The following goals and policies provide direction for all aspects of physical planning. Goals are defined as desired ideals and a value to be sought. Policies articulate a course of action that guides governmental decision making to meet the goal. To further define how policies can be implemented in the short- and long-term, specific strategies can be found in the Implementation Action Plan.

#### **RECREATION AND LITERACY**



### Goal HWS-1 Provide convenient recreational, wellness and literacy opportunities for all Westminster residents.

- 1.1 As new development occurs, evaluate opportunities to contribute to the provision and maintenance of adequate parks, recreation facilities, libraries, and open spaces to meet the needs of its new residents and minimize level of service impacts to existing parks, recreation and library facilities.
- 1.2 Encourage design options that allow community gathering spaces in central locations in support of the Neighborhood Unit concept that are capable of supporting cultural and recreational activities appropriate to the area.
- 1.3 Ensure equitable access to recreation, wellness, and literacy through partnerships with Apex Parks & Recreation District, Adams County, Hyland Hills Parks & Recreation District, Jefferson County, and Anythink Libraries.

#### PARK LAND

Goal HWS-2 Provide new smaller, high quality parks that address the need of high-density and mixed-use developments.

- 2.1 Promote the development of park facilities that encourage pedestrian and bicycle access, provide a range of services and meet the needs of a variety of all ages and abilities.
- 2.2 Plan for new parks and civic spaces in Focus Areas as build out continues that support redevelopment efforts and add to the image of the city.

#### WELLNESS AND HEALTHY LIVING

## Goal HWS-3 Support access to healthy and culturally relevant food and other support services.

- 3.1 Encourage local food production and other supportive actions identified in the Sustainability Plan.
- 3.2 Encourage improved access to healthy foods.
- 3.3 Incentivize community agricultural production, green space, gardening, and healthy food outlets in housing developments.



#### OPEN SPACE AND TRAILS

Goal HWS-4 Ensure access to and maintenance of the city's open space and trails network and preservation of sensitive

habitats and environments.

- 4.1 Provide easy and safe access to the city's open space and trail network.
- 4.2 Ensure the city's open space and trails network is wellmaintained and continues to preserve sensitive habitats and environments.

#### ARTS AND CULTURE

#### Goal HWS-5 Reflect the diversity of the community through public art and cultural programming.

- 5.1 Encourage the appropriate placement of public art, in key public locations, including plazas, gateways into the city, streetscapes, and individual developments.
- 5.2 Integrate public art and visually distinct designs into infrastructure that visually connect with nearby districts or neighborhoods.
- 5.3 Promote arts and cultural districts and amenities as destinations.



#### **SCHOOLS**

Goal HWS-6 Support access to high guality educational resources and programs for all community members.

- 6.1 Work cooperatively with the local school districts to ensure that sufficient facilities are available to accommodate projected school enrollment in the community and that beneficial reuse options are available where facilities are planned for closure due to falling enrollment.
- 6.2 Continue to work with the school districts to optimize community use of school facilities, including school playgrounds and sports facilities as well as auditoriums or cafeterias to host community meetings.
- 6.3 Encourage collaboration between the city and school districts to support enrichment activities and mentorship/ internship programs for students.
- 6.4 Support alternative funding mechanisms for local school districts due to decreasing opportunities to collect School Land Dedication fees as the city nears buildout.

#### **RELEVANT PLANS**

The following plans are incorporated by reference and are not repeated in detail:

- Parks. Recreation & Libraries Plan
- Library Master Plan
- Open Space Stewardship Plan
- Individual park master plans
- Public Safety plans
- Arts & Culture Plan
- Hazard Mitigation Plan
- Sustainability Plan
- American with Disabilities Act Transition Plan

See complete list of plans and policy documents in Ch. 9.

#### CROSS-CUTTING TOPICS



#### **ISO RATING**

WFD has achieved the best possible fire protection class rating issued by the Insurance Services Organization (ISO) - an ISO 1 rating. The Class 1 rating is important to property owners who may now see a reduction in their insurance premiums. The new rating is a prestigious designation that few fire protection districts in the nation have achieved. The ISO rating is evaluated approximately every five years. Moving to a "Class 1" places WFD in the prestigious group of only 240 departments throughout the country with an ISO rating of 1.

#### CHRONIC HOMELESSNESS

A chronically homeless individual or family has a head of household who has been living outdoors, in a shelter or area not intended for human habitation for at least a year or on at least four separate occasions in the last three years. To be chronically homeless, the person must also have a diagnosable substance abuse disorder. serious mental health illness. developmental disability, post-traumatic stress disorder, cognitive impairments resulting from a brain injury, or a chronic physical illness or disability.

#### **PUBLIC SAFETY**

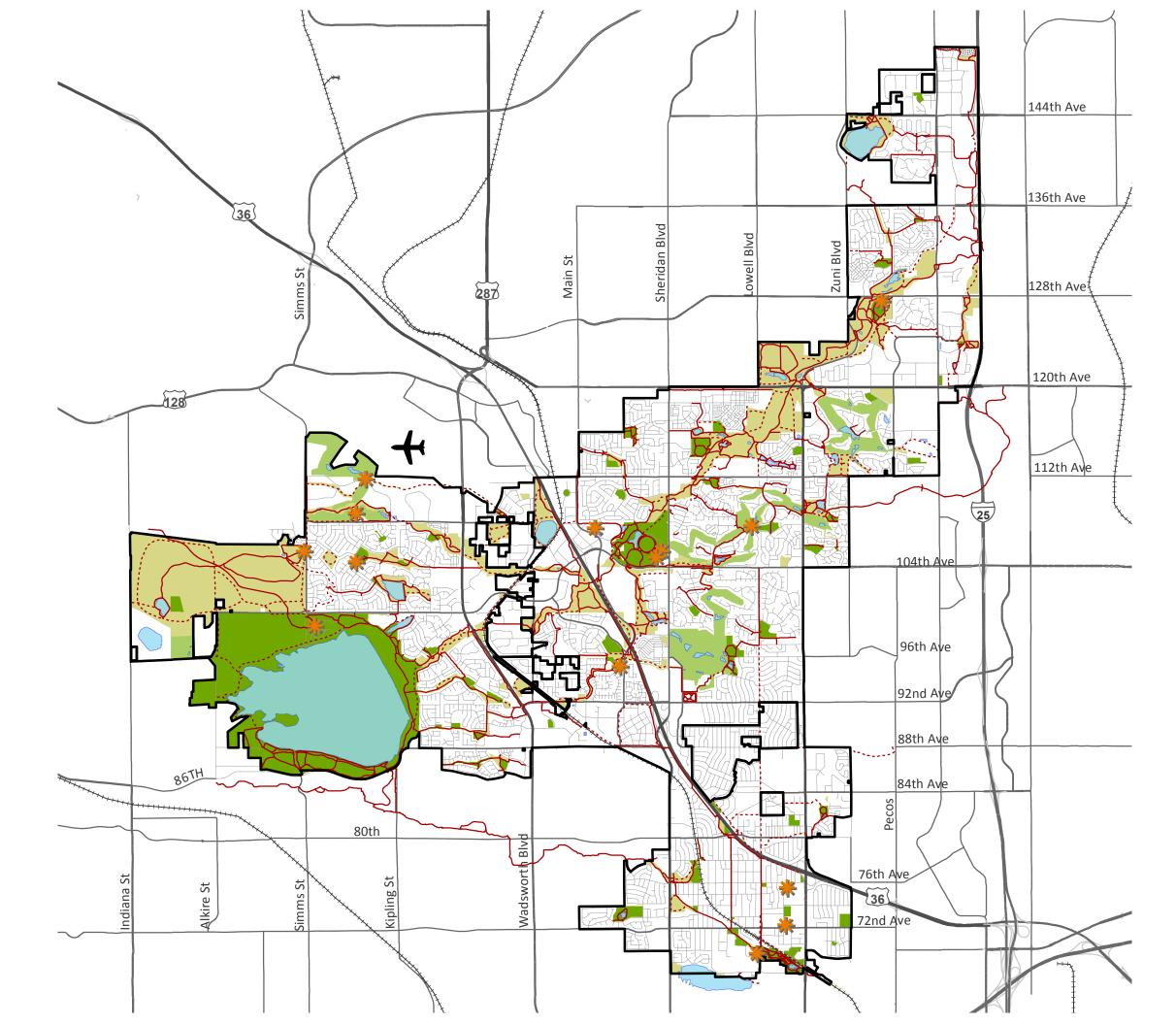
Goal HWS-7 Maintain a safe, secure community with high quality police, fire, and emergency services.

- 7.1 Continue to provide response to all emergencies and achieve response time goals set by each department.
- 7.2 Support community involvement in emergency preparation and response through business and resident outreach efforts.
- 7.3 Ensure current and future residential, employment and visitor populations are adequately served.
- 7.4 Coordinate with Police during development reviews to ensure the environmental and structural design is advantageous for crime prevention and not a hindrance to police response.
- 7.5 Continue working to improve efficiency and interoperability for police and fire services with other local jurisdictions.

#### PUBLIC HEALTH AND HUMAN SERVICES

## Goal HWS-8 Promote exceptional public health and assistance programs to support residents with financial, social, physical, and wellness needs.

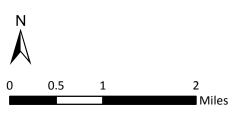
- 8.1 Coordinate across city departments, programs, and facilities for efficiency and effectiveness of community services.
- 8.2 Connect community members with city and external resources through information distribution, especially focused on minority populations with cultural or language barriers.
- 8.3 Maintain and expand access to homeless services through partnerships with other governmental entities and nonprofits that provide access to supportive services as well as temporary sheltering and permanent housing.

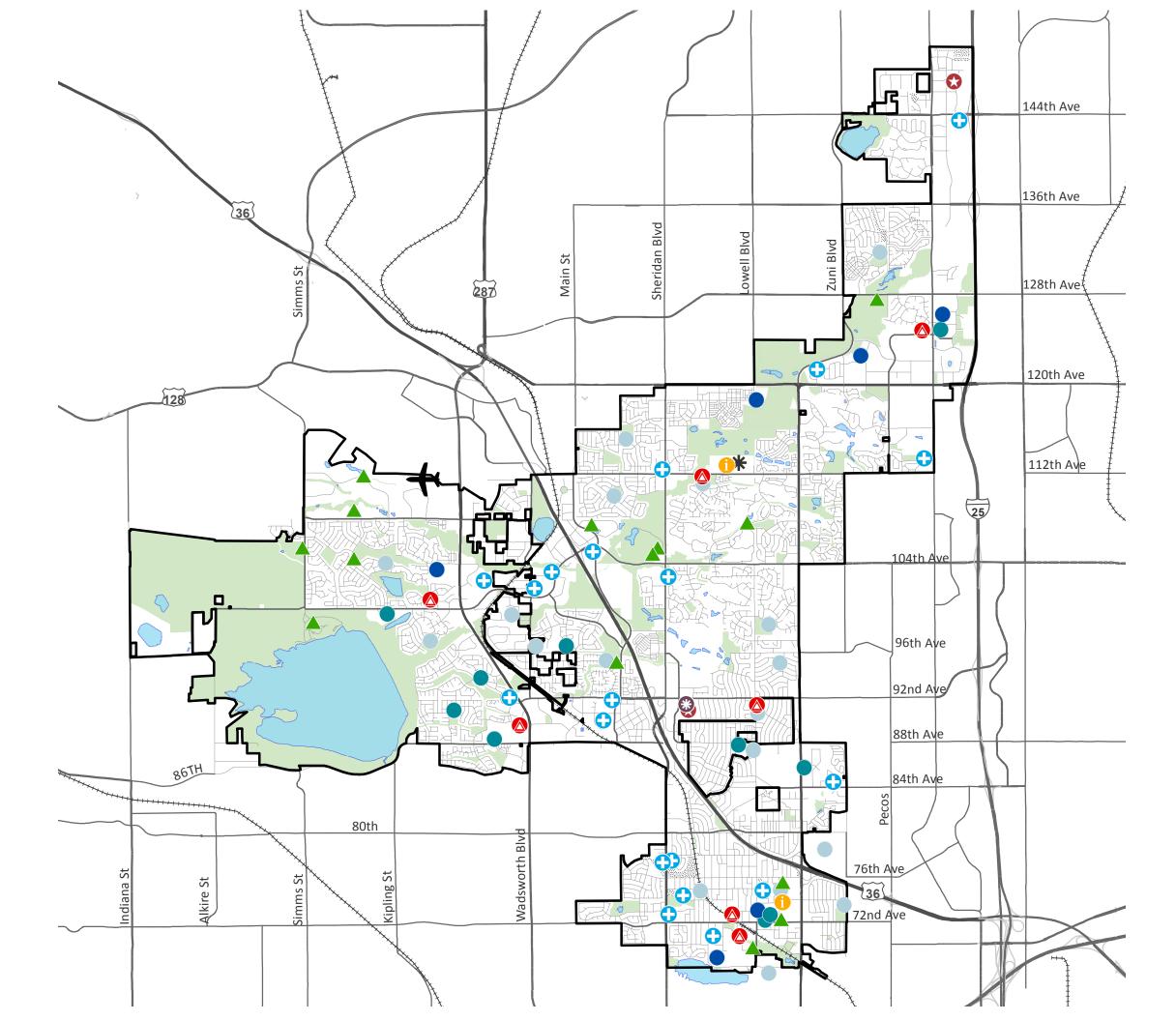


#### Map 5-1. Parks, Open Space, and Trails System

#### Legend

	Parks
	Open Space
	Golf Courses
*	<b>Recreation Facilities</b>
	Existing Trails
	Proposed Trails
	Highway
	Major roads
	Local roads
•••••	Railroad
	Water
	Westminster





#### Map 5-2. Community Facilities

#### Legend

*	City Hall
	FireStations
$\bigcirc$	Police Facilities
1	Libraries
	<b>Recreation Facilities</b>
•	Health Facilities
Public	Schools
	Elementary
	Middle
	High
*	College
	Highway
	Major roads
	Local roads
· · · · · · · · · · ·	Railroad
	Water
	Parks and Open Space
	Westminster



The land use designations and allowable densities reflected in the Comprehensive Plan play a direct role in the current and long-term economic and fiscal health of the city. Without a balanced and diversified mix of land uses and densities, the city cannot facilitate the type of activities necessary to accommodate continued economic growth and fiscal sustainability.

Economic

The chapter includes identification of planning issues related to economic growth and fiscal sustainability, leading to specific Comprehensive Plan goals and policies that can be used in establishing direction for land use planning consistent with the city's vision and goals.

#### RELEVANT PLANS

The following plans are incorporated by reference and are not repeated in detail:

- Citywide Retail Strategy
- Industry Base Study
- Leeds School of Business Tax Projections Report
- Leeds School of Business Employment Study
- Housing Needs Assessment
- Affordable and Workforce
   Housing Strategic Plan
- Sustainability Plan
- Transportation and Mobility Plan
- Economic Development Strategic Plan
- Urban Renewal Plans

See complete list of plans and policy documents in Ch. 9.

#### **CROSS-CUTTING TOPICS**



### 6.1 GOALS & POLICIES

The following goals and policies provide direction for all aspects of physical planning. Goals are defined as desired ideals and a value to be sought. Policies articulate a course of action that guides governmental decision making to meet the goal. To further define how policies can be implemented in the short- and long-term, specific strategies can be found in the Implementation Action Plan.

#### **BALANCED ECONOMY**



### Goal ER-1 Foster and maintain a balanced local economy with a range of employment types.

- 1.1 Focus on primary employers and businesses that provide jobs that pay higher than the counties' average annual wages.
- 1.2 Leverage Westminster's economic advantages in targeted key industries by incorporating industry-specific development characteristics into land use and infrastructure planning.
- 1.3 Maintain strong business relationships through retention efforts.
- 1.4 Continue to provide business assistance, information, and support.
- 1.5 Explore opportunities for partnerships with the private sector, counties, and other regional partners.
- 1.6 Encourage businesses and business programs focused on renewable energy, water conservation, clean technology, waste reduction, and recycling in accordance with Sustainability Plan policies and where consistent with the city's industry and employment composition.



#### FOCUS AREA PLACEMAKING



#### Goal ER-2 Support vibrant mixed-use centers in Focus Areas with a range of uses and walkable street patterns with an engaging public realm.

- 2.1 Continue to promote Downtown Westminster and Westminster Station as regional and community-wide destinations.
- 2.2 Ensure a range of uses are provided to support transit ridership. Typically, the highest intensity of use should be located within a quarter mile, or five-minute walk from major transit stations.
- 2.3 Balance intensification of uses within Focus Areas with available services and infrastructure.



#### INFILL AND REDEVELOPMENT

## Goal ER-3 Promote redevelopment of targeted areas as catalysts for revitalization and improved conditions throughout the community.

- 3.1 Create design standards for redevelopment that are specific to geography and type of use such as through Specific Plans or other types of area plans.
- 3.2 Focus improvements and intensification of activity in existing regional shopping centers by evaluating surplus parking and allowing mixed-use development along major commercial corridors where identified in Map 3-2, ensuring that these centers are integrated into surrounding development, promote walkability, orient toward the corridor, and improve access to transit.
- 3.3 Encourage the redevelopment and improvement of older commercial areas by investing in public infrastructure, offering incentives, and facilitating environmental mitigation as necessary and appropriate.
- 3.4 Support planning and redevelopment objectives in areas designated as Urban Renewal Areas, consistent with the respective adopted Urban Renewal Plans.
- 3.5 Allow creative design solutions for infill development that are compatible with and enhance surrounding existing development.

#### **INDUSTRY BASE**

Six industry clusters are of primary importance to Westminster due to their relative concentration compared to the nine-county region and the nation as a whole, their employment bases, and their growth. These clusters are:

- Aerospace
- Business Support Services
- Financial Services
- Healthcare and Life Sciences
- Retail, Hospitality, and Entertainment
- Technology and Information

- 3.6 Promote public and private partnerships to enable proactive investments and strategies implemented to support the long-term vibrancy and viability of commercial centers and corridors.
- 3.7 Encourage the location of specialty retail in areas of the city where there is a focus and investment on placemaking.

## Goal ER-4 Promote a balance of land uses, revitalization, and redevelopment opportunities that support a diverse economy.

- 4.1 Continue to support investment and reinvestment in aging and under-performing retail centers by diversifying land uses and repurposing obsolete buildings.
- 4.2 Support adaptive reuse, renovation, and redevelopment of older commercial centers that are no longer viable due to changing market conditions, demographics, or retail trends.
- 4.3 Promote a balance of differing development types and locations.
- 4.4 Align city land use policies to support the sustainability of the economic base.

#### LOCAL WORKFORCE

Goal ER-5 Support the connection between residents and jobs in Westminster.

- 5.1 Provide greater employment options for residents and provide housing options for employers within the regional context.
- 5.2 Partner to support equitable access to quality education and opportunities for lifelong learning throughout Westminster.
- 5.3 Partner with the K-12 school system and technical and community colleges to prepare the workforce and support workforce training opportunities for local job placement.
- 5.4 Use placemaking approaches in Focus Areas to attract skilled labor, which, in turn, will attract quality employers.



#### LOCATION



## Goal ER-6 Promote Westminster's regional location between Denver and Boulder to attract targeted industries.

- 6.1 Support key economic sectors with appropriate land use regulation and access to sufficient infrastructure.
- 6.2 Capitalize on access to US 36, I-25, and access to transportation options, including transit, to locate primary employment centers and retail opportunities.
- 6.3 Leverage the city's advantageous location to attract a talented workforce.

## FISCAL SUSTAINABILITY AND ECONOMIC RESILIENCE

## Goal ER-7 Promote fiscal sustainability and resilience within local government.

- 7.1 Maintain and monitor economic and financial policies to strengthen Westminster's fiscal conditions, while supporting excellence in community services, facilities, and amenities.
- 7.2 Study revenue diversification opportunities to support fiscal sustainability.
- 7.3 Continue to pursue and refine the mechanism for retail sales tax collection resulting from online purchases.
- 7.4 Develop a model to evaluate fiscal impacts of land use categories.

## Goal ER-8 Support planning processes that are responsive and adaptable to changing industry trends.

- 8.1 Develop complete design standards and code modifications to reflect current best practices and trends in industries.
- 8.2 Evaluate regulatory and administrative processes to provide consistency and certainty in the development process that respond to changing industry standards.

## Goal ER-9 Optimize municipal facilities and plan for replacement and/or reprogramming of services responsive to changing community needs.

- 9.1 Locate municipal facilities in alignment with civic needs across the city.
- 9.2 Monitor and evaluate existing facilities based on best practices to incorporate replacement need and location realignment.
- 9.3 Continue to utilize debt, paid for with ongoing revenue streams, to fund asset replacement to ensure that future generations will continue to offset the costs of facilities and amenities.

## HOUSING AND NEIGHBORHOOD

The City of Westminster seeks to maintain the integrity and variety of existing neighborhoods; create high caliber, cohesive, new neighborhoods; and emphasize connectivity of existing and new neighborhoods to amenities, services, and multimodal transportation options. This focus on neighborhoods supports not only the *Great Neighborhoods* guiding principle, but also the plan cornerstones of *Managed Growth*, *Thriving City*, and *Healthy Places*.

These plan cornerstones are supported by thoughtful design enhancements to the public realm, integrated planning for capital investments, and a focus on balancing varied community needs. Well-designed and constructed physical elements contribute to a safe, attractive, and engaging environment that residents, workers, and visitors can all enjoy. Neighborhood design that is sensitive to social and cultural contexts also contributes to establishing a sense of place and identity. Established gateways and vibrant streetscapes can provide a clear and welcoming entry into the community by reflecting shared values and civic pride. The preservation of scenic views, as well as cultural and historical landmarks, add to a community's collective sense of history and character. This chapter provides policy direction for maintaining and improving the city's physical and visual composition, with emphasis on maintaining high-quality and diverse neighborhoods, nurturing a strong community identity, and highlighting views and amenities.

#### **GREAT NEIGHBORHOODS**

### *Great Neighborhoods* typically have a multitude of

characteristics such as:

- Identity shaped by its physical setting, streets, architecture, history, and residents;
- Housing types to support different needs, preferences, and lifestyles;
- Gathering places that may take the form of parks, plazas, sidewalks, shops, or dining establishments;
- Access to services including recreation, education, public safety, and other amenities that support quality of life;
- Proximity to opportunities for retail, personal services, and employment to fulfill daily needs; and
- Mobility options that may include travel by foot, bicycle, transit, or automobile.



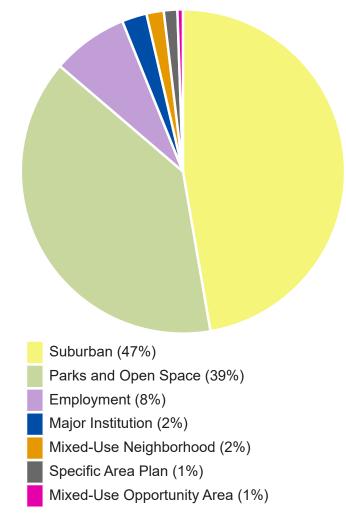
Bradburn Village

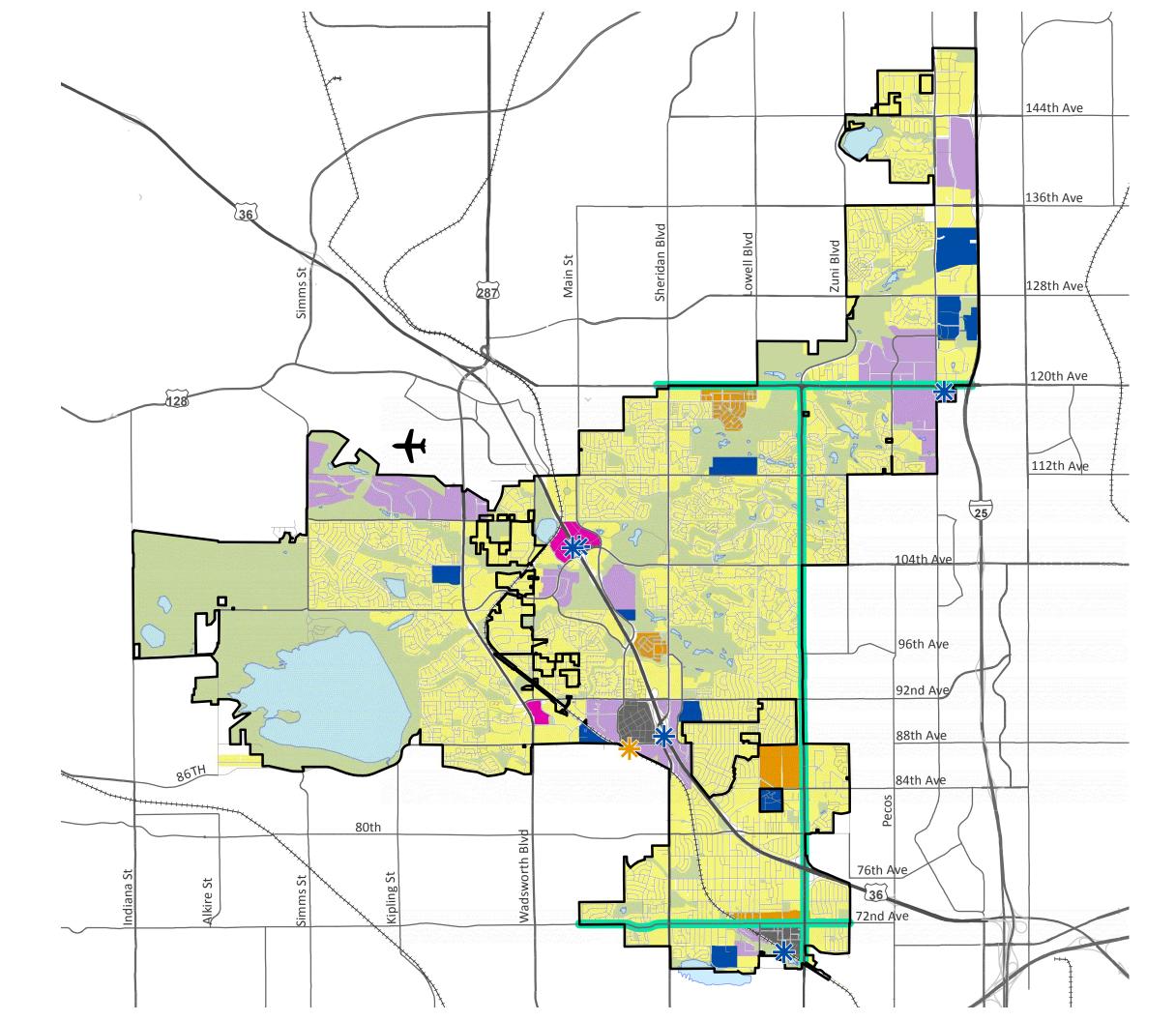
#### **OVERVIEW**

For the purposes of this Plan and its goals, the term neighborhood refers to geographic areas tied together by community-identifying elements such as schools, churches, shopping areas, parks, cultures, and/or identifiable boundaries. Within Westminster there are a range of neighborhood types and scales that offer a variety of living environments, housing types, and levels of affordability.

Reflecting broader changes in society, an increasing proportion of housing will need to meet the changing demands for multigenerational, or specialized units, and to provide options for affordable and workforce housing. Contextual and integrated architectural and site design can weave together different uses and housing types to promote diversity and variety to build **Great Neighborhoods**.

#### Chart 7-1. Distribution of Generalized Development Character from City Structure Map 7-1

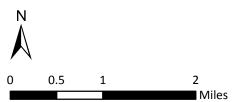


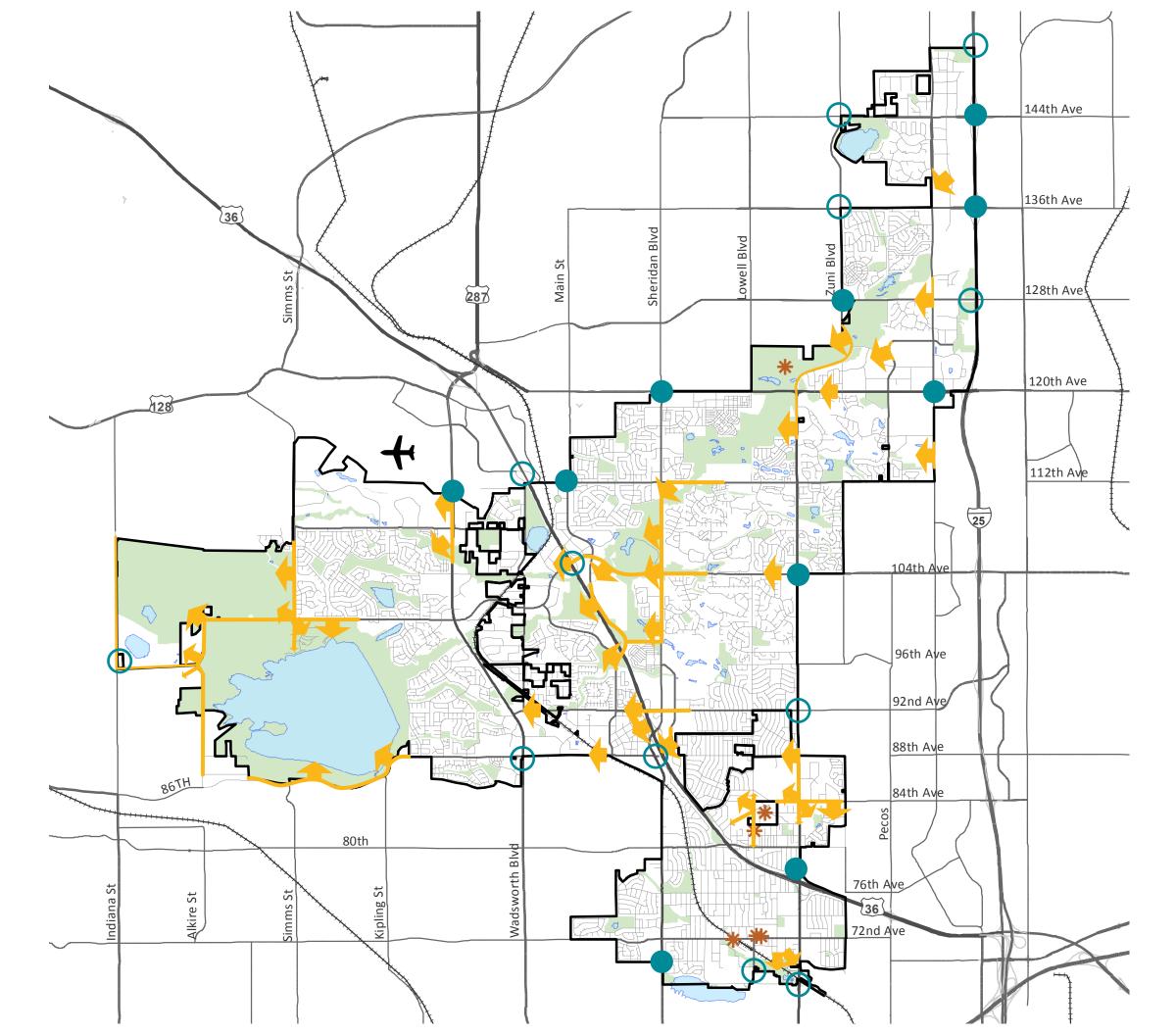


#### Map 7-1. City Structure

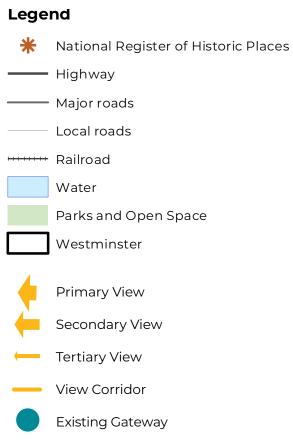
#### Legend

	Suburban
	Mixed-Use Neighborhood
	Mixed-Use Opportunity Area
	Major Institution
	Employment
	Parks and Open Space
	Specific Area Plan
*	Future Transit Stations
*	Transit Stations
*	Transit Stations Highway
*	
*	Highway
*	Highway Major Roads
*	Highway Major Roads Local Roads
*	Highway Major Roads Local Roads Railroad

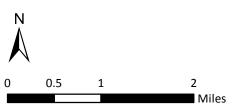




#### Map 7-2. Viewshed, Gateways, and Historic Context



Gateway Opportunity





### 7.1 COMMUNITY DESIGN & BUILT FORM

This section provides direction for overall design of the city's built environment in the context of neighborhoods. The goals and policies provide a framework for community design and are further delineated by the design guidelines and standards found in the Westminster Municipal Code (W.M.C.), which may be updated from time to time. General design direction for specific mixed-use and activity centers in the city is provided in chapter 8, Community Places, with further detail provided in specific plans for those areas.

The remaining inventory of vacant land in Westminster is dominated by smaller parcels bypassed by previous developments for various reasons including ownership, limited infrastructure, or other site constraints. Neighborhood planning in Westminster historically involved large subdivisions consisting of hundreds of acres and identified locations for housing, parks, and civic uses, as well as potentially non-residential uses such as neighborhoodserving retail or office sites. With the exception of the 235-acre Pillar of Fire property, there are no remaining opportunities for such large-scale neighborhood planning in Westminster. Therefore, consideration needs to shift to the remaining infill and redevelopment sites and how these locations may connect to the existing fabric in complementary ways. Similarly, with review of proposed future developments, the evaluation will need to shift from considerations of the parcel in question to consideration of the broader surrounding neighborhood context. A general framework for this is the Neighborhood Unit concept introduced in Chapter 3, Land Use & Growth.

The unique parts that collectively form a Neighborhood Unit may be established on different timelines; therefore, the Neighborhood Unit concept can be used to evaluate infill development and the degree to which proposals complement the area in support of the *Thriving City* and *Great Neighborhoods* plan cornerstones. Bringing smaller neighborhood elements together is what creates a distinct sense of place that gives a community an identity. It is often found that residents in vibrant, active neighborhoods are more likely to support local businesses, work together to solve neighborhood issues, and contribute more to the local community.

Implicit in the Neighborhood Unit concept is a community that works for all. The concept of 8/80 cities are becoming increasingly popular around the world. The 8/80 paradigm espouses that if communities are designed to work well for an 8-year old and an 80-year old, then wellbeing for the greater population can be achieved. 8/80 cities improve the quality of life for people in cities by bringing different populations together to enhance the built environment, resulting in more vibrant, healthy, and equitable communities.

#### 8/80 PARADIGM

8/80 cities prioritize people's well-being. It is grounded in the belief that if everything we do in our public spaces is great for an 8-year-old and an 80-year-old, then it will be great for all people. 8/80 cities strive to improve the quality of life by bringing residents together to enhance mobility and public space resulting in vibrant, healthy, and equitable communities.



Westminster Station Facilities

#### RELEVANT PLANS

The following plans are incorporated by reference and are not repeated in detail:

- Affordable and Workforce Housing Strategic Plan
- Sustainability Plan
- Westminster Community Enhancement Plan
- Arts & Culture Plan
- Harris Park Community Vision Plan
- Transportation & Mobility Plan
- Neighborhood Plans
- CDBG Consolidated Plan

See complete list of plans and policy documents in Ch. 9.

#### **CROSS-CUTTING TOPICS**



### 7.2 GOALS & POLICIES

The following goals and policies provide direction for all aspects of physical planning. Goals are defined as desired ideals and a value to be sought. Policies articulate a course of action that guides governmental decision making to meet the goal. To further define how policies can be implemented in the short- and long-term, specific strategies can be found in the Implementation Action Plan. They are not inclusive of all actions and options.

#### NEIGHBORHOOD IDENTITY



Goal HN-1 Ensure new residential neighborhoods, redevelopment, and infill areas support the neighborhood unit concept with multimodal transportation options and access to meet the everyday educational, recreational, civic, employment, and service needs of its residents.

- 1.1 Design new neighborhoods with an easily accessible focal point, such as a park or civic space that provides a unique identity and opportunities for community gathering.
- 1.2 Focus residential development greater than 5 units per gross acre in areas within walking distance of neighborhood services and shopping, employment, parks or open space, and multimodal transportation options including transit. Typically, this distance should be no more than a quarter mile, or five-minute walk along safe, direct pedestrian paths, and streets.
- 1.3 For lower density residential areas, focus neighborhood design that allows fulfillment of residents' daily needs within a 20-minute walk from each home (also see Ch. 3, Land Use & Development, Goal 3, Policy 3).
- 1.4 Plan for impacts of changing technologies in the areas of transportation, shopping, and employment.

## Goal HN-2 Enhance and maintain the character of the city's existing residential neighborhoods, balancing the need to accommodate infill development.

- 2.1 To ensure compatibility between different scales of development provide a transition in building height and massing where higher intensity development is located adjacent to low-scale development.
- 2.2 Support enhancement programs and efforts to strengthen existing or aging residential neighborhoods throughout the city.



- 2.3 Support flexibility in building design and type to allow neighborhoods to continue meeting the needs of the community such as senior housing, intergenerational families, and special needs housing.
- 2.4 Support the organization of Home Owners Associations (HOA) and Neighborhood Associations to advocate for the needs and improvements of existing neighborhoods.

#### **HOUSING DIVERSITY**

## Goal HN-3 Provide opportunities for a range of housing types and affordability to accommodate all incomes, lifestyles, and age groups within the city.

- 3.1 Continue to provide a variety of neighborhood types with a diversity of housing choices.
- 3.2 Blend "missing middle" housing types within other types of development to ensure neighborhoods that are resilient over time to demographic changes.
- 3.3 Support diverse housing opportunities to serve a range of household sizes, compositions, and needs.
- 3.4 Strive to preserve and maintain existing affordable rental and ownership housing.
- 3.5 Maintain and improve the affordable housing options throughout the city, as detailed in the Affordable and Workforce Housing Strategic Plan.
- 3.6 Pair supportive community and neighborhood resources with affordable housing.

## Goal HN-4 Continue Westminster's tradition as a caring community by ensuring housing options for seniors and residents with special needs.

- 4.1 Support housing options that meet the accessibility and functional needs of households with seniors and residents with special needs.
- 4.2 Expand housing options for the aging population to facilitate aging in place such as ADUs and intergenerational households and housing products for downsizing households.
- 4.3 Support a continuum of care from independent living to assisted living to transitional facilities.
- 4.4 Locate senior housing within residential areas to provide proximity to generations to support seniors and at locations with close proximity to senior services, medical facilities, and public facilities such as libraries.

#### RENTAL HOUSING INSPECTIONS

The objective of the program is to eliminate deteriorating conditions resulting in blight and to improve the level of safety, stability and appearance of neighborhoods, as well as promote an increased pride in Westminster. Rental properties are systematically inspected if:

- They are six-yearsold or older
- They contain four or more units
- Four or more rental dwellings within any townhome or condominium community owned by a single owner

Individual townhomes and condominiums (up to three units under a single ownership within any townhome or condominium community), duplexes, and single-family units are inspected on a complaint-only basis, or can be inspected on a proactive basis. STREETSCAPE AND PUBLIC REALM

## Goal HN-5 Maintain and enhance Westminster's positive image and character through attractive streetscapes. (Also see TM Goal 2 and associated policies)

- 5.1 Continue to develop and support enhanced streetscape, development continuity, and revitalization of key commercial corridors.
- 5.2 Improve the visual and physical character of residential corridors throughout the city, to include provisions to support multimodal transportation.
- 5.3 Create a strong sense of entry into and passage through the city at key locations, identified on Map 7-2, through gateway elements, streetscape enhancements, development scale and orientation, lighting, signage, and public art.

#### VIEWS

### Goal HN-6 Preserve views to the mountains, natural amenities and scenic skylines from the public realm.

- 6.1 Maintain scenic vistas from rights of way, public facilities and public lands to Open Space, the mountains, Downtown Denver, and the Front Range area, as shown on Map 7-2.
- 6.2 Ensure views designated on Map 7-2 are integrated into planning for new development. This may include dedication of land, setbacks, height restrictions, modified building orientation or placement on a lot.

#### **COMMUNITY HERITAGE**



Goal HN-7 Identify, recognize, and protect Westminster's unique and irreplaceable historic and cultural heritage and diversity.

- 7.1 Protect historic and cultural resources for the aesthetic, cultural, educational, environmental, and economic contribution they make to maintaining and building Westminster's identity and quality of life.
- 7.2 Acknowledge and support Westminster's multi-cultural heritage and community diversity in planning city facilities, programs, events, and resources.

# 8.0 COMMUNITY PLACES

The 2040 Comprehensive Plan identifies key locations where more detailed information and guidance is necessary beyond the citywide goals and policies identified through the other chapters of the Plan. Planning for vibrant centers of activity and new land uses, as well as identifying locations for parks, open spaces, and other amenities supports the *Great Neighborhoods* plan cornerstone. This is done by maintaining existing neighborhoods, preserving open spaces, and focusing investments in locations where infrastructure currently supports or is planned to support anticipated development, such as adjacent to transit stations or in redevelopment areas. This chapter establishes a framework for three different community place types – Focus Areas and Transition Areas.

### **8.1 FOCUS & TRANSITION AREAS**

While the 2040 Comprehensive Plan describes the city's overall intent and vision for the Community Places, more geographic-specific policy and design concepts for each area are needed to ensure compatibility with surrounding areas, respond to future change, and support the vision for a sense of community and belonging.

#### **Focus Areas**

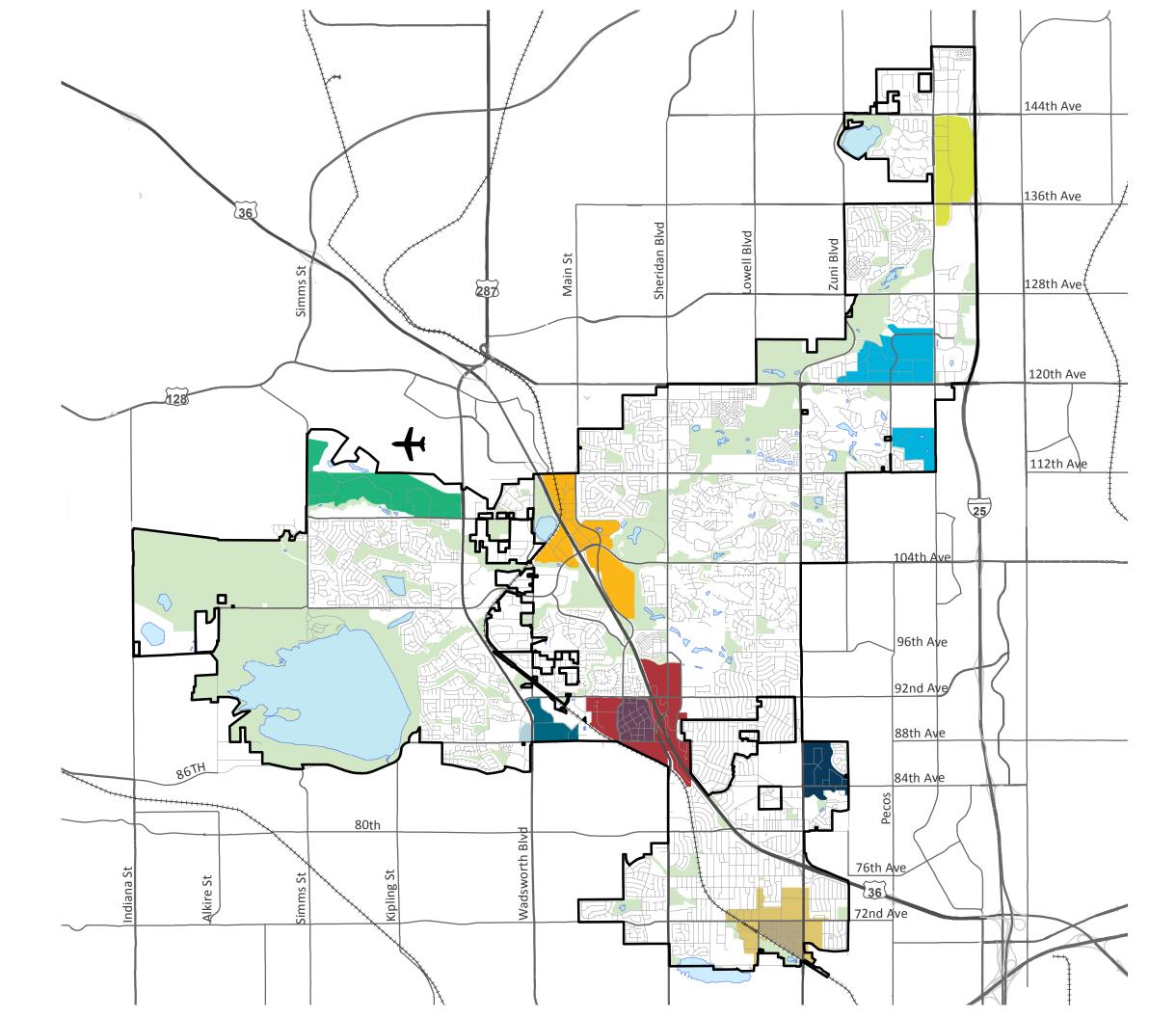
Five Focus Areas are identified as areas that have the greatest potential for growth and change in Westminster over the next 20 years and are near major crossroads and transit stations where new development can support placemaking and economic vitality. Since the identification of the Focus Areas in the 2013 Comprehensive Plan, two Specific Area Plans have been adopted. Once a Specific Area Plan is adopted by City Council, it will be incorporated by reference in the Comprehensive Plan and will serve as the primary land use regulation for the area. Until a Specific Area Plan is adopted, the vision and intent described in this chapter will serve as a guide for new development. Goals and policies are established in these separate supporting documents or in other chapters of this Plan.

#### **Transition Areas**

Since the majority of the city is anticipated to remain stable with incremental development generally in context with the surrounding area, this update to the Comprehensive Plan further identified five Transition Areas where some degree of growth and change is expected from existing conditions, but not at the scale or intensity of the Focus Areas. The Transition Areas are considered important subareas that require unique considerations relative to use, site planning, amenities, and preservation of views.

#### **Framework Graphics**

This chapter supplements the Land Use Diagram found in Chapter 3 with framework graphics to elaborate upon the goals and policies of other chapters of this Plan. Each framework identifies gateways into the area, key view opportunities, and catalytic sites where future redevelopment may occur due to either vacancies, large amounts of surface parking or land uses that are not anticipated to remain over the 20-year Plan horizon. Major destinations are identified to show uses or buildings that attract visitors from outside of the Focus or Transition Area. The frameworks also identify features in the public realm such as park amenities, transit facilities, and mobility considerations such as street connections and bicycle and pedestrian routes to support circulation within the area and to adjacent neighborhoods. These include existing connections anticipated within existing plans and potential connections to designate additional connections to facilitate the vision of each Focus or Transition Area. A 500-foot buffer is also provided around each framework graphic so as to include consideration for surrounding neighborhoods and the need to ensure appropriate transitions.

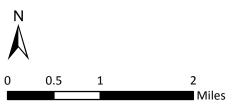


#### Map 8-3. Focus Areas and Transition Areas

#### Legend

#### Focus Areas

	Brookhill	
	Church Ranch	
	Downtown Westminster	
	North I-25	
	Westminster Station	
Transition Areas		
	Brookhill Vicinity	
	Downtown Westminster Vicinity	
	Westminster Station Area Vicinity	
	West 120th Avenue Activity Centers	
	Westminster Heights	
	Westmoor & Vicinity	
	Highway	
	Major roads	
	Local roads	
·····	Railroad	
	Water	
	Parks and Open Space	
	Westminster	



#### PAGE INTENDED TO BE BLANK.

### 8.2 MIXED-USE PLACES

Most of the Focus Areas and several of the Transition Areas are anticipated to incorporate mixed-use elements through infill and redevelopment, with some opportunities for new development on vacant land. The mixed-use elements will vary but may incorporate various types of housing, employment, opportunities for retail and services, civic functions, and other uses that support for the vision for each area.


#### **DOWNTOWN FOCUS AREA**

The vision for the Downtown Focus Area is detailed in the Downtown Specific Plan.

#### DOWNTOWN VICINITY TRANSITION AREA

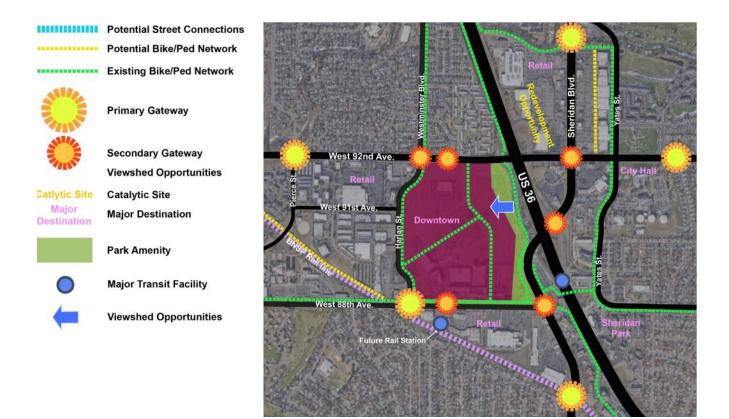
*Now:* Development is primarily retail, with some office and industrial flex space to the west. A future commuter rail station is planned to the south, across West 88th Avenue. Stable residential development borders the area to the north and east and is not included within either the Focus or Transition Areas. City Hall is less than half a mile to the east of Downtown Westminster on West 92nd Avenue, as is the Westminster Center Park. This convenient access and proximity within the center of the city reinforces the potential of Downtown as the heart of Westminster and primary destination for the surrounding region.

Vision: Downtown Westminster and the timing of the RTD commuter rail extension to West 88th Avenue will be determining factors for land use changes in the area. Premature land use changes could undermine the integrity of the immense public investments in Downtown Westminster, while thoughtful extensions of Downtown Westminster to the south and west would complement Downtown buildout and support the planned commuter rail with transit-oriented development. The Transition Area east of US 36, particularly north of West 92nd Avenue, should be significantly reduced in scale to match the suburban context of adjacent areas east of US 36. Where retail centers are redeveloped, a gridded circulation pattern should be incorporated to support multimodal transportation options by building from existing circulation patterns and facilitating bicycle and pedestrian access. The RTD Sheridan Park-n-Ride—one of the busiest stations within the entire Denver Metro area-is situated immediately to the east of Downtown Westminster at Sheridan Boulevard and West 88th Avenue and is connected directly by a newly constructed bicycle/pedestrian underpass. This supports continued office development in the Sheridan Park area, as well as supporting hospitality uses.









**Figure 8-1. Downtown Westminster & Vicinity Framework** *Consult the Downtown Westminster Specific Plan for details within its boundary.* 


#### WESTMINSTER STATION FOCUS AREA

The vision for this Focus Area is detailed in the Westminster Station Area Specific Plan.


#### WESTMINSTER STATION TRANSITION AREA

*Now:* Westminster's historic neighborhoods surround the Westminster Station Focus Area, including the southern areas of the Harris Park neighborhood. The proximity to US 36 and multimodal connectivity with the B Line/Westminster Station and the Little Dry Creek Trail makes this area attractive for redevelopment. There are substantial amounts of retail along Federal Boulevard, including the Westminster Square and Westminster Plaza shopping centers. There are also a number of unique local businesses in the area that cater to Westminster's growing Asian and Latinx populations. The demographics of this area skew toward a higher percentage of residents age 65 and older, specifically for the census tract located between West 72nd and 76th Avenues. The 37.5-acre Westminster Station Park was established as a companion to the Westminster Station development and includes significant flood control measures to benefit surrounding properties. A continuous park and trail system is planned to extend along Little Dry Creek as identified in the England Park Corridor Plan. South of the BNSF railroad, the Lowell Boulevard corridor contains a mix of industrial. commercial, and residential uses. Some capacity for light industrial uses should be maintained to provide opportunities for these uses to relocate within the immediate area if desired. Additionally, some senior and public housing exists in the vicinity of West 68th Avenue and Lowell Boulevard and any redevelopment needs to be sensitive to displacement issues.

*Vision:* Recent commercial infill along the east side of Federal Boulevard between West 72nd and 74th Avenues exhibits the anticipated building form with greater attention toward the streetscape and pedestrian environment to support the evolution of Federal Boulevard from a state highway into a multimodal corridor that better supports revitalization of the area and improves safety. To the north of the Westminster Station Area is the Harris Park neighborhood. To ensure a compatible transition, the Harris Park Community Vision Plan (HPCVP) supports a unique mix of historic buildings, restaurants, shops, and small businesses. The HPCVP identifies infill development, but at a scale and intensity that is much less than the Westminster Station Area. "Gentle infill" characterizes development adjacent to West 72nd Avenue from Irving Street to Lowell Boulevard and along Lowell Boulevard south of West 73rd Avenue. South of the BNSF railroad, the Lowell Corridor, could include offices, microbreweries, laboratories, fabrication facilities, repair shops, and light manufacturing.





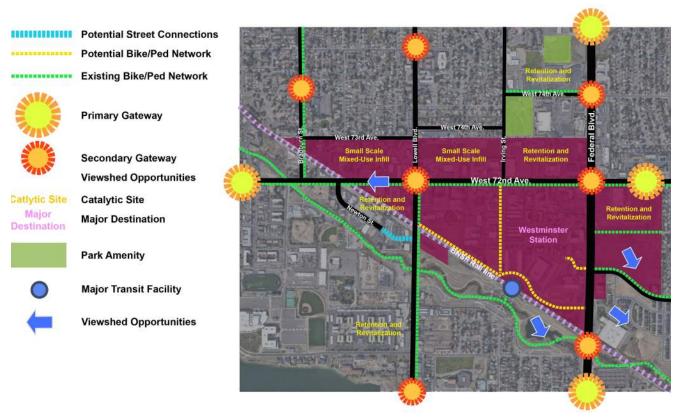


Westminster Station Photo (middle): Ron Booth Photo (bottom): City of Westminster

99



Figure 8-2. Harris Park Community Vision Plan



**Figure 8-3.** Westminster Station Transition Area Framework Consult the Westminster Station Area Specific Plan for specific items within the boundary.

#### **CHURCH RANCH FOCUS AREA**

Now: The Church Ranch Focus Area has one of the most strategic locations in Westminster. Straddling US 36 at Church Ranch Boulevard/West 104th Avenue, this area extends over 350 acres, including the Westminster Promenade and Circle Point developments, the vacant 103-acre Hawn property along Westminster Boulevard, and the Walnut Creek Town Center commercial area. The US 36 corridor is the preferred location for office space, regionally, north of I-70 in Metro Denver. Just 12 miles north of Denver's central business district and 13 miles south of Boulder, the area is home to an RTD Park-n-Ride facility and adjacent to a future planned RTD FasTracks commuter rail station. The area is also located adjacent to significant community assetsin particular, the City Park Recreation and Fitness Center within City Park and the Big Dry Creek trail and open space. Additionally, the area is a major hospitality hub, with almost 1,000 hotel rooms in six hotels located on both sides of US 36.

Circle Point is one of the premier office developments in Westminster. The campus is only partially completed, and there is significant land capacity for additional office development as well as opportunities to infill the underutilized parking fields. At the heart of this area is the 77-acre Westminster Promenade district, where major entertainment uses include a theater, restaurants, hotel, and ice center. Access to the Flatiron Flyer bus and potential future access to a commuter rail station make this area particularly attractive for new development.

South of the Westminster Promenade and West 104th Avenue, is the Hawn property, which has extensive visibility from US 36 and is well buffered from existing neighborhoods by virtue of park and open space lands west of the Waverly Acres neighborhood and north of West 98th Avenue.

Vision: The Church Ranch Focus Area will build on its established role as a regional and citywide destination, acting as a gateway into Westminster from US 36 and Broomfield. A mix of land uses will further activate the Church Ranch Focus Area with both day and night populations, supporting a wide range of shopping, dining, and entertainment uses. This area can attract both employers and workers due to the access to transit and amenities, major hotels, and nearby variety of housing types. An economic and market study commissioned by the city indicates that the vicinity of US 36 and Church Ranch Boulevard is one of the best opportunities to support further office and hotel development. Further development within Circle Point should take access and circulation into account-including potential trail routes to the future RTD B rail line Church Ranch station-as well as companion development to the property located west of the BNSF railroad alignment. Employment generating land uses at the Hawn property with a degree of localserving retail would further support the vision of the Focus Area.



Huron Street Bridge and 142nd Avenue Circle Bridge over McKay Creek



St. Anthony North Health Campus Community Garden

Catlytic Site

Major

Destination



Circle Point

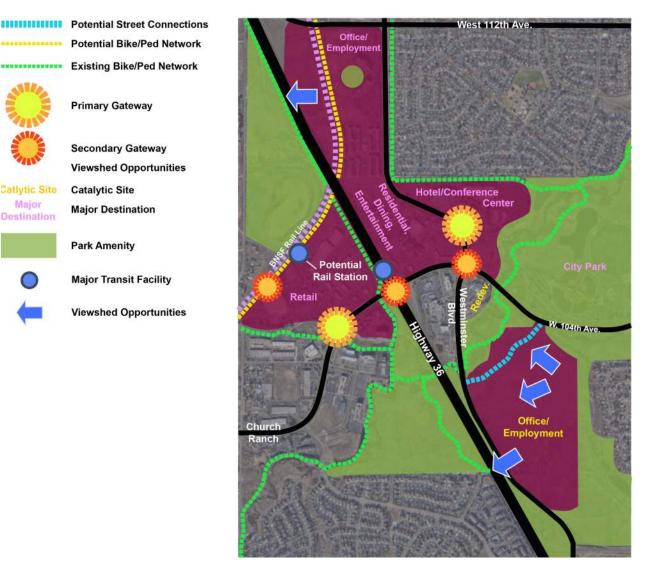


Figure 8-4. Church Ranch Focus Area Framework

#### **BROOKHILL FOCUS AREA**

Now: The Brookhill Focus Area encompasses just over 80 acres of retail development at Wadsworth Boulevard and West 88th Avenue. The area is bounded by West 92nd Avenue to the north, West 88th Avenue to the south, and multi-family residential development to the east. The 3.2-acre Westglenn Park acts as an anchor on the eastern side of the site, adjacent to the residential development. The Towne Center at Brookhill retail shopping center is primarily comprised of mid- and large-box retail storefronts, several of which are anticipated to face challenges from changing retail trends and competing retail areas within Westminster, Broomfield, and Arvada. The recent addition of higher density multi-family development changed the nature the Brookhill Focus Area and further multifamily development should be limited to maintain a balance of uses.

Vision: Building on proximity to Downtown Westminster located less than a mile to the east and potential future RTD B Line Station at West 88th Avenue, the area could transition in the future subject



Towne Center at Brookhill

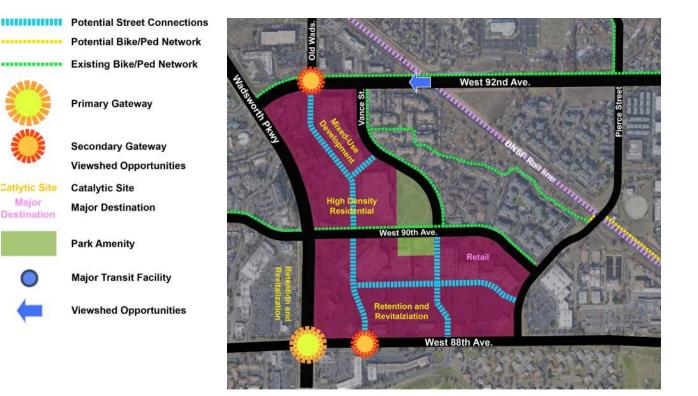


Figure 8-5. Brookhill Focus Area Framework

Major

to further land use and resource impact analysis. Upon buildout of Downtown, completion of the B Line to 88th Avenue and improved local connectivity higher land use intensities will be considered within Brookhill. Expansion of additional retail uses outside of existing retail properties along Wadsworth Boulevard and West 88th Avenue is strongly discouraged in order to focus retail and entertainment opportunities in Brookhill and established centers such as Mission Commons. Improvements to the area should focus on a gridded street network with walkable block sizes and a pedestrian-oriented public realm centered on Westglenn Park and along West 90th Avenue. Additionally, connectivity to the neighboring residential development, as well as to Downtown Westminster and the Sheridan Park-n-Ride and future commuter rail station should be emphasized for all modes of travel. Extension of the Allen Ditch Trail along the BNSF rail corridor would help facilitate these connections.



Westglenn Park



Village Creek Apartments, Altitude Westminster Apartments, and Brookhill commercial area

#### WESTMINSTER HEIGHTS TRANSITION AREA

*Now:* Westminster Heights has dramatic views both to the west overlooking the Front Range and to the south with a view of the Downtown Denver skyline and even Pikes Peak far to the south. There is redevelopment potential within the St. Anthony property since transitioning many programs and services to the 144th Avenue "North" campus, leaving the 84th Avenue campus with an emergency room and services focused on senior needs. Some of the existing buildings are underutilized, and the expansive parking fields are no longer necessary to support the activities at the site. This creates opportunities for infill and redevelopment centered on access to healthy living. However, significant infrastructure improvements on- and off-site are necessary for future development of the area, including streets, drainage, water, and wastewater infrastructure. Convenient access along Federal Boulevard connects this Transition Area to US 36.

*Vision:* As with Westminster Station, this location will be informed by the Federal Boulevard Multimodal Transportation Study Development and form a built environment that creates a sense of place, connectivity, safety, and economic vitality. The Westminster Heights area is envisioned to locate residential densities along the east side of Federal Boulevard to help support transit lines and employment development at the St. Anthony campus. Behind the St. Anthony medical campus, potential extensions of Bryant, Clay, and Decatur Streets could connect future infill north to West 88th Avenue, and west to West 86th Avenue. New housing south of West 84th Avenue should take care in siting structures so as to both maximize view opportunities for residents, and also to minimize obstructions to the views from West 84th Avenue and Federal Boulevard.




Pillar of Fire

#### AGRIHOOD

Agrihoods are a type of neighborhood that enables farm-to-table living in a cooperative environment. Instead of being built around a pool or tennis court, these developments are centered around a significantly sized farm, often using the sweatequity of residents to create a sustainable food system for the entire community. The Urban Land Institute has identified over 90 such developments in the U.S.





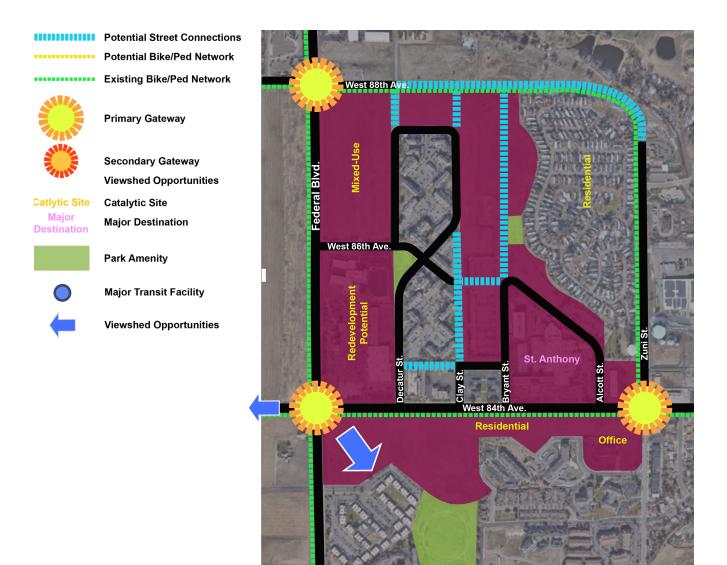


Figure 8-6. Westminster Heights Transition Area Framework



### 8.3 EMPLOYMENT PLACES

Two transition areas are identified to focus entirely on employment to support further development of the city's economic base in the fields of aerospace; business support services; financial services, healthcare and life sciences; retail, hospitality, and entertainment; and technology in information. A limited amount of residential development may further support the employment development in these areas, and incorporation of retail services and amenities is critical to meeting workforce and employer needs in these areas.

#### WEST 120TH AVENUE ACTIVITY CENTER TRANSITION AREA

Several large employment campuses are located on West 120th Avenue, most notably Maxar Technologies and Park 12 Hundred. In recent years, Maxar consolidated its operations and headquarters in Westminster and is a world leader in commercial satellites, space robotics, and digital imaging; Park 12 Hundred completed some of the city's only sizable industrial spaces, filling in three underutilized parking areas within the former Avaya campus with 325,000 square feet of industrial space. These employment sites are expected to remain stable into the future, however planning for adjacent areas is needed to ensure compatibility. This transition area, located between West 112th and West 124th Avenues west of Huron Street has potential for redevelopment and infill opportunities for commercial, light/flex industrial uses, and a limited degree of residential uses on peripheral sites.

#### Park 1200 Transition Area

*Now:* The southern portion, south of Park 12 Hundred, encompasses about 108 acres, with over 50 acres currently vacant. The area is bisected by public open space and the Ranch Creek corridor. Huron Street is generally not residential in character, as it is dominated by businesses and services, including the current medical and office uses, and light industrial uses north of West 116th Avenue. Similarly, on the east side of Huron Street, the City of Northglenn anticipates primarily non-residential uses through the Northglenn Comprehensive Plan.

*Vision:* Development in the Transition Area will benefit from close proximity and access to I-25, as well as the Wagon Road Park-n-Ride—the third largest facility in the RTD system with nonstop express bus service to both Downtown Denver and Denver International Airport. The area is envisioned to add a small neighborhood center at the northwest corner of Huron Street and West 112th Avenue, as well as to expand office and research and development (R&D) uses in the vacant areas along Huron Street. Some medium-density residential development providing workforce housing opportunities could support employment development if resources allow. The T-ball Complex Park could also expand to include the adjacent open space and creek corridor, creating a neighborhood park.



Potential Street Connections Potential Bike/Ped Network Existing Bike/Ped Network

Primary Gateway

Secondary Gateway Viewshed Opportunities

Catlytic Site Major Destination

Park Amenity

Catalytic Site

**Major Destination** 



Viewshed Opportunities

**Major Transit Facility** 



Figure 8-7. Park 1200 Transition Area Framework



Figure 8-8. Park Centre Transition Area Framework

#### **Park Centre Transition Area**

*Now:* North of Park 12 Hundred, across West 120th Avenue is the 311-acre Park Centre area, characterized by small- to medium-sized employers. There are fewer vacant parcels in this area, and fractured ownership limits opportunity for large scale development without parcel consolidation. Adams County maintains a presence and could partner with the City of Westminster on economic development activities in this area.

*Vision:* This area is envisioned to maintain a mix of office buildings with light industrial, flex-spaces and R&D uses. Expansion of existing institutional uses or new institutional uses, such as schools or religious assemblies, are strongly discouraged within this area. Similarly, highway-oriented hotel or commercial uses should be limited to existing retail properties and not further encroach into potential office and light industrial areas. Siting of future buildings should maximize the incredible view opportunities west of Pecos Drive and also west of Park Centre Drive and trail connections could facilitate access from 124th Avenue to the Big Dry Creek trail system.

#### WESTMOOR & VICINITY EMPLOYMENT AREA

*Now:* Westmoor features Westminster's largest office campuses, attracting major employers with room to expand and regional access to US 36. Abutting the Rocky Mountain Metropolitan Airport to the north, and the Walnut Creek Golf Preserve to the south, this Transition Area north of West 108th Avenue and west of Wadsworth Parkway is characterized by meandering roads and integrated green space, and features dramatic views of the Front Range. The Transition Area does not include retail, commercial, or residential developments at present. However, employers have expressed a desire for restaurants and services, as well as an interest in opportunities to provide nearby workforce housing. Similarly, to compete with office locations in the US 36 corridor, a greater mix of amenities will be necessary such as a walkable form, dining, support services, and lodging. One potential approach may be formation of an "aerotropolis" to complement work planned in Jefferson County at the Verve development site and the existing aerospace sector in Westminster. With a 9,000-foot runway, the airport already functions as a reliever for Denver International Airport.

*Vision:* The future development and buildout of this area is envisioned to introduce flex spaces and more research and development (R&D) facilities. Site design should anticipate a more walkable form with trails through and between development sites and connectivity to workforce housing opportunities across Simms Street in Broomfield. Connections to the adjacent 420-acre Westminster Hills Off-Leash Dog Park and its network of trails is



Park Centre Offices

#### AEROTROPOLIS

Aerotropolis developments consist of clusters of aerospace businesses and associated development that complement each other and their accessibility to an airport. Such clusters typically include time-sensitive manufacturing and distribution facilities, such as aerospace, biopharma, electronics, and e-commerce; hotel, trade and exhibition complexes; and office space for air-travel intensive executives.

#### ROCKY MOUNTAIN METROPOLITAN AIRPORT AND AIRPORT ZONES

The Airports Environs Land Use Plan establishes guidance on compatible development around Rocky Mountain Metropolitan Airport. The Airport Influence Area is that property within the environs of the Airport, where particular land uses either are influenced by or will influence the operation of the airport, in either a positive or negative manner. This area considers Runway Protection Zones, Approach Zones, Traffic Pattern Areas, and Airport noise contours down to 65 Day/Night Level (DNL) and then establishes a buffer around those features that extends to prominent geographic features and roads.

a potential amenity for Westmoor. Strategies should also be identified to encourage heavy truck traffic to use Simms Street to access the proposed future Jefferson Parkway to minimize cut-through traffic from industrial uses in Broomfield. Workforce housing in this area could be supported with thoughtful development of the land southwest of West 108th Avenue and Wadsworth Parkway and would further support provision of retail and restaurant uses in Westmoor. All uses in this area should incorporate appropriate noise attenuation measures due to the presence of Rocky Mountain Metropolitan Airport, whose crosswind runway establishes an approach zone over Westmoor and whose operations for the primary runway form a looped racetrack pattern with the downwind leg over Westmoor.



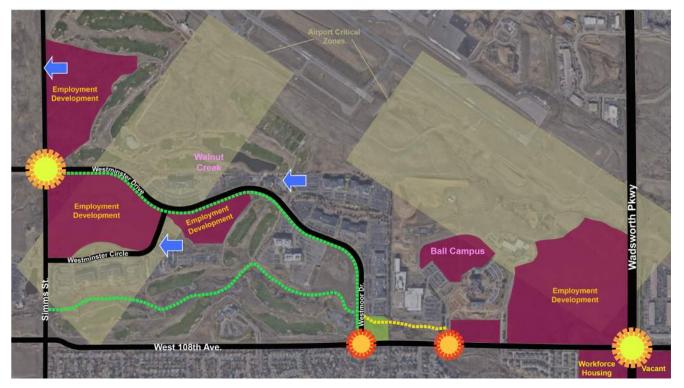


Figure 8-9. Westmoor & Vicinity Employment Area Framework

#### **NORTH I-25 FOCUS AREA**

*Now:* The North I-25 Focus Area comprises approximately 282 acres of land between West 144th and West 134th Avenues, with I-25 and Huron Street bordering the east and west, respectively. Adjacent development includes the Orchard Town Center-a mixed-use development just to the north. To the east of I-25 in Thornton, there is a mix of large-format retail commercial uses. The City of Westminster has a sales tax sharing agreement with the City of Thornton that covers a large portion of this area. This Focus Area is the only remaining site in Westminster with I-25 visibility, which is beneficial for office and commercial development. Additionally, the convenient access from I-25-with two major interchanges at West 136th and 144th Avenues-provides opportunity for expanded retail commercial uses adjacent to these streets. The McKay Drainageway project addressed stormwater management for the area by removing several properties from the floodplain, thereby facilitating opportunities for development. This project also established a trail facility that connects this area to McKay Lake to the west, providing access to recreation. Realignment of the Bull Canal within the Foster Farm properties would also enhance development opportunities by addressing the irregular parcel configurations. An additional infrastructure improvement is a new North Huron Interceptor Sewer to address limitations of wastewater service in this area. This improvement will enable continued build out of Orchard Town Center and other land uses compatible with the Comprehensive Plan.

*Vision:* The city has long envisioned the North I-25 Focus Area as a key employment hub and major gateway into the city. This area is anticipated as a district of office, research and development, and medical-related uses that maximizes employment opportunities in the area, brings daytime populations to further energize the Orchard Town Center, and complements the growing medical uses already established with the St. Anthony North Health Campus. The city anticipates future hospital expansion and, therefore, will take measures to ensure adjacent properties are developed in a compatible manner; for example, limiting uses that may object to noise from ambulances and helicopters. Additional retail should focus on experiential uses such as complexes of dining and entertainment, as well as those that complement employment uses. Buildings should be designed to create a strong presence along I-25. There is limited public transportation to or within this area, but design standards can help establish a walkable and bikeable environment. In consideration of Thornton identifying the area across I-25 as a Regional Mixed-Use Center, the long-range transportation planning for the area should identify opportunities to provide transit access to the existing express bus services that travel from West 120th Avenue along I-25 to State Highway

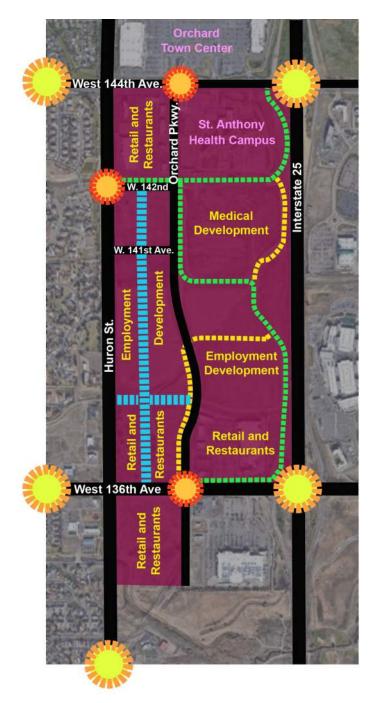


St. Anthony North Health Campus

7. Should available resources or planned infrastructure support housing within this area, it should prioritize the opportunity for a continuum of care approach that provides supportive living environments for seniors in proximity to the St. Anthony North Health Campus. Housing development in this area should also provide Public Land Dedication on-site due to the lack of existing parks and recreation facilities in the area. As a transition measure the significant landscape edge along the east side of Huron Street should be maintained.

Potential Street Connections<br/>Potential Bike/Ped NetworkExisting Bike/Ped NetworkExisting Bike/Ped NetworkPrimary GatewaySecondary Gateway<br/>Viewshed OpportunitiesCatalytic Site<br/>Major<br/>DestinationPark AmenityMajor Transit Facility

Viewshed Opportunities





This chapter provides an overview of plan compliance, management, reporting mechanisms, and update protocols. Specific topics include guidance for development regulations and review, growth management and planning for future focus areas. Additionally, this section summarizes city planning efforts that will continue to influence the implementation of and future updates to the Comprehensive Plan.

MINIS

IAN AD



Restored Savery Savory Mushroom Water Tank

### 9.1 LEGAL EFFECT OF PLAN ADOPTION

Westminster City Charter Section 4.16 authorizes planning for the use, division, and development of land for the general purpose of protecting the public health, safety, and welfare. Furthermore, the city is authorized by Part Two of Title 31, Chapter 23, C.R.S., to make, adopt, amend, extend, add to, or carry out a master plan for the general purpose of guiding and accomplishing a coordinated, adjusted, and harmonious development of the municipality.

By setting goals and policies, the Plan establishes a vision and identifies actions needed to reach those goals. The Plan organizes the community's ideas into a single document that can be shared with residents, community partners, businesses, and future leaders. There is no specific financial commitment for implementation of the Plan but will be regularly consulted as a guide for decision-making.

Land uses shown in the Land Use Diagram may be affected by preexisting vested rights or contractual commitments. The applicability and scope of such rights or commitments, if any, will be reviewed and determined at the time of development plan approval.

### 9.2 COMPREHENSIVE PLAN COMPLIANCE

### **DEVELOPMENT REGULATIONS**

Development of property within the city shall continue to be subject to all procedures and regulations established for development pursuant to the Westminster Municipal Code (W.M.C). This shall include such considerations as site planning, architecture, parking, landscaping, and other design criteria. The city conducts design review for new projects with design standards that correspond to different development typologies. These standards generally establish neighborhood-scale considerations for design, site, and building design elements. Additional guidelines may be developed for particular areas of the community with special conditions or unique opportunities.


#### **DEVELOPMENT REVIEW**

One of the primary intents of the Plan is to provide information, guidance, and direction for future development. The Planning Manager is authorized by W.M.C. to interpret the Plan in specific cases and determine compliance.

Implementation of and alignment with the Plan's four Plan Cornerstones and the other goals and policies will be key considerations during review of future development proposals. While there is a desire for flexibility and the ability to respond quickly to high-quality projects and changing market demands, there is also a responsibility to focus on creating and maintaining a variety of great neighborhoods; supporting a stable and diverse job base; and providing green spaces and opportunities for arts and culture. As projects are reviewed and competing issues arise, it will be the responsibility of the approving authority to balance these needs to meet all four Plan Cornerstones of the Plan.

Determining compliance with the 2040 Comprehensive Plan requires a review of the proposal against the land use character types and the other goals and policies of the Plan. The following criteria have been developed for use during the review process to determine whether or not a proposed development is achieving the vision and goals established in this Plan and thus meeting W.M.C. requirements.

- 1. Does the proposed development generally advance the four Plan Cornerstones contained in the Comprehensive Plan?
- 2. Is the proposed development supportive of the form and use requirements established for the applicable land use character type?
- 3. Will the proposed development strengthen the character of the area by:
  - a. Providing appropriate infill development and, if applicable, removing obsolete development that does not contribute to the quality of the surrounding area;
  - b. Adding to the mix of uses to support a neighborhood unit and/or contribute to the vitality of an activity center;
  - c. Improving the streetscape and connectivity within and adjacent to the area; and
  - d. Meeting or exceeding the development quality of the surrounding area?
- 4. Does the proposed development provide appropriate transitions between uses? In more urban locations these transitions should generally be accomplished by design elements that allow adjacent buildings to be in close proximity to one another. In suburban locations these transitions should be addressed through separation of uses and/or buffering, such as decreased heights, increased setbacks, and landscape screening.





### 9.3 PLAN MANAGEMENT

To keep implementation of the Comprehensive Plan on track and demonstrate progress towards desired community outcomes, it is the responsibility of the Planning Manager, in coordination with the City Council and Planning Commission, to periodically review and report out on the Plan's status. This includes a cycle of reflecting on the implementation status and achievements, and also making periodic adjustments to the Plan to ensure that it remains relevant and applicable.

On a regular basis, the Planning Division should meet to discuss plan implementation progress and challenges, gather ideas to inform the development of the Biennial Report, and identify issues to be considered for potential plan amendments.

#### AMENDING THE COMPREHENSIVE PLAN

City Council and Planning Commission may review, identify, and adopt amendments to the Comprehensive Plan throughout its planning horizon so that current issues continue to be addressed and to ensure that the Plan provides a realistic guide for the community's future growth. Amendments could include periodic updates to major functional (system) plans and area plan elements that serve to support the Plan. Citywide development potential is not fixed or finalized in the Plan. As time passes new opportunities for redevelopment and infill will arise, beyond sites identified in the Plan. These will be reviewed based on the Comprehensive Plan Amendment criteria in Municipal Code.

#### **BIENNIAL REPORTS**

Preparation of a Biennial Report to summarize implementation, issues, and next steps will help provide organization to the implementation process. The Planning Manager will oversee the development of the Biennial Report to review actions taken within the reporting period in support of the Comprehensive Plan. The report will identify projects in progress or completed, supporting plans developed, updated, or amended, enhancements or additions to city programs or services, new partnerships or intergovernmental agreements, and proposed regulatory updates adopted to help Westminster realize attainment of the Plan's four Plan Cornerstones. The Biennial Report will also identify plan amendments adopted during the reporting period, upcoming amendments for future consideration, new or revised City Council budgeting or strategic planning priorities, and a summary of key development review activities. Future reports may also include the latest status of indicators identified in the performance monitoring section of this chapter. The report does not constitute a plan amendment, but may be considered when making future plan updates.

### 9.4 IMPLEMENTATION STRATEGIES

A preliminary list of major initiatives to further the vision and policies of the Comprehensive Plan was developed as part of the engagement and plan development process. A review of the projects will occur biennially, and in conjunction with budgeting and capital planning, at which point adjustments and additions may be made. The initiatives are identified in the Implementation Action Plan and are intended to provide guidance in the development of strategic and capital improvement plans, and in the budget development process.

#### **RESOURCING IMPLEMENTATION**

The city's budget reflects careful preparation according to City Council goals, the Strategic Plan and citywide objectives. The budget process emphasizes long-range planning, budgeting for results, effective program management and fiscal responsibility. It is the city's policy to ensure that adequate resources are allocated to preserve existing assets and programs before targeting resources toward additional assets and programs, especially those that have ongoing maintenance obligations.

Successful implementation of the 2040 Comprehensive Plan may require making some incremental shifts in city existing staffing and current resource commitments, exploring new revenue streams and funding mechanisms, pursing outside resources like community partnerships, and allocating future staffing and resources to support strategy implementation actions. These shifts and adjustments must happen within the larger context of the city's overall budget process. Some preliminary ideas about resource opportunities and needs for each of these categories are summarized below.

### Examples of Incremental Shifts with Existing Staff and Resources


- Educational and awareness campaigns
- Integration of Comprehensive Plan policies into Development Code updates
- Incorporate tracking and monitoring activities into existing roles

## Examples of New Revenue Streams and Funding Mechanisms

- Identifying revenue diversification
- Utility revenue strategies

#### **Examples of Outside Resources**

- Denver Regional Council of Governments (DRCOG)
- Adams and Jefferson Counties



### 9.5 GROWTH MANAGEMENT

The city's Growth Management Program was originally established in 1978 to aid the city in balancing growth with the ability to provide and expand services including water, water treatment, sewer, police, fire, and parks and recreation. Since the adoption of the 2013 Comprehensive Plan, the Growth Management Program has been updated to remove the residential service competition, relying instead on Comprehensive Plan compliance, codified design standards, and criteria for amendments to the Plan. Currently, all city departments are invited to participate in the development process to ensure that appropriate infrastructure and services are available. Additionally, the city has a number of tools to manage growth and may consider new and/or alternative tools in future years. The existing toolkit is listed below.

#### LAND MANAGEMENT TOOLS

**Annexation.** The city's policy is to annex strategic locations that support vision attainment and financial sustainability. Official land use designation for these areas will either occur at time of annexation or as part of a development plan for proposed annexation areas.

**Development Agreements.** A voluntary contract between the city and a person who owns or controls property, detailing the obligations of both parties and specifying the standards and conditions that will govern development of the property.

**Zoning.** Zoning requirements work in tandem with the recommendations made within the Comprehensive Plan and Land Use Diagram. Zoning is the regulatory tool of which development will comply with. Any changes to zoning should be in accordance with the Comprehensive Plan.



Photo credit: Ron Booth, Westminster Station

**Specific Plan Districts (SPD).** A zoning scheme available for Focus Areas to define land uses, building forms, street typologies, amenities, and other elements to contribute to a cohesive identity for the district. As a regulatory incentive, having a SPD in place allows projects to bypass typical zoning procedures and proceed to development plans. See also Section 9.6.

**Subdivision.** A group of regulations to ensure that proposed division of property into lots for development are buildable; can be accessed safely by residents and/or occupants; are designed to be serviced by emergency responders and solid waste collection; and provide adequate environmental controls that are formalized through a "plat" recorded with the County Clerk and Recorder. This public record in the form of a plat ensures buyers a property is eligible for building permits and connections to utilities. The plat also formalizes facilities that the city or other entity may be accepting for ownership and/or maintenance such as a street, stormwater facility, or park site.

**Historic Landmark Designation.** In conjunction with the Historic Preservation Ordinance, and under guidance from the Historic Landmark Board, this type of designation can assist in recognizing and preserving the city's past as a significant part of the community.

Exactions (Public Land Dedication (PLD), Park Development Fee, and School Land Dedication). Exactions are land and/or fees collected by the city for residential development or redevelopment, and used to fund community infrastructure, service improvements, and maintenance. Generally, low densities cover a higher acreage of land, and generate less money for PLD versus higher densities occupying less land area, but generating more units and therefore result in greater value. PLD is often used for park purposes but may be used for other municipal facility needs such as utilities, fire, or libraries. The Park Development Fee supplements PLD with funds to ensure public parks in or near a development may be improved with facilities to meet the needs of future residents. School Land Dedication provides the local school district the option of either accepting land for a school site or funds to improve existing schools that will serve a development. Non-residential development is not subject to these exactions.

#### ECONOMIC DEVELOPMENT TOOLS

**Economic Development Agreements (EDA).** Economic development agreements provide assistance from government entities in exchange for meeting economic development goals. This assistance may be in the form of cash, loans, tax exemptions, or other benefits, and may be conditioned on the achievement of hiring targets or other milestones.



Water Main Replacement



**Tax Increment Financing (TIF).** Tax increment financing is a public financing method intended to stimulate private investment within a geographic zone designated in need of economic revitalization. This type of financing tool can leverage funds for public improvement within the boundaries of the zone.

**Opportunity Zones (OZ).** Opportunity zones are economicallydistressed areas where new investments, under certain conditions, may be eligible for preferential tax treatment. Designation as an Opportunity Zone may be initiated by a locality, but requires sign off at the state and federal level.

**Enterprise Zones (EZ).** The Colorado Enterprise Zone Program was created by the Colorado Legislature to promote a business-friendly environment in economically distressed areas by offering state income tax credits that incentivize businesses to locate and develop in—and non-profit organizations to assist with the needs of these communities.

**Jobs-Housing Balance.** A jobs-housing ratio of 1:1 is widely considered a good indicator of a healthy, balanced community, with one job per employed resident within a municipality. This balance indicates availability of both jobs and housing within an area, limiting commute-shed, allowing for a range of housing, and access to jobs. In consideration of Westminster's geographical boundaries and location within the US 36 Corridor, a jobs-housing balance must be considered in the context of available housing and employment opportunities within the larger region.

**Management of City-Owned Properties.** The City of Westminster owns and maintains many properties throughout the city. While facilities such as parks, fire stations, or libraries may be most visible there are a number of properties owned and intended for future development in the support of the city's Vision. Downtown Westminster is one prominent example of which city-owned property has been used to partner with private development. City ownership provides the opportunity to partner with private developers to create unique projects that support needs such as affordable housing, employment opportunities or experiential uses that contribute to quality of life.

**Small Business Assistance.** The city offers a variety of programs and resources for small businesses in Westminster. The Capital Projects Grant Program and Scholarship Program both provide reimbursement to qualifying small businesses for property improvements, training expenses, and more. The city also partners with the North Metro Small Business Development Center (SBDC) to offer resources to new and existing small businesses.



### 9.6 SPECIFIC PLANS

Specific plans are specific programs of zoning, capital improvements, and programming for Focus Areas identified in this Comprehensive Plan. The purpose of these plans is to ensure that development is planned and designed cohesively with a synergistic mix of uses; connected, multimodal circulation system; access to transit and public amenities; and adequate provision of public utilities and services. The location and boundaries of each focus area are identified in Map 8-1 in Chapter 8.

The City of Westminster will coordinate planning efforts for each focus area and determine the appropriate time for plan preparation. The plans typically include a cohesive vision for land use, architectural design, design and development standards, multimodal circulation, public amenities, and adequate utilities and services. Upon completion, each specific plan with associated rezoning or updates to the Comprehensive Plan, if applicable, will be adopted by City Council and incorporated by reference into the Comprehensive Plan. Existing, adopted specific plans include the <u>Downtown</u> <u>Specific Plan</u> and <u>Westminster Station Area Specific Plan</u>.

### 9.7 RELATIONSHIP WITH OTHER PLANS & POLICY DOCUMENTS

The City of Westminster has an extensive history of planning for the future, and local and regional planning efforts—both existing and upcoming—guide various aspects of the city's growth and development. The 2040 Comprehensive Plan is one of the city's highest-level policy documents, used to guide city leaders and staff in making long-range decisions. Even though this Plan covers a range of topics, it does not provide specific level of detail for all topics or all geographic areas within the city. The Plan is long-term in nature and separate from routine and/or immediate business needs; therefore, it may be used in conjunction with other city plans and documents. Generally, the 2040 Comprehensive Plan should be consulted when considering decisions that have long-term planning considerations. Other city plans generally provide more detail on short- and mid-term priorities and site-specific standards.

In all cases, these plans should consider the overall direction and intent outlined in the Comprehensive Plan. Where conflicts arise, a very general rule of thumb is that the more current or specific the plan is, the more they should be relied upon, especially when balancing sometimes competing policy and priority directions.

Chapter 8 provides more detail on relevant special area plans for the Focus and Transition Areas. Additionally, Chapters 2 through 7 include callouts of relevant plans. These callouts help direct the reader to find more information on the topics addressed.

THRIVING CITY •	HEALTHY	PLACES	•	GREAT	NEIGHBORHOODS	•	MANAGED	GROWTH
-----------------	---------	--------	---	-------	---------------	---	---------	--------

COMPREHENSIVE PL		
PL	CITY PLANS	EXTERNAL PARTNER PLANS
Land Use & Development	<ul> <li>Specific Area Plans</li> <li>Westminster Station</li> <li>Downtown Westminster</li> <li>Unified Development Code</li> <li>Preliminary &amp; Official Development Plans</li> <li>Sustainability Plan</li> </ul>	<ul> <li>DRCOG Metro Vision</li> <li>Adams &amp; Jefferson County Comprehensive Plans</li> <li>North Plains Area Plan</li> <li>Rocky Mountain Metro Airport Environs Land Use Plan</li> <li>Arvada, Broomfield, Federal Heights, Northglenn, and Thornton Comprehensive Plans</li> </ul>
Transportation, Mobility & Connections	<ul> <li>Transportation &amp; Mobility Plan</li> <li>Bicycle Master Plan</li> <li>Roadway Master Plan</li> <li>Mobility Action Plan</li> <li>Trail Master Plan</li> </ul>	• RTD plans • CDOT plans
Health, Wellness & Community Services	<ul> <li>Parks, Recreation &amp; Libraries Plan</li> <li>Library Master Plan</li> <li>Open Space Stewardship Plan</li> <li>Arts &amp; Culture Plan</li> <li>Individual park master plans</li> <li>Hazard Mitigation Plan</li> <li>Public Safety plans</li> </ul>	• Hyland Hills Parks & Rec District Master Plan
Economic & Financial Resilience	<ul> <li>Economic Development Strategic Plan</li> <li>Urban Renewal Plans</li> <li>Economic Base &amp; Industry Opportunities report</li> <li>Retail Strategy</li> </ul>	
Housing & Neighborhoods	<ul> <li>Neighborhood Plans</li> <li>Harris Park</li> <li>Affordable &amp; Workforce Housing Strategic Plan</li> <li>CDBG Consolidated Plan</li> </ul>	<ul> <li>Foothills Regional Housing plans</li> <li>Maiker Housing Partner plans</li> </ul>
Utilities & Resources	<ul> <li>Sustainability Plan</li> <li>Water Supply Plan</li> <li>Water Efficiency Plan</li> <li>Drought Management Plan</li> <li>Other Utility Plans</li> <li>Stormwater Program/MS4 Permit</li> </ul>	• Colorado Water Plan • Mile High Flood District plans
Supporting Documents	<ul> <li>Strategic Plan</li> <li>Capital Improvement Plan</li> <li>Municipal Budget</li> <li>Westminster Municipal Code</li> <li>Individual department strategic plans</li> <li>Intergovernmental Agreements</li> </ul>	



### 9.8 PERFORMANCE MONITORING

The Comprehensive Plan is shaped by the vision and a set of plan cornerstones that state the community's aspirations for the future. Indicators are established to help monitor the Plan's performance and progress towards achieving the vision, plan cornerstones, and goals. Indicators help track and communicate progress, and can also serve as alerts to emerging problems or challenges. The Indicators below focus on community conditions in future years. National examples of indicators include the consumer price index, the number of traffic fatalities, or the unemployment rate. Indicators used by people every day include bank account balances or vehicle fuel gauges. Indicators are used to raise awareness of community issues, inform decision-making, and identify trends. The results of indicator tracking may be used to publicize good works or identify work that needs to be done. A Biennial Report indicating progress shown on plan implementation will be prepared and will include these community indicators. The report may also call for resources or policy changes needed where indicators are unfavorable. Indicator tracking will depend upon staffing, budget resources, and availability of updated data.

#### LEGEND:

COW: City of Westminster CD: Community Development CMO: City Manager's Office ED: Economic Development PRL: Parks, Recreation & Libraries PWU: Public Works & Utilities USGBC: United Stated Green Building Council

Indicator	Baseline Value	Target	Data Source	Tracking Responsibility
Utilities & Resources	\$			
Water usage per capita (gallons per capita per day)	126 gpcd	Decrease	COW, PWU	COW, PWU
Water demand from Standley Lake (rolling average)	4-year historical average	Maintain or decrease	COW, PWU	COW, PWU
Utility Condition Index (UCI)	41.5	Maintain or increase	COW, PWU	COW, PWU
Total number of green infrastructure projects	3 in service and 8 under design/ construction	Increase	COW, CD, Stormwater	COW, CD, Stormwater

Indicator	Baseline Value	Target	Data Source	Tracking Responsibility
Land Use & Develop	ment			
Current population	June 2020 Population, PEPP	Monitor	COW, CD, GIS	COW, CD
Balanced mix of land uses	2022, See Ch. 3, Map 3-1 land uses	Maintain	COW, CD, GIS	COW, CD
Coverage of Specific Plans	2 Specific Plans in place	Complete Specific Plans for remaining Focus Areas	COW, CD, Planning	COW, CD
Number of third-party rated development projects (LEED, Green Globes, etc.)	74	Increase	USGBC	COW, CD
Number of adopted municipal code amendments identified in the Implementation Action Plan	N/A	Increase	COW, CD, Planning	COW, CD
Acreage of strategic annexations to support the city Vision	N/A	Monitor	COW, CD, Planning	COW, CD
Transportation & Mo	bility			
Number of TDM programs within Westminster	2	Increase	COW, CD, Transp.	COW, CD
Drive alone modal split	See Existing Conditions report, Chart 3-1	Reduce	US Census Bureau ACS	COW, CD
Inflow/outflow commuter balance	See Existing Conditions Report, Figure 3-1	Improve balance	US Census Bureau ACS	COW, CD
Miles of bike lanes, buffered bike lanes or shared lanes	40 miles	Increase	COW, CD, Transp.	COW, CD
Total crashes	2,485 (2017 last year of data available)	Decrease	COW, Police	COW, CD

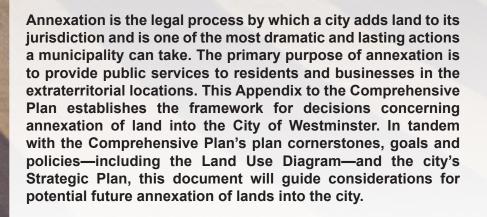
Indicator	Baseline Value	Target	Data Source	Tracking Responsibility
Health, Wellness, & O	Community Service	es		
Acres of park land	3,179	Increase	COW, PRL	COW, PRL
Trail usage (annual)	1,133,688 (2019)	Maintain or increase	COW, PRL	COW, PRL
Number of public art installations	170	Increase	COW, PRL	COW, PRL
Quality of local public schools per citizen survey results of as "good" or "very good" (combined)	54% in 2020; question not included in 2022	Increase	COW Comm. Survey	СМО
Safety - overall feeling of safety in city, results from "very satisfied" and "satisfied"	55% in 2022 (combined)	Increase	COW Comm. Survey	СМО
ISO rating	ISO Class 1 achieved in 2019	Maintain Class 1 certification	COW, Fire	COW, Fire
Number of census tracts with low income and low food access	4	Decrease	USDA	COW, PRL

# 1

#### Economic & Financial Resilience

Total employment within the city	51,089 (pre- pandemic)	Increase	COW, ED	COW, ED
Job opportunities that match skills (percentage selecting "strongly agree" or "somewhat agree")	36% in 2022 (combined)	Maintain or increase	COW Comm. Survey	COW, CMO
Revenue diversification in sources of revenue (sales tax, property tax, fees, etc.)	2022 Budget revenue sources	Monitor	COW, CMO, Policy & Budget	COW, CMO, Policy & Budget
Population with bachelor's degree or higher	40.6% (2017- 2021)	Increase	Census, ACS	TBD

Indicator	Baseline Value	Target	Data Source	Tracking Responsibility
Housing & Neighbor	hoods			
Quality of life per citizen survey (percentage of respondents selecting "good" or "excellent")	83% in 2022 (combined)	Maintain or Increase	COW Comm. Survey	COW-CMO
Percent of code cases achieving voluntary compliance	90%	Maintain or increase	COW, CD, Comm. Pres.	COW, CD
Number of registered homeowner and neighborhood associations	114	Maintain or increase	COW, CD, Admin.	COW, CD, Admin.
Total number of affordable housing units	Housing Needs Assessment (TBD)	Increase	COW, ED	COW, ED
Owner-occupied housing unit rate	64.5% (2017- 2021)	Increase	Census, ACS	COW, ED
Housing cost burdened households	Housing Needs Assessment (TBD)	Decrease	COW, ED	COW, ED



ANNEXATION ANALISIS

#### INTRODUCTION

There are two basic types of annexations: extraterritorial annexations that extend the municipal boundaries, and enclave annexations that consolidate municipal boundaries. The most common type of annexation is voluntary annexation where 50% of the record property owners representing 50% or more of the land area petition for municipal annexation. There are limited circumstances when the city may annex territory by unilateral action. Generally, this only occurs for city-owned properties or for "enclaves," which are small pockets of territory within the unincorporated county completely surrounded by the city.

The Colorado Revised Statutes (C.R.S.) establish the basic rules for the annexation of territory into a municipality. In 1987, the Colorado Governor signed legislation (Senate Bill 45) into law requiring that municipalities have a "three-mile plan" in place before they could extend their territory by annexation. Furthermore, municipalities in Colorado are required to prepare and adopt a three-mile plan prior to annexing property into their territorial boundaries per C.R.S. 31-12-105.

The three-mile plan is a long-range plan that outlines where municipalities intend to annex property and describes how they will ensure the adequate provision of services within the newly annexed territory and the remainder of the existing municipality. This document satisfies the statutory requirements of the Colorado Revised Statutes, which require a three-mile plan to be in place prior to extraterritorial annexation. This plan functions as the city's official "three mile plan "as required by Section 31-12-105 C.R.S."

This annexation appendix is not regulatory and does not commit to annexation of any of the identified locations. Rather this is a general framework to guide future consideration of annexations on a case-by-case basis.

#### PURPOSE AND NEED

Without advance planning, properties in Adams and Jefferson Counties may intensify with haphazard patterns of development, greater increases in traffic congestion, duplication of services, fiscal inequalities, and uneven standards for infrastructure and essential public services. These conditions could negatively impact the quality of life, economic development program, and ability of the City of Westminster to provide services efficiently throughout the city. Coordinating the city's actions with other governments and agencies in the North Metro area is a step toward more effective regional planning.

Benefits of annexation for owners of land within the annexed area include access to Westminster public safety response including police, fire, emergency medical service, and animal control. City street maintenance and snow removal also facilitates access by public safety responders as well as safety and convenience for lands within annexed territory. In-city utility rates, roughly 20% lower than out-of-city rates are an additional benefit of annexation. Extension of municipal ordinances also provides for city zoning, permitting, inspections, and code enforcement to ensure safe development, sanitary living conditions, and protection of property values. In-city utility rates, access to the city's portfolio of parks, recreation, libraries, arts, and cultural programming are also benefits of annexation. Finally, annexation provides residents of annexed territory the opportunity to participate in municipal governance through elections, the ability to petition the City Council and participate on city boards and commissions.

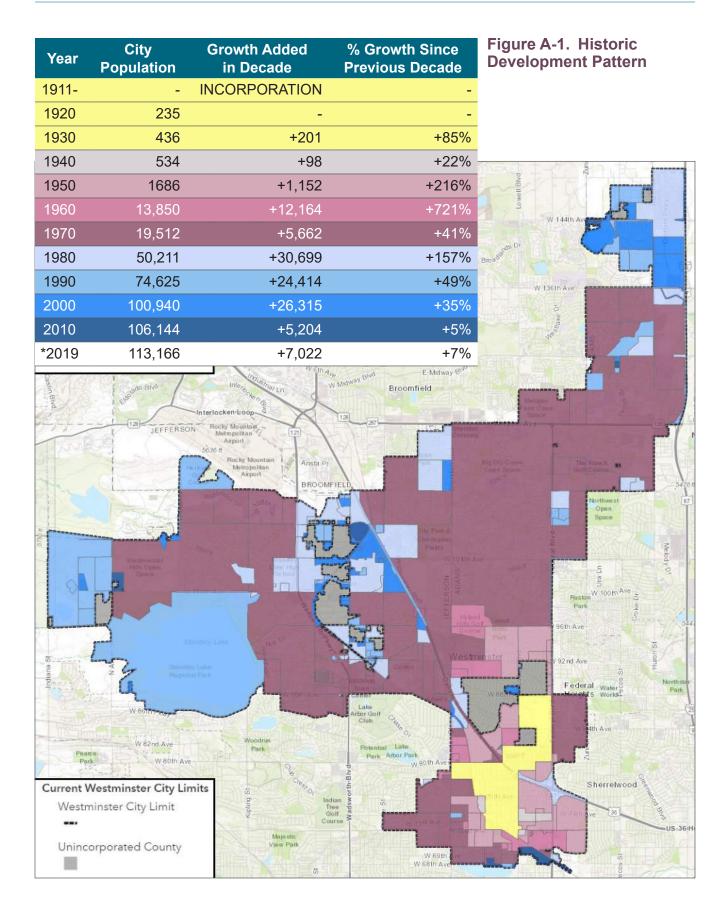
This Annexation Analysis establishes guidance to city staff when reviewing petitions for annexation and annexation of enclave areas. The Analysis identifies criteria that should be considered when a parcel of land is proposed for municipal annexation. The city has identified unincorporated parcels within three miles of the current boundaries that should be further evaluated for future annexation into the city.

#### **CRITERIA FOR ANNEXATION**

Considerations for determining feasibility of future annexation of identified parcels adjacent to the City of Westminster are outlined in the following:

- 1. Contribution to goal attainment of the city's Strategic Plan, Comprehensive Plan or similar municipal plan.
- 2. Adjacency to a Focus Area designated in the Comprehensive Plan.
- 3. Status as part or all of an enclave, i.e. a geographic area is completely surrounded by the City of Westminster.
- 4. Contribution to protecting vital municipal resources such as water supply.
- 5. Desirability as an open space area or park asset, or the location supports compatibility with an existing or planned open space or park.
- 6. Opportunities to enhance trail connections for the City of Westminster.
- 7. Location relative to the city's water service area.
- 8. Ability to be served within acceptable standards of Westminster Police, Fire, and EMS Services.
- 9. Amount of lane miles that would require maintenance by the City of Westminster.
- 10. Impacts on Westminster code enforcement resources.
- 11. Ability to accommodate uses and be developed or redeveloped in a manner consistent with the city's development standards resulting in higher quality development than if developed under applicable County standards.

No one criteria are controlling and each will be factored on a case-by-case basis for the geographic location in question and the greater or lesser relevance of each criteria.



#### GEOGRAPHY

Westminster features somewhat unusual geography as a result of the city's historic pattern of development from south to north, construction of the Boulder Turnpike in 1952 and the desire to proactively plan quality development on lands formerly within unincorporated Adams and Jefferson Counties. Roughly 80% of the city's land area is defined by annexations that occurred in 1970 through 1971. Noteworthy annexations in subsequent decades include the land for Standley Lake, Westmoor, the Church Ranch area, and North I-25. The locations described are critical sites in modern Westminster and serve as example of the importance of planning ahead for future needs, areas of housing and employment and resource protection.

#### **EVALUATION AREAS**

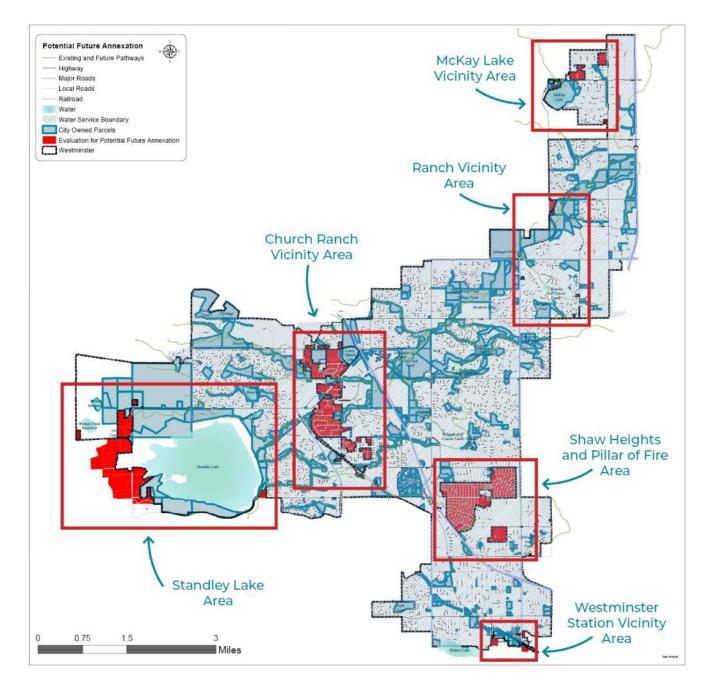
On the following page, Figure 1 groups the identified unincorporated parcels for potential future annexation into six areas:

- McKay Lake Vicinity Area
- Ranch Vicinity Area
- Church Ranch Vicinity Area
- Standley Lake Area
- · Shaw Heights and Pillar of Fire Area
- Westminster Station Vicinity Area

With each area, a future land use diagram is included to guide planned uses upon annexation.

Table D-1 provides an overview of the analysis of each area as it compares to the identified annexation criteria.

#### Figure A-2. Potential Future Annexation Areas



Criteria	McKay Lake Area	Ranch Area	Church Ranch Area	Standley Lake Area	Shaw Heights and Pillar of Fire Area	Westminster Station Area
Contributes to goal attainment of the city's Strategic Plan and/or Comprehensive Plan	√	√	$\checkmark$	$\checkmark$	√	$\checkmark$
Focus Area adjacency	$\checkmark$		$\checkmark$			$\checkmark$
Enclave condition	$\checkmark$	$\checkmark$	$\checkmark$		$\checkmark$	
Protection of vital municipal resources				$\checkmark$		
Desirability as open space or parks, or supports compatibility	$\checkmark$	$\checkmark$		$\checkmark$		
Trail connections	$\checkmark$	$\checkmark$	$\checkmark$	$\checkmark$		$\checkmark$
Westminster water service area	$\checkmark$	$\checkmark$	$\checkmark$		$\checkmark$	
Serviceable by Westminster Police, Fire and EMS	$\checkmark$	$\checkmark$	$\checkmark$		$\checkmark$	$\checkmark$
Minimal addition of lane miles	$\checkmark$	$\checkmark$		$\checkmark$		$\checkmark$
Minimal impact on code enforcement	$\checkmark$	$\checkmark$		$\checkmark$		$\checkmark$
Can be used and developed consistent with the city's development standards	$\checkmark$	✓		$\checkmark$		✓
Criteria Met:	9	8	6	7	4	5

#### Table A-1. Evaluation Analysis with Annexation Criteria

#### **MCKAY LAKE** Legend **VICINITY AREA** Employment-Office/ Institutional ) Industrial Figure A-3. McKay Campus Lake Vicinity Area **Residential Large Lot** Public/Quasi Public Residential Low Density Commercial **Residential Medium Density** Service Commercial Suburban Multi-Family **Commercial Mixed-Use Urban Multi-Family** Mixed-Use Activity Mixed-Use Neighborhood Parks/Golf Courses Specific Area Plan Open Space/Creek Corridor **Employment-Flex** Agricultural/Conservation Area Neighborhood Office



#### **Description:**

The McKay Lake Area is a grouping of 16 parcels consisting of 52.3 acres that are located amongst the northernmost portion of the City of Westminster. The area is bounded by Huron Street on the east, Zuni Street on the west, West 136th Avenue on the south, and West 148th Avenue on the north. The parcels are surrounded by either the City of Westminster or the City and County of Broomfield. The area is adjacent to the North I-25 Focus Area.

#### Land Use:

All of the parcels in this area are used for residential purposes, generally on small acreages. The parcels are all located within Adams County and included zoning designations of A-1, A-2, and A-3. Some of the properties include horse stables as accessory uses. The anticipated future uses are lower density residential to balance with the large amount of entitled Retail Commercial, Mixed-use, Multi-family, and Office lands situated east of North Huron.

#### **Transportation:**

These parcels have convenient access to I-25 as the major transportation corridor in this area and connections to E470/ Northwest Parkway to access regional employment areas and the Denver International Airport. The arterial streets in this area include North Huron Street, West 144th Avenue, and West 136th Avenue. The City of Westminster maintains a large portion of the local and collector streets in and adjacent to this area.

#### **Utility Provisions:**

Many of the parcels are served either by wells and septic systems or by the Mile High Water Company. All of the parcels are located within the Westminster Water Service Area.

#### **Community Services:**

This area includes parcels within the North Metro Fire Rescue District and is served police services by the Adams County Sheriff's Office. As these properties are completely surrounded by the City of Westminster and the City and County of Broomfield, 911 calls are fielded by both dispatch centers and it is common for either jurisdiction to respond to calls in theses unincorporated areas.

Annexation of sites within this area is anticipated to have a minimal resource impact on municipal code enforcement due to the relatively small geography and the anticipated large lots residential development pattern.

#### **Open Space, Parks & Recreation:**

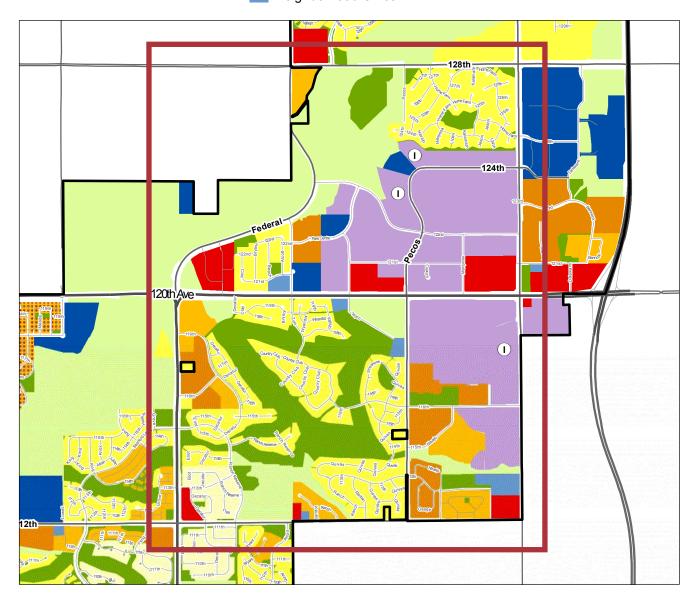
This area is named for the large open space property owned by the City of Westminster, McKay Lake Open Space. Along with this open space, there are a number of public and private parks in this area and immediate vicinity. The trails at McKay Lake Open Space connect to the I-25 Trail and eventually to the Big Dry Creek Trail, which is the main artery of Westminster's trail system. The nearest city recreation center is the City Park facilities. The nearest city library is the College Hill Library. As with adjacent areas within the city limits through the Colorado Libraries Collaborate! Program, any Colorado public library cardholder can check out materials from any participating library in the state. Many residents in this area have access to the Mamie Doud Eisenhower Public Library in Broomfield and the Anythink Library Wright Farms in Adams County. Residential development in these areas should provide full Public Land Dedication under the Westminster Municipal Code (W.M.C.) to provide opportunities for resident-serving municipal uses.

#### Summary:

This area has value for future annexation into the City of Westminster limits. Most of the parcels are enclaves of the city. The city already maintains the majority of the streets in this area and provides police, fire, and EMS service when needed. It is unlikely that the city would pursue any redevelopment and densification of the area, as significant development capacity exists within the established North I-25 Focus Area and sewer capacity is limited within this portion of the city.

If annexation is pursued, additional fiscal impact analysis would occur. However, it has been identified that the area does not include any commercial properties, so it would not bring additional sales tax revenue into the city. The property taxes from large-lot residential properties are unlikely sufficient to pay for the cost of extending municipal services.





#### **Description:**

The Ranch Vicinity Area includes only five unincorporated parcels consisting of 16 acres. The area is bounded by Pecos Street on the east, Federal Boulevard on the west, West 112th Avenue on the south, and West 128th Avenue on the north. The parcels are either enclaves within the city or they are surrounded by the City of Westminster and the City and County of Broomfield. These areas are convenient to employment opportunities in the Park Centre and Park 1200 area, as well as the Wagon Road Park-n-Ride that has express bus service to Downtown Denver. For these reasons, it is expected there will be a desire for these parcels to develop in the future.

#### Land Use:

The three parcels south of West 120th Avenue are all residential properties with occupied residences. Of the two properties located near the intersection of West 128th Avenue and Zuni Street, the south property is owned by the City of Westminster and an annexation application was filed in 2015. The north parcel is privately owned and has a vacant house on the property. All of the properties are zoned A-3. If annexed, the anticipated development pattern is low to medium density residential use compatible with adjacent residential development and which can provide housing opportunities for employers in the vicinity such as in Park Centre and Park 1200.

#### Transportation:

The parcels in this evaluation area have convenient access to I-25 and are served by arterials including West 120th Avenue, West 128th Avenue, West 112th Avenue, Federal Boulevard, and Pecos Street. The nearby local and collector streets are either maintained by the City of Westminster, the City of Northglenn, or the City and County of Broomfield. The Wagon Road Park-n-Ride is nearby and provides express bus service to Downtown Denver and service to Denver International Airport.

#### **Utility Provisions:**

The parcels are all located within the Westminster Water Service area.

#### **Community Services:**

The parcels are served by the North Metro Fire Rescue District and the Adams County Sheriff's Office. Due to their location, the city would likely be the first responder to any 911 calls. The unincorporated parcels are small in size and population, and likely will not generate a significant amount of service calls unless there were significant changes in use and intensification. Annexation of sites within this area is anticipated to have a minimal resource impact on municipal code enforcement due to the relatively small geography and the anticipated residential development scheme.

# **Open Space, Parks & Recreation:**

The Big Dry Creek Open Space bisects this area and provides some direct connections to the parcels. The Big Dry Creek Park, Stratford Lakes Park, and Ranch Park are near these properties. On-street and off-street trails and trail connections in this area are numerous. The closest city recreation center is the City Park facilities. The closest city library is the College Hill Library.

# Summary:

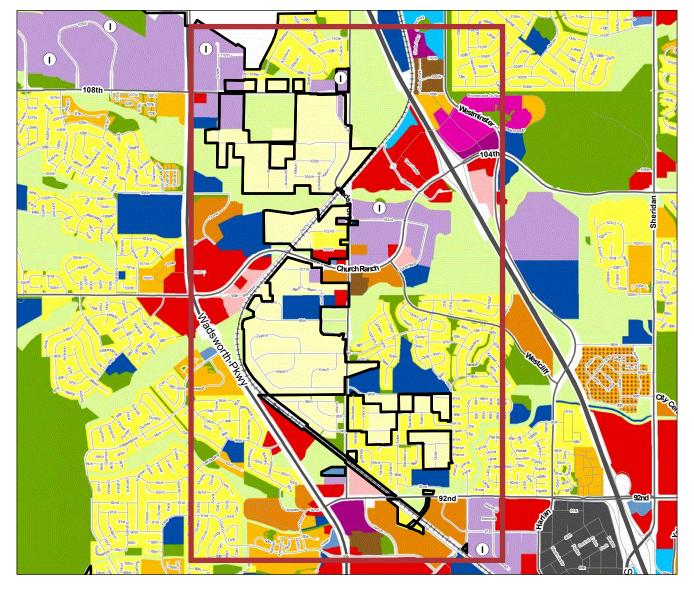
The three parcels south of West 120th Avenue are good candidates to consider for future annexation. They are already developed residences that currently use city roads and services. Given that these parcels feature no commercial uses, they would likely not provide substantial tax revenue. The large vacant property located at the intersection of West 128th Avenue and Zuni Street presents the greatest opportunity for annexation. The property could be developed for residential purposes that could further the city's goals on housing and the city could regulate the type and quality of development to ensure compatibility with the adjacent Big Dry Creek Open Space. As the property could not be annexed into Broomfield without the action of the State Legislature, it is unlikely that this property could develop without the City of Westminster agreeing to provide water and sewer services.

# CHURCH RANCH VICINITY AREA

Figure A-5. Church Ranch Vicinity Area

# Legend





# **Description:**

The Church Ranch Vicinity Area is a large grouping of 336 parcels consisting of 400.3 acres located in the central portion of the city. The area is bounded by US 36 on the east, Wadsworth Parkway on the west, West 88th Avenue on the south, and West 112th Avenue on the north. The parcels are all enclaves within the city. This area is in close proximity to the Church Ranch Focus Area and has convenient access to both the Brookhill and Downtown Focus Areas. These parcels also have proximity to employment opportunities in the Westmoor area and others along the US 36 corridor. For these reasons it is appropriate to evaluate the potential for future annexation of this area.

# Land Use:

The majority of the parcels are small residential acreages, however some commercial uses can be found in the area. The properties are all located within Jefferson County and include a wide range of zoning. Zoning in this area includes P-D, A-1, A-2, MR-1, R-1, R-2, SR-1, SR-2, and C-1. Jefferson County's North Plains Plan identifies a number of uses within these zoning categories that are discourage or prohibited, for example non-residential uses that may results in nuisances.

Should the city annex these locations, it would seek to honor the development pattern identified in the North Plains Plan. The city would also be cognizant of the presence of the Rocky Mountain Metropolitan Airport and, where appropriate, ensure uses that are compatible with the existing and planned air space activities. Figure D-5 more particularly identifies planned land uses if annexed into Westminster.

Consolidation of smaller parcels into larger development sites is essential to developing and/or redeveloping many of these sites, particularly in the area along Wadsworth Boulevard between Church Ranch Boulevard and the BNSF underpass.

# **Transportation:**

This area has access to US 36 and arterials including Wadsworth Parkway, West 92nd Avenue, and Church Ranch Boulevard. Many of the local streets are maintained by Jefferson County and are not compliant with City of Westminster specifications. US 36 features express bus service from Downtown Denver to Boulder with a station at Church Ranch Boulevard, however connectivity from these parcels to the RTD station is circuitous and not well supported by "first mile, final mile" connections. The recent increase in population in the surrounding area, including within Broomfield, has created traffic issues on many of the collector and local streets in the area due to cut through traffic between the locations of housing and employers.

# **Utility Provisions:**

These parcels are generally served by a well and septic system or were part of the former Standley Lake Water and Sanitation District. The district was absorbed into the city's water and sanitary system. All of the parcels are within the city's Water Service Area. One very small site, roughly 0.28 acres, located on Pierce next to the BNSF railroad, should be further evaluated due to its immediate proximity to the city's Semper Treatment Plan and Clear Well.

# **Community Services:**

The parcels are all served by the North Metro Fire Rescue District and the Jefferson County Sheriff's Office. Given the proximity to Westminster Fire and Police Stations, the city regularly responds to calls in this area.

Annexation of sites within this area could potentially have significant impact on municipal code enforcement due to the number of existing developed uses not in compliance with city ordinances and activities such as outdoor storage, unpaved surfaces, and varying levels of maintenance and upkeep.

#### **Open Space, Parks & Recreation:**

The Church Ranch Vicinity Area includes several city owned open spaces and parks that can provide some limited services to the residents. The large unincorporated areas do not feature any parks, but they are located within the Apex Park and Recreation District whose Lake Arbor Center is the nearest facility. A missing gap in the city's Big Dry Creek Open Space, and only stretch of on-street trail for the Big Dry Creek Trail, cuts through the middle of this area. This area is located between the West View Recreation Center and the City Park Recreation facilities. The nearest city library is College Hill Library. Through the Colorado Libraries Collaborate! Program, any Colorado public library cardholder can check out materials from any participating library in the state. Many residents use Jefferson County's Standley Lake Branch located adjacent to 88th Avenue and Kipling Street.

#### Summary:

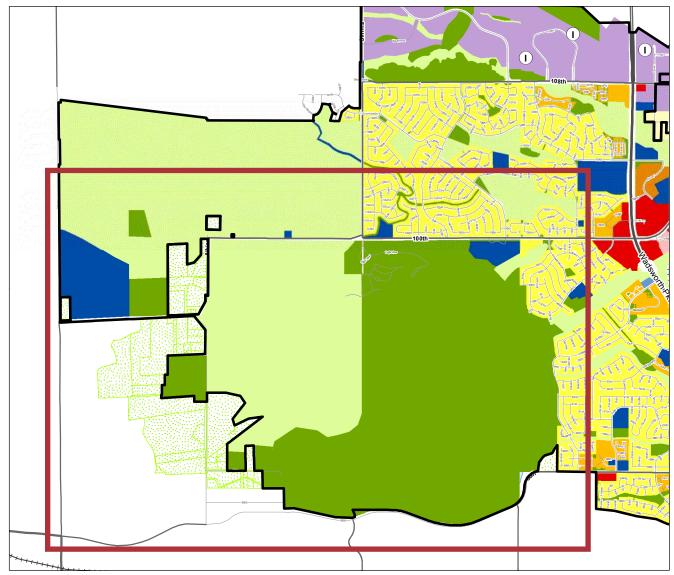
This area presents a strategic annexation opportunity given its adjacency to three Focus Areas, areas of employment and its central location, however staffing and resource impacts to the city are a consideration. Municipal impacts include a burden in road maintenance, fire and police calls, and code enforcement activities. The area includes some large vacant and underutilized properties that, when future development occurs the city, could ensure that the future development complies with city Development Standards, preserves the mission of the Rocky Mountain Metropolitan Airport, and provides opportunities for housing and employment supportive of the city's goals.

When the city took control of the Standley Lake Water and Sanitation District, it signed an agreement that allowed the city to require annexation on the property owners before it would provide any new connections to the water and sewer system. This has proven to be a useful tool to ensure quality development and thoughtful extension of municipal utilities.

In addition to the expected impact on code enforcement resources, many of the residents care for livestock on their properties and that will increase the workload on the city's Animal Control Officers. Some commercial uses already exist in this area; however, revenue generation is unlikely to provide sufficient funds for activities such as street maintenance, let alone improvement costs.

Many residents of this area have engaged with Westminster City Council on growth related concerns, but municipal authority is generally limited to locations within the city limits. Should there be a desire to further manage growth, then annexation is necessary to accomplish this. It is recognized that some property owners in the area have identified a preference to retain the large lot semi-agricultural character of the area. Where development may occur, opportunities to maintain farm and ranch characteristics should be preserved, such as has been accomplished with the Heritage at Church Ranch senior housing.





#### **Description:**

The Standley Lake Area is a large grouping of 52 parcels covering 439.7 acres that are located in the western portion of the city. The area is bounded by Independence Street on the east, Indiana Street on the west, West 87th Avenue on the south, and West 100th Avenue on the north. The parcels north of West 96th Avenue are enclaves within the city.

#### Land Use:

The parcels located in this area are primarily large residential acreages with a few agricultural and industrial uses. The largest non-residential uses are horse boarding. The parcels are all located within Jefferson County and are zoned P-D, A-1, A-2, and SR-2.

#### Transportation:

This area does not feature convenient access to a highway or any major arterial roads. The smaller arterials and local streets in this area include West 100th Avenue, West 96th Avenue, West 86th Parkway, West 88th Avenue, Simms Street, Alkire Street, and Indiana Street. A large portion of the streets are maintained by either the City of Westminster or the City of Arvada. Some of the streets and small roads are maintained by Jefferson County, but they are likely not constructed in accordance with City of Westminster specifications. The future Jefferson Parkway, if constructed, would run parallel to Indiana Street and potentially result in significant development interest in the area.

#### **Utility Provisions:**

None of the parcels in this area are within the city's Water Service Area. The city would only likely be able to extend water service to the parcel at the south east corner of Standley Lake. The rest of the parcels are served by wells and septic systems. The primary interest in annexation of these lands is to ensure adequate protection of Standley Lake, which provides drinking water to over 300,000 residents in Adams and Jefferson Counties.

#### **Community Services:**

The Standley Lake Area is served by the Arvada Fire Department and Jefferson County Sheriff's office. The city responds to service calls in this area as a large part of this area is within the city limits. Despite the extreme geographic reach of some of these sites, the code enforcement impacts are anticipated to be minimal since the properties would remain large acreages with minimal additional development, if any.

# **Open Space, Parks & Recreation:**

This area contains the Standley Lake Regional Park and the Westminster Hills Open Space, however smaller neighborhood parks are only found in neighboring Arvada. Many of these properties could serve as valuable additions to the city's Open Space. The closest city recreation center is Westview Recreation Center and the nearest city library is College Hill Library. Through the Colorado Libraries Collaborate! Program, any Colorado public library cardholder can check out materials from any participating library in the state. Many residents use Jefferson County's Standley Lake Branch located adjacent to 88th Avenue and Kipling Street.

# Summary:

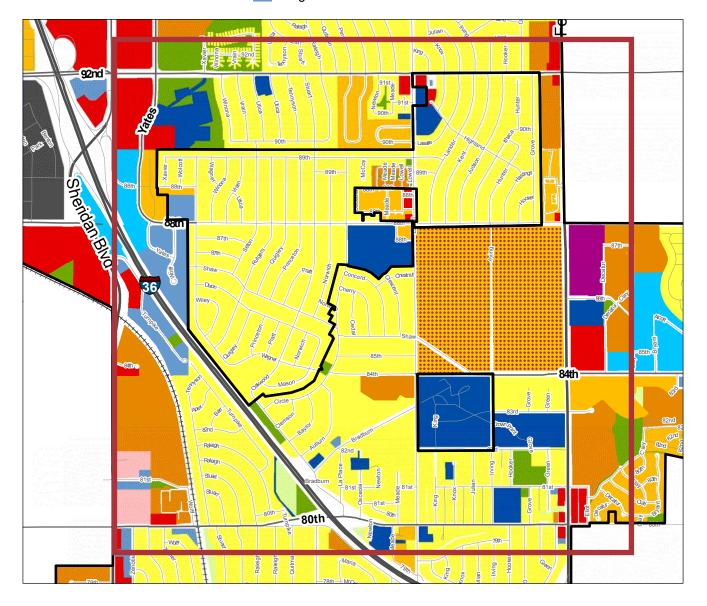
Parcels within this area are sensible for annexation into the city for environmental factors. The parcels are primarily located upstream of Standley Lake and if developed could pose additional risk to the city's water supply. When the Jefferson Parkway is constructed, the interest in developing these parcels would increase. Additionally, if the parcels were under city jurisdiction, other potential hazards such as oil and gas extraction activities could be mitigated or eliminated.

Due to the distance from the city's Water Service Area and police and fire services, it would be unlikely that the city could adequately support intensification of development within this area without expending a large amount of capital to construct additional infrastructure. In 2016 the city also signed an Intergovernmental Agreement with the City of Arvada that put a boundary of annexation in place to ensure that Arvada would not annex and develop these parcels.

# SHAW HEIGHTS AND WESTMINSTER HEIGHTS AREA

Figure A-7. Shaw Heights and Westminster Heights Area





# **Description:**

The Shaw Heights and Westminster Heights Area is a grouping of contiguous parcels of the Shaw Heights Subdivision, the remaining unincorporated land owned by the Pillar of Fire and a small parcel on West 80th Avenue. Collectively this evaluation area include 1,687 parcels consisting of 378.6 acres. The area is bounded by Clay Street on the east, Yates Street on the west, West 80th Avenue on the south, and West 92nd Avenue on the north. The Shaw Heights and Pillar of Fire parcels are enclaves within the city. The western portions of this area are convenient to the Downtown Westminster Focus Area and Sheridan Park-n-Ride facility.

# Land Use:

A vast majority of the parcels in this area are developed as detached single-family homes. Within the Shaw Heights subdivisions, duplexes, townhomes, and some limited multi-family can be found. The Pillar of Fire parcel contains the remaining land owned by the church that was not previously annexed into the city boundary. That parcel has several residences, the historic "Westminster Castle," and the private Belleview Christian School. Within this area, there are several commercial parcels. All of these parcels are located within Adams County and the zoning designations include P-U-D, A-2, C-1, C-2, C-4, R-1-C, R-2, R-3, and R-4. The area is expected to remain primarily low and medium residential densities as shown in Figure D-7.

# **Transportation:**

These parcels have access to US 36 and arterial streets including Federal Boulevard, West 92nd Avenue, and West 80th Avenue. Within the Shaw Heights subdivision, many of the local and collector streets are maintained by Adams County. These roads account for a sizeable amount of lane miles that if annexed would become the city's responsibility for maintenance. The Sheridan Park-n-Ride provides express bus service to Downtown Denver and Boulder, providing regional connections to areas of employment for residents of this area.

# **Utility Provisions:**

The parcels in this area are all within the city's Water Service Area and they are connected or can connect to the city's water and sewer system as "out of city" users. If the city were to consider annexing these out of city accounts, a financial analysis should be done to determine the impact to fee revenue as out of city users pay a higher fee for water than in city users.

#### **Community Services:**

These unincorporated parcels are served by the Adams County Fire Protection District and the Adams County Sheriff's Office. The local Adams County Fire Protection District station is currently shutdown and is not in active service. The city frequently responds to calls for police, fire, and EMS service in this area due to the distance from the fire stations and Adams County Sheriff's Office.

Code enforcement would be significantly impacted if these areas were annexed due to conditions such as varying degrees of maintenance and upkeep, a large number of home-based businesses that would not typically be authorized within the city, and inconsistent standards under which construction was completed. Furthermore, the sheer volume of potential requests for service resulting from the addition of over 5,000 residents from this area to the city who could file nuisance complaints and push for abatement is beyond the current available resources of the Community Preservation Division. Additional staffing would likely be necessary if there was a desire to maintain the current level of service for code enforcement across the city, as the annexation of this area would consume a notable portion of overall existing code enforcement capacity.

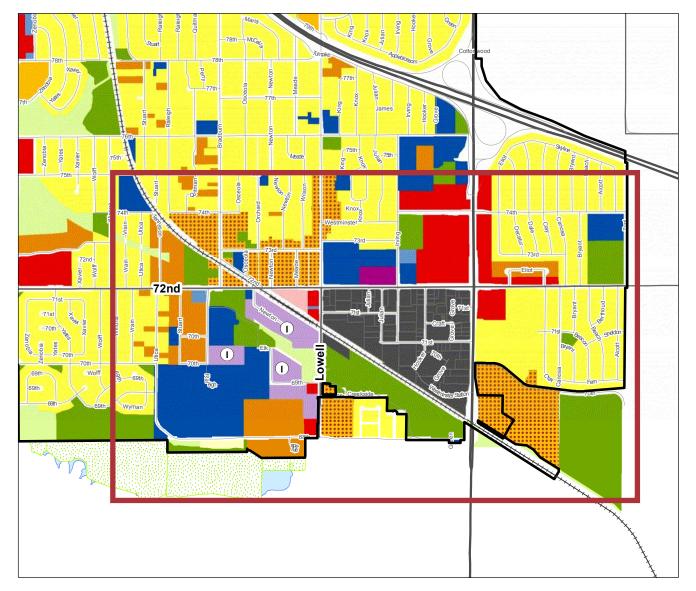
#### **Open Space, Parks & Recreation:**

This area lacks access to open space and trail facilities and has very few parks available. The community has a need for neighborhood and community parks. City Center Park, Oakwood Park and Westminster Swim and Fitness facilities are near this area. The Irving Street Library is the nearest city library. Some area residents use the 15-acre Rotary Park maintained by the Hyland Hills Park & Recreation District.

#### Summary:

While the city does provide some Fire, EMS, and Police services for this area, the large amount of County maintained streets would be an added burden to the city's streets maintenance responsibilities. The small amount of commercial properties in this area would likely not generate sufficient revenue to pay for the additional street maintenance costs. Given the position of these homes within the city, it is likely the city is realizing a large portion of the sales tax from these residents already. As discussed above, code enforcement impacts are expected to be considerable. Annexing the Shaw Heights and Pillar of Fire Area would likely represent a high cost of service for the city. However, it is recognized that some residents have expressed a need and desire for municipal services that are beyond the capacity of Adams County.





#### **Description:**

The Westminster Station Vicinity Area is a grouping of 16 parcels near the city's Commuter Rail Station totaling 22.5 acres. The area is bounded by Decatur Street on the east, Lowell Boulevard on the west, West 67th Place on the south, and West 71st Avenue on the north. Only one parcel is an enclave within the city. These sites are adjacent to the Westminster Station Focus Area.

Within the context of the Denver Metro region, this is a very central location within short commute time to multiple areas of employment, places of higher education and a variety of community institutions. Areas of Adams County to the south have already witnessed a northward creep of higher density urban infill development radiating out from the Highlands and Berkeley neighborhoods of Denver.

# Land Use:

These parcels include some residential uses, but the majority are commercial uses. The current uses include self-storage, auto parts stores, and a gas station and convenience store. All of these parcels are located within Adams County and the zoning designations include P-U-D, C-1, C-5, R-2, and I-1. The parcel owned by the city that is within the Little Dry Creek Open Space and trail system had an application for annexation filed in 2015. Redevelopment of these sites should be considered in context with the Westminster Station Specific Plan, objectives identified for Historic Westminster and the Federal Boulevard Corridor Plan currently underway. Future annexation of key commercial properties on the east side of Federal Boulevard adjacent to West 70th Avenue would provide greater assurance that redevelopment is done in a manner that supports the public and private investments at Westminster Station. Additional annexations further south along Federal Boulevard are cautioned due to small parcel size with fractured ownership and a number of land uses and business types that would be nonconforming to the W.M.C.

#### Transportation:

These parcels have good access to US 36 and arterial streets including Federal Boulevard, Lowell Boulevard, and West 72nd Avenue. The area includes many streets that are already maintained by the City of Westminster. Federal Boulevard is maintained by the State of Colorado. Streets that would be included in an annexation would not result in a significant amount of lane miles that would become the city's responsibility for maintenance. The area is also easily accessible to Westminster Station, featuring 15-minute commuter rail service to Downtown Denver.

# **Utility Provisions:**

Only a few of the parcels in this area are within the city's Water Service Area. Most of these parcels are connected to the Crestview Water and Sanitation District, which receives water from Denver Water. Infrastructure in this area is generally very old and, as it nears the end of its useful service life, will be an expensive endeavor to repair and/or replace while continuing to ensure safe and reliable water and wastewater service.

#### **Community Services:**

These unincorporated parcels are served by the Adams County Fire Protection District and the Adams County Sheriff's Office. The local Adams County Fire Protection District station is currently shutdown and not in active service. The city does not often respond to calls for police, fire, and EMS service in this area, however Westminster Fire Station No. 1 is located within a mile or less of each parcel. Given the relatively few numbers of parcels in this area, impacts to code enforcement activities are anticipated to be minimal.

#### **Open Space, Parks & Recreation:**

This area has convenient access to the new Westminster Station Area park and the connecting trails. The southern portion of the city does not have a sizeable amount of open space or trails, but the Little Dry Creek trail does provide some access and eventually will be the backbone of a regional trail system, as described in Chapter 5 of the Comprehensive Plan. The small number of residences are not likely to generate a huge demand for parks and recreation needs. The MAC and Westminster Swim and Fitness facility are near this area. The Irving Street Library is the nearest city library. Hyland Hills Parks & Recreation District maintains the Donald Critchfield Sports Complex at Hidden Lakes that is also a recreational amenity for this area.

# Summary:

The parcels that are enclaves within the city and the parcels that are within the Westminster Water Service area would be good candidates for a future annexation. The other remaining parcels should be further studied to determine if the city can equitably serve the properties. The parcels adjacent to Lowell and 69th Avenue used for self-storage parcels offer a good opportunity for redevelopment, and when such parcels do redevelop, it is desirable that they redevelop under the city's Development Standards and form a southern gateway into Westminster Station.

# PAGE INTENDED TO BE BLANK.

# GLOSSARY OF TERMS

# ACRONYMS

ADU	Accessory Dwelling Unit
ADA	Americans with Disabilities Act
CDOT	Colorado Department of Transportation
CIP	Capital Improvement Program
DRCOG	Denver Regional Council of Governments
EMS	Emergency Medical Service
FAR	Floor Area Ratio
FEMA	Federal Emergency Management Agency
GMA	Growth Management Area
HUD	United States Department of Housing and Urban Development
IGA	Intergovernmental Agreement
LEED	Leadership in Energy and Environmental Design
ODP	Official Development Plan
PDP	Preliminary Development Plan
PUD	Planned Unit Development
RTD	Regional Transportation District
SPD	Specific Plan District
TOD	Transit-Oriented Development
TDM	Transportation Demand Management
TIF	Tax Increment Finance
TMP	Transportation and Mobility Plan
UDC	Unified Development Code
URA	Urban Renewal Area
W.M.C.	Westminster Municipal Code

# **GLOSSARY OF TERMS**

Where not defined here, please consult Westminster Municipal Code for a definition.

**Accessory Dwelling Units (ADU)**: a smaller, independent residential dwelling unit located on the same lot as a stand-alone (i.e., detached) single-family home. ADUs go by many different names throughout the U.S., including accessory apartments, secondary suites, and granny flats. ADUs can be converted portions of existing homes (i.e., internal ADUs), additions to new or existing homes (i.e., attached ADUs), or new stand-alone accessory structures or converted portions of existing stand-alone accessory structures (i.e., detached ADUs).

**Active Living**: A way of life in which physical, social, mental, emotional and spiritual activities are valued and are integrated into daily living (Source: World Health Organization). In planning terms, active living communities are communities that facilitate opportunities for active living.

Activity Centers: A general term for established higher density mixed-use or employment centers that integrate a range of uses and activities which complement and support each other. A small grouping of commercial uses is not an activity center.

Adaptive Management: A structured, iterative process of robust decision making in the face of uncertainty, with an aim to reducing uncertainty over time via system monitoring.

**Adjacent**: Adjacency occurs when properties abut, or where they are nearby and are separated by a dissimilar type of man-made or geologic feature including but not limited to a roadway or street, rightof-way, or railroad line, or any stream, river, canal, lake, or other body of water. Adjacent may or may not imply contact but always implies absence of anything of the same kind in between.

**Affordable Housing**: shall mean a new proposed residential development consisting of any combination of single-family attached, single-family detached, and multi-family dwelling units, regardless of the age of occupants, provided that 50% or more of the units serve households earning from zero to 80% of the regional Area Median Income (AMI) as defined by the Department of Housing and Urban Development (HUD).

**Airport Influence Area**: An area that recognizes the benefits and potentially adverse impacts that occur within certain distances from public aviation facilities and that provides a policy framework to minimize these impacts as well as protect the safety and efficiency of aircraft operations.

**Amendment**: A formal City Council change or revision to the Comprehensive Plan, including either the Plan's text or its maps.

Americans with Disabilities Act (ADA): Federal legislation specifying provisions to be made in the design (or redesign) of buildings, parking, and outdoor areas to remove barriers for persons with disabilities and guaranteeing equal opportunity in public accommodations, transportation and government services.

**Annexation**: The process by which land is added to the city in accordance with the provisions of the Colorado Revised Statutes and code.

**Arterial**: A street classification. Arterials are usually high-volume streets that travel through the community, connecting smaller streets to highways. Arterials include:

- **Major Arterials**: Streets that provide a high degree of mobility and serve corridor movements with longer trip lengths. Access to adjacent properties along major arterials is limited to emphasize mobility of vehicles.
- **Minor Arterials**: Streets that provide for trips of moderate length and offer connectivity to streets of higher function classification. Minor arterials provide intra-community continuity

See also "Collector"

**Auto-Oriented Uses**: Functional activities of two types: 1) those that are auto-related such as gas stations and vehicle service and repair shops; and 2) those which by their design attract primarily customers and employees arriving by automobile such as uses with drive-through lanes.

**Basement**: That portion of a structure between the floor and ceiling which is wholly or partly below grade and having more than one-half of its height below grade

**Bicycle Facilities**: Improvements and provisions to accommodate or encourage bicycling including bike parking infrastructure and bike lanes.

**Buildout**: The point at which a community's land has been fully developed exclusive of land preserved for parks, open space, rights of way, and other public property..

**Buildable Area**: The remaining area of land after the area for roads, detention ponds, parking lots, easements, dedications (i.e., schools, open space) is deducted.

**Business services**: Activities that assist business but which do not deliver a physical commodity. Examples include accounting, consulting, graphic design, insurance, legal, marketing, printing, technical support, and translation services.

**Capital Improvement Programs (CIP)**: A mechanism within government for identifying, financing, scheduling and constructing significant public improvements.

**Chronic Homelessness**: A chronically homeless individual or family has a head of household who has been living outdoors, in a shelter or area not intended for human habitation for at least a year or on at least four separate occasions in the last three years. To be chronically homeless, the person must also have a diagnosable substance abuse disorder, serious mental health illness, developmental disability, post-traumatic stress disorder, cognitive impairments resulting from a brain injury, or a chronic physical illness or disability.

**City Council**: A seven member elected body including the Mayor, who represent the citizens of Westminster. City Council is the final approval authority for many types of development and land use related matters.

**Collector**: a street that carries traffic from minor streets to the arterial street system, including the principal entrance streets of residential developments and the primary circulating streets within such developments. Collectors provide a balance between access and mobility and retain continuity through neighborhoods.

**Community**: Within this document, "community" or "Westminster community" refers to all people, businesses, organizations, etc. within the City of Westminster limits or those who are directly affected by the affairs of the City of Westminster.

**Community Hospital**: A hospital that is accessible to the general public and provides general and specific medical care which is short-term and which also focuses on preventing illnesses and not only treating them.

**Complete Streets**: Complete Streets are streets designed and operated to enable safe use and support mobility for all ages and abilities, regardless of whether they are travelling as drivers, pedestrians, bicyclists, or transit riders. The concept of Complete Streets encompasses many approaches to planning, designing, and operating roadways and rights of way with all users in mind to make the transportation network safer and more efficient.

**Comprehensive Plan**: A citywide long-range plan intended to guide the growth and development of a community that includes analysis, recommendations and proposals for such topics as the community's population, economy, land use, housing, transportation and community facilities.

**Commuter Rail**: A rail system that carries passengers within urban areas, or between urban areas and their suburbs, but differs from light rail transit in that the passenger cars are heavier, the average trip lengths are longer, and the operations can be carried out over tracks that are part of the railroad system. In Westminster, the B Line is an example of commuter rail.

**Density**: The ratio of residential units on an acre of land. Thus, a permitted density of eight (8) dwelling units per acre for a property that has an area of two (2) acres would allow up to 16 dwelling units.

**Denver Regional Council of Government (DRCOG)**: A nonprofit organization of 52 cities and nine counties around the Denver region. DRCOG functions as the Metropolitan Planning Organization for the Denver region, among other planning responsibilities.

**Design Guidelines**: Written statements, explanatory material, graphic renderings and/or photographs intended to inform property owners and the public of specific examples of techniques and materials appropriate to achieve identified design goals and objectives.

**Design Standards**: Written requirements adopted by the city that set forth criteria, the design of particular areas, buildings or elements related to the physical development of the city.

**Development**: Any man-made change in improved and unimproved real estate outside of public rights-of-way, including but not limited to buildings or other structures, mining, dredging, filling, grading, paving, excavation, drilling operations or storage of equipment or materials.

**DRCOG 2040 Metro Vision Plan**: The Metro Vision Plan is the Denver region's plan for future growth and development that integrates growth, development, transportation, and water quality management.

**Dwelling Unit**: A single residential unit providing complete independent living facilities for one or more persons, including permanent provisions for sleeping, eating, cooking, and sanitation.

**Dwelling Units per Acre (DU/AC)**: A unit of measurement commonly used to determine the density of a residential development.

**Employment Uses**: Land uses intended to support the six industry clusters that make up Westminster's Industry Base as described in Chapter 6, Economic Resilience. As a place of employment such uses are dominated by professional offices, research and development facilities, laboratories and on a more limited basis manufacturing, fabrication and production facilities. Warehousing and distribution are space intensive and therefore should be very limited within areas designated for employment land uses.

**Enclaves**: Unincorporated areas entirely surrounded by property within the municipal boundaries of the city, as further defined in the Colorado Revised Statutes.

**Experiential Retail**: a type of retail marketing whereby customers coming into a physical retail space are offered experiences beyond the traditional ones (such as in a clothing store: browsing merchandise, advice from live human salespeople, dressing rooms and cashiers). Amenities provided may include art (often interactive art), live music, virtual reality, cafés and lounges, and large video display walls.

**FasTracks**: A voter-approved plan by the Regional Transportation District (RTD) for expanded rail and bus transit throughout the Denver region.

**First and Last Mile Options/Connections**: How a transit user travels to/from transit stops and stations. Travel to/from a transit stop or station is just as important as the transit trip. If transit riders are unable to access a stop or station due to poor infrastructure quality or a missing connection, transit becomes ineffective.

**Flex Space**: Short for flexible space, is space that is typically leased in a commercial or industrial building that offers a multi-purpose work space, typically with separate manufacturing, warehouse and office areas. Flex space provides the opportunity for a tenant to customize the space to meet their particular business needs.

**Floor Area Ratio (FAR)**: The ratio of floor area permitted on a zoned lot to the size of the lot. Thus, a permitted floor area ratio of 0.5 on a lot that has an area of 10,000 square feet would allow a building whose total floor area equals 5,000 square feet.

**Floodplain**: The channel and relatively flat area adjoining the channel of a natural stream or river that has been or may be covered by water during times of flood.

**Front Range**: Refers to the populated region of Colorado and Wyoming just east of the Rocky Mountains and extending from Cheyenne, Wyoming south to Pueblo, Colorado. This urban corridor benefits from the weather-moderating effect of the Front Range Mountains, which helps mitigate the impacts of storm events.

**Gateway**: A point along a roadway at which a traveler gains a sense of having entered the city or a particular part of the city. This impression can be imparted through such things as signs, monuments, landscaping, a change in development character, or a natural feature such as a creek.

**General Fund**: The primary fund used by a government entity. This fund is used to record all resource inflows and outflows that are not associated with special purpose funds. The activities paid for through the general fund constitute the core administrative and operational tasks of the government entity. Since the bulk of all resources flow through the General Fund, it is most critical to maintain control over the expenditures from it.

**Goal**: A statement about an end toward which efforts are directed, and that provides the community with direction. A goal is a desired ideal and a value to be sought.

**Green Infrastructure**: The interconnected system of parks, open space, trails, waterways and other natural areas that connect the city to its natural environment and which provides environmental functions. Low impact development (LID), also commonly referred to as "green stormwater infrastructure" is an approach to surface water runoff management that protects, restores, or mimics the natural water cycle.

Gross Acre: An acre inclusive of areas for streets, open lands or other uses.

**Growth Management Area (GMA)**: An area where urban-level services are planned to be provided within the next twenty years, and which a municipality intends to annex within twenty years. Within these areas, the county agrees to approve only urban-level development according to the city's adopted plan.

**Homeowner and Neighborhood Associations**: Home owners associations (HOAs) ordinarily have dues and enforceable covenants, whereas, a neighborhood association may or may not have dues and generally cannot not enforce covenants.

**Incubator**: A facility used by startup companies that provides affordable workspace, shared equipment, training and mentors, and access to financing, to help these new businesses grow.

**Indicator**: Indicators are quantitative information about what has often been considered a qualitative subject: the wellbeing of communities. They can be measured and compared over time to find trends that tell communities where they have been and where they are likely headed.

**Infill Development**: Development of vacant, bypassed parcels of land in otherwise built-up areas.

**Infrastructure**: Facilities and services need to sustain any type of development. Infrastructure includes but is not limited to streets, drainage, water, wastewater, transportation, power, telecommunications and fire and police facilities.

**Intergovernmental Agreement (IGA)**: A cooperative agreement between two or more governmental jurisdictions.

Land Use: The manner in which land is used.

**Land Use Diagram**: A plan that geographically depicts future land use types. The land use diagram is a guide in preparing zoning documents for individual properties and to coordinate planning for infrastructure and service delivery.

**Leadership in Energy and Environmental Design (LEED)**: A voluntary, consensus-based national standard for developing high-performance, sustainable buildings.

**Live Entertainment**: A use that includes any or all of the following activities, either principal or accessory: performance by musicians, dancers, stand-up comedians or other performance artists; karaoke; live bands or musical acts; the amplification of recorded music/entertainment by disc jockeys; or the use of a cover charge for admission.

**Live/Work**: a residential dwelling unit in which a residence is combined with an office, studio or other commercial use. As compared to a home office, a live/work unit is open to customers with a public entrance to a street.

Master Plan: (see Comprehensive Plan)

**Master Planned Development**: a development typically over 10 acres in size coordinated within one development plan through Planned Unit Development or Specific Plan District.

**Medical Facilities**: Uses concerned with the diagnosis, treatment, and care of human beings. These include hospitals; dental services; physician offices or clinics; counseling; short term rehabilitation or skilled nursing facilities with stays of 100 days or less; laboratories; behavioral health and substance abuse facilities. Warehousing of medical products and long term residential care facilities are not medical facilities.

**Microbrewery**: A limited production brewery open to the general public with tasting rooms or tap rooms typically producing specialty beers and primarily serving its products locally.

**Missing Middle (Housing)**: A range of house-scale buildings with multiple units—compatible in scale and form with detached single-family homes—located in a walkable neighborhood. These building types, such as duplexes, fourplexes, cottage courts, and courtyard buildings, provide diverse housing options and support locally-serving retail and transit options. Referred to as "Missing" because these housing formats have typically been prohibited in many places by zoning ordinances since the midtwentieth century and "Middle" because they sit in the middle of a spectrum between detached singlefamily homes and larger apartment buildings, in terms of form and scale, as well as number of units and often, affordability.

**Mixed-Use**: A development type in which various uses, such as office, retail, and residential, are combined to encourage efficiency of development and synergies between uses..

**Multi-Family**: A classification of housing where five or more separate housing units for residential inhabitants are contained within one building. Units can be arranged side-by-side units or stacked on top of each other. A common form is an apartment or condominium building.

**Multimodal Transportation Network**: A multimodal transportation network includes all the ways people move around their community: walking, biking, using a wheelchair, riding the bus or train, driving, or carpooling. It also includes new transportation modes like electric scooters and ride-hailing, as well as future technologies. It is important that modes of transportation within the network are well-connected, accessible, and interact safely. The network not only includes infrastructure and vehicles, but is also supported by education, safety, and maintenance programs.

Municipal Code: See Westminster Municipal Code.

**Neighborhood Unit**: A concept generated through the process, as a response to the preference for access from residential areas to amenities, services and transportation. Generally, 40 to 250 acres in size and may extend beyond a particular subdivision or development boundary to incorporate uses and activities to fulfill daily needs of residents, typically within a quarter-mile or 5-minute walk. While primarily composed of lower density housing, neighborhood units may feature mixed-use areas along the edges or at key access points where transportation facilities support higher densities or commercial uses. An interconnected street pattern minimizes distances for pedestrians, cyclists, seniors, and children to access amenities and services in the neighborhood. Access to parks, open spaces, and other areas to gather and play are key attributes, typically with a focal point located near the center of the Neighborhood Unit.

**Neighborhoods**: Geographic sub-areas within the city that contain and derive at least some of their identity from residential land uses, but which also encompass and incorporate a variety of other land uses and facilities. The extent of a neighborhood is variable and may be defined by tradition, period of building and development, subdivision patterns, or formally adopted boundaries.

Node: A center of activity or development, often located at a major intersection or transit station.

**Open Space**: Public lands acquired or preserved in the public interest to provide for the conservation and protection of natural resources, physical and aesthetic enjoyment of the out-of-doors and protection of prominent geographical, geological, and cultural features and resources. Vacant private property is not considered open space.

**Opportunity Zones**: A tool enabled as part of the 2017 tax reform package (Tax Cuts and Jobs Act), which is designed to encourage private capital investment in targeted areas of a community.

**Paired Home**: Two homes that share a wall and have opposite side entries. The structure is designed to look like one single larger home. Unlike a front to front duplex, the paired home helps provide more privacy for the homeowners. Unlike a duplex each unit in a paired home has its own lot with associated responsibilities.

**Patio Home**: A single-story home attached to a row of other homes. While townhouses and are typically at least two stories high, patio homes are one-story, though a basement may be included.

**Pedestrian-Oriented**: Form of development that makes the street environment inviting for pedestrians; for commercial areas may be characterized by special sidewalk pavement, zero front and side yard setbacks, buildings of varied architectural styles, street-facing window displays, an absence of front yard parking, benches and other amenities; for residential areas may be characterized by sidewalks, parkways, front porches, low fences, lighting and other amenities.

**Personal Services**: Establishments providing services related to individual needs such as hair salons, laundries, massage studios, and travel agencies.

**Placemaking**: A multi-faceted approach to the planning, design and management of shared spaces. Placemaking capitalizes on the assets of a particular location and its potential, with the intention of creating shared spaces that promote health, happiness, and well-being. **Planned Unit Development (PUD)**: A zoning classification to accommodate master planned development that typically include a mix of uses and/or building types or unconventional uses or designs.

**Planning Commission**: A board created to conduct public hearings and provide recommendations to City Council on the following: review of the city's Comprehensive Plan, proposed development plans, review of proposed annexations, zoning and rezoning requests, and zoning regulations related to development controls. The commission has final approval authority on official development plans and recommends action to City Council regarding annexations, rezonings, Comprehensive Plan amendments, preliminary development plans and zoning regulation amendments.

**Policy**: A specific statement of principle that articulates a course of action that guides decision making to meet a goal.

**Professional Offices**: Professional or government offices including accounting, auditing and bookkeeping services; advertising; architectural, engineering, and surveying services; attorneys; data processing and computer services; educational, scientific, and research organizations; employment, secretarial, and word processing services; insurance agencies; government offices including agency and administrative facilities; physicians, dentists, counseling services; public relations and consulting services; photography and commercial art studios; writers and artists offices outside the home. Does not include offices that are incidental and accessory to another business or sales activity that is the principal use.

**Program**: An action, activity, or strategy carried out in response to an adopted policy to achieve a specific goal or objective. Programs establish the "who," "how" and "where" of goals and objectives.

**Public Realm**: The public and private, primarily outdoor areas of the city, with high levels of open public access, including street rights-of-way extending from building face to building face, plazas, publicly accessible parking lots, and public parks.

**Quality of Life**: The personal perception of the physical, economic, and emotional well-being that exists in the community.

**Redevelop**: To improve and re-use existing buildings; to demolish existing buildings (often in poor condition) and create new ones; or to increase the overall floor area existing on a property, irrespective of whether a change occurs in land use.

**Registered Homeowner Association**: A homeowner's association or neighborhood association that has registered with the City of Westminster Community Development Department to receive notification of city programs, services and development projects.

**Resiliency**: The capacity for the city, and its residents and businesses to prepare for disruptions, to recover from shocks and stresses, and to adapt and grow from a disruptive experience.

**Revitalization**: Restoring new life or vigor to an economically depressed area, sometimes through public improvements that spark private investment.

**Riparian**: Refers to living or located on the bank of a natural watercourse such as a creek or lake.

**Senior Housing**: A facility for housing residents more than 100 days consisting of three or more dwelling units or congregated care, the occupancy of which is age-restricted. Senior Housing may consist of attached or detached dwellings and may include services to support the individual needs of residents on-site but which remains a primarily residential facility.

**Setback**: An area on a lot establishing a yard between the property lines and the structures and uses on the lot.

**Single-Family**: A development consisting of a lot or lots containing only one dwelling unit and which may take the form of detached or attached, small lot, or manufactured home. In some cases, a single-family use may include an accessory dwelling unit.

**Special Districts**: Districts authorized by the city and created under Colorado Revised Statutes or City Code for the purposes of financing and/or maintaining public improvements for particular areas of the city. Special districts include but are not necessarily limited to metropolitan districts, business improvement districts (BIDs), and general improvement districts (GIDs), special improvement districts.

**Specific Plan District (SPD)**: A zoning district, with a corresponding Specific Plan, for establishing a more fluid and accessible form of classifying and regulating land uses and development within Focus Areas.

**Stormwater**: Surface runoff and drainage, induced by precipitation events, and conveyed, treated and managed in pipes, channels, creeks, ponds and other public and private facilities.

Strategies: Plans of action intended to support a specific policy.

**Streetscape**: Pedestrian and landscape improvements in the right-of-way, generally occurring between the curb and the right-of-way line. Streetscape generally includes sidewalks, street trees, pedestrian lighting, fencing, furnishings, and landscaped areas, including medians and irrigation.

**Sustainability and Sustainable Development**: Strategic initiatives and policies that provide both short and long-term solutions to benefit the people, environment, and economic welfare of our community.

**Tax Increment Financing (TIF)**: A funding mechanism authorized at the state level and administered by local governments. The local government designates an area it wants to target for redevelopment as a tax increment district. State law defines the criteria for creating a TIF district.

**Townhome**: A building that has two or more dwelling units erected in a row as a single building (either as a single building on its own lot, or with each dwelling separated by a lot line), and with each unit separated from the adjoining unit(s) by a fire wall along the dividing lot line. All dwelling units in a townhome are attached.

**Transit-Oriented Development (TOD)**: Form of development that maximizes investment in transit infrastructure by concentrating the most intense types of development around transit stations and along transit lines; development in such areas is designed to make transit use as convenient as possible.

**Transportation Demand Management (TDM)**: Strategies, policies, and programs that help people use the transportation system more efficiently, while reducing traffic congestion, vehicle emissions, fuel consumption and increasing safety.

**Unified Development Code (UDC)**: A Title of Westminster Municipal Code establishing standards and procedures for new development.

**Universal Design**: Universal Design is the implementation and design of built environments meant to be usable by all people and of all abilities, to the greatest extent possible, without the need for adaptation.

**Urban Renewal Areas (URA)**: Urban renewal is a state-authorized, redevelopment and finance program designed to help communities improve and redevelop areas that are physically deteriorated, suffering economic stagnation, unsafe or poorly planned.

**Vision**: A shared dream of the future characterized by long-term idealistic thinking. Provides the foundation for the development of the goals, policies and programs. A vision is not binding and may not be achievable in the lifetime of this Comprehensive Plan.

**Viewshed**: The geographical area that is visible from a location. It includes all surrounding points that are in line-of-sight with that location and excludes points that are beyond the horizon or obstructed by terrain and other features (e.g., buildings, trees). Conversely, it can also refer to area from which an object can be seen.

**Walkable Neighborhood**: An area designed and constructed to provide and encourage a comfortable, easy and efficient pedestrian movement. Features of a walkable neighborhood may include: sidewalks separated from the street by a planted buffer; continuous sidewalks; safe and well-marked street crossings; short blocks and/or mid-block pedestrian connections; street trees and pleasant streetscapes; windows oriented to the street; lighting; and connections between destinations (parks; shops; gathering places; schools; places of worship) within walking distance.

**Westminster Municipal Code (W.M.C.)**: A compendium of codes and ordinances that governs the City of Westminster adopted through the city's home rule authority.

**Workforce Housing**: Refers to housing affordable to households earning between 60 and 120% of the area median income (AMI). Workforce housing targets middle-income workers which includes professions such as police officers, firefighters, teachers, health care and retail clerks. Households who need workforce housing may not always qualify for housing subsidized by the Low-Income Housing Tax Credit (LIHTC) program or the Housing Choice Vouchers program (formerly known as Section 8), which are two major programs in place for addressing affordable housing needs.

**Zoning**: regulations pertaining to building size, bulk, density and the way land is used.

**Zoning Map**: Map that depicts the division of the city into districts or "zones" in which different uses are allowed and different building and lot size restrictions apply. The zoning map is regulatory in nature and applies to currently permitted uses; it should not be confused with the Land Use Diagram, which guides formation of future zoning.

**Zoning Ordinance**: A set of land use regulations adopted by the City Council to create districts that permit certain land uses and prohibit others. Land uses in each district are regulated according to type, density, height, and the coverage of buildings.



Plan Themes	2040 Comprehensive Plan Goals	Sustainability Plan Strategies
Economic Resilience	<ol> <li>Foster and maintain a balanced local economy with a range of employment types</li> <li>Support vibrant mixed-use centers in Focus Areas with a range of uses and walkable street patterns with an engaging public realm</li> <li>Promote redevelopment of targeted areas as catalysts for revitalization and improved conditions throughout the community</li> <li>Promote a balance of land uses, revitalization, and redevelopment opportunities that support a diverse economy</li> <li>Support the connection between residents and jobs in Westminster</li> <li>Promote fiscal sustainability and resilience within local government</li> <li>Support planning processes that are responsive and adaptable to changing industry trends</li> <li>Optimize municipal facilities and plan for replacement and/or reprogramming of services responsive to changing community needs</li> </ol>	<ol> <li>Foster Small and Local Business Development</li> <li>Enhance Workforce Development for Under- represented Populations</li> <li>Align Workforce Development to Business Needs</li> <li>Strengthen Coe Economic Development Functions of Business Attraction, Retention and Expansion</li> <li>Create a Sustainable Business Support and Recognition Program</li> <li>Explore the Integration of Sustainability Practices into Economic Development Incentives</li> </ol>
Energy		<ol> <li>Support a Clean Energy Agenda for the state of Colorado</li> <li>Explore Opportunities for Resilient Energy Systems</li> <li>Build Regional Renewable Energy Partnerships</li> <li>Provide Residential Energy Education and Engagement</li> <li>Increase Renewable Electricity for Municipal Facilities and Operations</li> <li>Conduct Energy Performance Contracting in Municipal Facilities</li> <li>Update Building and Development Codes</li> </ol>

# Crosswalk of 2040 Comprehensive Plan Goals and Sustainability Strategies

Health & Wellness	<ol> <li>Provide convenient recreational, wellness and literacy opportunities for all Westminster residents</li> <li>Provide new smaller, high-quality parks that address the need of high-density and mixed-use developments</li> <li>Support access to healthy and culturally relevant food and other support services</li> <li>Ensure access to and maintenance of the city's open space and trails network and preservation of sensitive habitats and environments</li> <li>Reflect the diversity of the community through public art and cultural programming</li> <li>Support access to high quality educational resources and programs for all community weth high quality police, fire, and emergency services.</li> <li>Promote exceptional public health and assistance programs to support residents with financial, social, physical, and wellness needs</li> </ol>
Housing & Neighborhoods	<ol> <li>Encode</li> <li>Ensure new residential neighborhoods, redevelopment, and infill areas support the neighborhood unit concept with multimodal transportation options and access to meet the everyday educational, recreational, civic, employment, and service needs of its residents</li> <li>Enhance and maintain the character of the city's existing residential neighborhoods, balancing the need to accommodate infill development</li> <li>Provide opportunities for a range of housing types and affordability to accommodate all incomes, lifestyles, and age groups within the city</li> <li>Continue Westminster's tradition as a caring community by ensuring housing options for seniors and residents with special needs</li> <li>Maintain and enhance Westminster's positive image and character through attractive streetscapes</li> <li>Preserve views to the mountains, natural amenities and scenic skylines from the public realm</li> <li>Identify, recognize, and protect Westminster's unique and irreplaceable historic and cultural heritage and diversity</li> </ol>

Land Use & Development	<ol> <li>Achieve a balance of uses in the city, including employment, residential, cultural, destination attractions and retail, as well as a full range of amenities necessary to support a vibrant and resilient community</li> <li>Support a broad range of employment, service, and office land uses to strengthen the city's economic base and opportunities for economic growth</li> <li>Foster a sustainable mix of commercial and institutional uses accessible to neighborhoods and business districts</li> <li>Create and foster unique districts and internally cohesive employment and activity areas throughout the city</li> <li>Cultivate activity centers that create a sense of place and concentrated nodes to support transit per the Transportation and Mobility Plan</li> <li>Encourage sustainable design practices and construction in all aspects of physical planning in the city, with a focus on site, landscape, and building design</li> <li>Develop a built environment that is integrated with open spaces and allows for the preservation of natural areas and creek corridors</li> <li>Support a consistent and predictable development process with a high level of clarity in standards, combined with innovative development practices</li> </ol>	
	<ol> <li>9. Maintain the city's high-quality design and development character</li> <li>10. Coordinate planning efforts with surrounding communities, counties, regional agencies, and special districts to support regional needs</li> </ol>	
Materials & Waste		<ol> <li>Reduce Waste and Increase Diversion in City Facilities</li> <li>Require Enhanced Waste Infrastructure in New Developments</li> <li>Explore Options for Increasing Commercial Waste Diversion</li> <li>Explore Options for Increasing Residential Waste Diversion</li> <li>Enhance Environmental Management and Compliance</li> </ol>

	1. Develop a comprehensive multimodal transportation network 1. Identify, Complete, Operate and Maintain a
Transportation &	that includes convenient, safe, and accessible transportation Multimodal Transportation Network
	options for all and integrates land use 2. Identify Sustainable Funding for a Multimodal
Mobility	2. Support the community's economic resilience, environment, Transportation Network
	public health, and quality of life for all community members 3. Adopt a Citywide Complete Streets Policy
	safety and comfort for all modes of transportation Transportation Industry Standards and
	4. Maintain the city's transportation assets and optimize the use Recognition Programs
	of the transportation network 5. Expand Outreach and Education to Facilitate
	5. Pursue revenue resources to build, maintain, and operate new Active Transportation Options
	and existing transportation infrastructure and services 6. Encourage Private Electric Vehicle Adoption
	6. Identify and utilize opportunities to coordinate projects and and Infrastructure Development
	funding with local, regional, state, and private partners 7. Advance City Fleet Vehicle Electrification and
	7. Apply creative, sustainable, and cost-effective solutions to Infrastructure Development on City Property
	address transportation and mobility needs
	1. Ensure current customers and new development maintain a 1. Enhance Biodiversity
Utilities &	balance between water demand and supply 2. Increase Westminster's Tree Canopy
Resources (Natural	2. Plan, budget, operate and maintain, and construct our Coverage
Resources &	infrastructure to protect public health and safety 3. Expand Stormwater Low Impact
Environment)	3. Ensure the long-term financial viability and sustainability of Development
,	water and wastewater utilities 4. Improve and Maintain City Stormwater
	4. Protect the community from adverse flooding and pollution Program
T	impacts of runoff with efficient and progressive stormwater 5. Replace Aging City Utility Infrastructure
	management practices 6. Prepare and Adopt Water Efficiency Plan
	5. Cultivate improved waste and materials management that 7. Adopt Water Efficient Landscape Standards
	supports source reduction, sustainable diversion, and 8. Reduce Outdoor Water Use at City
	regulatory compliance through accessible services and Properties and Facilities
	programs for residential and commercial land uses
	6. Ensure all residents and businesses have access to high-
	quality and resilient utility systems
	quarky and realising bysterio

Attachment 4



THRIVING CITY HEALTHY PLACES GREAT NEIGHBORHOODS MANAGED GROWTH

> Community Engagement 2018-2021

2040

**Comprehensive** Plan

# A Community-Driven Plan

To develop a meaningful and community-based plan, citizens need to be engaged throughout the planning process through a variety of opportunities. Input from City officials as well as residents, businesses, City and regional agencies, and the overall Westminster community was a key element of the planning process. As part of the *Westminster Forward* coordinated community engagement process, the Comprehensive Plan team joined five other concurrent City planning efforts to integrate efforts and public participation across disciplines. *Westminster Forward* sought input with broad community outreach from Summer 2018 through Winter 2020 to assist with the development of policies and actions. This includes online questionnaires, plan-specific events, targeted outreach and large community events.

Community engagement kicked off in 2018. with summer the Imagine event, Westminster stakeholder and agency interviews, and the first online survey. This initial phase focused on understanding key issues, opportunities, and challenges that would influence policy direction in the Comprehensive Plan. The most common themes that were initially brought up centered on sustainably managing resources, balancing urban and suburban environments, and being an inclusive community. Comments relative to neighborhood planning, land use, design and sustainable development were also



noted to inform Code Forward, the parallel project to unify development related standards into a Unified Development Code for Westminster.

# Planning Process by the Numbers

12 Large Public Events
10 Small Community Meetings
8 Online Activities
54 Interviews
20,000+ Unique Website Views
12 City Edition/The Westy articles
21 "The Weekly" articles

13 Westy Forward Newsletters

Responses show that the Westminster community values the parks, recreation, open space, trail network and mountain views in Westminster, while indicating that improvements could be made in regard to transit service, walkability, and support for local businesses. Input from the public and city staff key themes which were then translated into the Plan's Four Cornerstones of Thriving City, Healthy Places, Great Neighborhoods and Managed Growth.

Online questionnaires, public event activities, and City Staff workshops helped identify areas in the city that had the most opportunity for new development, infill or redevelopment. These areas were analyzed based on quantitative and qualitative data, and were referenced consistently throughout the planning process to understand future desired character and how City policies and strategies might influence these areas. This analysis and process updated the Focus Areas and highlighted additional Transition Areas that merit special considerations for future planning, whether the vision of these areas is for new parks, trails, residences or commercial uses.


Coing into 2019, the process continued to actively engage Westminster's residents, business owners, and local and regional partners to assist with the development of City policies. With the preliminary visioning priorities and opportunities identified, the outreach activities dug deeper into each issue such as housing, retail, transportation and neighborhoods.

Questionnaire results, written-in comments, and in-person discussions were synthesized and insights translated into the Plan's goals, policies, and potential implementation actions. Throughout community engagement in 2018 and 2019 online questionnaires resulted in greater response than plan-specific meetings, and participation increased with each survey offering, starting with 149 responses, growing to 170, then 200, then 358 and significantly to 598 responses with the online questionnaire #5.

#### **Communications**

City staff employed various communication avenues to elicit outreach during community engagement, including online and digital media, print media, and displays at various locations.

Communication Avenue	Location	Audience
Project Website	www.cityofwestminster.us/forward	20,000+ unique views
Informational Displays	College Hill and Irving Street Libraries; City Park and Westview Rec Centers; the MAC	2,400/ day
City Edition/Westy Connection - 11 bi-monthly editions from August 2018 to January 2023	Every residence and business within the City	56,750+
The Weekly - 21 editions from July 2018 to December 2020	Email newsletter - citywide	3,300+
Westminster Forward Newsletter - 13 editions	Email newsletter - Westminster Forward	800+
Social Media	Facebook, Nextdoor, Twitter	6,600+



Community Engagement Summary Page 2 of 39

## 2040 Comprehensive Plan guides Westminster's next decade

#### WESTMINSTER TORWARD

Line Conservation and SPE Studies. The Studies of Second S treese plans. Westminster Forward is not one final plan or product. The outcome will be a suite of individual plans to establish guidance for policy and programming based on recourse availability.

Comprehensive Plan Purpose The Comprehensive Plan will lay the foundation for livability, a The Comprehensive Plan will lay the foundation for livability, accessibility, community identify and growth for the next two dcadeds. As the city nears buildout, the Plan creates a framework and standards to ensure future the 2004 Comprehensive Plan will law into scowner it anged conditions since 2013 including greater demographic diversity, an aging population, housing needs traveit improvements, down inimising land investory and changing market conditions, an interest in public healthy and a reconsideration of land use assumptions to align with the city's water supply.



 The 2013 Plan's nine themes were reevaluated and pared d to emphasize the mature natu of the city with development opportunities; the responsible management of water and ot sources; and the de of the most sustair ealthiest cities in Ar

How does the 2040 Comprehensive Plan reflect these changes?

In tandem with water supply planning, the updated Plan revis the land use categories and their distribution. This evaluation was necessary to ensure a balance of opportunities to provide for opportunities to provide for employment opportunities, housing and accessible locat for goods and services.

Several topics were identified through the public engages process that are not address in the existing Plan. Some of these include: - Predictable and transparen development process

Predictable and transparent development process Healthy living, including food access Reinvestment in existing neighborhoods Housing to address changing demographics, such as senior and intergenerational househ Resiliency of the water supply system Water conservation

#### We encourage the public to review the Draft Comprehen Plan. Here's how you can be involved now: nsive

Stay tuned for ways to review the draft at www.cityofwestminster. us/forward.

Sign up online to be notified by email of Westminster Forward updates and events at www. cityofwestminster.us/forward.

Email us at westminsterforward@ cityofwestminster.us.

www.cityofwestminster.us/Forward



Summarized information on community engagement is organized within this document in the following sections:

- 1. 2018 Community Engagement
- 2. Stakeholder Interviews
- 3. 2019 Community Engagement
- 4. 2020 Activities
- 5. Planned 2021 Activities

Through each stage of engagement ideas were synthesized to inform key topics and themes for the plan to address and items requiring further discussion were identified for future engagement topics.

# 1. 2018 Community Engagement

Community engagement in 2018 was deliberately limited and strategic in consideration of other major community engagement activities underway at the time, with 2019 planned for the bulk of engagement efforts.

Date	Event	Location	Attendees/ Respondents
3 Jun	Imagine Westminster	Historic Westy	150
Ongoing	Stakeholder Interviews	Westminster	32
June -August	Online Questionnaire #1	Online	149
14 Aug	Visioning Workshops (3 offerings)	City Hall	52
18 Aug	Mayor's Youth Advisory Panel	City Hall	21
August	Online Questionnaire #2	Online	170
18 Sept	Design Workshop	City Park Rec. Center	9
20 Oct	Harvest Festival	Downtown	34,000, w/ 2,086 dot votes
October - November	Online Questionnaire #3	Online	200
8 Nov	Taste of Westminster	Ice Center	400

#### 2018 Events

Engagement in 2018 started at *Imagine Westminster* with a few basic questions about the community to identify strengths, assets and challenges. The questions including asking participants what they love about Westminster, what could be improved and what does the City's Vision statement mean to them.

What do we LOVE about Westminster?



Тор 10:

Parks/Recreation Open Space Bike/Trail Network Mountain Views Convenience of the B-Line Proximity to Denver & Boulder Local Shops Sense of Community Standley Lake Clean Water

#### What do we want to IMPROVE about Westminster?

Below is a word cloud showing what should be improved in Westminster, based on comments received from public events, stakeholder interviews, and steering committee meetings. Public transportation components were indicated by many participants as areas where Westminster could be improved. Adding bike paths and increasing transit service were the two most popular responses. Opportunities for adding affordable housing, investing in local businesses, and addressing water & sewer concerns were also common themes.

*Top 10:* Increase Transit Service Add Bike Paths Promote Walkability Invest in Local Business Diversify Recreational Opportunities Add Affordable/Attainable Housing Repair Roads/Infrastructure Address Water Expand Public Art Grow Art/Food Trucks/Brewery



#### What does the Vision mean?

Participants were asked "How would you define and/or illustrate the Vision?" [It is recognized that the City's Vision Statement has changed since the time of this 2018 input, however the feedback received remains relevant to understanding community sentiments and concepts informative to both the future Comprehensive Plan]

#### Summary of Comments

The most common themes of the responses centered on having one or more defined urban centers in Westminster, sustainably managing resources, balancing the urban and suburban environments, and being an inclusive



community. Other comments relating to the Vision emphasized financial sustainability, affordable housing, walkability, and a high quality of life.

Based on input from the public and additional vetting with City staff an outline of key components of the City's vision have been identified:

## Next Urban Center of the Colorado Front Range

- Needs an identity and identifiable center
- Define "center"; whole city? Or 5 focus areas?
- Define what "Urban Center" means to the rest of the city (seems downtown focused)
- Urban Center: One or many? Traditional Downtown
- Concentrated Urban Center

## Vibrant

- Quality of life and continued improvement
- $\circ$  Increasing choice for residents/lifestyle options
- I like it. It's aspirational and progressive. I would want to live here.

## Inclusive

- Key: inclusive for all, not just for the "haves" like Boulder
- o Internal inclusivity, creativity, and connectivity within city staff departments
- Community engagement at an authentic level to achieve equity and inclusivity

## Well-Connected

- Need more transportation (multi-modal) options and safe ways to get to the B-Line by foot or bike
- Walkable and bike-able throughout
- Need more transportation options for people that actually use, such as roads.
- Retrofitting suburbia to ease mobility
- How and when will we realize true connectivity?

## Distinct Neighborhoods

- Needs an identity and identifiable center
- Complete downtown
- "Neighborhood downtown" areas
- Need a balance between dense, "urban" centers and the traditional suburban lifestyle that brought so many existing residents to Westminster.
- Westminster should strive to be unique and distinct. Who is the City's competition?

## Quality Educational Opportunities

• Education disparities among three districts

## Resilient Local Economy

- Local jobs and employee housing
- Long-term financial sustainability Urban density supports economic resiliency
- Expand opportunities to enhance workforce

## **Embraces the Outdoors**

- Green space access for all
- $\circ$   $\,$   $\,$  The environment is changing and we have to plan accordingly  $\,$
- The City should try to achieve the perfect blend of urban and natural

• Westminster should strive to be the "wildest urban center in Colorado", in which 'wild' refers to ample access to nature

## One of the Most Sustainable Cities in America

- Density in nodes near transit
- Lower density farther afield
- What does this mean? Everyone has a different idea (of sustainability)
- Financial sustainability
- Resource sustainability
- Long-term financial sustainability. Urban density supports economic resiliency
- The vision doesn't address housing affordability or environmental health concerns (droughts, fragile water system).
- Sustainability and resiliency are essential to this plan update. Is "urbanism" sustainable?
- Need a balance of environment, economics, and equity
- Balance, balance, balance!
- Integration: Growth has a domino effect
- Water supply; wise use of limited resources

#### Diverse & Integrated Housing

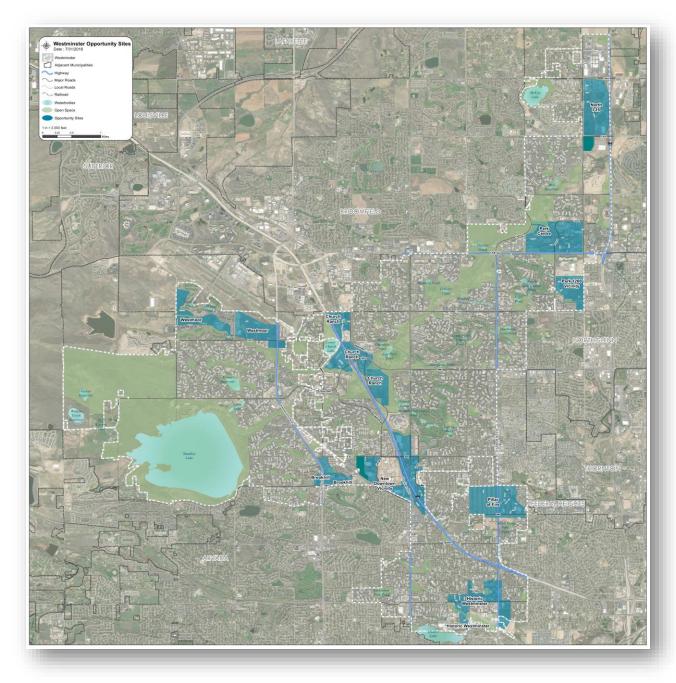
- Diverse housing should be affordable
- Flexibility with housing options; townhomes, condos, AirBnB
- Local jobs and employee housing
- Build out; When? How many people?
- Housing strategies; diversity
- Urban is the opposite of what people want

There were several comments on how the Vision was abstract or confusing. Additionally, several participants questioned the attainability of the Vision statement and inquired as to how success will be measured.

A second workshop series in 2018 was about visioning for the City as it relates to development of key areas with vacant land or anticipated redevelopment. Participants of this exercise to were asked identify "Opportunity Areas" and in addition, identify land uses appropriate to those areas, and then for that land use, what character makes sense. These locations as shown on the map below represent 3.93 square miles, which is just under 12% of the City's overall land area.



Community Engagement Summary Page 7 of 39 As a result of potential confusion between "Opportunity Areas" and the federally designated "Opportunity Zones" program, these locations were subsequently renamed to "Transition Areas."



As shown on the map it is recognized that most of the City – approximately 90% of the City's land area – and in particular established residential areas and parks or open spaces, will not change significantly in the future. Participants were presented with a series of images of different land uses and building typologies to populate these Opportunity Areas. While each

individual area elicited different responses, some generalized preferences emerged through this exercise that are instructive to both the Comprehensive Plan and Code Forward.

Below is the specific imagery most selected by participants:



Housing above Retail







Lofts



3-4 Story Townhome Apartments



Main Street Retail/Commercial



Amenity and Entertainment



Outdoor Gathering/ Eating Areas



Urban-Format Employment



Vertical Mixed Use



**Integrated Public Art** 



**Plaza with Seating** 



**Transit Stations** 

Below is the specific imagery least selected by participants:



Large-Lot, Single-Family



Big Box Development



Small-Scale Industrial Warehouse



Campus-Style Employment



Large-Scale Industrial Flex



Loft Industrial Flex




Solar Farm



**Urban Agriculture** 

The majority of the City is expected to remain stable with only incremental development at scales generally compatible with surrounding development. Therefore the Opportunity Area exercise results are not meant to direct development patterns across the balance of the City



nor to increase densities in areas not previously designated as Focus Areas, but rather the purpose was to establish a vision for each area to inform both the Comprehensive Plan and standards for Code Forward. Development consisting of medium level intensities and active park and civic spaces were primarily selected as preferences for the Opportunity Areas while images provided in the survey of large lot single family, big box stores, campus-style employment and large-scale industrial were among the least popular selections for these identified locations.

A third exercise was a visual preference survey looking at specific design elements such as building mass and scale, materials, street frontages and landscaping that more directly informs Code Forward. Findings in some areas supported compact development forms provided that the appropriate design elements are provided relative to a mass and scale, materials, street frontages and landscape features. A Design Workshop was scheduled as part of this

activity but yielded minimal turnout therefore staff continued to identify larger community events to engage residents.



The online questionnaire associated with this activity was broadcast to participants at the Harvest Festival and Taste of Westminster in the fall of 2018. *Westminster Forward* cookies were also available at Taste of Westminster to try to

raise awareness of this effort.

Internal City Staff discussions established some priorities for further development through this work including continued attention to financial sustainability with a costfeasible plan, a goal of sustainability and resiliency with water and sewer as a



subset of that and a goal to be "bold, innovative and different" that addresses changing demographics, regional

leadership in housing, multimodal connectivity, City identity, inclusivity, neighborhood pride and refinement of the development process.



# 2. Stakeholder Interviews

32 stakeholder interviews were conducted including the Mayor and City Council, residents, City staff from throughout the organization, property owners and representatives of community organizations. Consultant services were used for the interviews to allow for candid feedback and results have only been presented in aggregate form so as to allow interviewees comments to be grouped with discussion topics and not individualized. Separately 26 additional interviews were also held with community stakeholders for Code Forward.

The questions prompted interviewees to look 20 years into the future, but also solicited comments on current challenges and opportunities, identification of preferences relative to development patterns and design, business development, and suggestions on community input. Key takeaways from these interviews have been organized around the fifteen key issue areas to align with the staff-identified objectives:

#### Address Changing Demographics

- Consider the preferences and lifestyles of the future population of Westminster (i.e. Boomer and Millennial preferences and Generation Z emerging preferences)
- Ensure equal access to good schools
- Ensure a trained workforce and options for livability within the city (e.g. attainable housing)

#### Address Increasing Diversity and Ensure Inclusivity

- Improve accessibility through multimodal transportation
- Incorporate Westminster's diverse population into future plans
- Address housing diversity and affordability through ADUs
- Address mental health issues and provide access to opportunities to support citizens in need (e.g. coordinate with other regional entities to provide services; ensure transit service reaches these services; set aside land in key areas that don't currently provide services)

#### **Ensure Resiliency**

- Promote economic and environmental resiliency
- Identify options to adjust for declining sales tax revenue

#### Address Feasibility of Infrastructure and Service Costs

- Reduce (or recognize) financial impact of improvements on low-income residents
- Set expectations for level of services
- Improve the condition of our infrastructure

#### Address Sewer Capacity

• Address water and sewer service availability along with rates for usage

#### Ensure Water Availability

- Educate the public on the reasons behind water rate increases and the benefits of conservation
- Develop a realistic comprehensive plan that takes water limitations into account
- Address resource limitations and risks

#### Be a Regional Leader for Affordable Housing

- Encourage density where appropriate
- Investigate rent control for the Orchard

• Look into the development of a new urbanist community

## Create Neighborhood Pride

- Create sub-neighborhoods
- Contemplate the annexation of enclaves
- Encourage diverse residential development
- Support homeowner associations
- Promote a variety of housing options
- Promote and strengthen aging neighborhoods; revitalize; and emphasize code enforcement in key areas; increase connectivity and wayfinding; improve amenities
- Through signage, wayfinding, and walkability visually attract people off arterials and into key areas

## Ensure Multimodal Connectivity and Safety

- Improve pedestrian safety at crossings and on sidewalks; implement safe crossings at arterials (e.g. under/ overpasses)
- Identify trail connections north of 92nd
- Increase access to transit options
- Ensure first and last mile connections to transit
- Increase connectivity where possible, especially within redevelopment options, and to commercial centers adjacent to neighborhoods
- Enhance walkability and bikability without lessening traffic capacity

## Create a Resilient Local Economy

- Determine the best use for the Orchard
- Consider adding an additional focus area south of 88th
- Develop special area plans for Harris Park, Orchard, and the TOD area
- Identify potential areas of change within the City
- Investigate the feasibility of tax increment finance districts
- Encourage greater use of flex office spaces
- Focus on redevelopment and development equally
- Improve the jobs/housing balance
- Evaluate the cost to the City of 5 units per acre density and lower
- Promote horizontal mixed-use developments
- Review subdivision standards
- Repurpose strip malls
- Ensure appropriate intensity transitions when infilling
- Ensure appropriate signage standards to assist in success of business

## Refine the Development Process

- Create a consistent and predictable development process
- Consider alternatives to PUD
- Produce an actionable plan
- Ensure high quality of design

## Be Bold, Innovative and Different

- The Comprehensive Plan should be reflective of the City's vision
- Develop an all-encompassing plan
- Educate and engage the community
- Focus on regional collaboration, especially in regard to transportation and key issues such as homelessness

- Truly enact an interdepartmental team to tackle city issues
- Identify benchmarks within the strategic action plan, along with responsibilities
- Initiate a feedback loop with the public to give a sense of transparency that the city has heard issues and comments; this is what has been done; this is what can't be done and why
- Ensure that the document reflects the residents' desires and needs
- Incorporate S-P-I-R-I-T (Service, Pride, Integrity, Responsibility, Innovation, Teamwork)
- Include goals and policies regarding enhanced communication with residents
- Integrate the plan digitally (i.e. within the City's website as an interactive document, and through a video executive summary that highlights the process, outreach, and key plan highlights)

## Be One of the Most Sustainable Cities

- Promote sustainable practices within local government
- Become a leader in sustainability
- Incorporate sustainability into new developments
- Incentivize alternative energy sources
- Promote resource conservation
- Study property tax and special tax increases to improve financial sustainability
- Implement an economic and environmental sustainability program for businesses
- Create a City-run health and human services department
- Ensure clear and clean air (expand mobility options with bikes and transit)
- Research and test new, different materials to respond to climate change (e.g. new roadway materials to respond to increasing temperatures)
- Investigate shared city/ county services (i.e. can we afford to maintain all-inclusive city services?)
- Incorporate sustainability, but be mindful of unexpected results and costs

## Expand Culture and the Arts

- Expand the local arts program and preserve the culture of the historic areas of Westminster, as well as the Latino and Hmong communities
- Promote the development of a performing arts complex
- Investigate tools such as public art dedication or fee-in lieu
- Create special districts in which murals and art are integrated with signage

## Embrace the Outdoors

- Develop recreational opportunities (e.g. parks, recreation center, and library) north of 120th
- Consider property-tax rate increases that are commensurate with similar communities to mitigate lessening sales tax
- Look into developing a regional recreation program
- Prioritize the maintenance of existing land over purchase of new land

The input resulting from stakeholder input helped staff to further refine issues for additional community conversations and noteworthy suggestions to include in development of the Plan.

# 3. 2019 Outreach

Since project inception, 2019 was planned as the most significant phase of community engagement as it would be sequenced after other City 2018 engagement efforts on topics such as Water2025 and staff would be able to tap into the extensive calendar of community events to reach audiences who may not otherwise attend a City meeting. This also proved fortunate given the limitation on in-person engagement in 2020 during the COVID-19 pandemic.

Building upon earlier input in 2018, the 2019 efforts provided additional opportunities for public engagement and a deeper dive into plan topic areas through *Westminster Forward* events, larger community events and targeted outreach. Staff sought to inform community members of the *Westminster Forward* planning projects and push participation of the online surveys. Translation services were offered at Latino Festival, the Hmong outreach, and the fall 2019 People, Places and Plans open houses. Online questionnaires were offered in both English and Spanish.

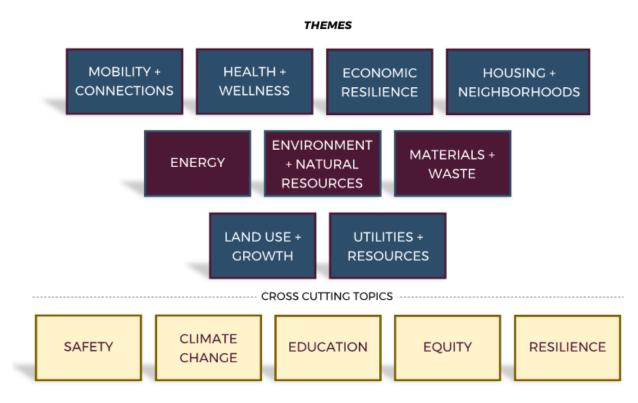
Date	Event	Location	Attendees/ Respondents
26 Feb	Homebuilders Association	HBA of Denver	12
7 Jun	Historic Westminster Summer Festival	Historic Westminster	600
14 Jun	Movies in the Park	Legacy Ridge	750
20 Jun	Latino Festival	Westminster Station	3,528, w/ 924 dot votes
Jun - Sep	Online Questionnaire #4	Online	358
17 Aug	Mayor's Youth Advisory Panel	Westview Rec. Center	21
23 Aug	Movies in the Park	City Park	1,000
14 Sep	Hmong Outreach	Westminster Garden	11
26 Sep, 16 Oct	People, Places, and Plans Events (2)	City Park Rec. Center, The MAC	75+
Oct - Nov	Online Questionnaire #5	Online	598
19 Oct	Harvest Festival	Downtown	34,000
23 Oct	City of Westminster Wellness Event	City Park Rec. Center	340
7 Nov	Taste of Westminster	Ice Center	500
6 & 13 Nov	Meeting in a Box (2 Meetings)	Resident Household	13
14 Jan (2020)	Homebuilders Association	HBA of Denver	14

#### 2019 Events

# Key Findings from 2019 Outreach

There were great community conversations at the events and meetings in 2019 with the opportunity provided to interface with over 40,000 residents and community stakeholders. The feedback received from the Westminster community provided important insight to perceptions of development, desired character, and Plan priorities.

The questionnaire results, written-in comments, and in person discussions will all be synthesized and insights translated into goals, policies, and strategy actions within Plan. Building on the outreach completed in 2018, general themes and plan priorities emerged. Below illustrates the overall topics covered in each plan, along with a handful of "crosscutting" themes that should be addressed in the *Westminster Forward* plans, including the Sustainability Plan and Comprehensive Plan.



In addition to these overall topics, priority opportunities were identified through early conversations with city staff and further vetted by the public through outreach activities. Based on this feedback, the following will also be integrated into the *Westminster Forward* plans:

- Long-term water availability and sewer capacity constraints
- Sustainability and Resiliency
- Balanced land uses and
   development review process
- Multimodal connectivity and safety

- Distinct neighborhood pride
- Impacts of changing demographics
- Diversity and Inclusive Cultures
- Affordable housing
- City's uniqueness in location and culture

With these priorities in mind, the community engagement activities started digging deeper into each issue through the 2019 outreach efforts. Key preferences and desires of the Westminster community are noted below:

- Preference for mixed-use development patterns, but not everywhere.
- Diversity of housing types, but supported by nearby activities (i.e. restaurants, neighborhood-oriented retail) to form "neighborhood units" with a common theme.

- Focus on walkability (smaller, neighborhood services closer to housing; shaded sidewalk; interconnected sidewalks system).
- Addressing the needs of changing demographics and being inclusive (i.e. housing for different types of households).
- Incorporating parks as not just recreational areas, but also as social spaces; tied into "neighborhood units" and mixed-use areas of restaurants, small retail, and housing.
- Need to "infill" dying retail areas with new uses that can adapt to changing shopping preferences.
- Recognizing the need to be more sustainable and the need to plan for a finite water supply. This comes in the form of planning for infrastructure to match development needs and looking at water conservation.
- Mitigate commuter inflow/ outflow through addition of employment along with housing in strategic locations.

## Summer Outreach and Questionnaire #4

The purpose of the summer outreach events was to inform community members of *Westminster Forward* and push participation of the concurrent online survey (Questionnaire #4).

## Historic Westminster Summer Festival

City staff provided information on *Westminster Forward* plans, online activities and used this event announce upcoming additional outreach.

## **Movies in the Park**

City staff provided a booth at two of the movie events. Overview materials were presented, a vote-by-dot exercise was provided and postcards distributed to movie attendees which directed them to the online *questionnaire* (see online questionnaire results on page 5). The display boards asked attendees do identify, by theme, one word that represents or describes the ideal future for the City. Common adjective responses were as follows:

Sustainable, safe, fun, friendly, active, familyfriendly, beautiful, artsy, accessible, for all ages, convenient, efficient, affordable/ attainable, connected, social, diverse, clean, effective, protected, modern

Additional notes on specific elements of the City important to maintain, enhance, and add: parks, open space, trails, bikes, playgrounds, local shops, train, solar, pool, technology,



Community Engagement Summary Page 18 of 39

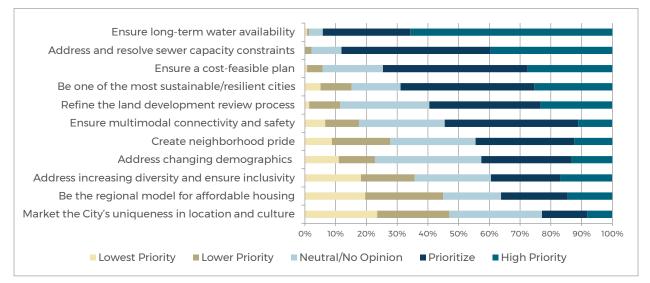
community activities, restaurants, dog parks, electric vehicle charging, and scooters.

## **Online Questionnaire #4**

The most common themes of Online Questionnaire #4 centered on housing, open space, and sustainability practices. A total of *358* community members participated in this survey. The findings of this survey, described in the following pages, are combined with the results from our summer event participation, where applicable.

#### Which issues are the MOST important?

The following list of choices offered to respondents was originally created through early conversations with city staff on key issues and opportunities for the updated Comprehensive Plan.



Respondents noted infrastructure development, fiscal implications and sustainability and the top issues:

- 1) Ensure long-term water availability
- 2) Address and resolve sewer capacity constraints
- 3) Ensure a cost-feasible plan
- 4) Be one of the most sustainable/ resilient cities.

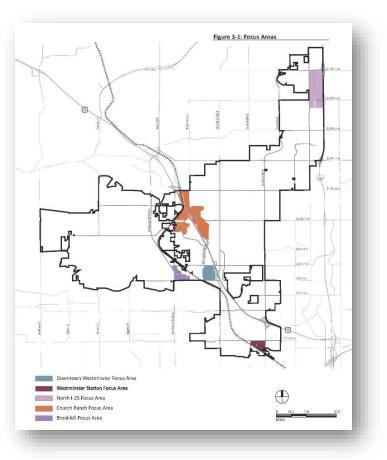
City uniqueness, and addressing diversity and inclusivity were noted as least important

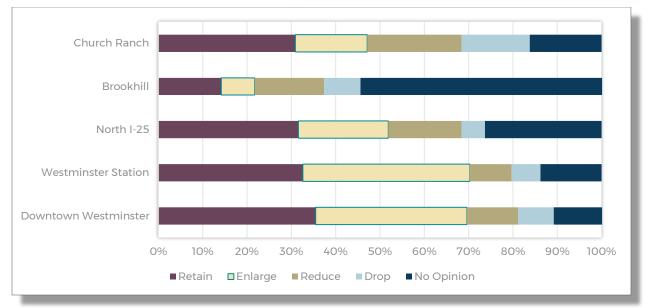
These prioritized items have implications for all of the Westminster Forward plans but in particular the Sustainability Plan, Comprehensive Plan, and Water Supply Plan.

#### Are these the correct FOCUS AREAS?

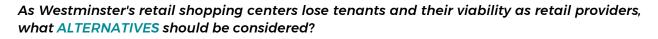
The 2013 Comprehensive Plan identifies five "Focus Areas" where the greatest amount of growth and change over the next 20 years will occur. These areas consist of less than 4% of the City's land area. The following map from the existing Comprehensive Plan shows the locations of Focus Areas.

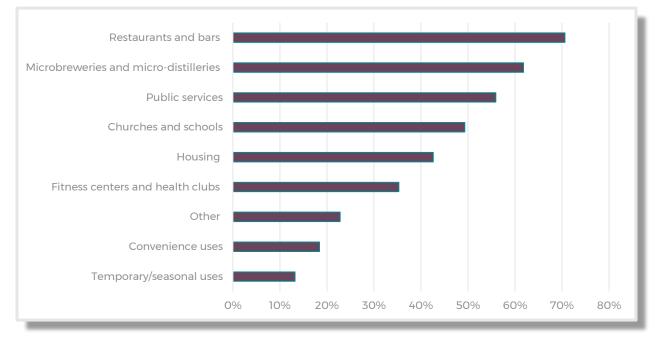
Through the update of the Comprehensive Plan, there is an opportunity to reassess whether these are the right places to focus future growth. Based on these responses, some of these areas may need to be adjusted to reassess the overall area and impact of some of these Focus Areas. For example, the Westminster Station and Downtown Westminster Focus Areas may need to be enlarged into their surrounding areas, and Brookhill and Church Ranch possibly reduced in area.





Community Engagement Summary Page 20 of 39

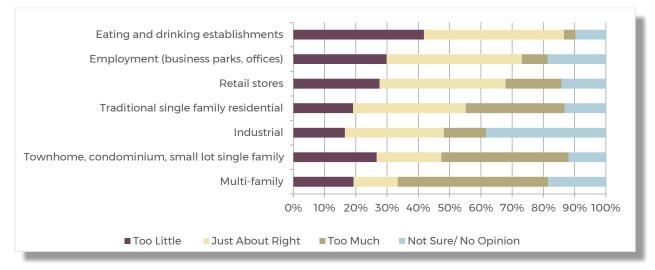




Established retail areas in 2019 were already exhibiting challenging conditions as many retail stores have reduced their footprints while 2020 saw an acceleration of this trend. This question intended to solicit ideas of new uses in their retail areas. Results for this question identified a preference (common throughout this outreach summary) for increased restaurants and drinking establishments, along with public services. There is little interest in accommodating additional temporary/ seasonal uses, or convenience uses (e.g. gas stations or drive-through uses). The written-in "Other" options included ideas like arts/cultural center, business incubators, civic or community space, and parks.

## How do you feel about the rate of GROWTH & DEVELOPMENT in Westminster?

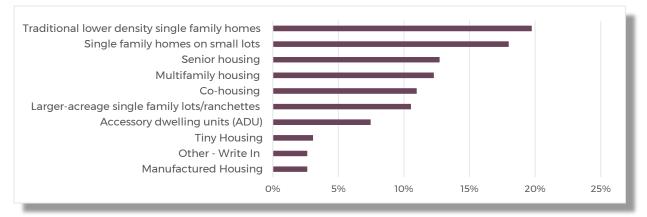
This question asked residents whether they believe the rate of growth and development in Westminster has been too little, just about right, or too much since 2010. A short description was provided for each of the land use categories to provide respondents context for their selection.



Again, as seen from these results, there is a preference for additional eating and drinking establishments, but concern over the amount of housing being developed, as there are high percentages of "too much" multi-family, townhome, condominium, small lot single family, and single-family residential. The high percentage of "Not Sure/No Opinion" on the allocation of Industrial land uses may be due to the fact that Westminster has little traditional industrial development and the land patterns do not lend themselves to heavy industrial uses.

## What type of HOUSING would best meet your future needs?

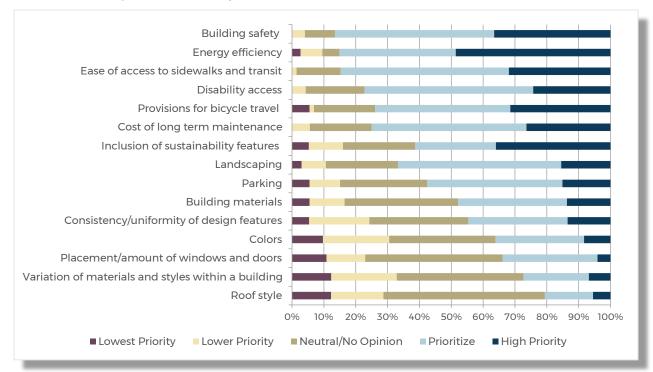
This question asked participants to consider their personal situation and what type of housing would best meet their future needs. Traditional single-family homes were the highest preference, however there was notable desires for smaller lot single family, senior housing and multi-family housing. This suggests that the City may want to maintain its primarily single-family residential development pattern but provide opportunities for the other highly desired housing types at key locations.



Community Engagement Summary Page 22 of 39

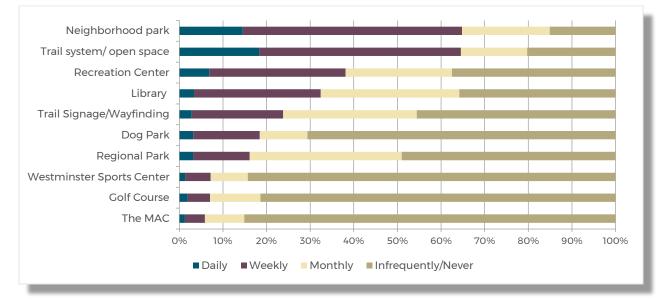
#### Which DESIGN ELEMENTS are the most important to you?

This question was meant to more directly inform Code Forward on design related preferences that often get discussed during Comprehensive Plan land use decisions. By analyzing results with the most "prioritize" and "high priority" selections, the following elements are ranked highest: 1) Building safety, 2) Energy efficiency, 3) Ease of access to sidewalks and transit 4) tie between cost of long-term maintenance, disability access, and provisions for bicycle travel. Interestingly within the responses, the least selected elements tend to be those that are typically included in design guidelines for new development, such as roof style, variation of materials and styles, colors, and placement of doors and windows.



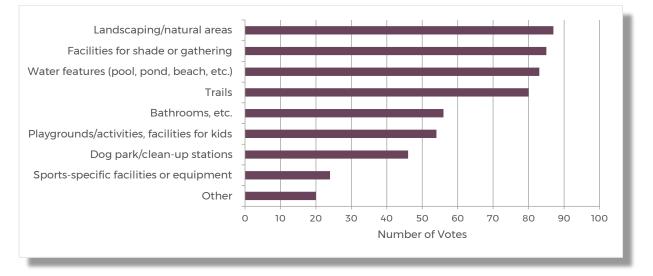
## How Often Do You Use the Following FACILITIES?

Neighborhood parks and the open space and trails system appear to be the most utilized facilities, and the MAC and Sports Center seem to be least utilized facilities by survey respondents. One potential reason for this difference could be the high number and geographic spread of neighborhood parks, compared to the single centralized community and sports centers. This also suggests the development of future neighborhoods should continue to include neighborhood parks and trail systems as the dominant types of amenities.

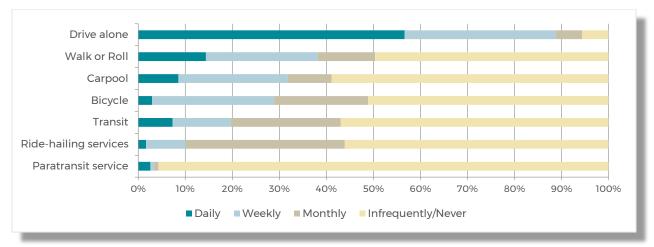


## What AMENITY OR ACTIVITY is needed within the City?

The amenities that were ranked as having the highest need include landscaping/natural areas, facilities for shade or gathering, water features, and trails. Sports-specific facilities and dog parks were ranked as the City's lowest amenity needs according to survey respondents. Many of the written-in "Other" options include improvements to Standley Lake, educational gardens/community gardens, and more open space.

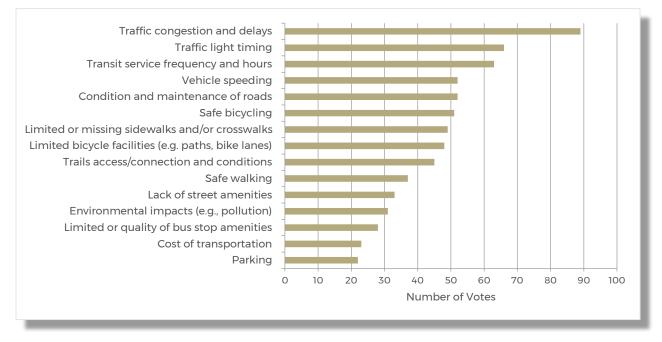


How often do you use these **TRANSPORTATION MODES** to get to/from work, school, errands, and social activities?



Driving alone was by far the most used daily transportation mode among survey and event respondents. Of the other choices, walk or roll, carpool, and bicycling were the most frequent choices.





Traffic congestion, delays and traffic light timing, and transit service frequency were ranked as the biggest transportation and mobility challenges among survey respondents. Respondents could choose up to four of the challenges and were asked to provide more detail about their mobility challenges. Many respondents indicated that the road congestion and traffic light timing is frustrating. Some said that they would like to bike or use transit more often, but gaps in trails and sidewalks or lack of safe crosswalks make it difficult to safely reach a destination if not in a vehicle. Infrequent bus and commuter rail, coupled with inconvenient bus stop locations make transit an inconvenient choice for commuters.

## **Targeted Outreach**

The following two events - Latino Festival, and Hmong Outreach - included discussions with two specific communities. Read more about these events and the community input below.

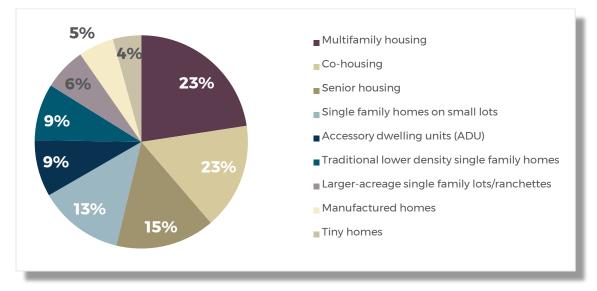
#### <u>Latino Festival</u>

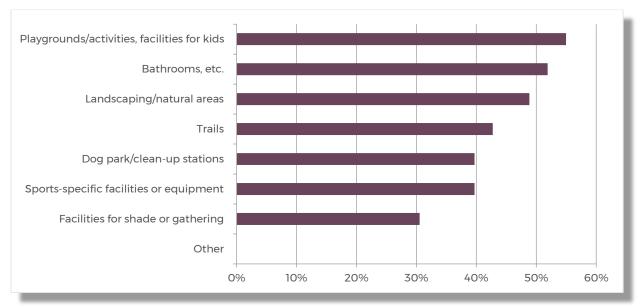
The purpose of the Latino Festival was to inform community members of the *Westminster Forward* planning projects. Participants at the Latino Festival were asked questions about the needs of the City of Westminster and its residents, and the results of their efforts totaled 924 dots placed on the exercise boards.

While exercise results generally echoed responses from other 2019 community engagement activities, the following two graphs summarize key results that differ from similar questions presented in other summer 2019 outreach-specifically the preferred housing types and park amenities desired. In regard to housing types, festival respondents focused more on multifamily housing and senior housing as compared to the community at large results described above. In regard to park amenities, festival responses focused on playgrounds and activities for children, while online responses saw higher percentages for trails, landscaping and natural areas.



Which type of HOUSING would best meet your immediate future needs?





What AMENITY OR ACTIVITY do you feel is needed within the City of Westminster?

## Hmong Outreach

The purpose of this neighborhood meeting was to engage the Hmong community and identify issues and priorities. During the meeting, the participants were asked about how to improve the garden itself, housing availability, access to services and transportation. Below are the highlights from the conversation:

*Improvements to the Garden:* There were concerns about vandalism and safety and the need for better signage and fencing. Access to the road and parking lot improvements would be beneficial. Generally, the gardeners wanted confirmation that the garden would continue and could be expanded in the future.

*Housing/Aging:* Affordability is a big issue for this community, as many are retired and/or widowed. Many live in poverty and rely on what they can grow in the garden. Single-family housing is too expensive to sustain and there were concerns about isolation and loneliness when living alone. There was significant interest in affordable senior housing communities.

*Transportation:* Many older community members do not drive but are also uncomfortable or do not understand public transportation. There is a fear of getting lost and many rely on children and friends for rides. There was interest in an organized tour for bus and B-Line transit.

Access to Services: Few participants indicated that they use the MAC, which is only a few blocks away from the garden. They would be interested in a tour to understand what programs are available.

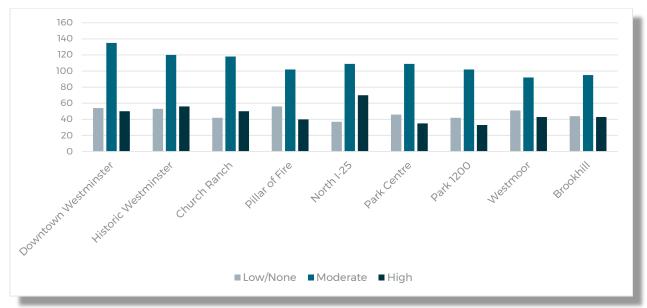


## People, Places, and Plans Events and Questionnaire #5

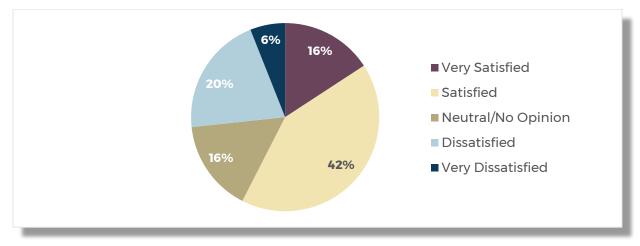
Two large format open house events were held at different locations in Westminster to offer the public opportunities to learn about and participate in each of the six *Westminster Forward* planning efforts. At these drop-in events, participants were asked to share input to targeted questions by voting with dots. The event questions mirrors Questionnaire #5 online, available online from October through November 2019, garnered a total of 598 responses. The following tables summarize the results, both from the open houses and the online activities.



How much **RESIDENTIAL** is appropriate in the following areas, compared to commercial or employment uses?



Early in the planning process, and illustrated in the land use and visual preference results within 2018 Opportunity Area exercise, housing was identified as integral within the development/redevelopment of: Downtown Westminster, Historic Westminster, and Pillar of Fire. The concept that is emerging is the formation of "Neighborhood Units" where residential development is correlated with commercial, employment and amenities. The results show that residents would generally like to see a housing component in each of these areas. However, housing was seen as a less important land use and one that should be limited within: Park Centre, Park 1200, and Westmoor which are generally more employment focused areas.



How satisfied are you with HOUSING OPTIONS in Westminster?

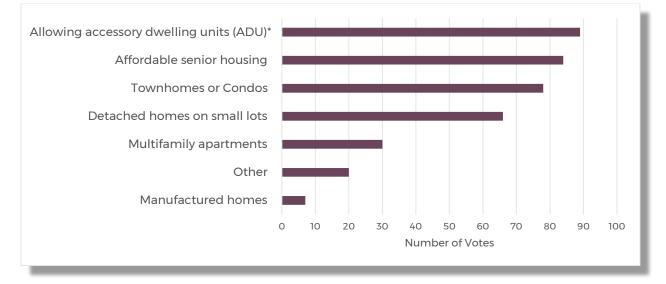
In earlier events and questionnaires, many respondents expressed concern over the high rate of housing development, but also expressed a desire to see a diversity of housing types. This and the following question asked respondents what types of housing would most provide for

> Community Engagement Summary Page 29 of 39

their needs. Smaller format housing, including ADUs, affordable senior housing and townhomes or condos were the top three resulting choices (shown below).

## Which of the following types of HOUSING would best meet your community's needs?

This question is similar to housing questions in the 2019 Summer Outreach and Questionnaire #4, however in this case participants were asked to think not just of their personal housing situation but of their perceptions for the housing needs of the greater community and therefore the results varied. Also, respondents could identify more than answer choice in this case. The previous question included traditional detached and smaller lot homes as multiple-choice answers—which were the highest selected answers, while this question focused more on multifamily housing and smaller unit types. In this case, the "Other" write-in comments included large lots and single-family neighborhoods, starter homes, and income-restricted housing.

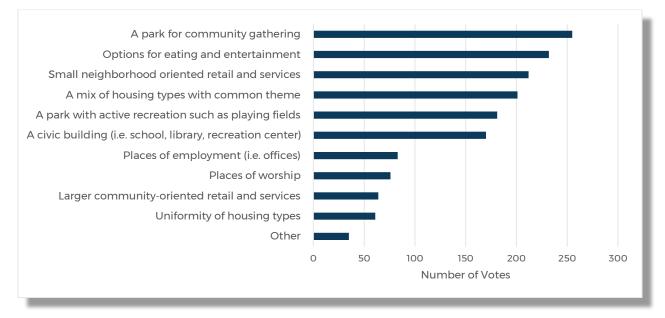


\*ADUs are defined as added living quarters such as multi-generational "granny flats", an in-home apartment, or tiny homes that are either attached to or detached from a house on the same lot.

## How could Westminster IMPROVE housing options?

Data was collected through open-ended questions for respondents. Generally, the responses indicated a desire for more one-level condos and transitional/senior housing options, overall more affordable options specifically for the "missing middle," and a mix of downtown rentals with owner occupied housing.





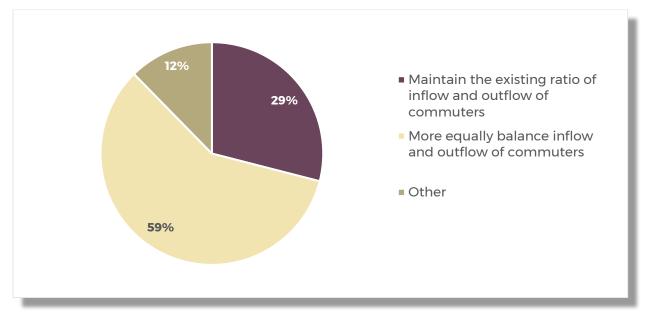
This input further informs the components of the Neighborhood Unit concept. Respondents could select multiple items in this question. Much like the results within Questionnaire #4, these results identify a preference for additional parks for community gathering, eating and drinking establishments, and small neighborhood-oriented retail and services. Interestingly, within the results, very few respondents selected uniformity of housing types. On the contrary, one of the highest response rates showed a preference for a mixture of housing types, along with parks for community gathering, and small, neighborhood-oriented retail and services. It may be worth noting that large community-oriented retail and services was not highly selected.

Data on Westminster commute patterns (37,699 commute in / 49,843 commute out daily) were shared with survey respondents to inform their answer to the following question:



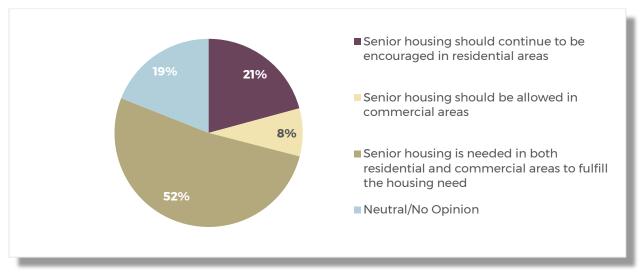
Community Engagement Summary Page 31 of 39

Should the Comprehensive Plan strive to:



Over half of respondents understand the need to more equally balance the inflow and outflow of commuters, echoing early responses to key issues to be more economically sustainable/ resilient as well as ensure the efficiency of the transportation system. The "Other" written-in comments indicate that this is less of an economic development issue than a transportation issue or housing availability issue.

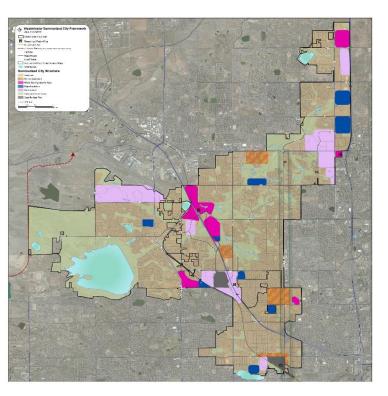




The existing Comprehensive Plan provides for senior housing in residential areas. Feedback from the community showed a need for more senior housing. As a result of this feedback, the City has been considering locations for senior housing relative to other land planning concepts in support of the "Neighborhood Unit." When asked about locations for senior housing, generally half of respondents chose to allow senior housing in both residential and commercial

Community Engagement Summary Page 32 of 39 areas, emphasizing the need for mixed uses. This feedback could be related with previous questions posed relative to repurposing retail areas, in this case to explore the addition of senior housing into these commercial areas similar to what was done with Atria located on the vacant portion of the City Center retail center at Sheridan and 96<sup>th</sup> Avenue.

The People, Places and Plans Events also provided participants the opportunity to review a generalized map of the City's structure. This map identifies parks, open spcae and golf course areas; suburban areas; employment areas; major public facilities; and opportunities for mixed use development.



## **Additional 2019 Events**

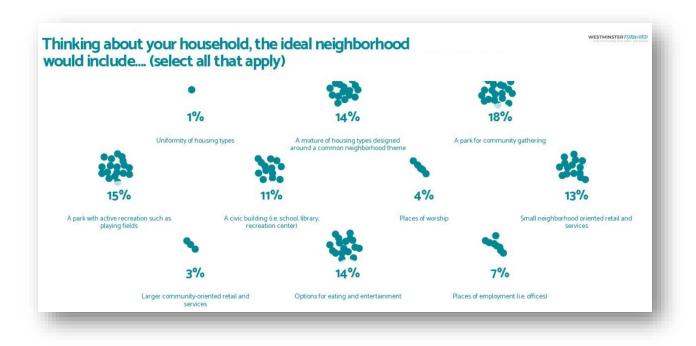
In order to continue to reach a cross section of the Westminster community, a presence was established at Harvest Festival, the City employees Wellness Fair and at the Taste of Westminster hosted by the Westminster Chamber of Commerce.

#### Harvest Festival

City staff occupied a large tent at the 2019 Harvest Festival to draw people to participate in online questionnaire #5. Those who chose

to participate "on the spot" had their responses shown in real time on a monitor displayed at the booth.





## City of Westminster Wellness Fair

This event was held for City of Westminster staff, to ensure awareness of *Westminster Forward* plans and provide input through online questionnaire #5.

## Taste of Westminster

This Westminster Chamber of Commerce event included a station where City staff displayed exhibits for *Westminster Forward* and Downtown Westminster and provided another opportunity to connect with local businesses and stakeholders.

#### Meeting in a Box 2019

City staff designed a "meeting in the box" activity to provide an alternative to those unable to attend the public meetings and



events and/or who were not able to participate online. The activity incorporated questions similar to those in online questionnaire #5 with a focus on questions related to land use, housing and employment. Two "kitchen table" style meetings were held by request from local residents.

Using the worksheets provided, feedback was given on several topics relevant to *Westminster Forward*. Ensuring water supply was the most important issue to attendees of both groups. Generally conversation topics focused on the need for status reports on water supply and sewer issues; a timeline on Downtown development and information on construction and parking; proposed development at 102<sup>nd</sup> and Sheridan; and a graphic for the development review process. Attendees also discussed the need for and interest in a greater diversity in housing types and pricing.

## Homebuilders Association

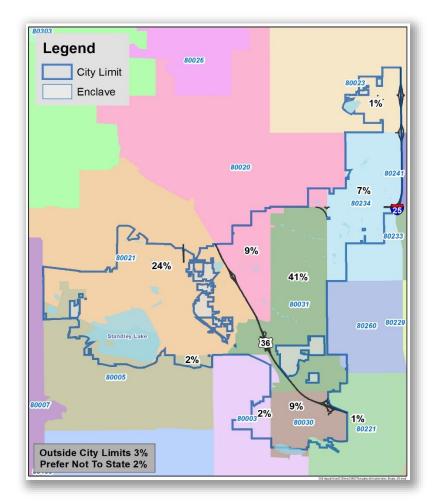
A second meeting with the Homebuilders Association as part of the 2019 outreach campaign however, this meeting occurred in January 2020 due to difficulty scheduling around the holidays. Key takeaways from earlier public engagement was shared as well as concepts for Code Forward.

#### **Peer Review**

A plan-making discussion was also held with planning staff from Adams County, Arvada, Jefferson County, Northglenn, Thornton as well as the planner for Rocky Mountain Metropolitan Airport. Representatives of Broomfield and Federal Heights were also invited but did not attend. Issues pertinent to the shared borders were addressed as well as best practices in community engagement.

## **Geographic Representation**

To help City staff understand the reach of public participation online questionnaires #4 and 5 asked participants to identify the zip code of their residence or place of business. The map below indicates the level of overall participation by zip code.



# 4. 2020 Activities

With 2018 and 2019 community engagement in hand, staff development of the draft 2040 Comprehensive Plan document began with a series of "plan-writing" workshops in February 2020 attended by nine different city departments. This generally established the structure for the future Plan using the Four Cornerstones resulting from community engagement and the *Westminster Forward* themes as organizing elements. Presentations were also done to the City's Executive Leadership Team. With the onset of the COVID-19 pandemic, staff work programs and priorities were adjusted to provide focus on urgent activities to support the City's resiliency. A number of key City staff involved with the Plan effort were provided time to focus on immediate COVID-19 response efforts with work on the Plan resuming in late 2020.

Due to the onset of COVID-19 related restrictions on public gathering, closure of facilities and general concerns for public health, an additional "Meeting in a box" activity was created for small groups to host their own conversations about the Comprehensive Plan. The materials reviewed the Plan Cornerstones of Thriving City, Healthy Places, Great Neighborhoods and Managed Growth and asked participants to identify existing characteristics that support these Cornerstones, how the Plan Cornerstones could be realized in the neighborhood of the respondent and impediments to attaining the Plan Cornerstones. New topics planned for introduction with the 2040 Comprehensive Plan were identified to gauge reaction by the respondents. These topics include food access, human services, strategies for declining retail, housing maintenance and neighborhood services and the needs of changing demographics.

In response to the questions regarding the Plan Cornerstones, the following written comments are noted:

- Continued support for City's open space and trail programs
- Concern for the amount of multi-family development
- Concern for water availability
- The need for improved communication to residents and neighborhoods
- Importance of code enforcement to preserving existing neighborhoods and housing stock
- The need for assistance to forming neighborhood associations and HOAs
- Concern for build out and limited opportunities to annex more land, and what happens when there is no remaining land
- Revenue diversification
- Financial resiliency
- Concern for aging infrastructure
- Concern for competition with other cities

In response to the new Plan content identified, the following reactions are noted:

- Support for food access with suggestions for multi-family and residential back yard boxes and the need to establish food deliver programs for the senior population.
- The need to include regional players in human services programming, rather than a goat-it-alone approach and notably with homeless and seniors the need to include counties, state government and faith-based organizations.
- A suggestion was made for the City to consider allowing dispensaries to mitigate the continued decline of brick and mortar retail.

- Support for increased neighborhood services including the need to assist in the formation of neighborhood associations, greater code enforcement and crime prevention.
- There were numerous comments on how to better support the growing senior population. Suggestions included the need to allow for patio home communities and affordable multifamily, the need to provide services to seniors in their homes, the need for law enforcement entities to be prepared to address senior issues, and the need to cooperate with County, nonprofits and other providers of senior services.

The future land use map is an area of concern in feedback from both residents and property owners and/or potential developers. Whenever possible Staff has explained that the land use map functions as a graphical representation of the goals and policies of the Comprehensive Plan on matters such as a housing, economic development, utilities and transportation and thus the importance of providing input on issues that the Plan is addressing through this update. Given that the vast majority fo the City's land area is expected to remain stable, only limited and strategic changes to the land use map are expected, further emphasizing the need for plan content on the sustainability and resiliency of existing neighborhoods.

Numerous comments both from City residents and non-residents submitted through Comprehensive Plan forums in 2020 were in the form of statements of opposition to pending development applications before the City for the proposed Uplands project and the proposal by Berkeley Homes adjacent to 102<sup>nd</sup> Avenue and Sheridan. These development applications are currently under review by City staff based on existing plans, codes and policies and will be heard by City Council in a future quasi-judicial public hearing. Staff has a responsibility to ensure comments on pending development applications are saved and compiled for the public record, therefore when comments are received that reference a particular development project by name they are reviewed and considered in the context of the forthcoming 2040 Comprehensive Plan and then such comments are routed to the City staff members responsible for these projects. As such these public comments will be included when these cases more forward to Planning Commission and City Council for consideration.

Several property owners of vacant land or buildings have been in contact with City staff regarding the status of their land as it pertains to the forthcoming 2040 Comprehensive Plan. Staff has communicated with these owners on the framework of the Plan, its relationship to other *Westminster Forward* plans and the need to ensure any potential land use maps are thoughtfully considered in the overall policy context of the Plan.

# 5. 2021 Review of the Draft Plan

The frst full draft Plan was made available through an interactive online platform to facilitate review by the community and referral agency partners. In addition to the online interface, copies of the Plan were made available at both the College Hill and Irving Street

libraries. Communication included a series of news releases, social media posts, notifcation to those on the Westminster Forward subscribers list, contacts of all registered homeowner associations (HOAs), liaisons to City boards and commissions, as well as the Community Development Department's developer contact list. A summary of comments received is included in Attachment 6. Through the online interface a total of 163 comments were received from 27 different people, including both City residents and residents of unincorporated Adams County. Presentations were also coordinated to the Westminster Planning Commission, City Council, Westminster Chamber of Commerce and the Homebuilders Association of Metro Denver.

The Transportation, Mobility & Connections chapter received the most input with 25% of all submitted comments. This was followed by the Land Use & Development chapter with 21% of the comments and the Community Places chapter with 19% of the comments. Since the Comprehensive Plan content related to transportation and mobility is general, comments on this Westminster Forward theme have been shared with the staff coordinating the Transportation & Mobility Plan. Technical material such as right of way profles or recommendations relative to the number of lanes on roadways are more appropriate for inclusion in the Transportation & Mobility Plan. Ensuring seamless opportunities for public input while coordinating with the appropriate plan was a goal of the coordinated Westminster Forward engagement. The number of comments by chapter is shown below:

Chapter	# of Comments	% of Total
1: Introduction and Vision	20	12
2: Community Places	31	19
3: Land Use & Development	35	21
4: Transportation, Mobility & Connections	41	25
5: Health, Wellness & Community Services	0	0
6: Economic Resilience	1	0
7: Housing & Neighborhoods	18	11
8: Utilities & Resources	2	٦
9: Plan Administration	4	2
Other Comments	11	7

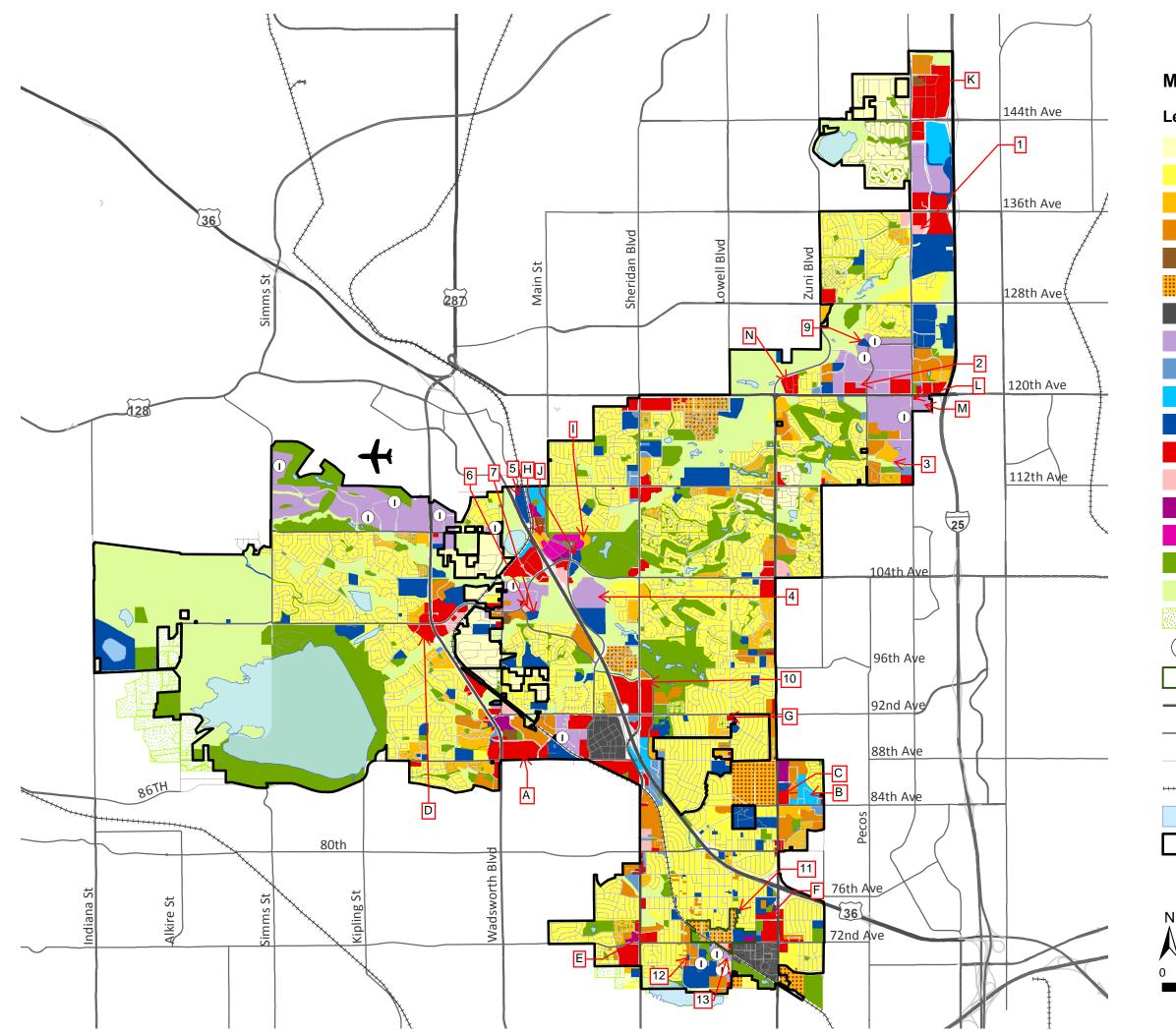
Most of the "other comments" not tied to a specifc chapter were relative to the City's public land dedication requirements and pending development applications (Uplands and Semper Gardens) that were separately scheduled for future quasi-judicial hearings of City Council. In addition to the input described above, the Comprehensive Plan was routed to referral agencies for review and comment. Notifed agencies include Adams County, Adams 12 Five Star schools, Apex Parks & Recreation District, City of Arvada, City/County of Broomfeld, CenturyLink, Colorado Department of Transportation, Comcast, Commuting Solutions, Crestview Water, Denver Regional Council of Governments, City of Federal Heights, Growing Home, Hyland Hills Parks & Recreation District, Jefferson County, Jefferson County Public Schools, Mile High Connects, City of Northglenn, Regional Transportation District, Rocky Mountain Metropolitan Airport, Smart Commute North, City of Thornton, Tri-County Health, Westminster Public Schools, and Xcel Energy. Responses were received from Adams 12 Five Star schools, Apex Parks & Recreation District, City of Arvada, City/County of Broomfeld, Colorado Department of Transportation, Growing Home, Jefferson County, Rocky Mountain Metropolitan Airport, City of Thornton, Tri-County Health, Westminster Public Schools and Smart Commute North.

#### Changes to Land Use from 2021 Draft of 2040 Comprehensive PLan

Vacant Developable Lands:				Wate	ater Demand Delta		
Мар	Name/Site Reference	Acres	Prior Proposed Land Use	Alternative Land Use	Max.	Median	Min.
1	U-Haul (portion of)	8.5	Commercial	Service Commercial	13	-1	-14
2	SWC 122nd & Park Ctr	6.8	Residential Medium Density	Employment-Flex	8	-2	-11
3	Tri-State (portion of)	3.4	Residential Medium Density	Employment-Flex	4	-1	-5
4	Hawn (portion of)	66.5	Mixed Use Activity Center	Employment Flex	-73	-160	-246
5	City property	19.8	Employment-Flex	Public/Quasi-Public	-4	-19	-34
6	Church Ranch	4.1	Employment-Flex	Service Commercial	2	-3	-8
7	Church Ranch	7.2	Employment-Flex	Public/Quasi-Public	-2	-7	-12
8	Northgate	27.8	Mixed Use Neighborhood	Residential Low Density	18	-8	-28
	Sites Identi	fied in Octo	ber 3, 2022 Agenda Memo:	•			
Мар	Name/Site Reference	Acres	Prior Proposed Land Use	Alternative Land Use	Max.	Median	Min.
9	NWC 124th & Pecos (City Owned)	5.6	Employment - Flex	Public/Quasi-Public	-1	-5	-9
10	City Center	5.8	Commercial Mixed Use	Commercial	3	-4	-9
11	7381 Knox Place	1.7	Suburban Multi-Family	Public/Quasi-Public	-1	-4	-6
12	7045 Stuart St	1.4	Suburban Multi-Family	Public/Quasi-Public	-1	-3	-5
13	Stadium Auto Parts	4.3	Suburban Multi-Family	Employment - Flex	1	-5	-12
	Mi	xed Use/Re	development Sites:	*			
Мар	Name/Site Reference	Acres	Prior Proposed Land Use	Alternative Land Use	Max.	Median	Min.
А	Brookhill	56.6	Commercial Mixed Use	Commercial	26	-35	-89
В	St Anthony 84 <sup>th</sup> Ave	36.9	Commercial Mixed Use	Employment-Office/Institutional	-25	-46	-71
С	Summit Square	10.6	Commercial Mixed Use	Commercial	5	-7	-17
D	SWC 100 <sup>th</sup> Ave & Wads Parkway	22.0	Commercial Mixed Use	Commercial	10	-14	-35
E	NEC 72 <sup>nd</sup> Ave & Sheridan (Hidden Lks)	11.8	Commercial Mixed Use	Commercial	5	-7	-19
F	NWC 74 <sup>th</sup> Ave & Federal (Westy Sq.)		Commercial Mixed Use	Commercial	5	-6	-16
G	SWC 92 <sup>nd</sup> Ave & Lowell	-	Commercial Mixed Use	Commercial	1	-1	-2
Н	Promenade West - City owned		Mixed Use Activity Center	Residential Medium Density	-7	-21	-37
	Promenade East - parking lot		Mixed Use Activity Center	Residential Medium Density	-6	-17	-30
J	Promenade (E - City owned)		Commercial Mixed Use	Public/Quasi-Public	-1	-8	-14
К	Orchard Town Center		Commercial Mixed Use	Commercial	54	-73	-183
		-		the December 5, 2022 Study Session	<b>-</b>		
Мар	Name/Site Reference SEC 120th & Huron	Acres	Prior Proposed Land Use Mixed Use Activity Center	Alternative Land Use Commercial	Max.	Median -2	Min.
M	Wagon Rd PnR		Mixed Use Activity Center	Employment-Flex	-1 -22	-2	-4 -72
N	Country Club Village		Commercial Mixed Use	Commercial	-22	-47	-72

475.7 Acres

-507 Acre/Feet



### Map 3-3. Land Use Diagram

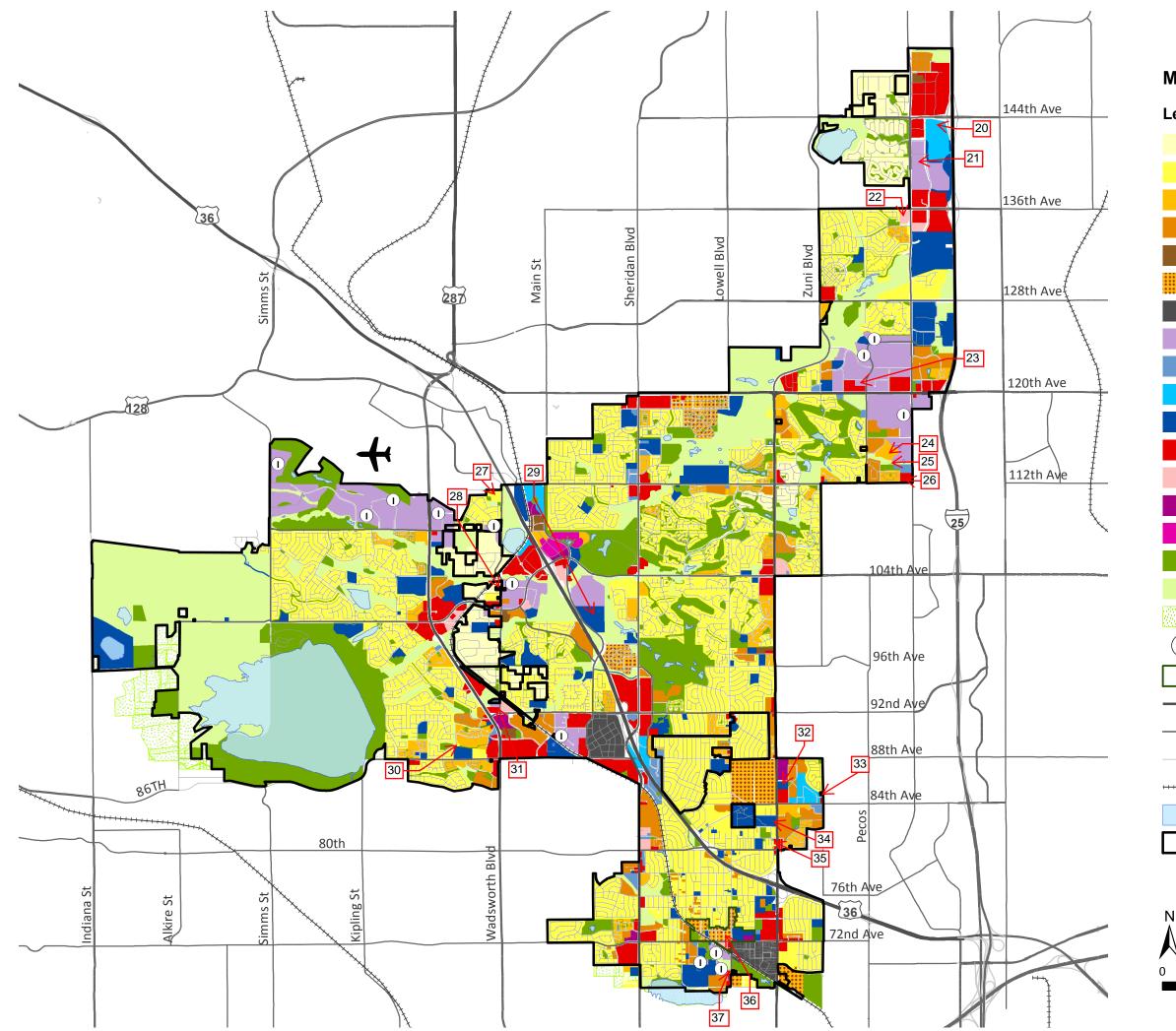
### Legend Residential Large Lot **Residential Low Density Residential Medium Density** Suburban Multi-Family **Urban Multi-Family** Mixed-Use Neighborhood Specific Area Plan **Employment-Flex Neighborhood Office Employment-Office/Institutional Campus** Public/Quasi Public Commercial **Service Commercial** Commercial Mixed Use **Mixed-Use Activity Center** Parks/Golf Courses Open Space/Creek Corridor Agricultural/Conservation Area $(\mathbf{I})$ Light Industrial Harris Park Community Vision Plan Highway **Major Roads** Local Roads HIIII Railroad Water Westminster

0.5 1 2 Miles

#### Land Use Changes Carried Over From 2021 Draft

						Water Demand Delta		
Мар	Name/Site Reference	Acres	Current Use/Business	2013 Land Use	Proposed Land Use	Max.	Median	Min.
20	St Anthony 144th	32.8	Hospital	Office/R&D Low Intensity	Employment-Office/Institutional	-26	-39	-61
	Foster Farm & Orchard Lakes							
21	(portion W of Orchard Pkwy)	88.2	Vacant	Office/R&D High Intensity	Employment-Flex	169	105	74
22	Quail Crossing	10.5	Retail and Vacant	Retail Commercial	Service Commercial	16	-2	-17
23	SWC 121st & Pecos	4.6	Autism Center + Vacant	Retail Commercial	Employment-Flex	7	3	-2
24	Tristate & Fogg	21.3	Vacant	Office/R&D Low Intensity	Residential Medium Density	23	-9	-34
25	Ranch Creek	4.2	Creek Corridor	Office/R&D Low Intensity	Open Space/Creek Corridor	-6	-7	-10
26	NWC 112th & Huron	8.1	Vacant	Office	Commercial	7	-3	-11
27	Winters	10.6	Vacant	R-2.5	Residential Low Density	8	2	-4
28	10315 Wads Blvd	1.0	Vacant	Retail Commercial	Employment-Flex	2	1	0
29	Potential Water Treatment Site	40.1	Vacant	Mixed Use Center	Public/Quasi-Public	-90	-135	-182
30	89th & Carr Street	0.9	Vacant	Private Park	Residential Low Density	-1	-1	-2
31	NWC 92nd & Wads Blvd	2.1	Medical Clinic	Office	Commercial	2	-1	-3
32	Crown Pointe Academy	6.2	School	R-8	Public/Quasi-Public	1	-7	-16
33	Thornton Water Tower	0.8	Thornton Water	Mixed Use	Public/Quasi-Public	0	-1	-1
34	Pillar of Fire campus	17	Institutional	R-3.5	Public/Quasi-Public	5	-10	-21
35	8081 Federal	0.4	Vacant	R-3.5	Commercial	0	0	0
		9.0	Residential + Vacant	R-3.5	Mixed Use Neighborhood	10	2	-4
		5.8	Multi-Family	R-18	Mixed Use Neighborhood	2	-8	-17
36	Llerrie Derk Dien	2.6	Church	Public/Quasi-Public	Mixed Use Neighborhood	4	2	0
30	Harris Park Plan	1.6	Auto Repair	Service Commercial	Mixed Use Neighborhood	2	1	-1
		3.3	Office	Office	Mixed Use Neighborhood	3	0	-3
		1.5	Commercial + Parking	Retail Commercial	Mixed Use Neighborhood	2	1	-1
37	6921 Lowell Blvd	0.8	Retail	Flex/Light Industrial	Commercial	0	0	-1

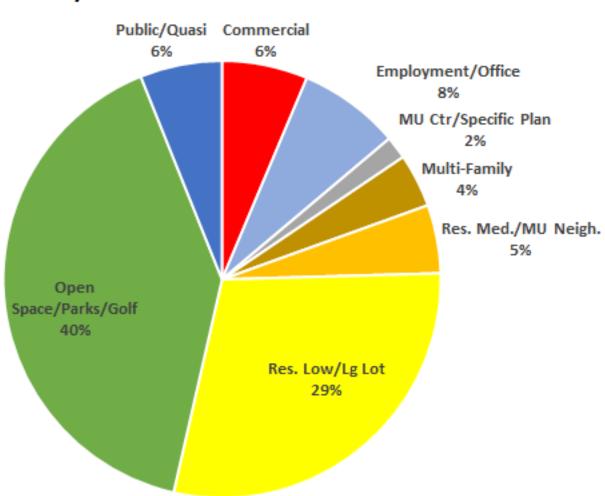
-106 Acre/Feet



### Map 3-3. Land Use Diagram

### Legend Residential Large Lot **Residential Low Density Residential Medium Density** Suburban Multi-Family **Urban Multi-Family** Mixed-Use Neighborhood Specific Area Plan **Employment-Flex Neighborhood Office Employment-Office/Institutional Campus** Public/Quasi Public Commercial **Service Commercial** Commercial Mixed Use **Mixed-Use Activity Center** Parks/Golf Courses Open Space/Creek Corridor Agricultural/Conservation Area $(\mathbf{I})$ Light Industrial Harris Park Community Vision Plan Highway **Major Roads** Local Roads HIIII Railroad Water Westminster

0.5 1 2 Miles

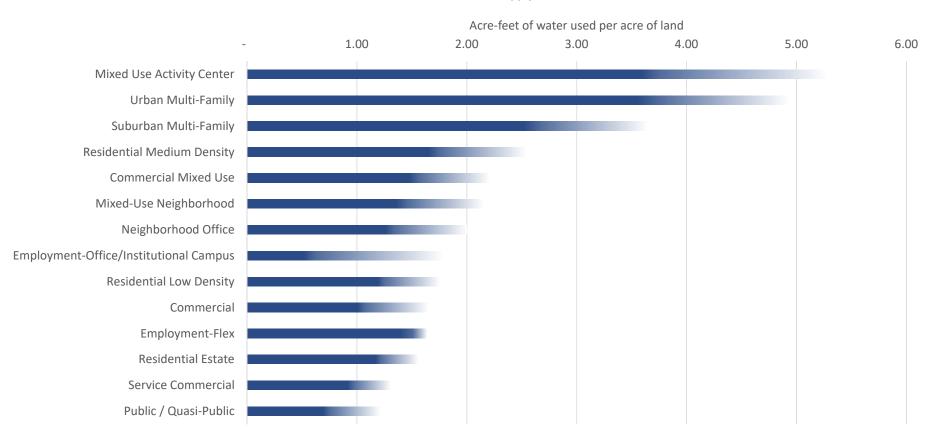


### Citywide Distribution of Land Uses

#### Attachment 7

### Approximate Water Needs for Different Land Use Types

Based on 2021 Water Supply Plan





# CITY OF WESTMINSTER EXISTING CONDITIONS & PLANNING ISSUES REPORT



WESTMINSTER

## TABLE OF CONTENTS



# **1.0 INTRODUCTION** 1 1.1 Purpose of the Comprehensive Plan. 2 1.2 Guiding Principles. 3

- 1.3 Regional Location & Context41.4 Growth Management11
- 1.5 Relationship with Other Plans & Policy Documents...14



		5
2.0 LA	ND USE AND DEVELOPMENT	
	Land Use Context Sustainable Development	



3.0	TRANSPORTATION, MOBILITY, AND	
	CONNECTIONS	31
	3.1 Transportation Trends	32
	3.2 Westminster's Street Network	34
	3.3 Bicycle & Pedestrian Connectivity & Safety	34
	3.4 Transit	39
	3.5 Parking	42

3.6 Transportation Demand Management423.7 Emerging Technologies43



### 4.0 HEALTH, WELLNESS, AND COMMUNITY

SERVICES
4.1 Parks & Recreation
4.2 Open Space & Trails 49
4.3 Healthy Living 52
4.4 CULTURE & ARTS 54
4.5 Education & Literacy 56
4.6 Public Safety & Emergency Management 59
4.7 Human Services

5.0	ECONOMIC RESILIENCE	
	5.1 Economic Character & Trends695.2 Fiscal Character and Trends825.3 Urban Renewal Areas86	S II
6.0	HOUSING AND NEIGHBORHOODS	
	6.1 Community Design & Built Form.906.2 Housing Diversity946.3 Identity & Gateways996.4 Historic Preservation101	
7.0	UTILITIES AND RESOURCES1037.1 Water Supply1057.2 System Operations & Considerations1077.3 Feasibility of Future Infrastructure & Service Costs1097.4 Stormwater Quality1107.5 Solid Waste & Recycling1147.6 Utilities115	
8.0	<b>ISSUES AND PLANNING IMPLICATIONS119</b> 8.1 Issues & Planning Implications120	

# LIST OF TABLES

Table 3-1.	Transit Amenities at Stations and Park-n-Rides in Westminster	
Table 4-1.	Westminster 2019 Trail Usage	
Table 4-2.	Existing Public Schools Serving Westminster	
Table 5-1.	Westminster Employment, Firms, and Wages, 2019	
Table 5-2.	Westminster Employment Change, Q2 2020 Year-Over-Year	
Table 5-3.	Westminster Employment Data (QCEW), 2019	
Table 5-4.	Westminster Top 20 Primary Employers, 2019	
Table 5-5.	Westminster Industry Total Employment by Firm Size, 2019	
Table 5-6.	Job Count by Places Where Workers within Westminster Live, 2018	
Table 5-7.	Job Count by Places Where Westminster Residents are Employed, 2018	
Table 5-8.	Regional Comparison of Jobs to Employed Residents	
Table 5-9.	Five-Year Vacancy Rates by Category	80
Table 5-10.	. Five-Year Vacancy Rates for Office Uses	80
Table 5-11.	Five-Year Vacancy Rates for Retail Uses	
Table 5-12.	. Five-Year Vacancy Rates for Industrial/Flex Uses	
Table 6-1.	Income Shifts in Westminster, 2015-2018	
Table 6-2.	Cost Burden by Income and Tenure	
Table 6-3.	Median Household Income by Tenure	

# LIST OF MAPS

Map 2-1.	Growth Management Area	27
Map 3-1.	Existing Street Classification	35
Map 3-2.	Existing On-Street Bike Routes and Trails	38
Мар 3-3.	RTD Bus and Rail Service	41
Map 5-1.	Urban Renewal Areas	87

# LIST OF FIGURES

Figure 2-1. Projected Distribution of Future Character Types	23
Figure 3-1. Daily Population Change in Westminster	33
Figure 4-1. Rocky Mountain Greenway Trail Map	50
Figure 6-1. Household Composition	97
Figure 6-2.Illustration of Missing Middle Housing	98

# LIST OF CHARTS

Chart 1-1.	Comparison of Population Growth to Surrounding Municipalities	8
Chart 1-2.	Population by Age Group	9
Chart 1-3.	Race and Ethnicity in Westminster	. 10
Chart 3-1.	Westminster Resident Commute to Work Trips	.33
Chart 3-2.	Walk, Transit, and Bike Scores in Adjacent Municipalities.	.36
Chart 3-3.	Walk, Transit, and Bike Scores in Westminster Neighborhoods	.36
Chart 5-1.	Population Growth, 2011-2019	.69
Chart 5-2.	Personal Income Growth, 2002-2019	70
Chart 5-3.	Unemployment Rate, 2000-2020	. 71
Chart 5-4.	Westminster, Adams County, Jefferson County, and Colorado Industry Employment	
	Locations Quotients, 2019	
Chart 5-5.	Annual Baseline Scenario - Sales Taxes	.85
	Annual Baseline Scenario - Total Taxes	
Chart 6-1.	Percent of Housing by Period Built	. 91
Chart 6-2.	Net Migration by Age, Adams County, 2010-2020	.95
Chart 6-3.	Net Migration by Age, Jefferson County, 2010-2020	.95

#### PAGE INTENDED TO BE BLANK.





Photo: Anton Mayer

### 1.1 PURPOSE OF THE COMPREHENSIVE PLAN

#### **PURPOSE OF THE PLAN UPDATE**

The last significant update to the city's Comprehensive Plan occurred in 2013. Since this update, the city, economy, and development trends have evolved significantly. The previous Plan was noteworthy for its departure from the "maximum flexibility" approach of the earlier 2004 Plan and replaced this paradigm with strategic growth at key locations that can be supported by current and future infrastructure. The 2013 Plan established five Focus Areas described to receive the majority of future development and change: Downtown Westminster, Brookhill, Westminster Station, Church Ranch and North I-25. By directing larger-scale new development to Focus Areas, a framework is in place to guide development and allocate resources to support these areas while minimizing impacts to established residential neighborhoods. The 2040 Comprehensive Plan builds on these concepts with updated goals and policies relative to growth at strategic locations, proactively addressing changing demographics and employment trends, and supporting neighborhoods.

Noteworthy accomplishments since the adoption of the 2013 Plan include:

- Completion of Specific Plans for Downtown Westminster and Westminster Station and completion of several large projects in both areas, as well as civic facilities and programming for public uses.
- Regional Transportation District (RTD) transit enhancements with the Flatiron Flyer bus rapid transit service along the US 36 corridor, the operation of the commuter rail service on the) B line to Westminster Station, and the introduction of microtransit service to the North I-25 Focus Area.
- Activation of regional centers including Church Ranch and Orchard Town Center through the addition of residential, hospitality, restaurants, and experiential retail.
- Significant additions to the city's employment base through expansions and relocations of major firms such as Ball, Maxar, Swisslog, and Trimble.
- Development and diversification of additional affordable housing in multiple locations.
- Successful capacity building and technical assistance to the Historic Westminster area including branding, marketing, new investments, and a plan for the Harris Park neighborhood.



A number of considerations for future planning have contributed to the need for an update to the Plan. These include:

- Reassessment of appropriate development and uses for the less than 1,100 acres of remaining undeveloped land, as well as redevelopment in areas such as Brookhill and the Westminster Station Area.
- Completion of Housing Needs Assessments in 2017 and 2020 identifying how the gap between household incomes and home prices and rents has continued to widen and the need for more diverse and affordable options.
- A changing retail landscape that challenges many established retail formats and alters the physical needs for these types of businesses.
- Consideration of new business practices and changing technologies such as ride sharing, co-working spaces, online retail, home sharing, and evolving entertainment programming and social networking.
- Reevaluation of the city's ability to provide services in consideration of aging infrastructure, water supply, and the city's financial sustainability.
- Changing demographics with consideration for the needs of the growing senior population and the underserved disabled population.
- Acknowledging the city's commitment to inclusivity and recognizing the growth of the Hispanic/Latinx community.
- Reevaluation of annexation plans in consideration of actions by adjacent municipalities, infrastructure availability, fiscal impacts and key opportunities to advance city goals.
- Increased concern to plan for public health and wellness, including food access, mental health services, and multimodal travel options.

These factors require alignment of all physical planning efforts in the city in order to ensure a high quality of life, as well as fiscal and economic sustainability.

### 1.2 GUIDING PRINCIPLES

Four guiding principles serve as the aspirational platform for the goals and policies of this Plan.

#### THRIVING CITY:

Westminster has a strong identity that values being bold, innovative, and different. We promote diversity and inclusiveness, and celebrate cultural and artistic expression. Westminster cultivates a diverse, healthy, and resilient economy with an emphasis on financial sustainability, leveraging the city's role in the region and adapting to changing trends and technologies.

#### **HEALTHY PLACES:**

Westminster embraces the outdoors through a comprehensive, integrated parks and open space system. Westminster strives to be one of the most sustainable, safe, and healthy cities in America.

#### **GREAT NEIGHBORHOODS:**

Westminster has a strong sense of local pride in our well-designed and attractive neighborhoods. Westminster is a leader in affordable housing, providing a balanced mix of housing opportunities for a range of incomes, age groups, and lifestyle choices.

#### MANAGED GROWTH:

Westminster is a mature city that will continue to evolve and thrive through targeted infill and redevelopment opportunities. Westminster supports an inclusive and comprehensive multimodal transportation network that provides safe and well-connected transportation and mobility choices to connect people to local and regional destinations. Westminster responsibly manages water and natural resources, prioritizing environmental stewardship and understanding feasibility of infrastructure and resource availability.

### **1.3 REGIONAL LOCATION & CONTEXT**

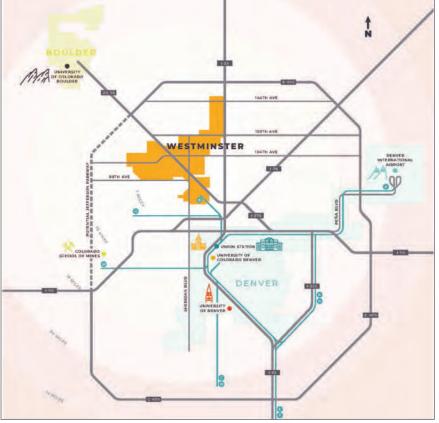
#### **RELATIONSHIP TO THE REGION**

The City of Westminster sits between the cities of Boulder and Denver, in the northwest quadrant of the Denver Metropolitan (Denver Metro) area. The city is bordered by the City and County of Broomfield, the cities of Arvada, Thornton, Northglenn, and Federal Heights, and unincorporated Adams and Jefferson counties. The western portion of the city directly abuts the Rocky Flats National Wildlife Refuge in Jefferson County. With these fixed boundaries there are few opportunities for future annexation into the City of Westminster.

Two major transportation corridors traverse the city—US Highway 36 (US 36), connecting the city northwest to Boulder and the mountains, and Interstate 25 (I-25), running between Denver and Fort Collins. The city also benefits from direct access to the

Denver International Airport by Regional Transportation District (RTD) bus and commuter rail service and is served by the Rocky Mountain Metropolitan Airport, a public-use operator with a number of operations, though this facility currently does not have commercial airline service. Though controversial, the city must recognize plans by external agencies to establish Jefferson Parkway—a privately-funded, publicly-owned regional toll road that would link existing regional highways to form a circumferential route around the Metro Area and potential benefits and/or impacts that may affect the westernmost parts of the city.

The city's land area is expansive, encompassing 34 square miles, located within two counties, Adams and Jefferson, as well as three separate school districts: Westminster Public Schools, Adams 12 Five Star Schools and Jeffco Public Schools. The planning boundary of this Comprehensive Plan coincides with the outer extent of the existing city limits, with the exception of a few areas at the southwest and southeast portions of the city that are enclaves of unincorporated Jefferson and Adams counties, respectively.



Regional Map showing location between Boulder and Denver, the regional transportation system and destinations.

#### PHYSICAL AND ENVIRONMENTAL FACTORS

Westminster's growth and land use patterns have been influenced by the natural features of the Front Range, constrained by abutting political boundaries, and organized by transportation infrastructure. The city takes on an irregular shape due to being surrounded by municipalities and a natural area, limiting the ability to grow outward as the population increases. However, other factors such as water and sewer availability, transportation facilities, and the network of parks, and open spaces also play important roles in the location and amount of new development.


The city's gently rolling hills are interspersed with creek corridors and waterbodies including Little Dry Creek, Walnut Creek, and Big Dry Creek and their tributaries, as well as Standley Lake, McKay Lake, Ketner Lake, Loon Lake, Mower Reservoir, Bull Reservoir, and Hidden Lake. The city relies on its waterbodies and creek corridors for drainage and in some cases water supply. Floodplains and wetland areas provide important wildlife habitat, but also constrain locations for new development. The majority of this sensitive habitat area is part of the city's open space network, which comprises 3,100 acres of land within the city. Additional sensitive habitat area is located within the city's 2,910 acres of park land and 644 acres of public golf courses.

Much of Westminster is atop a ridge that results in significant slopes in some areas that exceed 15 percent. These areas include land north of 120th Avenue near Federal Parkway and south of 84th Avenue near Lowell and Federal boulevards. While development in these locations is limited by steep slopes, it is enhanced by the views of the mountains and Downtown Denver.

Manmade features such as transportation corridors also shape the city's development. Westminster's roadway system is based on a grid of major roadways that generally extend throughout the Denver Metro area. Two major regional transportation corridors are US 36 that cuts diagonally through the city, and Interstate 25, which defines the city's northeastern boundary.

The City of Westminster supports transit to Denver and the eventual completion of the FasTracks Northwest Corridor commuter rail line toward Boulder as funding/financing becomes available. Westminster Station was funded as part of RTD's Eagle P3 project and opened on July 25, 2016. It functions as an end-of-line station until funding becomes available for the remainder of the Northwest Corridor. The City of Westminster has continued to pursue efforts to extend the commuter rail line through Downtown Westminster and Church Ranch.

Development is also influenced by manmade activity that requires additional considerations, such as the Rocky Mountain Metropolitan Airport and oil and gas extraction. Noise-related impacts and critical zones beyond Airport boundaries impact the types of land uses and development patterns that are appropriate in these areas. In the past Westminster also has had oil and gas extraction locations and this will need to be considered in



Westminster City Park



development decisions should such extraction activities resume. While previous well sites are primarily concentrated in the North I-25 area, there has been interest by the industry in pursuing well sites in the vicinity of Standley Lake, Westminster Hills Open Space, and Rocky Flats.

As part of a metropolitan area, Westminster also faces several regional environmental issues caused by past and present human activity. Some require regular monitoring and remediation, such as contamination from Rocky Flats, a former nuclear weapons-related facility, and potential zebra and quagga mussel infestation from activities at Standley Lake. Other issues require ongoing diligence, such as protecting water and soil quality from potential oil and gas operations and improving air quality by reducing tail pipe emissions. This Plan recognizes the importance of both local actions and regional collaboration to address issues like these.

#### WATER SUPPLY INFLUENCES GROWTH

Westminster's water supply is finite. Remaining opportunities to increase water supply yield of the system is primarily centered on increasing operational efficiency and expanding reservoir storage. To be truly sustainable, the city must live within available resources, which may be further constrained by drought and the extent of conservation activities. To meet this Vision a variety of factors, including water supply and infrastructure, is weighed and thoughtfully balanced in the 2040 Comprehensive Plan.

Westminster's potable water supply comes primarily from the Clear Creek watershed and the city is located within the South Platte River Basin. Standley Lake is the water storage reservoir used for the city, as well as providing safe drinking water for 300,000 residents of Adams and Jefferson Counties including Northglenn, Thornton, Federal Heights as well as customers of the Farmers Reservoir and Irrigation Company (FRICO). Water originating from the South Platte River Basin makes up approximately 90% of the city's water supply. Water in this basin has been overappropriated—meaning there is not sufficient water available in the basin to fill the needs of all water rights holders. Ten percent of Westminster's water supply comes from Denver Water, much of which is "trans-basin" water, meaning it originates from the Western Slope. Water availability on the Western Slope is also limited and moving water from the Western Slope is politically and legally difficult.

The majority of Westminster's water supply comes from several irrigation ditches constructed in the mid-19th century, including the Farmers' High Line Canal (FHL), Croke Canal, Church Ditch, the Kershaw Ditch, and the Manhart Ditch. These ditches along with two reservoirs (Standley Lake and Jim Baker Reservoir) serve as the city's primary water supply. A third reservoir complex near Brighton, named Wattenberg Reservoir, is under construction now and will yield resiliency for water supply for the city by providing a reservoir of water to ensure downstream flows.

Margaret's Pond

#### **GROWTH MANAGEMENT**


Incorporated in 1911, Westminster began as a small community centered on a commercial district near West 73rd Avenue and Bradburn Boulevard. The city remained relatively small until the post-World War II era. Since 1950, the population has grown from 1,686 to approximately 113,166 persons as of 2019, moving the city to be the eighth most populated city in Colorado. During that same period, the city's land area increased from 4.5 square miles to 34 square miles, resulting from the annexation of large tracts of vacant lands to the north and west. This expansion was facilitated in part by the purchase of water resource rights that provided the city with greater capacity for development.

The most significant periods of population growth in the city's history are between 1970 and 2000, during which time the city population increased from 19,512 to 100,940, roughly 2,000 to 3,000 persons per year with the greatest amount of growth between 1970 and 1980 with a 157% increase. Much of this growth was expressed in large master planned communities such as the Ranch and Countryside. As the city's land inventory has shrunk the amount of growth has greatly slowed. In the current decade Westminster added less than 1,000 persons per year, or roughly 0.8% growth per year.

Between 2020 and 2050, Colorado's statewide population is projected to increase by 2.3 million people, with the Denver Metro Area absorbing about 38% according to Colorado Department of Local Affairs. Westminster is a mature city with limited undeveloped and vacant areas to grow into. Also, recent trends indicate shrinking household sizes and new housing construction consisting of smaller dwelling units. Understanding that Westminster is largely already built out, coupled with utility and site constraints and recent housing trends indicate that conventional population estimates are becoming less reliable, therefore these population growth and housing assumptions will need to be regularly evaluated and adjusted downward as appropriate.

The 2020 Community Survey Report indicates goals and services that the city should continue to focus on. Of the 15 choices given to respondents, a majority identified each as "essential" or "very important", but the greatest importance was identified with drinking water quality, public safety services, and park maintenance and preservation of natural area as continuing priorities to maintain the quality of life valued by residents today.

Unlike many other Front Range communities, Westminster is a full-service community. The city provides police, fire, library, and utility services to residents and businesses within the city. The Comprehensive Plan will support excellence in city services, while also being cognizant of financial sustainability and the need to plan for future needs.



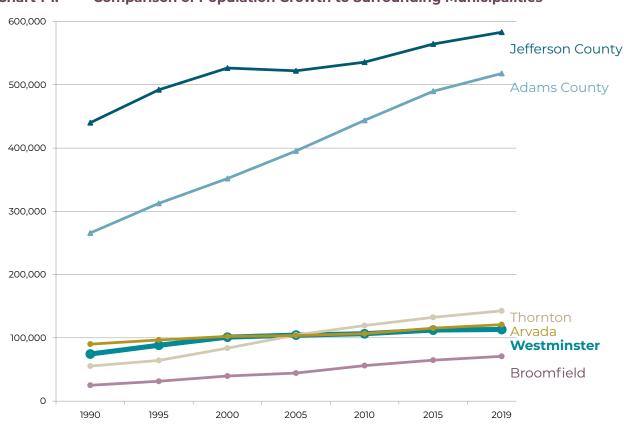


Chart 1-1. Comparison of Population Growth to Surrounding Municipalities

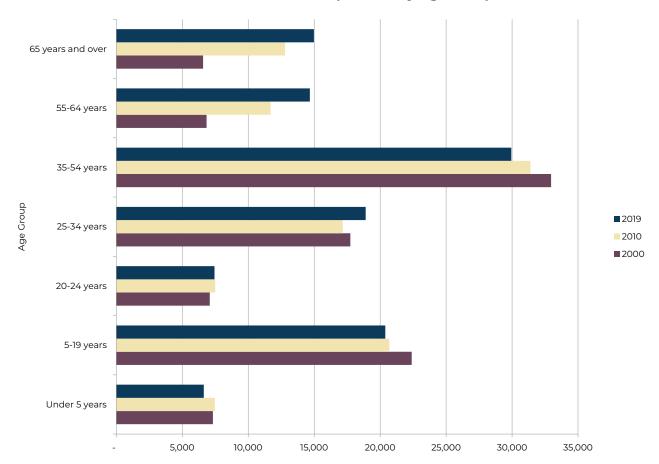
Source: Colorado State Demography Office

#### IMPACTS AND EFFECTS OF AN AGING POPULATION

Data from the 2020 Housing Needs Assessment and U.S. Census show the city's senior population increasing. Currently, residents age 35-54 represent the largest share of Westminster's population at 27%, followed by 5-19 year old (18%) and 25-34 year olds (17%). The fastest growing age segment is 55-64 years old, increasing by over 7,800 people since 2000 and including residents who will soon be retiring from the workforce. The number of residents between 55 and 64 years old and those older than 65 more than doubled since 2000 and now represent a quarter of the total population.

With many of our seniors expected to "age in place," this significant increase in older residents will create a range of impacts and market demands for the built environment and allocation of municipal services. Accommodating an aging population has implications across the board; from healthcare and related businesses, accessibility, transportation, and public safety to a demand for a wider diversity of housing, retail trade, and municipal services. This is seen at the State, county and local levels across the Front Range.





#### Chart 1-2.

. Population by Age Group



Source: US Census 2000 and 2010, ACS 2019 5 yr estimate

The city is already seeing a large portion of residents choosing to age in place. To facilitate aging in place, considerations to land use, transportation, and access to services and amenities will need to be made in order to improve the livability of communities for senior residents. The locations of homes in suburban areas characterized by low-density development patterns and limited transportation alternatives also impacts quality of life for seniors. Walking is important for the mobility and recreation for older persons, and existing transit service could be improved to support this age cohort. Development of activity centers with a mix of housing, amenities and access to transportation are strategies to provide housing choices and improve access to basic services using alternative transportation options, as driving a personal vehicle safely often becomes less feasible for older adults.

The declining population of children and youths since 2000 relates to the historic and anticipated decline in school enrollment. See Chapter 5 for more details.

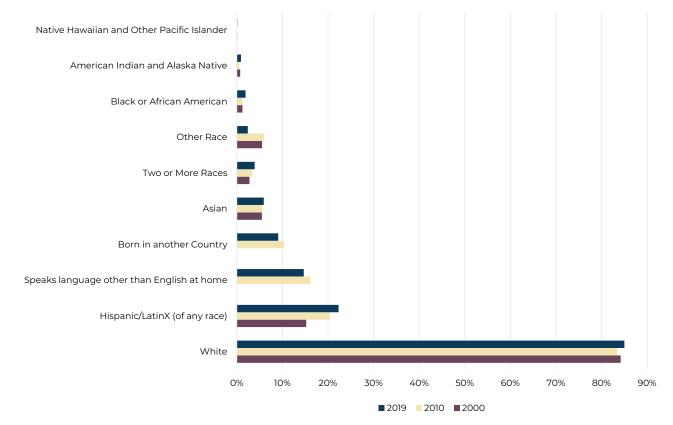
#### CHANGING DEMOGRAPHICS

As Westminster's population grows, the city is gaining greater diversity in its residents from a cultural perspective. As of 2019, about 9% of Westminster residents were born in another country, of which 41% are Latin American and 40.5% are Asian, and 16% of residents speak a language other than English at home. Spanish, Hmong, and Vietnamese are the three most common languages spoken in Westminster, after English. Census data shows that residents born in other countries generally make less money and a higher ratio of such homeowners are cost-burdened than native-born.

The Hispanic/Latinx population grew by 64% from the year 2000 to 2019, with 22% of all Westminster residents identifying as Hispanic/Latinx of any race in 2019. Westminster's Hispanic/Latinx families and foreign-born families are generally larger than average, with household sizes averaging 3.32 persons compared to the lower average of 2.55 persons for all households in Westminster. This may increase demand for larger housing units, intergenerational housing, or accessory dwelling units (ADUs).



Westminster Latino Fest



Source US Census 2000 and 2010, ACS 2010 and 2019 5 yr estimates

#### Chart 1-3. Race and Ethnicity in Westminster



# 1.4 GROWTH MANAGEMENT

The city's Growth Management Program was originally established in 1978 to aid the city in balancing growth with the ability to provide and expand services including water, water treatment, sewer, police, fire, and parks and recreation. Since the adoption of the 2013 Comprehensive Plan, the Growth Management Program has been updated to remove the residential service competition, relying instead on Comprehensive Plan compliance, codified design standards, and criteria for amendments to the Plan. Currently, all city departments are invited to participate in the development process to ensure that appropriate infrastructure and services are available. Additionally, the city has a number of tools to manage growth and may consider new and/or alternative tools in future years. The existing toolkit is listed below.

#### LAND MANAGEMENT TOOLS

**Annexation.** The city's policy is to annex strategic locations that support vision attainment and financial sustainability. Official land use designation for these areas will either occur at time of annexation or as part of a development plan for proposed annexation areas.



Photo credit: Ron Booth Westminster Station



**Development Agreements.** A voluntary contract between the city and a person who owns or controls property, detailing the obligations of both parties and specifying the standards and conditions that will govern development of the property.

**Zoning.** Zoning requirements work in tandem with the recommendations made within the Comprehensive Plan and Land Use Diagram. Zoning is the regulatory tool of which development will comply with. Any changes to zoning should be in accordance with the Comprehensive Plan.

**Specific Plan Districts (SPD).** A zoning scheme available for Focus Areas to define land uses, building forms, street typologies, amenities and other elements to contribute to a cohesive identity for the district. As a regulatory incentive, having a SPD in place allows projects to bypass typical zoning procedures and proceed to development plans. See also Section 9.6.

**Subdivision.** A group of regulations to ensure that proposed division of property into lots for development are buildable; can be accessed safely by residents and/or occupants; are designed to be serviced by emergency responders and solid waste collection; and provide adequate environmental controls that are formalized through a "plat" recorded with the County Clerk and Recorder. This public record in the form of a plat ensures buyers a property is eligible for building permits and connections to utilities. The plat also formalizes facilities that the city or other entity may be accepting for ownership and/or maintenance such as a street, stormwater facility, or park site.

**Historic Landmark Designation.** In conjunction with the Historic Preservation Ordinance, and under guidance from the Historic Landmark Board, this type of designation can assist in recognizing and preserving the city's past as a significant part of the community.

Exactions (Public Land Dedication (PLD), Park Development Fee, and School Land Dedication). Exactions are land and/ or fees collected by the city for residential development or redevelopment, and used to fund community infrastructure, service improvements, and maintenance. Generally, low densities cover a higher acreage of land, and generate less money for PLD versus higher densities occupying less land area, but generating more units and therefore result in greater value. PLD is often used for park purposes but may be used for other municipal facility needs such as utilities, fire, or libraries. The Park Development Fee supplements PLD with funds to ensure public parks in or near a development may be improved with facilities to meet the needs of future residents. School Land Dedication provides the local school district the option of either accepting land for a school site or funds to improve existing schools that will serve a development. All three types of exactions are annually reviewed and adjusted to the consumer price index. Non-residential development is not subject to these exactions.

Water Main Replacement

#### **ECONOMIC DEVELOPMENT TOOLS**

**Economic Development Agreements (EDA).** Economic development agreements provide assistance from government entities in exchange for meeting economic development goals. This assistance may be in the form of cash, loans, tax exemptions, or other benefits, and may be conditioned on the achievement of hiring targets or other milestones.

**Tax Increment Financing (TIF).** Tax increment financing is a public financing method intended to stimulate private investment within a geographic zone designated in need of economic revitalization. This type of financing tool can leverage funds for public improvement within the boundaries of the zone.

**Opportunity Zones (OZ).** Opportunity zones are economicallydistressed areas where new investments, under certain conditions, may be eligible for preferential tax treatment. Designation as an Opportunity Zone may be initiated by a locality, but requires sign off at the state and federal level.

**Enterprise Zones (EZ).** The Colorado Enterprise Zone Program was created by the Colorado Legislature to promote a business-friendly environment in economically distressed areas by offering state income tax credits that incentivize businesses to locate and develop in - and non-profit organizations to assist with the needs of these communities.

**Jobs-Housing Balance.** A jobs-housing ratio of 1:1 is widely considered a good indicator of a healthy, balanced community, with one job per employed resident within a municipality. This balance indicates availability of both jobs and housing within an area, limiting commute-shed, allowing for a range of housing, and access to jobs. In consideration of Westminster's geographical boundaries and location within the US 36 Corridor, a jobs-housing balance must be considered in the context of available housing and employment opportunities within the larger region.

**Management of City-Owned Properties.** The City of Westminster owns and maintains many properties throughout the city. While facilities such as parks, fire stations, or libraries may be most visible there are a number of properties owned and intended for future development in the support of the city's Vision. Downtown Westminster is one prominent example of which city-owned property has been used to partner with private development. City ownership provides the opportunity to partner with private developers to create unique projects that support needs such as affordable housing, employment opportunities or experiential uses that contribute to quality of life.

**Small Business Assistance.** The city offers a variety of programs and resources for small businesses in Westminster. The Capital Projects Grant Program and Scholarship Program both provide reimbursement to qualifying small businesses for property improvements, training expenses, and more. The city also partners with the North Metro Small Business Development Center (SBDC) to offer resources to new and existing small businesses.





Restored Savery Savory Mushroom Water Tank

### 1.5 RELATIONSHIP WITH OTHER PLANS & POLICY DOCUMENTS

#### Westminster Municipal Code

Westminster Municipal Code (W.M.C.) is the official code of ordinances governing the city. A companion effort to the 2040 Comprehensive Plan is Code Forward, which will result in a Unified Development Code (UDC) to provide an implementation tool within the W.M.C.. These regulations will greater specify allowable uses of land within Westminster, as well as the physical standards of a development's scale, form and appearance. The UDC should correspond to the intent of the 2040 Comprehensive Plan to ensure that incremental development decisions reflect the community's vision. One of the benefits of the UDC will be to increase transparency in the development process, which will be supported in three key areas: first, by consolidating regulations and policies to improve accessibility; second, by establishing zoning that aligns with the 2040 Comprehensive Plan: and finally. by documenting consistent and fair procedures to assist project applicants and the general public.

The 2040 Comprehensive Plan provides a framework for making responsible decisions that reflect the desires of the community and encourage continuity and compatibility among neighborhoods. All land use applications should be reviewed not only for conformance with W.M.C. requirements, but also for alignment with the direction and guidance provided by the Comprehensive Plan.

#### **Regional Planning Efforts**

Planning efforts by surrounding municipalities and counties, as well as those regarding the US 36 Corridor, the Rocky Mountain Metropolitan Airport, and the Regional Transportation District also have direct impacts on Westminster's future, and require effective regional collaboration. These regional plans are generally considered in areas that share a political boundary or include development projects that will have a regional impact.

Adams County: The County's Comprehensive Plan (2012) encourages new urban residential growth in unincorporated infill areas and within municipal and county growth areas to reduce impacts to the County and maximize access to services and existing infrastructure. The plan also focuses its efforts on attracting new industrial and employment uses in both incorporated and unincorporated areas, and emphasizes annexation of enclaves into municipalities. The Adams County Comprehensive Plan incorporates a Transportation Plan and Hazard Mitigation Plan. Subsequently, the County prepared a Federal Boulevard Framework Plan to thoughtfully manage growth and redevelopment anticipated with pending openings of





Rocky Mountain Metropolitan Airport

rail lines in southwest Adams County. Completed in tandem with a Health Impact Assessment, the Framework Plan evaluated the corridor in terms of urban design and streetscape environments, bicycle and pedestrian safety, the context of market feasibility, and engagement of the communities along the corridor. Additionally, the County adopted a Balanced Housing Plan in 2018 focused on changes that could be made at the County level to provide better housing outcomes, including the expansion and leveraging of existing resources, balancing supply with demand through incentives and flexible regulations, maintaining existing affordable housing stock, decreasing the affordability gap through better wages, and providing greater predictability and the development process. The Westminster 2040 Comprehensive Plan will need to recognize the County's planning concepts and proactively engage with the County on sites adjacent to the City Limits that may support the city's goals, such as adjacent to Westminster Station.

**City of Arvada:** The City of Arvada adjoins Westminster along the southern and western boundaries of the city. The City of Arvada's Comprehensive Plan (2014) calls for primarily commercial development at key nodes along Wadsworth Boulevard and Sheridan Boulevard, with residential for the remainder of the border. Arvada established a new Land Development Code in 2020, and through the remapping of zoning at a citywide level, a number of amendments to the Comprehensive Plan have been identified as a result of a parcel-by-parcel analysis. Consultation with Arvada staff resulted in adjustments to areas identified in the Annexation Appendix.

**City and County of Broomfield:** Westminster shares a partial northern and western boundary with the City and County of Broomfield. Broomfield's Comprehensive Plan (2016) emphasizes revitalization of the area's older commercial and industrial uses along Main Street (which turns into Westminster Boulevard in Westminster to the south). With statutorily defined boundaries, Broomfield is focusing on infill and redevelopment, as well as reinvestment in its older neighborhoods. However, it is also actively developing the interchange at State Highway 7 and I-25 as a regional commercial center at its northeastern corner, which has a strong influence on the North I-25 corridor, and the Arista neighborhood on US 36, which is adjacent to Westminster's Church Ranch Focus Area.

**Colorado Department of Transportation (CDOT):** CDOT recently completed a 2040 Statewide Transportation Plan. This plan provides a blueprint for improving the state's transportation system over the next 10 to 25 years and includes goals and objectives to enhance safety, mobility, maintenance and economic vitality in the state's transportation system. The plan integrates 15 Regional Transportation Plans, including DRCOG, and incorporates advance planning for transit, bike and pedestrian travel, aviation, freight, asset management, operations, and safety. As with the City of Westminster, a key challenge in future years will be identifying funding for maintenance and/or replacement of existing infrastructure.



DRCOG Metro Vision: The City of Westminster is one of 46 communities that signed the Mile High Compact, a voluntary agreement among metro area cities and counties to manage growth and ensure consistency with regional planning efforts by the Denver Regional Council of Governments (DRCOG). Last updated in 2017, the DRCOG's Metro Vision 2040 Plan outlines that regional direction for land use and transportation planning throughout the Denver metropolitan region. The Metro Vision 2040 Plan establishes five Urban Centers in Westminster -North I-25, South Westminster (Westminster Station), West 120th Avenue (West 120th Avenue Activity Center), Downtown Westminster, and Westminster Promenade (Church Ranch). An Urban Center is defined by DRCOG as a multimodal, dense, and mixed-use development node that provides a balance of jobs and housing units. Metro Vision uses Urban Centers as the basis for decision making about regional growth, in particular the formation of a regional transportation system. These five Urban Centers roughly correspond to the Focus Areas defined in Westminster's Comprehensive Plan with two exceptions: DRCOG does not identify the Brookhill Focus Area, but rather calls out the West 120th Avenue Activity Center, which Westminster's Comprehensive Plan does not.

**Jefferson County:** Currently being updated, the County's Comprehensive Master Plan is comprised of multiple area plans and comprehensive development plans that guide land use and physical planning throughout the county. Westminster is located within the County's North Plains Area Plan, which provides direction for unincorporated land surrounded by the city, much of which is located in enclaves along the Wadsworth Boulevard corridor. With the update underway, the County has prioritized updates to policies related to water and mixed-use development for the first phase, followed by work in the South Plains Area. Therefore, it is important that unincorporated areas adjacent to Westminster are considered in the city's 2040 Comprehensive Plan.

**City of Federal Heights:** The City of Federal Heights borders Westminster to the east along Federal Boulevard between West 84th and 104th Avenues. Land along Federal Boulevard is primarily zoned commercial and includes many established commercial centers, as well as some significant vacant land along Federal Boulevard between West 96th Avenue and 103rd Avenue, where an airport was once in operation. To the east, the border between the two cities along Zuni Street includes Water World and industrial areas. Federal Heights receives 96% of its water from Westminster through a contractual obligation. It must be noted that water supply planning impacts more than just Westminster, but also residents of surrounding communities such as Federal Heights.



**Hyland Hills Park and Recreation District:** The district completed a new master plan in 2020 that identified future parks and recreation needs, opportunities and districtwide enhancements. New park and facility locations are identified, as well as implementation elements that identify costs, prioritization, and funding strategies. This plan includes numerous parks and facilities located in Westminster east of Sheridan Boulevard and south of West 120th Avenue, as well as locations in Adams County outside of Westminster that residents may enjoy, such as Water World.

**City of Northglenn:** The City of Northglenn abuts a portion of the eastern boundary of Westminster between West 104th and 120th Avenues. Northglenn's Comprehensive Plan (2010) designates the Huron Street and 120th Avenue corridors with primarily single family residential and some commercial use. Northglenn recently completed a Unified Development Ordinance, the first significant update to its land use codes in over 40 years. This effort focused on improving site plan procedures, water conservation standards, and alignment with the remaining land inventory with an eye to infill and redevelopment.


**Regional Transportation District (RTD):** The district recently completed a First and Last Mile (FLM) Strategic Plan. The plan defined strategies and policies to improve multimodal transportation and connectivity to RTD services and facilities with the goal of making RTD more accessible to more people. The plan aims to improve transit accessibility by empowering local jurisdictions, transportation management associations (TMAs), and other partners to understand the range of FLM solutions that are available and then applies those solutions to specific station areas. The FLM highlighted 15 locations across the RTD service area with recommendations to improve access to transit – two of these are within Westminster at Sheridan Station and Wagon Road Park-n-Ride.

**Rocky Mountain Metropolitan Airport:** The Rocky Mountain Metropolitan Airport is located northwest of Westminster's city limits. Jefferson County owns and operates the airport and completed an update to the airport's master plan in 2011. The master plan provides projections for airport operations and development on airport-owned land, as well as land use guidance through the Environs Land Use Plan for lands within its Airport Influence Area and, most importantly, within its Instrument Critical Zone. In addition to the approach zones, sites in the vicinity of the airport are impacted by student pilot training, forming a racetrack pattern of low flying air traffic. Proper consideration of appropriate land uses adjacent to the airport will be critical with the Westminster 2040 Comprehensive Plan.

Sheridan Park n Ride

City of Thornton: The City of Thornton shares the I-25 corridor boundary at the northeast end of Westminster. The cities participate in a retail sales tax revenue sharing agreement along I-25 between West 128th and 150th Avenues to the south and north, and Huron and Washington streets to the west and east. The agreement supports growth of commercial and employment uses in both cities. Thornton's 2020 Comprehensive Plan designates much of the northern I-25 corridor as Employment Center and Regional Mixed-Use east of Westminster's city limits. The Regional Mixed-Use area between West 144th and 136th Avenues is intended to attract people from Thornton and the surrounding region with large format office, retail, services, and recreational attractions. To activate these areas, high density residential is planned as a supporting use. Areas closer to E-470 and at West 120th Avenue are intended to accommodate diverse employment and large distribution warehouse uses. The majority of Thornton's vacant commercial lands are in these areas along I-25, which is also where the majority of new development projects have gravitated in recent years. It is important to understand how this shared market shed influences opportunities on the Westminster side of I-25.

US 36 Corridor: The Northwest Area Mobility Study (NAMS) represents consensus between RTD, CDOT, corridor stakeholders and local jurisdictions on short and long-term transit improvements in the corridor. The document identifies five major priorities. As a component of the voter-approved 2004 FasTracks program, the Northwest Corridor improvements along US 36 include a commuter rail line from Denver's Union Station. enhanced bus service and infrastructure, and a managed toll/ high occupancy vehicle/bus lane. These improvements provide improved multimodal transportation options between Boulder and Denver, and benefit existing development and enhance future development opportunities around the Westminster Center and Church Ranch park-and-rides. Commuting Solutions is a non-profit organization that focuses on providing alternatives to commuters in the US 36 Corridor and works to identify partners and funding for the five priorities of the NAMS. Most recently, Commuting Solutions completed the First and Final Mile Study to identify strategies to get commuters to and from US 36 transit facilities and minimize single occupant vehicle usage. In addition, Commuting Solutions, RTD and the adjacent municipalities partnered to complete wayfinding along the corridor and secure funding for bike-n-ride shelters.



US 36 Corridor

#### PAGE INTENDED TO BE BLANK.





2.1 LAND USE CONTEXT

Westminster maintains a variety of land uses that reflect historic settlement patterns and modern development characteristics of the city's highest growth periods from the 1970s through the 1990s. Open space, parks, and recreational amenities are a prominent characteristic of the city's physical landscape, and the city's land use pattern is generally influenced by major regional transportation corridors. For the most part, retail, hotel, and employment uses are clustered along US 36 and I-25 around major interchanges. Outside of these corridors, uses are primarily residential, with parks and open spaces integrated throughout. Smaller- and medium-scale commercial areas are located along arterial streets in the city, including Wadsworth Parkway, Sheridan Boulevard, and Federal Boulevard running north-south, and West 72nd, 88th, 92nd, 100th, and 120th Avenues running east-west. In Historic Westminster, the use pattern is more diverse, particularly south of West 72nd Avenue, where commercial and light industrial uses are focused.

Of the total land area in the city, open space, parks, golf courses and conservation areas comprise over 44%—more than any other land use in the city. These areas are interspersed throughout the city, creating multiple continuous natural and creek corridors that traverse Westminster. A similar proportion of land is residential, accounting for another 38% of land area with the majority being low density. Once land is committed to residential use, it is very unlikely to change, which makes the types of development for remaining residential land extremely important to accommodate healthy living, changing demographics, and future housing needs.

Commercial retail and service uses occupy 6% of the land area, with the remaining land area comprised of 6% public/institutional uses, 3% office, 1.5% industrial, 0.04% mixed-use, and 7% vacant.

#### FUTURE DEVELOPMENT CHARACTER

Land use patterns of today and those projected for the future, are at the heart of the planning process. Patterns of growth affect the quality of life in the community, including traffic; noise and air quality; opportunities for jobs, housing and business development; community character and design; and the need for public facilities and services of all types. As Westminster continues to evolve, identifying and distributing a supportive balance of character types is critical to community well-being, fiscal resilience, economic health, and environmental stewardship. The 2013 Comprehensive Plan established a pattern of land uses that would support the community. However, the *Westminster Forward* public input process identified several issues for the Comprehensive Plan update to address related to land use and development.

Proposed Site of Future RTD Station



#### **Mixed-Use Areas**

As the city nears build out, much of the remaining opportunities to shape future growth will be through infill of under-developed properties or through redevelopment of obsolete or declining commercial areas. The 2013 Plan anticipated the need to provide challenged retail and commercial areas opportunities to add uses and/or redevelop, and thus, many sites were identified for Mixed-Use development. To respond to the continued decline of traditional retail, many commercial areas in Westminster will need to be considered for other uses such as restaurants, microbreweries, hotels, and residential uses. The 2040 Comprehensive Plan helps to clarify anticipated uses and both horizontal and vertical building formats to increase predictability and ensure manageable resource impacts.


The city has two Specific Plan Districts: Downtown Westminster and Westminster Station. Due to the community visioning processes that informed these plans and the subsequent investments by the city and regional partners, these are locations prioritized for vertical mixed-use development. In the future, these locations will feature higher concentrations of housing, employment, restaurant, and entertainment uses, as well as other hospitality-related uses. Other areas designated as Mixed-Use in the 2013 Comprehensive Plan are trending toward horizontal land use mixes, including Brookhill, Church Ranch, and Orchard Town Center within the North I-25 Focus Area. For more detail, see Chapter 2: Community Places.

#### Residential

Recent patterns of residential development in the city have consisted mainly of lower density single-family and some higher density multi-family. "Missing Middle" housing consists of product types such as townhomes or small lot homes to provide product choices and mobility within the housing market for those that cannot afford or do not want conventional single-family homes and who may not want apartment living. Other than a few noteworthy projects, there has been only modest development



Future Mixed-Use off of Westminster Blvd.



Low density homes at Legacy Ridge West

of new medium density product types such as townhomes or other "missing middle" housing types. Additional supportive information is found in Chapter 7: Housing & Neighborhoods. Changing demographics underscore the need to accommodate aging in place and different household compositions and lifestyles. Provisions to allow residential densities greater than low density single-family and less than apartments would facilitate these types of long-term shifts in the residential market well into the future.

Most neighboring Front Range communities have begun to allow accessory dwelling units (ADUs) to provide options for intergenerational living or separate live/work spaces within residential neighborhoods. The benefits of ADUs include the opportunity to expand homeownership by introducing a revenue stream to ease the cost burden of home ownership, while also creating an opportunity for intergenerational housing. Thoughtful provisions for ADU design should include water tap structure; adequate setbacks and bulk controls to ensure light, air and play space in yards; design compatibility with the neighborhood character; as well as adequate parking and stormwater management. Though the Comprehensive Plan establishes provisions for ADUs in the land use character types in Section 3.4. future implementation actions will be required to allow ADUs due to prevalence of established PUD development and associated homeowner association restrictions and also due to the lack of corresponding provisions in the municipal code to allow ADUs.

#### **Employment**

The 2013 Comprehensive Plan established a goal of improving jobs-housing balance by increasing the amount of employment within the city. The plan primarily relied upon the land use element to accomplish this goal: increasing the city's land area dedicated for office use from 2.2% to 5%, and increasing flex/light industrial land from 1.4% to 2.1% over the 2013 plan's 2035 horizon. Given the fluid nature of employment, housing and commuter patterns, the jobs-housing balance must be viewed in the context of the region, as businesses cannot succeed without sufficient housing opportunities for employees, and residents are participants in a regional economy that offers educational and employment opportunities across a broader geographic area. As identified in Chapter 6: Economic Resilience, concern for employee housing is a concern for businesses in Westminster.

Additionally, to plan for an effective employment base, transportation networks, utility systems, and the regulatory system that governs the type of land uses, building forms and availability of services and amenities are also important factors. In *Westminster Forward* discussions, stakeholders indicated that existing office designations do not sufficiently allow for the type of spaces that are desired by small start-up firms, which often drive innovation. Such firms turn to "flex" or light industrial type of spaces rather than typical office buildings. This is problematic due to the lack of available sites within the city that allow flex


and light industrial development. A secondary challenge is that, employers have also identified highly amenitized, transitaccessible settings as preferred locations. This reflects a change from the low-rise surface-parked office environments that have been common in the city for decades. The 2040 Comprehensive Plan, therefore, seeks to support changing employment trends that are anticipated to endure in future years.

#### **Retail Development**

The type, location, scale, and amount of Retail Commercial land is critical to the city's fiscal sustainability because sales tax is the largest source of municipal revenue, which is typical under Colorado law. The 2013 Comprehensive Plan anticipated a shrinking need for retail space, reducing the amount of land planned for retail commercial uses from 5% of the city's land area to 3.8%. For example, redevelopment of the former Westminster Mall site will result in less retail space at build out than the previous mall but create new options for employment, housing and entertainment. Other retail challenges have included the expansion of additional restaurant uses into retail centers, which has also challenged the water and sewer infrastructures. Some retail businesses have shifted more of their space to function for fulfillment of online and phone orders, as well as niche uses such as cafes within the greater store area. A finer grained approach to the city's remaining retail areas would improve infrastructure planning and provide better direction for those seeking to redevelop retail centers.

### VACANT LAND

There are currently 1,026 acres of vacant developable land in the city. The majority of vacant land is located adjacent to major corridors like US 36 and I-25, and present opportunities for the city to continue to diversify its land use mix and define its character through identification features along these heavily trafficked highways. The most substantial vacant parcels are located in the North I-25 and Church Ranch Focus Areas and the Westminster Heights and Westmoor Transition Areas. Chapter 2: Community Places provides information on the vision and development tools for these areas, as well as for recent significant large-scale developments that have occurred at Park 12 Hundred, Orchard Town Center, Downtown Westminster, Hyland Village, and Church Ranch. Annexation opportunities also exist within Westminster's Growth Management Area, located mainly to the south and west of the city and a few primarily residential enclaves in Jefferson and Adams Counties. The Growth Management Area encompasses 1,452 acres outside of Westminster's city limits, with 983 located in Jefferson County and the remainder in Adams County. Some of these areas are already within the Westminster water service area, while others are not and therefore the ability of to serve these areas must be balanced with distribution of water supply within the city. See Appendix A, Annexation Analysis, for additional discussion on future annexation.



Retail opportunities on Federal Blvd. near Historic Westminster

# 2.2 SUSTAINABLE DEVELOPMENT

The Comprehensive Plan supports an inclusive sustainable approach for future growth in the city. Sustainable development is more than environmental measures; rather, it more broadly covers development that meets the varied needs of the community without compromising the ability of future generations to meet their own needs. Policies that support and encourage sustainability are integrated throughout the Comprehensive Plan, as well as the Sustainability Plan. This section introduces the city's approach to sustainable development.

### **DEVELOPMENT PROCESS**

Westminster's development and Planned Unit Development (PUD) processes and their relationship to the Comprehensive Plan create a flexible approach to development that considers unique site or use characteristics. Since much of the city is zoned PUD, more specific uses are delineated as part of the approval process and must be consistent with the land use designation in the Comprehensive Plan. Specific Plan Districts (SPDs) are another mechanism to regulate land uses and development within Focus Areas, as identified in Chapter 2 of the 2040 Comprehensive Plan. This designation is used for areas of the city with a Specific Plan that have uniquely important development or redevelopment opportunities with citywide benefits.

Future opportunities for growth and revitalization of older areas generally include small infill development and redevelopment of existing properties. The PUD system works well for large sites, but smaller sites require a nimbler avenue to mitigate development risk and provide neighbors with a clearer expectation of applicable standards and the resulting form. Using the Comprehensive Plan with properly aligned zoning districts may reduce confusion in the development process and increase transparency for the public.

#### SITE AND LANDSCAPE DESIGN

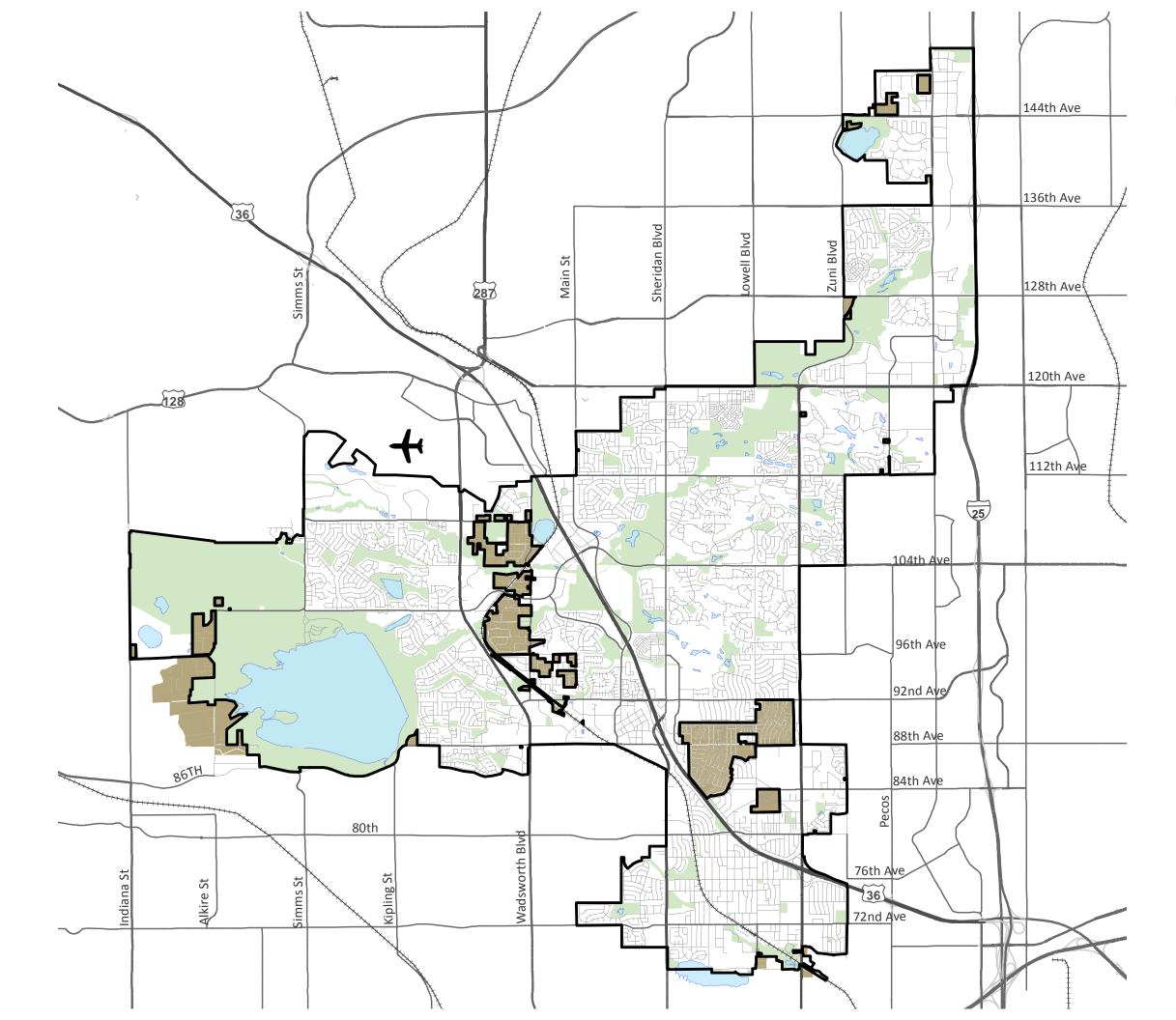
Sustainable site planning practices may mitigate human created impacts such as energy and water consumption, solid waste production, stormwater runoff, and travel habits. Many of the city's existing regulations and open space and stormwater management practices reflect the city's philosophy toward sustainable growth and site design. Through the city's landscape and stormwater management regulations, developments are encouraged to design sites to reduce water consumption and increase on-site mitigation of stormwater. Regulations encourage green infrastructure such as rain gardens to increase on-site infiltration. The city's landscape regulations also encourage use of native planting that reduces the need for irrigation. Strategies to increase the urban tree canopy further work to mitigate impacts of urban heat island, improve air quality through carbon

# LOW IMPACT DEVELOPMENT / GREEN INFRASTRUCTURE

Low impact development (LID), also commonly referred to as "green stormwater infrastructure" is an approach to surface water runoff management that protects, restores, or mimics the natural water cycle.

#### LEED (LEADERSHIP IN ENERGY AND ENVIRONMENTAL DESIGN)

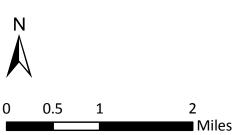
"LEED" is a rating system that integrates the principles of smart growth, urbanism, and green building into a national system for neighborhood design. LEED certification provides independent, thirdparty verification that a development's location and design meet accepted high levels of environmentally responsible, sustainable development.



### Map 2-1. Growth Management Area

# Legend

- Potential Future Annexation Areas
- —— Highway
- —— Major roads
- \_\_\_\_\_ Local roads
- Hailroad
  - Water
  - Parks and Open Space
  - Westminster



# PAGE INTENDED TO BE BLANK.



sequestration, and further reduce the need for stormwater management infrastructure.

Sustainable development also supports the **Healthy Places** guiding principle with several considerations. Thoughtful placement of and access to parks and open spaces, trail connections, and both passive and active recreation ensures equity in fitness opportunities. Promoting year-around healthy food outlets throughout the city supports nutrition and resilience when grocers stock is depleted during a hazard event. Compact or clustered development provides opportunities to preserve open space lands and natural features, and connections to the city's robust trail system provides opportunities for ease of mobility.

The location of buildings, mix of land uses, and intensity of development also have an impact on sustainability. Building orientation that maximizes internal access to daylight and minimizes exposure to intense sun can have an impact on a project's energy consumption. Use of on-site alternative energy production like solar panels can also reduce a project's impact on the environment. At the development and citywide scale, site design measures that can contribute to sustainable growth include location of higher-intensity development close to transit stations and mixed-use neighborhood centers that reduce the need for vehicle travel. The Plan emphasizes pedestrian connectivity and access to transit as key elements of mixed-use activity centers, neighborhood design and employment centers.

### **BUILDING DESIGN**

Sustainable building design is also encouraged for all types of development through the city's development codes, construction standards and historic preservation efforts. Green building design impacts all aspects of the built form—from the exterior materials of a building to the internal mechanical systems. The city encourages high quality, durable building materials, highefficiency water fixtures, and efficient building systems for all development. Where possible, developments are encouraged to achieve a LEED (Leadership in Energy & Environmental Design) rating or similar third-party rating to maximize the exterior and interior building quality, which is especially important for employment uses, where people spend a significant amount of time. Further future generations benefit from construction that is well designed for energy efficiency and construction techniques that resist damage by moisture, wind and/or fire.

In consideration of the high percentage of the Westminster population with disabilities and the need to provide housing opportunities for seniors wishing to age in place, site and building design should use Universal Design principles to promote access, to the greatest extent feasible, for all people regardless of age, size, ability, or disability. This supports the requirements of the Americans with Disabilities Act (ADA), but also this Plan's **Thriving City** and **Healthy Places** guiding principles.

#### LEED-ND

"LEED" stands for Leadership in Energy and Environmental Design, is a United Statesbased rating system that integrates the principles of smart growth, urbanism, and green building into neighborhood design ("ND"). LEED-ND recognizes developments that protect and enhance the overall health, natural environment, and quality of life. The rating system encourages best practices by:

- Promoting the location and design of neighborhoods that reduce vehicle miles travelled (VMT)
- Creating developments where jobs and services are accessible by foot or public transit
- Promoting an array of green building and green infrastructure practices, particularly for more efficient energy and water use
- Protecting and conserving environmental features through the maintenance of natural areas and "smart location" choices

#### UNIVERSAL DESIGN

The United States Access Board defines Universal Design as "the design of products and environments to be usable by all people, to the greatest extent possible, without the need for adaptation or specialized design."


#### ROCKY MOUNTAIN METROPOLITAN AIRPORT AND AIRPORT ZONES

The Airports Environs Land Use Plan establishes quidance on compatible development around Rocky Mountain Metropolitan Airport. The Airport Influence Area is that property within the environs of the Airport, where particular land uses either are influenced by or will influence the operation of the airport, in either a positive or negative manner. This area considers Runway Protection Zones, Approach Zones, Traffic Pattern Areas, and Airport noise contours down to 65 Day/Night Level (DNL) and then establishes a buffer around those features that extends to prominent geographic features and roads.

### LOCATION COMPATIBILITY

Significant portions of the western side of the city are in proximity to the Rocky Mountain Metropolitan Airport. To promote compatibility with aviation activity, additional design considerations may be required on new development such as increased noise attenuation through insulation and triple-paned windows. Additional site and design requirements may also include limitations on lighting and other design features that cause glare such as solar panels, and chimney or exhaust features that may impact airport operations. Special care should be taken for establishment of any additional residential development within close proximity of the Airport.

# 3.0 TRANSPORTATION, MOBILITY, AND CONNECTIONS



# **OVERVIEW**

The quality and experience of how people travel within and in and out of the city is one of the most significant factors in planning for the future and associated transportation and mobility needs. Streets play multiple roles—as major thoroughfares that handle significant motor vehicle travel through the city, as bicycle routes for commuters to employment or transit routes, or as recreation facilities for pedestrians or bicyclists. Land use patterns throughout the Denver Metro Region have largely resulted in car-dependent communities, but recent and long-term investments in transit and multimodal infrastructure indicate that land use patterns, demographics, and travel preferences are changing.

Transportation improvement revenue sources such as the gas tax rate have not increased in over 25 years. This challenges all levels of government to maintain existing infrastructure assets in a safe condition, and slows the expansion of the multimodal system, resulting in the inability to meet the mobility needs of the region. Cities in the Denver-metro area, including Westminster, focus on improving the multimodal transportation network, to ensure people can travel within Westminster and access regional transportation corridors, activity centers, and employment centers easily by car, transit, biking, walking, or rolling.

# 3.1 TRANSPORTATION TRENDS

# **TRANSPORTATION TO WORK**

On a typical workday, approximately 79% of Westminster residents who work drive alone to their employment; 9% carpool and 4% take transit. Approximately 1% walk, less than 1% bike, and 6% work from home, as shown in Figure 1. As illustrated in Figure 2, nearly 38,000 residents of other communities in the Metro Region commute into Westminster for employment, while nearly 50,000 Westminster residents leave for employment in other communities such as Boulder and Downtown Denver. Over 5,900 people both live and work in Westminster. In addition to the inflow and outflow of Westminster residents and employees, there are also many commuters who travel through Westminster everyday along many of Westminster's major corridors.

# ZERO-VEHICLE HOUSEHOLDS

In 2017, approximately 2% of Westminster residents did not have access to a vehicle. These households either cannot afford a vehicle, choose to not have a vehicle, or have a disability preventing them from driving a vehicle. These residents rely on others to carpool or depend on other modes of transportation for daily trips and errands.

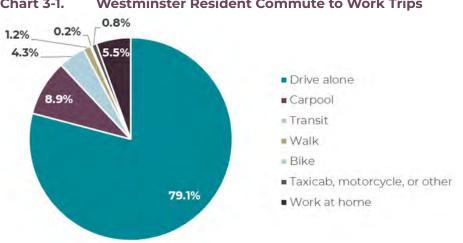
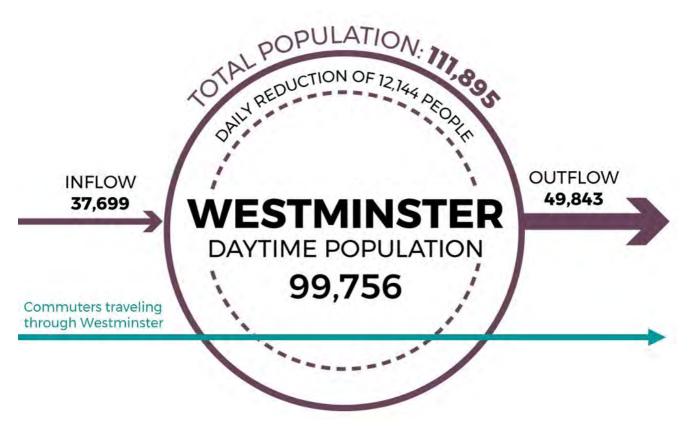


Chart 3-1. Westminster Resident Commute to Work Trips

Source: 2013-2017 American Community Survey 5-Year Estimates

#### Figure 3-1. **Daily Population Change in Westminster**



Source: United States Census Bureau, American Community Survey, 2017 5-Year Estimates, Longitudinal-Employer Household Dynamics Program



## TRAVEL TIME

As correlated with population and employment growth, traffic and congestion continue to increase in the Denver Metro Region, including in Westminster. Average travel times to work increased from 25.4 to 27.1 minutes between 2010 and 2017, a 7% percent increase.

# **3.2 WESTMINSTER'S STREET NETWORK**

Streets generally provide two important functions: access and mobility. Street are generally designed for existing or planned land uses, to provide a level of continuity, transportation modes served, and proximity and connections to other facilities. Westminster's streets are classified as local, collector, minor arterial, major arterial, and highway. The street network in Westminster has been historically designed to prioritize the efficient movement of the number of vehicles, not the number of people. See Figure 4-3 on following page. To evaluate the existing and future street conditions and operations, current and forecasted traffic counts and volumes as well as crash data along Westminster's streets are further evaluated in the TMP.

# 3.3 BICYCLE & PEDESTRIAN CONNECTIVITY & SAFETY

As Westminster's population increases and growth continues, provision of safe, accessible, and connected transportation options including biking and walking are increasingly more important, particularly to connect to transit stations, employment, education, services, recreational amenities, and local neighborhood centers. Westminster's bicycle and pedestrian networks are part of the overall structure of the city and the region, which includes a significant network of shared-use bicycle and pedestrian trail facilities integrated into parks, open space, and urban development.

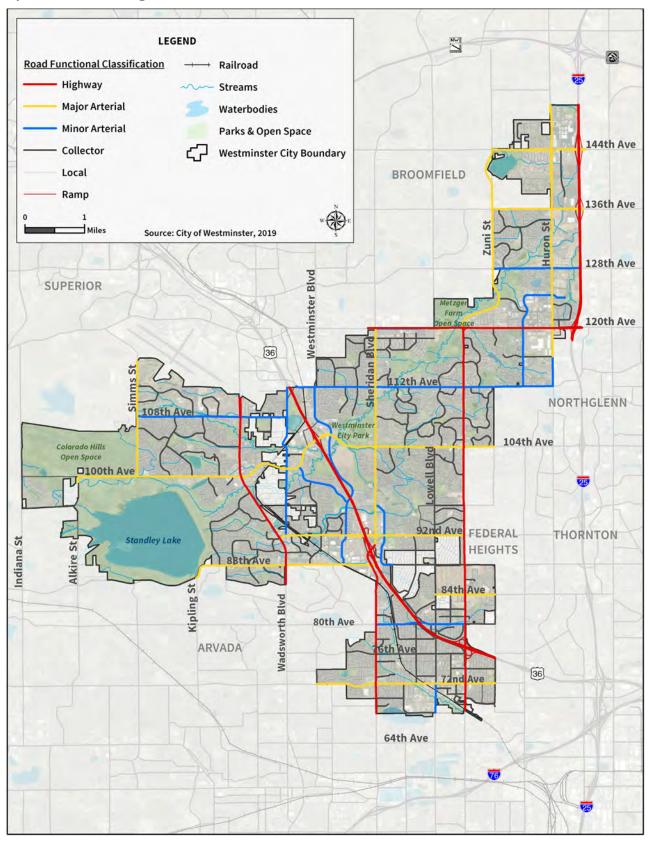
# WALK, BIKE, AND TRANSIT SCORES

A nationally-used metric called Walk Score® is used to measure how easy it is to get around a community by walking. Communities are scored from 0 to 100; the higher the score, the easier it is to get around a community on foot. While these scores give some indication of the ease of travel on foot based on proximity to amenities and destinations such as businesses, parks, theaters, and schools, the score does not consider level of comfort and overall experience of the user such as sidewalk connections and

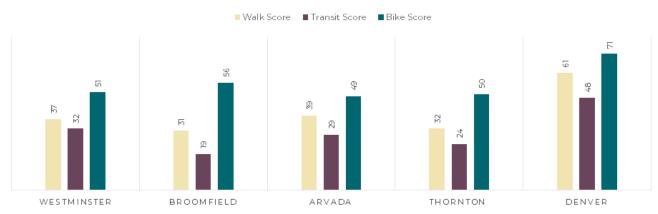






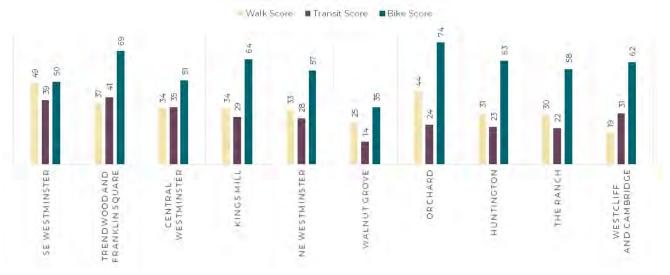


street type. Similarly, the Bike Score and Transit Score indicate the ease a traveler can bike around a community or take transit. Westminster has a Walk Score of 37, a Bike Score of 51 and a Transit Score of 32. Figure 3 and Figure 4 show Westminster's walkability, bikeability, and transit access scores relative to other local municipalities and for the neighborhoods within Westminster. Data is available via the Walkscore.com website. Westminster's scores are about equal or exceed neighboring communities except for Denver.





Source: https://www.walkscore.com/ October 2019



#### Chart 3-3. Walk, Transit, and Bike Scores in Westminster Neighborhoods

Source: https://www.walkscore.com/ October 2019

# - Sto

# SIDEWALKS

Approximately 92% of collector and arterial streets in Westminster have sidewalks. While sidewalks exist along the majority of streets, many do not meet current standards (e.g., missing accessible curb ramps at street crossings or narrow widths) and vary in condition. As new development occurs, safe and accessible pedestrian connections including sidewalks and crosswalks will be emphasized in areas with access to transit, parks or open space facilities, neighborhood services, and major activity centers. Improvements to existing facilities will be pursued as funding is available and development occurs.

# **ON-STREET BICYCLE FACILITIES**

Westminster has implemented and continues to expand a network of on-street bicycle facilities throughout the city, including those identified in the TMP and the former 2030 Westminster Bicycle Master Plan. Today, Westminster's bicycle network includes approximately 40 miles of on-street bicycle facilities (bike lanes, buffered bike lanes, and shared lanes).

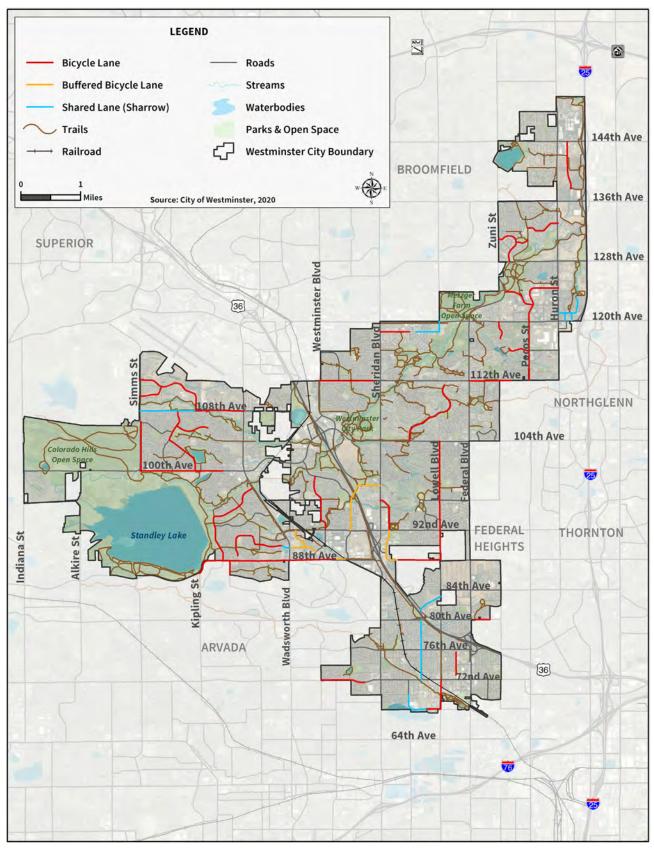
To attract bicycle riders of a wide range of ages and abilities, a bicycle network needs to include low-stress, high-comfort facilities that limits the interaction with motor vehicles on streets. Many of Westminster's collector streets are comfortable for bicycling today, but where lower-stress facilities are intersected by a grid of arterials with high speeds and/or volumes, the comfort of bicycling conditions decrease without the presence of separated facilities. Many streets in Westminster present opportunities for bolstering the low-stress network with a focus on intersection improvements to enhance connectivity.

### TRAIL NETWORK

Westminster's transportation network includes an extensive trail system comprised of shared use trails both on and off-street that are used for both passive and active recreation use, as well as for commuting to employment areas. Within Westminster, 50 individual trails connect 150 miles of multi use trails. Within the trail system, five regional trails have been established along ditches and canals preserved as wildlife corridors. Connectivity along the pedestrian and bicycle network is facilitated by 40 underpasses that reduce the need to cross major arterial roadways at grade. In some locations, wide sidewalks and landscaped areas provide space between trail users and vehicular traffic. Over the past 20 years, the city has made infrastructure investments and put requirements in place to create a safe, pleasant environment for trail users. With new development, the Trail Master Plan component of the Open Space Stewardship Plan is consulted to ensure connectivity to existing and planned trails. More details about the trail network are available on the city website, in the Parks, Recreation & Libraries Plan and the Open Space Stewardship Plan.









# 3.4 TRANSIT

The Denver Regional Transportation District (RTD) provides bus and rail transit service in the eight-county Denver Metro Region, including Westminster. In addition to the existing local service, several major regional transit improvements have been implemented in Westminster over the past five years including the Flatiron Flyer Bus Rapid Transit (BRT) and B-Line Commuter Rail. With local bus service, Westminster is connected internally, to major destinations and other communities in the Denver Metro Region.

# **BUS SERVICE**

Transit service along streets and major highways in Westminster is provided by RTD. RTD runs 21 bus routes serving many neighborhoods and four Park-n-Rides in Westminster. There are over 300 bus stops in Westminster with different types of passenger amenities including shelters, benches, and garbage receptacles. Bus service in Westminster includes both express routes (along US 36 and I-25) and local and regional routes. Many of the regional routes connect Westminster with Denver and Boulder and other surrounding communities.

The Flatiron Flyer, a Bus Rapid Transit (BRT) service, opened in 2016 providing service between Denver, Westminster, Broomfield, Louisville, Superior, and Boulder along US 36. Two Flatiron Flyer stations serve Westminster: US 36 & Church Ranch, and US 36 & Sheridan. The Flatiron Flyer became one of the strongest routes in the RTD system, with steady ridership growth from its start of service in 2016. The COVID-19 pandemic changed bus travel patterns and the delivery of service dramatically. RTD is gradually returning service to pre-pandemic levels and continues to monitor ridership.

### FLEXRIDE

RTD also provides FlexRide services in the Westmoor area and between 144th Avenue and the Wagon Road Park-n-Ride. This service is open to the general public and provides reservationbased shared ride curb to curb bus service between transit stations, Park-n-Rides, and destinations such as shopping centers, businesses, and schools.

# ACCESS-A-RIDE AND HUMAN SERVICES

In addition to the local and regional bus service, RTD provides Access-a-Ride services for people with disabilities. Programs in Jefferson and Adams Counties also provide transportation services for older adults and people with disabilities for trips such as to medical appointments or grocery shopping.



Flatiron Flyer Bus



Bus Shelter and Bench at Bus Stop



### **COMMUTER RAIL**

The B-Line commuter rail line transports riders between Westminster Station to Union Station in Denver, providing access to major employers, services, and other key destinations. At Union Station, the B-Line connects to C, E, G and W rail lines, the A-Line to the Denver International Airport, as well as local and regional bus routes. The B-Line provides a reliable and competitive travel of less than 15 minutes between Westminster and Denver.

#### **Transit Facilities and Passenger Amenities**

Westminster Station is an important regional mobility and economic development hub. Westminster Station is located in Historic Westminster and offers over 600 parking spaces, 20 bike lockers, and electric vehicle charging stations. The city continues to work collaboratively with RTD to complete the B-Line as proposed in the 2004 RTD FasTracks Plan, following the alignment of the BNSF Rail tracks to Broomfield, Boulder, and Longmont. Stations are planned for Downtown Westminster and near the Walnut Creek retail center. Station access and multimodal connections are provided in conjunction with new development.

In addition to Westminster Station, Table 4-1 identifies the amenities at the US 36 & Church Ranch Station, US 36 & Sheridan Station, and Wagon Road Park-n-Ride.

Passengers Boarding a RTD B-line Train at Westminster Station

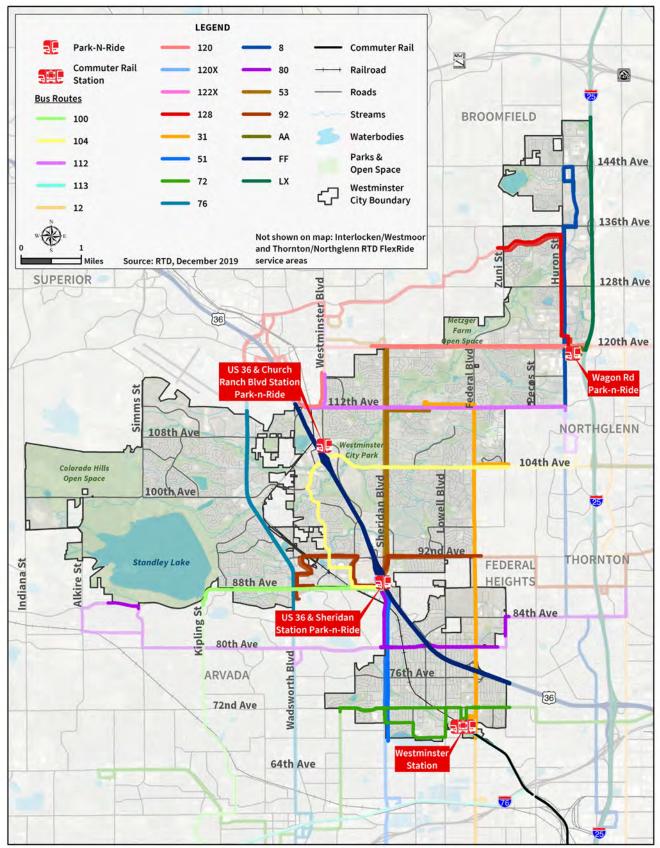
Amenities	US 36 & Church Ranch Blvd.	US 36 & Sheridan Station	Westminster Station	Wagon Road Park-n-Ride
Parking Spaces	396	1,310	600	1,540
Parking Utilization	21%	76%	77%	95%
Bike Racks	6	31	18	10
Bike Lockers	6	21	_	20

#### Table 3-1. Transit Amenities at Stations and Park-n-Rides in Westminster

Source: RTD, https://www.rtd-denver.com/app/facilities, April 2020









Westminster Station Parking



A sign for the Casual Carpool Program along US 36

# **3.5 PARKING**

Different parking options are available throughout Westminster including on-street parking and private and public off-street parking (garages and open lots). The city manages 600 on-street parking spaces and over 1,900 off-street spaces including the Downtown Westminster area and Westminster Station TOD area. The city also manages a Residential Parking Permit Program for several areas near high schools that experience increased parking demand.

# **3.6 TRANSPORTATION DEMAND MANAGEMENT**

Transportation Demand Management (TDM) refers to strategies, policies and programs that help people use the transportation system more efficiently, while reducing traffic congestion, vehicle emissions, and fuel consumption. By providing other transportation options and amenities, TDM can encourage the use of modes of transportation other than single-occupant vehicles. TDM uses both incentive and disincentive-based strategies to shift travel habits. For example, an employer sponsored transit pass program can motivate people to ride transit and a managed parking program can help people think about the full cost of a personal vehicle. TDM efforts are supported by two Transportation Demand Management Associations (TMAs); Smart Commute Metro North and Commuting Solutions as well as DRCOG. TDM efforts are underway in Westminster and the region, the city will continue to expand the internal and external TDM programs, with quidance identified in the TMP.

# **3.7 EMERGING TECHNOLOGIES**

New transportation technologies are advancing quickly, with technological innovations in vehicles, the transportation network, and interactions between the two. Some advanced technologies are already seeing widespread implementation to improve safety and traffic flow in the Denver Metro Region. Although the specific forms and timing of emerging transportation technologies will vary and cannot be predicted with certainty, innovations with the potential to dramatically influence transportation are certainly on the horizon. It is important for jurisdictions to evaluate how technologies best serve their community as well as prepare for emerging transportation provides an overview of examples of emerging transportation technologies. The TMP will discuss these technologies further and identify strategies in which to evaluate and prepare for transportation technologies.


### **MOBILITY AS A SERVICE**

New trends in transportation are helping to increase mobility options and creating a shift in reliance on personal vehicles. Mobility as a service has grown as easy-to-schedule trips through services such as ride-sourcing services (e.g., Uber, Lyft, taxi), bike share, car share, transit, and carpooling, have increased in popularity. The ride-sourcing industry has especially grown rapidly in the past decade and is anticipated to continue to advance and play an increasingly larger role in mobility in the future. The city has limited curbside management policies to prioritize the curbside access and use for multiple modes of transportation. Because of the variation in level of access, costs, and right-ofway requirements for mobility technologies, the city will evaluate this further during the development of the TMP and through individual review of development proposals

# MICROMOBILITY

Micromobility, also sometimes referred to as docked or dockless mobility, refers to a range of small, lightweight vehicles operated by humans at speeds below 15 MPH, generally powered by small batteries and can include bikes, e-bikes, and e-scooters. They can be shared or owned privately. The US market has been dominated by independent operators deploying and servicing a shared-use fleet.

This new mobility service can benefit the community by offering another transportation option; however, it must be strategically and safely managed. Designating, managing or sharing the public right-of-way is important, and especially challenging when space is limited and conflicts with pedestrians or motor vehicles are present. Past generation shared bikes/scooters required "docking" stations for locking, recharging, and redistribution. GPS and other



Micromobility Bike Share

technologies have removed the need for vehicles to be grounded at specific locations. Micromobility devices can be docked or undocked.

Beyond the immediate need to address safety issues with motorized bikes and e-scooters, cities should look at micromobility as an opportunity to build a robust and regionally coordinated governance and policy framework that can accommodate existing and future mobility options. Through the development of the TMP, the city will begin to evaluate how micromobility can be potentially effectively and safely integrated into Westminster's multimodal network and land uses, including identification of resources and policies required to manage micromobility.

Micromobility can play a key role in first and final mile solutions to transit and in short-trip making and contribute to a reduction of greenhouse gases.

### **ELECTRIC VEHICLE CHARGING STATIONS**

Alternative fuel vehicles, including electric vehicles, are becoming more common due to US Environmental Protection Agency (EPA) provisions designed to reduce US dependence on petroleum by accelerating the introduction of alternative fuel vehicles. In 2019, Colorado Governor Jared Polis signed an executive order to support Colorado's transition to zero emission vehicles.

To support and incentivize electric vehicle adoption, Westminster continues to seek resources and evaluate expansion of the implementation of electric vehicle charging stations throughout the city. To date, the city has received a number of grants to install charging stations throughout Westminster including in the Westminster Station Parking Garage, City Hall, Downtown Westminster Parking Garage, and the Municipal Service Center. The role of private development in providing charging facilities especially in multifamily or mixed-use communities is paramount to consumers' confidence.



Electric Vehicle Charging Stations







# 4.1 PARKS & RECREATION

### **EMBRACING THE OUTDOORS**

Parks, recreation, and open space are vital elements of Westminster's high quality of life. They provide physical relief to urbanization, opportunities for leisure and activity, and preservation of environmentally valuable habitats and landscapes. The city and its residents take pride in the quality and extent of parks, community facilities, and open space that comprise the city's physical landscape. Westminster's Parks, Recreation, and Libraries Department is a three-time winner of the prestigious National Recreation and Parks Association Gold Medal Award for Excellence in Park and Recreation Management. The Parks, Recreation and Libraries' mission statement is, "Together we create exceptional opportunities for a vibrant community with a commitment to nature, wellness and literacy."

Over the past 50 years, the city has acquired or built seven award-winning recreation facilities, over 50 parks including the 205-acre city Park, two championship golf courses, an extensive 150-mile trail system and 3,100 acres of open space throughout the community. As of 2019, this system of parks, recreation and open space occupies approximately 38% of the city's land area. This is significantly higher than the neighboring communities of Arvada and Thornton at 21% and 11% respectively, and similar to Broomfield at 34%.

As a result, most residents can easily access the city's network of trails, parks and open spaces within a ten-minute, or half-mile walk. In fact, the 14-mile Big Dry Creek Trail, one of the most popular trails in the system, is used by an estimated 100,000 people annually and is a designated National Recreation Trail. In 2019, the recreation division offered 350 programs and classes with an estimated 192,250 program participants. Approximately, 1,156,154 attendees visited the recreation centers.

As the city approaches buildout, there will be fewer opportunities to physically expand the park and open space network. Acquisitions for new parks, open space and facilities will strategically focus on areas identified as underserved by existing facilities as well as opportunities to expand connections to existing parks and open space. Park and recreation planning will emphasize optimizing the use of the city's existing parks, recreation facilities and open spaces. Planning will be focused on improving access, maintaining and improving existing facilities, and enhancing recreation opportunities in the city. Additionally, the city will identify opportunities for providing high quality, well-designed parks and plazas to serve new residents in higher-intensity, mixed-use urban environments like Downtown Westminster and the Westminster Station Area.

Parks and recreation facilities provide opportunities for leisure, informal sports and gathering as well as formal recreation, sports

Cotton Creek Park

activities and programs. Well-designed park spaces can contribute significantly to a city's identity and sense of place. However, these spaces must be accessible, safe and well-maintained, and must meet the needs of the city's changing demographics, activity trends and expectations for quality programming. As Westminster shifts its focus from expansion to maintenance of the city's parks, recreation facilities and open space, these elements of design and function will be increasingly more significant.

### PARKS AND RECREATION

The city currently maintains and operates 58 neighborhood, community and citywide parks, ranging in size from 0.7 to 2,327 acres and comprising 3,179 acres in total. The city also owns 22 acres of undeveloped parkland. In addition to the city's neighborhood and community parks, the city operates the 2,327-acre Standley Lake Regional Park and multiple recreation and sports facilities. Parks and community facilities are classified based on size, function and characteristics. Aside from the Standley Lake Regional Park, located at the western edge of the city, the majority of park space in the city is classified as neighborhood and community parks. These parks are an integral part of the city's high quality of life and are utilized by approximately 75% of Westminster residents on a daily basis.

While the parks offer ample recreation opportunities through both city programs and personal activities such as walking, running, cycling, fishing, and hiking, the parks are public spaces and accommodate a variety of other cultural and educational activities and events.

Residents have the ability to rent park pavilions throughout the city, as well as take advantage of water activities at Standley Lake. Other programmed events and activities available at the parks include educational nature hikes, workshops, and annual festivals and events hosted at city parks.

The city's parks and recreation system is augmented by the Hyland Hills Park and Recreation District, established in 1955. The District serves nearly 110,000 residents in a 24 square mile area located in Adams County including large areas of Westminster and adjacent municipalities with 27 parks, 29 sports fields, 3 community centers, 15 tennis courts, 3 outdoor swimming pools, a disc golf course, a skate park and batting cages at the Sports Complex. Noteworthy District facilities within Westminster include:

- The nationally acclaimed Greg Mastriona Golf Courses at Hyland Hills
- The Ice Centre at the Promenade as a joint endeavor with the City of Westminster
- Adventure Golf and Raceway
- The Donald E. VanArsdale Gymnastics Center
- The MAC, a center for active adult lifestyles jointly owned with the City of Westminster.



Water Recreation

Health and wellness is further promoted by the District through a variety of sports and recreational programs, before and after school programs, vacation camps, swimming lessons, sports leagues, preschool and other programs at low or minimal cost or residents.

#### **Park Needs and Improvements**

2020 Community Survey reinforced the importance of providing parks and recreational opportunities to Westminster residents. Consistent with past years, 93% of residents felt beautiful parks/ open spaces describes their image of the City of Westminster and selected parks and recreation related services to be among the most highly rated for quality. This includes recreation programs (85% very good or good), parks maintenance (81%), recreation facilities (85%), and trails (85%).

The city identifies sites for potential new parks as part of new and infill development. As a function of the city's geography and annexation history, areas south of 92nd Avenue have less access to parks as compared to north of 92nd Avenue. Provision of welldesigned and strategically located park and civic spaces is a specific focus for the Downtown Westminster and Westminster Station areas and significant park spaces should be included in future planning in the Westminster Heights area. Additional new parks and improvements to existing facilities are outlined in the Parks and Recreation Master Plan. Recent projects have incorporated sustainable design features including native plants, permeable pavement, and a green roof and other green infrastructure. Use of reclaimed water to serve the public realm is a priority for the city and several park areas have been retrofitted with turf reduction and in other locations smart irrigation controllers to analyze and reduce water use.



Maintenance of Ballfield

# 4.2 OPEN SPACE & TRAILS

Westminster's extensive open space system is a key element of its unique setting and identity as a Front Range community. The city has made preservation and protection of natural environments and habitats a priority, integrating their conservation into the physical development of the city. As a result, Westminster's visual landscape is rich with a variety of open spaces, trails, preserved historic sites, and scenic vistas.

The city's prior open space acquisitions were augmented with authorization for an open space sales tax in 1985 to purchase land for preservation and natural habitat protection, with the goal of preserving 15% of the city's overall land area. Westminster was the second city in Colorado to enact a sales tax for an open space acquisition program (after Boulder). Since then, Westminster has preserved over 3,100 acres throughout the city and has accomplished the goal of preserving 15% of the city's land area. This accomplishment demonstrates the city's commitment to preservation, conservation and resource sustainability. With the acquisition goal met, a transition is now underway to focus on stewardship of open space to ensure this resource will be preserved and maintained into the future. Strategic acquisitions will continue to expand the trail network, preserve areas with important habitat and flood control, as well as ensure all neighborhoods have access to nature and open space.

### OPEN SPACE AND TRAILS NEEDS AND IMPROVEMENTS

The purpose of open space is to preserve publicly-owned areas for passive recreational use and protection of natural wildlife habitat. Open space areas can be found throughout the city, but are concentrated in the city's western area near Standley Lake and along drainage ways and irrigation ditches that cross the community, including Walnut Creek, Big Dry Creek, the Farmers' High Line Canal and Little Dry Creek. Open space properties are publicly owned lands purchased with the open space sales tax, public land dedications, donations, grants and general funds. Open space does not include undeveloped private property.

Open space provides for protection of sensitive habitat areas and wildlife movement corridors, view corridors and preservation of open and rural landscapes. Additionally, the city's open space system provides recreation opportunities such as hiking, biking, fishing, horseback riding and nature study. Many of the city's open spaces are linear connections that follow major creek corridors or serve as buffers between developments. These linear connections allow for an extensive network of trails that play a vital role in the city, linking neighborhoods, parks, schools and employment areas to a citywide and regional trail system. In all, Westminster currently has over 150 miles of trails. The Big Dry Creek Trail is the most heavily utilized of Westminster's off-road trail system. The trail meanders nearly 12 miles, within Westminster, from Standley



Photo Credit: Ed Neville

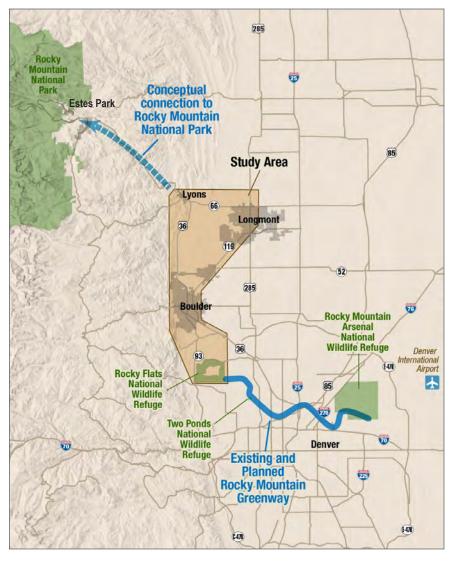


Little Dry Creek Trail at Westminster Station

Lake Regional Park to Interstate 25 and beyond into Thornton. Big Dry Creek Trail crosses under most streets through underpasses, which are being beautified by local artists with a series of murals. The US 36 Bikeway was also completed, connecting Denver to Boulder via the Little Dry Creek Trail, through Historic Westminster and then from 80th Avenue the trail extends 18 miles to the Table Mesa Park-n-Ride in Boulder on a dedicated 12-foot-wide concrete trail.

The city's open space and trail systems also connect to the larger regional system, particularly to the west of the city where vast areas of open space are preserved in the City of Boulder, Boulder County, and Jefferson County, while also connecting to the east to trails in Thornton, Adams County and ultimately to the Rocky Mountain National Wildlife Refuge. Westminster's open spaces are a major asset for the community, providing trails, wide open spaces for recreation and passive use as well as habitat for wildlife.

Figure 4-1. Rocky Mountain Greenway Trail Map



In 2014, the city completed the Open Space Stewardship Plan. This plan identifies priorities for land acquisition and open space management. Future acquisitions will be strategic and focused on protecting viewsheds, preserving unique natural areas and purchasing properties that will improve trail access throughout the city. Enhancement of the city's open spaces will also be pursued including trail improvements and addition of educational areas in order to attract greater use of the system. However, maintenance and operations of the city's existing open space system will be critical, particularly as use of open space and trail facilities will only increase with Westminster's projected residential and employment population growth.

The Trails Master Plan identifies trails and connection points along the main trail corridors of Walnut Creek, Big Dry Creek, the Farmers' High Line Canal and Little Dry Creek. This plan was last updated in 2014 and provides a basis for trail connections in both open space and new development in the city. Almost 60 miles of new trail are proposed as part of this plan. These new trail alignments include improvements to the Little Dry Creek Trail and other connections to facilitate the completion of the first phase of the Rocky Mountain Greenway Trail, which mostly follows the Little Dry Creek Trail alignment in Arvada and Westminster. Improvements to the open space and trails system are outlined in these master plans.

Westminster residents patronize the trail system extensively with over 1,100,000 trail users in 2019. During the 2020 COVID-19 pandemic particular trail sections experienced exponential increases in trail usage, which is further testament to the community's desire for healthy living.



Farmer's High Line Canal Trail

Trail	Total Count of Users	
Big Dry Creek Trail	91,298	
Farmer's High Line Canal Trail	23,982	
(Floating Count)	92,290	
Little Dry Creek Trail	70, 115	
Standley Lake North – Greenway	62,617	
Standley Lake South – Greenway	49,123	
Walnut Creek	15,727	
Greenway	137,750	
Westminster Hills Dog Park Car Counter	831,268	
Total:	1,374,170	

#### Table 4-1.Westminster 2019 Trail Usage



Lifeguard at Swimming Pool

# 4.3 HEALTHY LIVING

Jefferson County Public Health and Tri-County Health are the local public health agencies however the City of Westminster provides avenues to increase awareness of and access to healthy lifestyle options, including recreation opportunities and healthy foods. At the forefront of wellness programming is the Parks, Recreation, and Libraries Department whose mission for delivering exceptional services focuses on nature, wellness, and literacy.

#### **Wellness Programs**

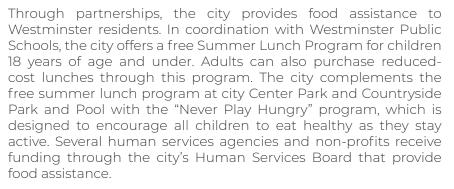
A major element of the parks and recreation system is the programming of healthy living activities for youth, adults, and families. In 2019 the city's recreation programs had over 190,000 participants and recreation facilities recorded an attendance of over 1,100,000 persons. Key program areas include wellness, outdoor, educational enrichment, swimming, and sports. The city offers extensive and diverse programming and activities for the enjoyment of its parks by residents throughout the year. Westminster's Parks, Recreation, and Libraries Activity Guide is an important resource to engage and involve residents in these activities and offerings, and serves as the most utilized source of information about city programs and services by residents related to these amenities.

#### **Food Access**

In consideration of geographic areas of the community with limited food access, the Comprehensive Plan identifies goals and policies to support access to healthy food and support services. Coloradans have experienced temporary food shortages during major snow events, however the COVID-19 pandemic further brought awareness of populations with food insecurity, limitations of the food distribution system, and the need to plan for a resilient, year-round food supply.



Growing Home



While the city does not determine which food retailers locate within the community, land use policies can direct placement of healthy food outlets and limit retailers whose offerings a predominated by inexpensive processed foods that undercuts the viability of other food retailers and lowers the quality of offerings. The Westminster Sustainability Plan includes an action to inventory food retailers, markets and food banks to determine food desert and food swamp areas in Westminster through a citywide mapping analysis of walksheds and other barriers to food access.

The City of Westminster currently has five community gardens, three located within Historic Westminster, one located on the west side of the city and one located in the northern area of the city. A successful community garden depends on several factors: a neighborhood with sufficient density to access the garden and with limited private yard areas for growing, visibility and safety, water availability, parking, walkability, ease of implementation – such as grade, and a location that is unserved by other gardens. The Comprehensive Plan and Westminster Municipal Code provide avenues to further promote access to healthy food by promoting opportunities for year-round urban agriculture such as greenhouses and residential food sales and ensuring new development provides sufficient area for creation of on-site growing.



Westminster Community Garden



Community Garden



Vegetables Grown in Garden



# 4.4 CULTURE & ARTS

## ARTS AND CULTURE

Arts and culture play a critical role in communities. They stimulate the economy, spur innovation, and beautify cities. Research increasingly points to the role of arts and culture in achieving social priorities—improving quality of life, increasing connections, ensuring wellness, and educating and enlightening citizens. Public art plays an important role in relating the character of the city, and in creating opportunity for residents and visitors to participate and share in its development. Westminster boasts a variety of programs and opportunities for residents to connect with and grow the art and culture throughout Westminster, including the public art program, Adventure Pass, and Historic Westminster Art District. The city recently completed an Arts & Culture Master Plan to outline a long-term vision and recommendations for achieving that vision. It prioritizes leveraging resources, partnerships and activities to ensure the work is sustainable and fits within other community and city goals. The Arts & Culture Plan further draws connections between citywide goals for livability, accessibility, community identity and growth with strategies to embed arts and culture into city activities,

Many residents also enjoy regional facilities such as the Arvada Center for the Arts and Humanities, cultural programs hosted by the University of Colorado at Boulder and a multitude of museums, cultural events and performing arts in Denver.

#### Art Enrichment

The Parks, Recreation, and Libraries Department hosts a number of art programs for both adults and children to complement recreational programming. These offerings include painting, needle felting, mixed media, glass etching, and recently updated pottery studio. Art events such as the annual Chili Bowl Luncheon and Holiday Pottery Sales further spread art enrichment opportunities to the greater community.

#### **Public Art**

The City of Westminster's Public Art Program represents the evolution of public and private investment, consistently high development standards, and the continual establishment of partnerships between the city and the development community enhancing the overall experience of the built environment in Westminster. More than 170 art installations contribute to the overall program and punctuate spaces ranging from city Hall and other city facilities to commercial centers throughout Westminster. The intent of the program is not to simply embellish architecture, but to integrate art into the fabric of the overall community. Public spaces, including parks, fire stations, libraries and City Hall, are commonly recognized as locations for public art, based on public ownership and accessibility. Funds from the city's hotel/motel tax-funded Community Enhancement Fund have been used for many of these installations. Other methods that the city has used to acquire art have been through grant funds received from the Denver metro area Scientific and Cultural Facilities District.

Public art can also be found in commercial shopping centers and office parks. Many private installations are driven by the city's requirement that multifamily, mixed-use, and non-residential developments greater than 1 acre include public art, while others are voluntary. Westminster is one of only a handful of cities nationwide with such a program and provision of public art citywide.

#### **Community Events and Participation**

The Adventure Pass is a program connecting residents with the region's cultural and recreational attractions. This program provides free access to explore cultural and recreational attractions in the community. The library currently has contracts with the Butterfly Pavilion, Colorado State Parks, Denver Botanic Gardens, Denver Museum of Nature and Science, Dinosaur Ridge, Standley Lake Regional Park, Westminster Recreation Centers, and more. The city also works closely with local organizations and non-profits such as Ralston House, Westminster Legacy Foundation, and Westminster Historical Society.

The city hosts a number of special events throughout the year with total participation of over 53,000 in 2019. A number of local organizations also host festivals and events throughout the year, with support from the city. Regular events in Westminster have become quite popular, including the Latino Festival, Movie in the Park, Westy Craft Brew Fest, Historic Westminster Summer Festival, Halloween Harvest Festival, and the Holiday Lighting Ceremony. Outside of city programs, the designation of the Historic Westminster Art District offers events and installations of public art for the public.



Mural at Big Dry Creek



Photo Credit: Ed Neville



# 4.5 EDUCATION & LITERACY

Learning and library services are key components of city life and ensuring the next generation has opportunities for social and economic advancement.

### LIBRARIES

The city operates three libraries—Irving Street Library, College Hill Library, and kiosks with full access to the library's digital databases are available at the West View Recreation Center. The Irving Street Library is located in Historic Westminster, adjacent to the Irving Street Park on Irving Street at 74th Avenue. The College Hill Library on 112th Avenue is a joint public and academic facility for the city and Front Range Community College. The libraries offer a variety of services in addition to media rental, including free Wi-Fi, computer access, and a variety of youth and adult services and events. With increased access and resources on the digital branch, Online Westminster Library, the city's library services reflect the ever-evolving technology and cultural needs of the Westminster community. Library patrons for 2019 include 36,033 resident and 29,315 non-residents, with a total of 395,509 patrons visiting the libraries, over 556,800 items circulated, and over 42,000 reference questions were answered.

Westminster libraries offer diverse and popular programs for the community. "The Library's programs and services are diverse and inclusive; one of the most popular is the Citizenship Preparation class. In 2015, more than three hundred people participated to prepare for Naturalization tests and interviews. This program and others such as One-on-One Technology Help in English and Spanish, and Job Hunt Help, truly position the Library as a community resource center." (Westminster Public Library Master Plan 2017-2021) Westminster libraries also provide seven early literacy that allow children to play educational games, for which over 9,000 sessions were recorded in year 2019.

While Westminster Public Library lacks a presence in the west and northeast areas of town, through the Colorado Libraries Collaborate! Program, any Colorado public library cardholder (including Westminster residents) can check out materials from any participating library in the state. Many residents in the northeast part of town regularly use the Mamie Doud Eisenhower Public Library in Broomfield and the Anythink Library Wright Farms in Adams County. Similarly, many residents in the west use Jefferson County's Standley Lake Branch. There is opportunity to take advantage of high traffic areas such as Westminster Station and Downtown Westminster to provide library services in these places as well.

Westminster Librarian



# LEARNING FACILITIES

Westminster is served by three school districts: Jefferson County, Adams 12 Five Star Schools (Adams 12) and Westminster Public Schools. Schools located within the city are administered by each individual school district. Within Westminster, there are 17 elementary schools, five middle schools and five high schools, as shown in Table 4-2. Five public charter schools are located within the city as well as the Belleview Christian School, part of the Association of Christian Schools International (ACSI), located in the Westminster Castle at the Pillar of Fire church.

In addition to secondary schools, Westminster is home to several higher education facilities. The main campus of the Front Range Community College serves approximately 5,000 full and 13,900 part time students (for the 2018-19 academic year). The campus includes a joint library facility that serves both the city and the college. Two additional private universities in the city include the University of Phoenix and DeVry University. Each of these schools provides both two and four-year undergraduate degrees as well as graduate level education. Westminster is also accessible to other schools in the region such as University of Colorado, Colorado School of Mines, Regis University, Colorado Christian University, Metropolitan State University and University of Denver.

Career training programs are also available from the Adams County Workforce and Business Center and the Jefferson County Business & Workforce Center. Both offer training for employers to support career development for their employees as well as classes for job seekers and displaced workers with targeted programs for youth and veterans.

#### **Projected Enrollment**

Many factors determine future school age population including housing affordability for families, migration patterns, and birth rates. Nationally, birth rates have dropped over the last decade and Colorado's is decreasing faster than the national rate. All three public school districts serving Westminster anticipate declining enrollment over the 2040 Plan horizon. The falling birth rate and the decrease in the under age 19 population cohort relative to the balance of the Westminster population are key factors. Many of the traditional single-family neighborhoods in Westminster are adult singles or couples without children or whose children are no longer school aged as younger families have moved to more distant suburbs with lower housing costs. Recent market-rate multi-family development in Westminster consists primarily of studio and one-bedroom floor plans that do not lend themselves to raising families. Local school districts in some cases have already closed or consolidated learning facilities. The few large remaining residential lands in Westminster such as the Pillar of Fire and Northgate may slow the rate of enrollment decline but not generate sufficient student population to necessitate significant additional facilities according to school district officials.



Mountain Range High School



Colorado STEM Academy



Silver Hills Middle School

#### **Planned Facilities**

Planning and location of public schools within the city is directed by each district based largely on the location of existing school facilities and population projections in each neighborhood. As new residential development occurs, the city requires either land dedication or a cash-in-lieu payment to ensure adequate school infrastructure is available. Westminster Municipal Code outlines the methodology used to calculate fees and/or land area for dedication. The city's land dedication requirements have resulted in many of Westminster's school sites being donated to the school districts at no cost. Identification of need and potential locations for new facilities will be addressed as development occurs within the city, in coordination with the appropriate school district. As such, no new facilities are identified on the Land Use Diagram in chapter 3.

Table 4-2. Existing Public Schools Serving West	iminster
---	----------

School	District	School	District
Elementary (K-5)		High	
Arapahoe Ridge Elementary	Adams 12	Mountain Range High School	Adams 12
Cotton Creek Elementary Rocky Mountain Elementary		Standley Lake High	Jefferson County
Betty Adams Elementary Lukas Elementary Ryan Elementary Semper Elementary	Jefferson County	Adco Alternative Center for Education Hidden Lake High School Westminster High	Westminster Public Schools
Sheridan Green Elementary		Charter Schools	
Witt Elementary Zerger Elementary		The Academy Charter School (Main Campus)	Adams 12
Flynn Elementary Harris Park Elementary	Westminster Public	The Academy Charter School (North Campus)	
Mesa Elementary Skyline Vista Elementary Sunset Ridge Elementary Westminster Elementary	Schools	Woodrow Wilson Charter Academy Jefferson Charter	Jefferson County
Middle (6-8)		Academy High School	\\/octpoinctor
Silver Hills Middle School	Adams 12	Crown Pointe Academy	Westminster Public
Mandalay Middle School Moore Middle School Wayne Carle Middle School	Jefferson County		Schools
Shaw Heights Middle School	Westminster Public		

Schools



# 4.6 PUBLIC SAFETY & EMERGENCY MANAGEMENT

Westminster is a full service city when it comes to providing public safety, unlike some of its municipal neighbors. The city provides police, fire, and medical transport services to Westminster residents, and works towards hazard preparedness and mitigation. According to the 2020 Westminster Biannual Citizen Survey, 68% of residents reported that they feel very or somewhat safe from violent crimes, and 68% reported feel very or somewhat safe from property crimes.

The Westminster Police Department (WPD) enforces all Colorado State laws and Westminster Municipal Code Ordinances through patrol operations, crime investigations, and crime prevention. The Department also educates the community about drugs, traffic safety, graffiti, and pet ownership. WPD has approximately 200 sworn personnel and 80 civilian personnel. Major functions of the Department include patrol operations, SWAT team, K9 unit, training, emergency management, investigations, records, evidence storage, sex offender registration, victim services, and liquor enforcement. The police department participates in the North Metro Task Force through an intergovernmental agreement. This task force investigates criminal cases involving the sale, possession, manufacture and/or distribution of narcotics.

Neighborhood services provided by WPD include animal management, graffiti abatement and a variety of community education and outreach activities. Additional field services include enforcement and special needs of city owned parks, recreation facilities, libraries, and trail systems; providing safe learning environments for children through School Resource Officers; and enforcement of traffic regulations/control, accident investigation and safety education through the Traffic Unit.


The Westminster Fire Department (WFD) is responsible for the protection of life and property through fire prevention, education, fire suppression, and emergency medical and rescue services, as well as emergency management. With six fire stations strategically located around the city, the department responds to over 12,000 calls a year. Almost 70% of those are medical related. The remainder of calls include response to fires, alarms, hazardous materials, rescues (water, technical, etc.) and public assists. Response time is typically under six minutes. Since 2016 calls have increased approximately 16%, which has implications for staffing, facilities and equipment.

WFD received internationally acclaimed accreditation status through the Center for Public Safety Excellence (CPSE). This designation certifies that a fire department follows the best practices with a commitment to continuous improvement. Through the accreditation process, the department also attained the highest Insurance Services Office (ISO) rating that a fire and

#### **ISO RATING**

WFD has achieved the best possible fire protection class rating issued by the Insurance Services Organization (ISO) - an ISO 1 rating. The Class 1 rating is important to property owners who may now see a reduction in their insurance premiums. The new rating is a prestigious designation that few fire protection districts in the nation have achieved. The ISO rating is evaluated approximately every five years. Moving to a "Class 1" places WFD in the prestigious group of only 240 departments throughout the country with an ISO rating of 1.





Westminster Police Call Center

emergency service organization can achieve, ISO Class 1. Of the 266 accredited agencies in the United States, only 77 agencies have achieved the top rating of ISO Class 1.

Mixed-use developments represent a unique challenge from both a fire protection and EMS services perspective. Limited access points, reduced street widths, lack of emergency apparatus/vehicle staging and deployment opportunities and traffic control features present challenges to responding emergency units. Changes in building sizes and configurations, internally and externally, present challenges unique to each infill project. A close working relationship with the Community Development Department has and will continue to serve the community well in coordinating the Fire Department's response to challenges presented by future infill projects.

The City of Westminster's Emergency Management division provides an assortment of preparedness resources for businesses, residents, houses of worship, and schools. The city offers numerous systems to alert and notify community members about emergencies, including the Emergency Warning and Evacuation System, CodeRed emergency notifications, and Emergency Alert System. The Hazard Mitigation Plan (HMP) identifies several high priority actions for implementation, including natural hazards public information booths and social media, local climate change awareness, continued floodplain land acquisition, and Clear Creek Watershed protection and wildfire mitigation.

The City of Westminster offers and supports many community safety activities and programs including National Night Out, Citizen's Police Academy, Teen Police Academy, and more. Residents can also learn about the services provided by the Westminster Fire Department and emergency services systems through the Westminster Citizens Fire Academy.

### HAZARD RESILIENCY


The Comprehensive Plan plays an important role in planning for hazards, as it establishes guiding principles and policies that recognize the influence of floodplains and topography, water supply, waste water infrastructure, and stormwater management have over land use patterns. The 2018 Hazard Mitigation Plan (HMP) strengthens that policy foundation to ensure resiliency and hazard mitigation is a priority for decision-makers.

The quantity and quality of water is central to the natural hazard concerns in Westminster. Drought and extreme rain events are high probabilities and high impact events for both the economy and natural ecosystems. Extreme rain events resulting in flooding have the potential to endanger a large number of people, damage or destroy critical infrastructure, businesses, and homes, as well as damage parks and open space. However, extreme snow and cold events are Westminster's most common meteorological hazard, and can equally endanger vulnerable populations, damage critical infrastructure, and impact economic activity. Climate change is also causing greater swings in weather extremes, including dryer and wetter periods and warmer and colder events. This trend makes extreme weather events a more frequent hazard vulnerability for the Front Range. Potential consequences of these natural hazards that require mitigation include:

- · Degraded watersheds and water quality;
- Increased water processing costs;
- Infrastructure failure (e.g., electrical system, roads, stormwater system, water and wastewater utility systems);
- · Loss of biodiversity;
- · Degraded air quality;
- Endangered people and property;
- Financial setbacks, losses, and threatened economic activity; and
- Drought

According to the 2018 HMP, residents with access and functional needs, the homeless, seniors, children, and the economically vulnerable are identified as highly vulnerable to the risk of hazards. This vulnerability is exacerbated by the 70% rise in the median home price between 2000–2018, while the poverty level has almost doubled to 8% in the past two decades. People with disabilities also run a higher risk of vulnerability to natural hazards, and approximately 10.5% of residents cope with some form of disability (i.e. mobility, cognitive, sensory, independent living, and self-care). Noteworthy is that 34% of Westminster residents 65 years and older have a form of disability. In consideration of the significant population growth expected in the senior population, the city is likely to have 4,000 additional seniors with disabilities within the next 10 to 15 years.

Emergency and disaster preparedness efforts must ensure these populations are provided equal access and reasonable accommodation. The increasing probability of weather extremes must also influence building and site design, land use patterns, and key infrastructure design and placement. Based on the 2017 business survey, more than 75% of businesses did not have a contingency plan in place for disaster events. Westminster's Business Development Team is working on an approach to increase awareness about the need for businesses to have a plan in place before an event, as well as strategies to address economic resiliency. Westminster's economic and social resilience is strongly dependent on the natural and physical environment and the city's responses to maintaining and enhancing those resources.









St. Anthony North Health Campus

### **EMERGENCY MEDICAL CARE**

As described above, Westminster Fire Department responds to emergency medical calls and provides medical transport to area facilities. In 2019 there were over 8,500 medical calls and over 6,300 of those, approximately 75 percent, required medical transport to areas hospitals. Within the city there are two hospital facilities with emergency rooms: Centura Health St. Anthony North and the Centura Health St. Anthony 84th Avenue Neighborhood Health Center. A number of smaller urgent care and emergency care facilities are also located throughout the community that have relationships with area hospitals.

Centura Health opened the St. Anthony North Campus in 2015 with a mission of providing a regional wellness facility for Westminster, Erie, Brighton, Broomfield, Northglenn, and Thornton. This campus includes 60,000 square feet of integrated physician clinics for both primary and specialty care, ambulatory surgery center, birthing center, level III Trauma Center with 24/7 emergency services, 100 inpatient beds, and outpatient diagnostics center with lab and imaging services. Future expansion is anticipated at this campus and should be considered in the context of the North I-25 Focus Area (see chapter 2 for more details).

Many services were relocated from St. Anthony 84th Avenue Neighborhood Health Center to the new St. Anthony North campus. The 84th Avenue campus continues to provide a range of primary care services, in particular senior care, and maintains an emergency room for residents and businesses in the surrounding area.

HealthONE North Suburban, SCL Health, and University of Colorado Health (UCHealth) maintain hospitals with emergency care in Arvada, Broomfield, and Thornton that are often the closest facility from many locations within Westminster. Kaiser Permanente maintains two medical office facilities in Westminster and partners with nearby hospital facilities for emergency care.



The Center at Northridge



# 4.7 HUMAN SERVICES

The city provides a number of diverse assistance programs to help residents financially, socially, and environmentally. These are generally provided through partnerships with public and nonprofit organizations. Guidance for these assistance programs for water billing, food, home repairs, safety and more can be found in one convenient location online in both English and Spanish.

The Westminster Human Services Board identifies avenues to provide assistance in food, health, mental health services and housing for the citizens of Westminster. The Human Services Board reviews, evaluates and recommends to city Council funding levels for the budget year based on applications from outside human service agencies and other nonprofit organizations, considering how to best allocate funds to provide human services to the residents of Westminster. In 2019, the Human Services Board providing funding to 28 different organizations that support community health, wellness and human development within Westminster.

### **Discounts and Free Programs**

Westminster residents may be eligible for discounts related to internet access, energy rebates, recreation passes, small business loans, health prescriptions, and solar infrastructure. Residents also have access to a number of free services and programs including the following:

- Emergency and Essential Home Repair Program: The City of Westminster provides federal Community Development Block Grant (CDBG) funds for an Emergency and Essential Home Repair Program, which is intended to assist owner-occupied, low-income households in making repairs deemed essential to preserving the health, safety, and welfare of the home's occupants.
- Growing Home: A nonprofit organization with a participantcentered approach to strengthening families, nurturing children and connecting community filling a critical gap for families and children who are experiencing immediate and long-term barriers to stability and success. Assistance offered includes homelessness, affordable housing, a food pantry, as well as learning and school readiness programs.
- Internet services in the library: The library's wireless network is open to all visitors free of charge and without filters.
- Laundry Truck: Located at the Irving Street Library at 7392 Irving Street from 9 a.m. - 2 p.m. on the first Monday of every month the temperature is above 40-degrees Fahrenheit, the service from Bayaud Enterprises is available for free to community members.
- Legal services for tenants: Qualifying low-income residents can receive free assistance through Colorado Legal Services (CLS) for issues related to unfair practices by landlords, or with legal assistance in eviction proceedings.



Municipal Court Employees



Library Services



Food Stamp Assistance



Graffiti Abatement



Snowplow Service

- Library cards: Your first Westminster library card is free. Since they are good for life, a library card provides access to everything the library offers – books, DVDs, magazines, research databases, computers, and more!
- **Program Eligibility Application Kit (PEAK):** PEAK is a quick and easy way for people in Colorado to get answers to questions on health, nutrition, and other assistance programs.
- Shower Truck: On Mondays, from 9 a.m. noon, the Living Well Shower truck is available for community members to use free of charge at Irving Street Library, 7392 Irving St. Showers only operate when the temperature is 40-degrees Fahrenheit or above.
- **SnowBusters:** The SnowBusters program is a free service the city offers to seniors or disabled residents living within the city limits. Volunteers shovel the homeowner's public walkway within 24 hours following a measurable snowfall.
- Story time: Free story times at the library for kids up to 5 yrs old.
- **Speak English:** Free morning and evening conversation groups to help you speak English more confidently.
- Citizenship Preparation Classes: Participants discuss and practice both written test questions and oral interview questions. Classes are open to all community members interested in finding out more about the citizenship process, not just those practicing for the test.
- Spanish Conversation Club: Join other Spanish speakers and practice your language skills in a fun and friendly atmosphere. The goal is to speak only Spanish during club meetings.
- Job Hunt Help: Free one-on-one help is available to job hunters. Get help with online applications, resumes and cover letters, and looking for job openings.
- **Computer classes:** Drop in for free, one-on-one technology help to better learn computers, tablets and eReaders.
- Standley Lake Programs: Standley Lake Regional Park offers a wide variety of nature programs for all ages and backgrounds to enjoy year-round.
- **Special Events:** Visit the events page to learn about the varied events offered by the city throughout the year, many of which are completely free to attend.
- Hazardous Waste Program: The city contracts with Waste Management At Your Door Special Collection, Inc. to collect household hazardous waste directly from your home, by appointment, FREE of charge.
- Mediation Services: Mediation is a way to solve problems and settle disagreements with neighbors, family members or people threatening to take you to court. It is faster, cheaper, easier and provides more control than going to court. Jefferson County Mediation Services (JCMS) is the most comprehensive community mediation program in Colorado, providing the county with free mediation services for more than 20 years.



#### Homelessness Issues and Resources

According to the Point-in-Time annual census summarized in the Westminster Homelessness Update from April 2019, Westminster likely has 100 people living in places not intended for human habitation on any given night. Many of these individuals are chronically homeless, veterans, have disabilities, or suffer from serious mental illness, substance abuse, or chronic health problems. This report also suggests that there may be as many as 1,000 homeless school-age children in Westminster as well. This includes children that not only meet the HUD-definition of homelessness, but also those students who are doubled and tripled up, with more than one family living in a space intended for one for financial reasons.

Colorado has the third largest percentage of homeless families with children who are unsheltered, living in a car, outdoors, or in another area not intended for human habitation compared to the rest of the nation. Colorado also ranked third place of all the states with the largest increase from 2017-2018 in the number of chronically homeless.<sup>1</sup>

According to the 2019 Jefferson County Comprehensive Homeless Count, the largest gaps in service needs included housing assistance, shelter, help finding a job, and transportation assistance. The primary barriers to providing these services to the homeless were reported as transportation, cost of services, and lack of mailing address.<sup>2</sup>

#### The city's current homelessness initiatives include:

- Funding Partners: The city helps fund homeless service providers and food banks, partially funds detox centers with other municipalities, and connects local non-profits with federal and other grant opportunities.
- Connecting People to Services: The city works with nonprofits and regional agencies to distribute information through metro-wide databases and platforms, and to provide regular bathing and laundry services.
- Housing and Temporary Shelter: The city is actively building more affordable housing throughout the city, has recruited more hotels and motels to accept housing vouchers on severe weather nights, and assigned \$5.9 million received from the State of Colorado to apply to low-interest mortgage and down payment assistance program operated by the Colorado Housing Finance Authority.
- **Regional Collaboration:** The city offers Mental Health First Aid trainings, created a new internal Homeless Task Force, and participates in countywide and regional public health campaigns, initiatives, and organizations

### **CHRONIC HOMELESSNESS**

A chronically homeless individual or family has a head of household who has been living outdoors, in a shelter or area not intended for human habitation for at least a year or on at least four separate occasions in the last three years. To be chronically homeless, the person must also have a diagnosable substance abuse disorder. serious mental health illness, developmental disability, post-traumatic stress disorder, cognitive impairments resulting from a brain injury, or a chronic physical illness or disability.



Homeless Services

<sup>1</sup> Westminster Homelessness Update Spring 2019

<sup>2</sup> Jefferson County 2019 Comprehensive Homeless Count

#### **Senior Care Needs**

Nursing and assisted living facilities serve aging residents with physical and developmental disabilities, as well as seniors who need assistance with daily living and care. These facilities provide socialization and supervision for these individuals, as well as relief for caregivers who are unable to provide full-time care. As the Westminster community ages, there will be greater demand for these facilities in the city, but like many senior service providers, they are starting to see the need to adapt to different generational preferences.

According to the DRCOG Area Agency on Aging, there are currently 12 nursing and assisted living facilities in Westminster, with the total capacity to serve just over 1,000 residents. As the baby boomer generation starts needing additional services and care, these facilities may see significant demand in service needs. The Housing & Neighborhoods Chapter 7 further describes the need for senior housing and considerations to ensure accessibility from housing to senior services, medical facilities and city services.

Many residents prefer to live in their own homes for as long as possible—to "age in place." To support older adults and populations with special needs in this pursuit, the city offers the Residential Knox Box Loaner Program. This program provides steel lock boxes to residents to securely contain their house key, allowing the Fire Department access to unlock the house in an emergency situation when the resident may be unable to answer their door.









# **OVERVIEW**

Economic Development in Westminster is a practice that integrates business-, people-, and place-based strategies to expand the wealth of the community and create opportunities for residents and businesses to thrive. The focus on maintaining a vital and sustainable economy includes efforts to attract, retain, and expand businesses, with attention to primary employment and diversification of industry sectors to increase economic resiliency. The city also tracks metrics related to housing needs and workforce development in order to make strategic programming and project development decisions that support a balanced and inclusive community. Understanding the importance of placemaking in the attraction of both employers and the workforce, the city dedicates staffing and financial resources toward revitalization and redevelopment activities, particularly in focus and transition areas more fully described in Chapter 2 – Community Places.

It is important to accurately describe the different but related concepts of resiliency and sustainability to inform policies and strategies in setting goals and objectives at the conclusion of this chapter. Economic resiliency is defined as the policy-induced ability of an economy to withstand or recover from the effects of shocks arising from economic vulnerability or exposure, such as the impacts of public policy induced economic impacts of COVID-19. Economic sustainability refers to practices that support long-term economic growth without negatively impacting current or long-term social, environmental, or cultural aspects of the community. It is the ability of an economy to support a defined level of economic production indefinitely. Similarly, fiscal sustainability describes an organization's practices that support the ability to balance ongoing service needs into the future with corresponding levels of revenue.



Circle Point Offices

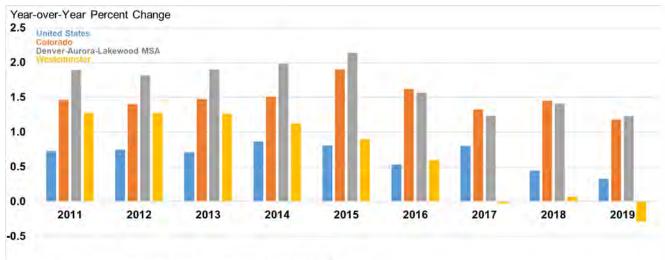


# **5.1 ECONOMIC CHARACTER & TRENDS**

In 2020, the city's Economic Development Department contracted with the Business Research Division from the Leeds School of Business at the University of Colorado Boulder. This section directly incorporates data and analysis from their December 2020 draft report.

# POPULATION

The Colorado Department of Local Affairs, State Demography Office, estimated Westminster's population at 113,191 in 2019. The majority of Westminster's population is in Adams County (61%) with the remainder in Jefferson County. Population growth in the city averaged 0.7% since 2010. This compares to average population growth of 1.8% in the Denver MSA, 1.6% in Colorado, and 0.7% growth nationally over the same period. It is interesting to note estimated population declines in 2017 and 2019.



### Chart 5-1. Population Growth, 2011-2019

Sources: U.S. Census Bureau and the Colorado Department of Local Affairs, State Demography Office.

# PERSONAL INCOME

Like GDP and population, growth in personal income in the Denver MSA and in Adams and Jefferson counties (the two primary Westminster counties) have outperformed national personal income growth since 2009, but underperformed the nation from 2001 to 2009. From 2009-2019, personal income in Adams and Jefferson counties combined grew 67.2% compared to just 13.6% from 2001-2009. In 2019, personal income in the two counties totaled \$62 billion, growing 5.2%. Per capita personal income totaled \$56,360 in 2019 (compared to \$56,490 nationally, \$61,157 in Colorado, and \$67,236 in the Denver-Aurora-Lakewood MSA), growing 5.1% in 2018 and 4.3% in 2019. Emblematic of the metropolitan commuting patterns and labor shed, Adams County recorded a \$4.5 million outflow of personal income from the adjustment for residence, while Jefferson County recorded a \$6 billion inflow in 2019, indicating a propensity to commute out of Jefferson County for employment.

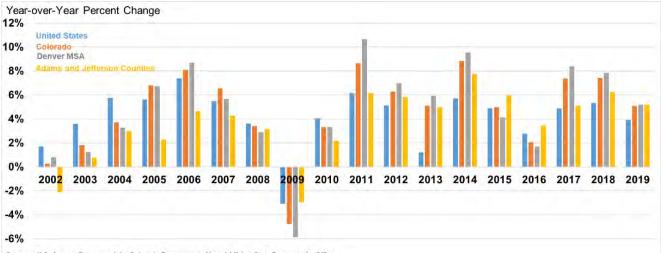


Chart 5-2. Personal Income Growth, 2002-2019

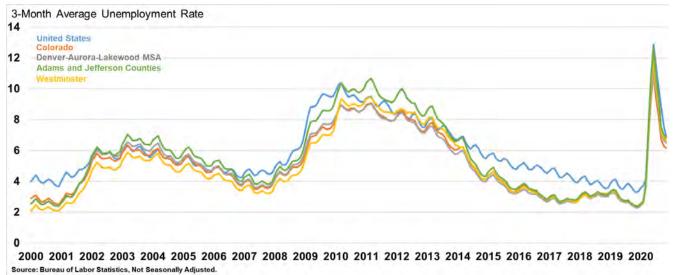
Sources: U.S. Census Bureau and the Colorado Department of Local Affairs, State Demography Office.



# UNEMPLOYMENT

The unemployment rate, based on a household survey of residents, shows that Colorado, the Denver MSA, and the City of Westminster tend to sustain unemployment rates below the national average. For the 12 months ending in November 2020, the national rate was 7.6% compared to 6.2% in Colorado, 6.5% in the Denver MSA, 6.8% in the combined Adams and Jefferson counties, and 6.6% in Westminster. For the month of November (not seasonally adjusted), the Westminster rate was 6.7% (same at the 12-month average).





### **EMPLOYMENT AND INDUSTRY**

In the City of Westminster, 58.2% of employment and 46% of wages are concentrated in five industries: Retail Trade is the largest employer with 14.6% of employment, followed by Accommodation and Food Service (14.1%), Health Care and Social Assistance (12.5%), Professional, Scientific, and Technical Services (9.8%), and Government (7.2%).

The Professional, Scientific, and Technical Services sector represented the largest share of firms in the City of Westminster in 2019 with 17.7%, followed by Health Care and Social Assistance (10.2%), Accommodation and Food Services (9.5%), and Other Services (7.5%). The Wholesale Trade industry paid the highest average annual wages (\$134,968), followed by Management of Companies and Enterprises (\$126,235), and Professional, Scientific, and Technical Services (\$100,283).

Table 5-1.	Westminster	Employment,	Firms, and	Wages, 2019

NAICS	Industry	Firms	Average Employment	% of Employment	Average Wages
11	Agriculture	ND	ND	ND	ND
21	Mining	ND	ND	ND	ND
22	Utilities	ND	ND	ND	ND
23	Construction	210	2,996	6.1%	\$70,671
31-33	Manufacturing	68	2,540	5.2%	\$103,811
42	Wholesale Trade	189	2,003	4.1%	\$134,968
44-45	Retail Trade	304	7,139	14.6%	\$28,694
48-49	Transportation and Warehousing	44	193	0.4%	\$46,126
51	Information	62	2,192	4.5%	\$101,108
52	Finance and Insurance	200	2,116	4.3%	\$66,603
53	Real Estate, Rental, Leasing	157	800	1.6%	\$46,196
54	Professional, Scientific, Technical Services	514	4,774	9.8%	\$100,283
55	Management of Companies and Enterprises	52	1,286	2.6%	\$126,235
56	Administrative and Support and Waste Management	152	3,257	6.7%	\$35 <i>,</i> 078
61	Education Services	68	532	1.1%	\$37,624
62	Health Care and Social Assistance	297	6,132	12.5%	\$47,527
71	Arts, Entertainment, Recreation	43	1,240	2.5%	\$20,285
72	Accommodation and Food Services	276	6,888	14.1%	\$23 <i>,</i> 506
81	Other Services	218	1,115	2.3%	\$35,755
99	Unclassified	36	162	0.3%	\$38,688
Govt	Government	13	3,521	7.2%	\$53,234
Total	All	2,905	48,917	100.0%	\$58,582

Source: Colorado Department of Labor and Employment, QCEW. Values not shown for Ag, Mining, and Utilities due to nondisclosures.



# **2020 EMPLOYMENT CHANGE**

Total employment in the City of Westminster fell an estimated 13.5% (-6,591 jobs) year-over-year in Q2 2020, compared to a decline of 5.4% in Adams County, 9.4% in Jefferson County, and 11% in Colorado. The larger employment loss in Westminster reflects the city's larger share of Retail Trade and Accommodation and Food Services employment, which were two industries heavily impacted by the pandemic induced recession. The steepest decline in employment in the city was observed in April when an estimated 7,400 jobs were lost from March; however, approximately 57.4% of jobs lost have been recovered as of June. The number of firms in the city increased 3.9% year-over-year in Q2 2020, mainly due to increases in the latter half of 2019, as the number of firms was relatively unchanged (0.3%) from Q1 2020. Average wages in Westminster increased 11.9% year-over-year in Q2 2020, as the COVID-19 recession impacted low-wage workers the most, thus artificially increasing the average. This compares to an 8.7% year-over-year increase in average wages for Colorado.

#### Table 5-2.Westminster Employment Change, Q2 2020 Year-Over-Year

NAICS	Industry	Employment Change	%	Firms (% Change)	Average Wages (% Change)
11	Agriculture	-	-	-	-
21	Mining	-	-	-	-
22	Utilities	-	-	-	-
23	Construction	-50	-1.7%	3.4%	6.9%
31-33	Manufacturing	183	7.3%	-1.5%	-3.0%
42	Wholesale Trade	102	5.1%	9.5%	-20.0%
44-45	Retail Trade	-1,204	-16.9%	-4.5%	9.0%
48-49	Transportation and Warehousing	-21	-10.9%	-11.1%	7.9%
51	Information	-48	-2.2%	16.1%	2.3%
52	Finance and Insurance	-140	-6.6%	3.5%	40.7%
53	Real Estate, Rental, Leasing	-69	-8.7%	10.5%	18.2%
54	Professional, Scientific, Technical Services	-263	-5.5%	6.3%	16.1%
55	Management of Companies and Enterprises	-21	-1.6%	16.3%	-0.1%
56	Administrative and Support and Waste Management	-1,222	-37.4%	13.3%	18.8%
61	Education Services	-97	-18.0%	-4.3%	13.8%
62	Health Care and Social Assistance	-241	-3.9%	5.8%	4.1%
71	Arts, Entertainment, Recreation	-760	-60.0%	9.3%	28.2%
72	Accommodation and Food Services	-2,420	-34.7%	2.9%	-2.9%
81	Other Services	-150	-13.6%	4.3%	5.1%
Govt	Government	-123	-3.4%	0.0%	7.9%
Total	All	-6,591	-13.5%	3.9%	11.9%

Source: Colorado Department of Labor and Employment, QCEW.

# **5-YEAR EMPLOYMENT CHANGE BY INDUSTRY**

The City of Westminster has added an estimated 8,721 jobs from 2014-2019, for a five-year compound annual growth rate of 4%, and 169 firms, for a five-year compound annual growth rate of 1.2%. Industries with the most gains over the five-year period were Construction (1,621 net jobs; 16.9%); Accommodation and Food Services (1,180 net jobs; 3.8%), and Health Care and Social Assistance (968 net jobs; 3.5%). The two industries that observed job losses were Educational Services (-164 jobs; -5.2%) and Agriculture. From 2014-2019, the Management of Companies and Enterprises sector observed the largest average wage gains in absolute change, while the Construction sector observed the largest percentage change.

NAICS	INDUSTRY	EMPLOYMENT 5-YEAR CHANGE	EMPLOYMENT 5-YEAR CAGR	EMPLOYMENT LQ	2019 AVERAGE WAGES	AVERAGE WAGES REAL CHANGE	WAGES 5-YEAR CAGR	FIRMS 5-YEAR CHANGE	FIRMS 5-YEAR CAGR
11	Agriculture, Forestry, Fishing, Hunting	ND	ND	ND	ND	ND	ND	ND	ND
21	Mining	ND	ND	ND	ND	ND	ND	ND	ND
22	Utilities	ND	ND	ND	ND	ND	ND	ND	ND
23	Construction	1,621	16.9%	1.22	\$70,671	\$13,449	21.9%	11	1.1%
31-33	Manufacturing	719	6.9%	0.60	\$103,811	-\$8,395	5.2%	13	4.3%
42	Wholesale Trade	610	7.5%	1.03	\$134,968	\$29,569	13.0%	6	0.6%
44-45	Retail Trade	146	0.4%	1.39	\$28,694	\$4,600	4.0%	6	0.4%
48-49	Transportation and Warehousing	18	2.0%	0.11	\$46,126	\$13,599	9.3%	(2)	-0.7%
51	Information	532	5.7%	2.33	\$101,108	\$18,674	10.1%	20	8.0%
52	Finance and Insurance	60	0.6%	1.06	\$66,603	\$12,957	5.0%	(22)	-2.0%
53	Real Estate and Rental and Leasing	208	6.2%	1.06	\$46,196	\$8,053	10.3%	(1)	-0.1%
54	Professional and Technical Services	851	4.0%	1.51	\$100,283	\$5,865	5.3%	22	0.9%
55	Management Of Companies and Enterprises	487	10.0%	1.62	\$126,235	\$29,990	16.1%	25	13.8%
56	Administrative and Waste Services	769	5.5%	1.06	\$35,078	\$7,623	10.8%	(23)	-2.7%
61	Educational Services	(164)	-5.2%	0.55	\$37,624	\$10,306	1.0%	(1)	-0.3%
62	Health Care and Social Assistance	968	3.5%	0.92	\$47,527	\$4,963	5.8%	24	1.7%
71	Arts, Entertainment and Recreation	285	5.4%	1.55	\$20,285	\$4,110	10.2%	5	2.5%
72	Accommodation and Food Services	1,180	3.8%	1.49	\$23,506	\$5,128	9.1%	30	2.3%
81	Other Services	12	0.2%	0.74	\$35,755	\$9,128	6.3%	26	2.6%
Gov't	Government	258	1.5%	0.49	\$53,234	\$10,251	6.0%	-	0.0%
Total	All	8,721	4.0%	1.00	\$58,582	\$10,707	4.1%	169	1.2%

#### Table 5-3. Westminster Employment Data (QCEW), 2019

Source: Colorado Department of Labor and Employment, QCEW. Values not shown for Ag, Mining, and Utilities due to nondisclosures.

Note: Public education is counted in Government, while private education is counted in Educational Services. Source: Business Research Division, Leeds School of Business, University of Colorado Boulder – City of Westminster Employment Study, 2020.



# **TOP 20 FIRMS IN WESTMINSTER**

The top five employers in the City of Westminster accounted for 9.8% of city employment in 2019, while the top 50 accounted for 37.9%, and the top 100 accounted for 48.8%. The top 20 primary employers in the City of Westminster in 2019 include companies in Software, Healthcare, Education, Marketing, and Communications. Primary employers include Ball Aerospace & Technologies, Front Range Community College, and VMware. Primary employers are industries that produce more goods and services than can be consumed in the local economy, and therefore, export a significant portion of them.

Company	Product/Service
Ball Aerospace & Technologies	Aerospace Systems & Software
Catholic Health Initiatives	Healthcare
Trimble Navigation	Software
Front Range Community College	Education
Vertafore	Software
DigitalGlobe	Information
ADS Alliance Data Systems	Marketing
Epsilon Data Management	Marketing
MTech Mechanical	Construction Contractor
Aerotek	Staffing
LGS Innovations	Technology
ReedGroup	Management
Sunrun	Solar
Datalogix	Data
SpotXchange, Inc.	Digital Media Advertising
Devereux Colorado Community Health	Healthcare
Kaiser	Healthcare
American Renal Associates	Healthcare
Motorola Solutions	Communications Equipment
Coalfire Systems	IT

### Table 5-4.Westminster Top 20 Primary Employers, 2019



Trimble Offices



Retail Trade industry employs the most workers in Westminster

# FIRMS BY INDUSTRY AND FIRM SIZE

Firms with less than 20 employees represented 21.6% of the total share of employment for Westminster in 2019. Firms with less than 100 employees represented 52.8% of total employment.

# Table 5-5.Westminster Industry TotalEmployment by Firm Size, 2019

NAICS	Industry	1-19	20+	Total
11	Agriculture	ND	ND	ND
21	Mining	ND	ND	ND
22	Utilities	ND	ND	ND
23	Construction	583	2,413	2,996
31-33	Manufacturing	270	2,270	2,540
42	Wholesale Trade	480	1,523	2,003
44-45	Retail Trade	1,530	5,609	7,139
48-49	Transportation and Warehousing	146	46	193
51	Information	159	2,032	2,192
52	Finance and Insurance	771	1,345	2,116
53	Real Estate, Rental, Leasing	475	325	800
54	Professional, Scientific, Technical Services	1,339	3,434	4,774
55	Management of Companies and Enterprises	156	1,130	1,286
56	Administrative and Support and Waste Management	509	2,748	3,257
61	Education Services	284	248	532
62	Health Care and Social Assistance	1,219	4,913	6,132
71	Arts, Entertainment, Recreation	229	1,011	1,240
72	Accommodation and Food Services	1,523	5,365	6,888
81	Other Services	778	336	1,115
Govt	Government	12	3,509	3,521
Total	All	10,602	38,314	48,917

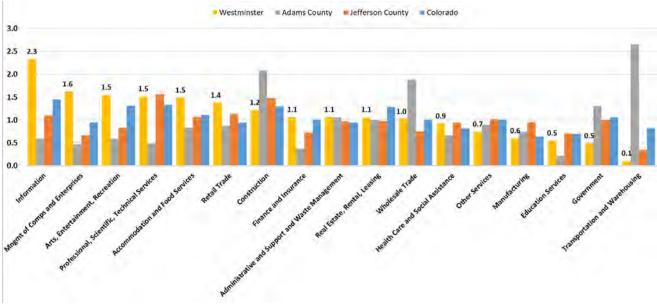
Note: Figures have not been disclosed for Ag, Mining, and Utilities for the city of Westminster given the small number of employers in these industries. Source: Business Research Division, Leeds School of Business, University of Colorado Boulder – City of Westminster Employment Study, 2020.



# INDUSTRY CONCENTRATION

A location quotient is a useful tool for analyzing an industry's clustering in a given geographical area. Interestingly, the City of Westminster, Adams County, and Jefferson County have much different industry clusters. In 2019, there were 11 industries in the City of Westminster with a greater concentration of industry employment compared to the nation; these are identified in the chart below with a location quotient >1.0. A location quotient of 1.0 indicates the study area has the same concentration of industry employment as the nation, and a location quotient of <1.0 indicates the area has a smaller industry concentration than the nation.

The top industry concentration by location quotient in Westminster in 2019 was Information with a location quotient of 2.27, or in other words, Westminster has a 127% stronger relative concentration of Information employees than the nation. Information employment in Adams County was much less concentrated than the nation, while Information employment in Jefferson County was roughly the same as the national average, and Information employment in Colorado was much higher than the nation. The top industry concentration by location quotient for Adams County in 2019 was Transportation and Warehousing, while Professional, Scientific, and Technical Services was the top industry in Jefferson County.



# Chart 5-4. Westminster, Adams County, Jefferson County, and Colorado Industry Employment Locations Quotients, 2019

# Table 5-6.Job Count byPlaces Where Workers withinWestminster Live, 2018

Place	Count	Share
Denver	6,084	11.9%
Westminster	5,956	11.7%
Thornton	4,569	9.0%
Arvada	3,239	6.3%
Broomfield	2,601	5.1%
Aurora	2,508	4.9%
Lakewood	1,479	2.9%
Northglenn	1,381	2.7%
Colorado Springs	984	1.9%
Longmont	976	1.9%
Other	21,236	41.6%
Total	51,013	100%

# Table 5-7.Job Count byPlaces Where WestminsterResidents are Employed, 2018

Place	Count S	Share
Denver	14,545	23.7%
Westminster	5,956	9.7%
Thornton	3,778	6.2%
Arvada	3,772	6.2%
Broomfield	3,588	5.9%
Aurora	2,574	4.2%
Lakewood	2,421	3.9%
Northglenn	1,662	2.7%
Colorado Springs	1,548	2.5%
Longmont	1,165	1.9%
Other	20,291	33.1%
Total	61,300	100%

Source: Business Research Division, Leeds School of Business, University of Colorado Boulder – City of Westminster Employment Study, 2020.

### LABOR SHED

Interrelated factors—such as land use policies, housing availability, transportation accessibility, real estate occupancy costs, tax rates, economic development policy and programs—all influence the extent to which a community can attract and retain primary jobs. The quality and quantity of the available workforce also affects the prospects for economic development. The specific characteristics of the labor pool influence the kinds of businesses that can successfully operate at a given location, such as educational level, skill mix, and income range.

Analyzing where workers within the City of Westminster work and where they live helps to determine where the labor market draws its commuting workers. OnTheMap from the U.S. Census Bureau provides data on commuting patterns for areas within the U.S., including data on workers employed in the area but live outside, workers who live in the area but are employed outside, and workers who are both employed and live in the area.

In 2018, 45,057 people (88.3%) were employed in the City of Westminster but lived outside of the city, suggesting a very high commuting rate into the city for work. Only 5,956 employees both lived and worked in the city. The largest share of workers commuting into the City of Westminster live in Denver, accounting for 11.9% of city workers, followed by Thornton (9%), Arvada (6.3%), Broomfield (5.1%), and Aurora (4.9%). Additionally, 55,344 people (90.3%) who lived in the City of Westminster commuted outside of the city for work. The largest share of workers who live in the City of Westminster but commute outside of the city for work are employed in Denver (23.7%), followed by Boulder (6.2%), Lakewood (6.2%), Broomfield (5.9%), and Aurora (4.2%). These commuting patterns have been relatively the same over the last five years.

# **BALANCE OF JOBS TO RESIDENTS**

A healthy balance of residents and jobs is part of the **Managed Growth** and **Great Neighborhoods** guiding principles of this Plan. The relationship between jobs and employed residents indicates whether a city has a deficit or surplus of jobs relative to employed residents. A balance between the two would be a 1:1 ratio and would indicate that in-commuting and out-commuting are matched, leading to efficient use of the transportation system, particularly during peak hours. As of 2018, the city's ratio was an estimated 0.83 jobs to employed residents (reflecting approximately 50,952 jobs and 61,388 employed residents in the city). This is similar to both Adams and Jefferson counties; however, Denver has a significantly higher ratio of 1.32 jobs to employed residents reflecting the significant in-migration of commuters from outlying communities. This is a common pattern in a metropolitan region with a central city and suburban areas.

Westminster and neighboring communities effectively function as one regional employment and housing market area to varying degrees. Significant flows of labor across municipal borders occur in many directions. Table 6-8 shows how no single community is balanced 1:1 in this regard. While the jobs to employed residents ratio appears stable in terms of total numbers, almost three-quarters of jobs in Westminster are held by non-residents. Fewer than 21% of employed Westminster residents hold jobs within the city, and the remaining 79% of working residents travel outside of the city for work.

# Table 5-8.Regional Comparison ofJobs to Employed Residents

Place of Comparison	Jobs	Employed Residents	Jobs/Emp. Residents
City of Westminster	50,952	61,388	0.83
City of Arvada	31,264	63,050	0.50
City and County of Broomfield	38,120	36,290	1.05
City of Thornton	27,263	70,558	0.39
City and County of Denver	504,993	382,460	1.32
Adams County	215,659	251,973	0.86
Jefferson County	238,252	308,470	0.77

Source: DRCOG 2018 estimates for jobs; American Community Survey 2018 5-yr estimates for Employed Residents

A similar metric, jobs to housing units, shows a relationship that will vary given differences among communities in labor force, social and economic characteristics, transportation linkages, geographical constraints, and political factors. Westminster is characterized by a higher number of non-retail jobs per housing unit than the neighboring communities of Thornton and Arvada. Thornton and Arvada both represent a large source of labor for employers located in Westminster—only Denver represents a larger source of "in-commuters" into the City of Westminster.

Communities elsewhere in the primary market area, such as Broomfield, are characterized by higher jobs-to-housing ratios: Areas with significantly higher jobs-to-housing ratios do not have an adequate amount of housing supply to meet the needs of the local work force. Such areas must import a higher proportion of labor which, all else being equal, tends to generate greater levels of traffic congestion that result from patterns of in-commuting and higher costs of housing.

Although a considerable number of workers do commute for jobs located in Westminster, the city does not currently have the challenges often associated with a disproportionately inadequate supply of local housing relative to local jobs. The 2020 Westminster Business Survey identified challenges finding qualified employees as one of the highest concerns for business owners and managers. A subset of this concern was the availability of employee housing with 57% of business owners and managers concerned about a lack of affordable rental properties, long commutes to and from affordable housing, and also for employees who live with family or friends to save on housing costs. 20% indicated concern that



Orchard Town Center is a regional commercial destination.



one or more of their employees was at risk of becoming homeless. It is recognized that recent housing challenges in Westminster are part of a regional issue, facing all communities across Metro Denver.

# VACANCY RATES

Tables 9 through 12 provide 5-year data on commercial real estate by square footage, type and year. The tables also provide vacancy rates by year. Very little new office or retail space has been constructed since 2015. In addition, the vacancy rates have been relatively stable, generally ranging from 8% to 9%. Significant new industrial space has been added; however, industrial/flex space remains the smallest of the three commercial real estate classes.

Table 5-9.Five-Year Vacancy Rates by Category

Period	Vacant Office (percent of total)	Vacant Retail (percent of total)	Vacant Industrial & Flex (percent of total)
2020 EST	9.3%	9.3%	4.7%
2020 YTD	8.9%	8.8%	4.4%
2019	10.9%	7.2%	4.5%
2018	9.3%	7.0%	7.8%
2017	8.8%	6.9%	4.3%
2016	8.4%	8.1%	4.2%
2015	9.4%	8.1%	7.9%

Source: CoStar

#### Table 5-10. Five-Year Vacancy Rates for Office Uses

Period	Inventory Bldgs	Inventory SF	Vacant SF Total	Vacant Percent Total
2020 EST	-	6,335,872	592,174	9.3%
2020 YTD	190	6,335,872	566,636	8.9%
2019	186	6,277,665	681,836	10.9%
2018	186	6,277,665	583,322	9.3%
2017	185	6,152,665	543,516	8.8%
2016	186	6,185,817	516,960	8.4%
2015	183	6,074,073	568,442	9.4%

Source: CoStar

Alamo Drafthouse Downtown



Period	Inventory Bldgs	Inventory SF	Vacant SF Total	Vacant Percent Total
2020 EST	-	8,942,532	827,310	9.3%
2020 YTD	450	8,942,532	782,888	8.8%
2019	450	8,942,532	641,511	7.2%
2018	444	8,942,335	626,025	7.0%
2017	438	8,907,851	618,539	6.9%
2016	426	8,807,632	713,906	8.1%
2015	418	8,712,223	703,097	8.1%


Table 5-11.Five-Year Vacancy Rates for Retail Uses

Source: CoStar

# Table 5-12. Five-Year Vacancy Rates for Industrial/Flex Uses

Period	Inventory Bldgs	Inventory SF	Vacant SF Total	Vacant Percent Total
2020 EST	-	3,778,187	179,401	4.7%
2020 YTD	126	3,778,187	165,483	4.4%
2019	126	3,778,187	170,420	4.5%
2018	124	3,618,083	281,445	7.8%
2017	117	3,151,802	134,576	4.3%
2016	116	3,135,762	131,690	4.2%
2015	116	3,131,537	248,447	7.9%

Source: CoStar



View from Westminster Heights



# 5.2 FISCAL CHARACTER AND TRENDS

One of the city's strategic goals includes being a financially sustainable government providing excellence in city services. Financial sustainability is essential for the City of Westminster because the city's General Fund is primarily dependent upon a single revenue source: sales and use taxes. National and local economic growth go through cycles that impact tax collections at a local level, and Westminster needs to be prepared to both weather economic downturns and take advantage of economic upturns.

In anticipation of future economic changes, the city has been proactive reviewing revenue opportunities and building up cash reserves. Even amidst the revenue growth and careful planning, tremendous financial demands exist to address aging infrastructure through repair and replacement projects while demand for city services continue. These trends illustrate the need for careful planning and innovative funding approaches to sustain the city's fiscal position in the future in order to continue meeting these community expectations and remain a municipal leader.

Coming out of the Great Recession of late 2007 through 2009, the city made great strides creating and expanding reserves including a General Fund Reserve and General Fund Stabilization Reserve. Simultaneously, efforts were made to diversify the sales tax base with further development across the city in locations such as Orchard Town Center, The Promenade and Shops at Walnut Creek, Downtown Westminster, and Westminster Station. The financial rebound from the Great Recession was protracted over a period of several years.

More recently, the COVID-19 pandemic was an event that unexpectedly and abruptly impacted revenue coming into the city. The city has demonstrated resilience and the ability to navigate the financial challenges caused by the pandemic with both prudent management of staff resources and capital projects, as well as the administration of federal assistance funds to the community. Significant impacts to municipal revenues are expected to occur in the near-term (2020-2021), but econometric models indicate that fiscal health is expected to normalize quickly after the pandemic. Nevertheless, the long-lasting effects of the pandemic on society and consumer behaviors may be more evident in the composition of industry sectors that collect and remit taxes to the city. These impacts will be more closely tracked and managed through strategic plans and annual work plans that are more immediate in nature than the Comprehensive Plan.

In 2018, the city conducted a financial sustainability study that identified a potential structural imbalance where expenses were projected to eventually outpace revenues, assuming no



changes in current city operations or revenue structure. Key recommendations resulting from the 2018 study include:

- 1. Pursue revenue-generating options in order to ensure funding sufficiency to properly maintain critical infrastructure and to maintain service delivery levels;
- 2. Explore revenue-generating options for purposes of diversifying the city's revenue structure and reduce the reliance on sales and use taxes, a variable revenue source that is susceptible to business cycles;
- 3. Evaluate city services, including an analysis of core services compared to additional services; and
- 4. Develop and periodically update a resilient, long-range financial projection as part of its standard business practices.

Meeting these recommendations is achievable, but will take intentional effort and disciplined decision making. As part of long-range financial planning efforts, ongoing communication is necessary to maintain a long-term perspective and clearly understand how today's actions may affect the city years into the future. Integral to long-range financial planning efforts is a focus on coordinated financial policy development, including those that inform reserve levels and debt issuance.

# ECONOMETRIC MODELING AND TAX PROJECTIONS

In 2020, the city's Economic Development Department contracted with the Business Research Division (BRD) from the Leeds School of Business at the University of Colorado Boulder. This section directly incorporates data and analysis from their December 2020 draft report. The BRD created an econometrically derived tax forecast for the City of Westminster to provide tax estimates for the five-year horizon ending in 2025. The five revenue sources the BRD projected include grocery sales, restaurant sales, nongrocery sales, general merchandise sales, automobile use, construction use, other use, and property.

Forecasts of the national indicators that are needed to drive the state and local (Westminster) forecasts are from Moody's Analytics. Under Moody's Scenario 2 that was used to generate the Westminster Baseline scenario, U.S. real GDP is expected to decrease by 3.5% in 2020, but rebound 3.4% in 2021, with moderate to strong growth throughout the rest of the forecast horizon. Job growth remains stalled in 2021 in this scenario, but begins to rebound in 2022, and personal income follows suit.

Totaling the eight revenue sources analyzed by the BRD for the City of Westminster under the Baseline scenario, collections are forecasted to fall by 4.1% in 2020, but grow 5.2% in 2021. Sales tax revenues account for three-quarters of the total, so that the growth patterns in sales tax revenues and the total are similar. The slower growth rate for the total in 2020 is largely due to the decrease in restaurant and general merchandise sales, as well as a sharp drop





Bradburn Village commercial

in use taxes. The eight revenue components combine for a total of \$89 million in 2020 and \$93.6 million in 2021. For the remaining years of the medium-term forecast, total revenue growth is expected to accelerate with growth rates above 4% in every year from 2022 to 2025. By 2025, total collections are predicted to reach \$112.8 million, which is 21.6% higher than in 2019.

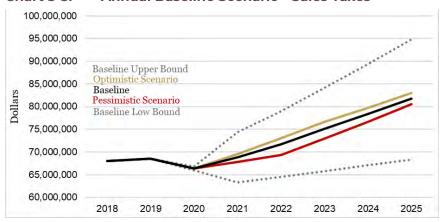
# SALES TAX REVENUES

As shown in Figure 5, some sources of sales tax revenues, such as those from eating and drinking places, show patterns over the past year that depart substantially from other revenue sources, and their trajectories in the future are also likely to differ from those of other components as well. Forecasts are likely to be more accurate and also more informative if the components with unusual recent patterns are modeled and forecasted individually. In particular, separate equations are built into the model for sales tax revenues from eating and drinking places, from food and beverage stores, and for general merchandise, leaving all other sources as a fourth component. General merchandise appears to follow patterns somewhat similar to the fourth component, but there is still some advantage to allowing flexibility in modeling this very large source of revenues.

Under the Baseline scenario the Westminster revenue model predicts that the city will finish 2020 with total sales tax revenues down by 3.1% from 2019 at \$66.4 million. The second quarter is responsible for most of this decline with a 16.3% drop from the first quarter, followed by a strong 19.3% rebound in the third quarter. For the final quarter of 2020, total sales tax collections are expected to decline by 3.7%. Not surprisingly, revenues from eating and drinking establishments suffer the largest percentage decline for the year at -19.1%, while revenues from grocery and beverage stores gained 9.5% over 2019 collections.

Looking towards 2021 the model anticipates a moderate recovery with 3.7% growth in total sales tax revenues, driven by a strong rise in collections from restaurants and bars (+9.6%) and moderate growth in the other primary components of sales tax revenues. This will place total sales tax revenues for 2021 at \$68.9 million, which is within one-half percent of 2019 collections. With recovery by 2021 to the previous 2019 peak, the impact of the pandemic-induced recession on City of Westminster sales tax revenues is short lived. However, the strong 9.6% growth in revenues from eating and drinking places cannot offset the sharper decline of 2020, and this revenue source remains below its 2019 peak until 2023.

From 2022 through 2025, sales taxes will continue to rise at fairly steady rates ranging between four and five percent annual growth in each year. This reflects the steady, moderate growth in Colorado retail sales in the four to five percent range over this period. No residual effects of the pandemic appear in these medium-term forecasts with solid improvement in Colorado labor markets and personal income, especially after 2022. The Pessimistic scenario forecasts weaker sales tax revenues in 2021 and 2022 with growth rates that are 1.6% and 1.8% lower than in the Baseline. Growth in sales tax collections pick up and exceed those of the Baseline in the final three years, but still remain approximately \$1 million below Baseline collections in 2025.



### Chart 5-5. Annual Baseline Scenario - Sales Taxes

# TOTAL TAX REVENUES

As shown in Figure 6, total revenues in 2021 exceed the previous 2019 peak by 1.3%. Then total revenues continue to increase steadily at annual rates of growth in the 4%-6% range. These projections constitute the BRD's most likely case.

The upper bound forecasts of total revenues exhibits dramatically higher growth rates, especially in 2021 with a 15% bounce back from the pandemic-induced recession. This forecast continues through 2025 with very high rates of growth in the roughly 6%-7% range.

On the other side the lower bound forecasts show negative growth for total revenues into 2021, followed by modest positive growth rates ranging between 2.2% and 3.1%. Total revenue collections barely reach their previous 2019 peak by 2025.

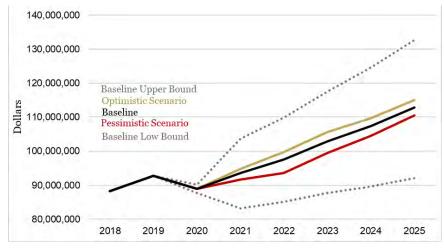



Chart 5-6. Annual Baseline Scenario - Total Taxes





Shoenberg Farm in South Sheridan URA



Westminster Station in South Westminster URA

# 5.3 URBAN RENEWAL AREAS

Urban renewal is a statutory tool to support the redevelopment or rehabilitation of real property in a city through cooperative efforts by private developers and local government. In addressing these barriers to development, urban renewal promotes both private and public investment, leading to job creation, economic development, and increased tax revenue. The formation of an Urban Renewal Area (URA) is governed by Colorado Statute, which defines the criteria for blight designation and establishes the requirement for an urban renewal plan. These plans work in tandem with the Comprehensive Plan to provide vision and direction for redevelopment activities specific to a given URA.

Urban Renewal Areas are administered by the Westminster Economic Development Authority (WEDA), for which city Council members serve as the Board Members. The URA designation allows WEDA to finance capital improvements and land assembly to incentivize redevelopment and improve physical conditions in these designated areas of the city. WEDA collects revenues from property taxes and sales taxes within these areas during the 25year Tax Increment Financing (TIF) period. This revenue can be used on investments that serve a public purpose, such as parks, utilities, and roads, which then helps to bolster additional private investment.

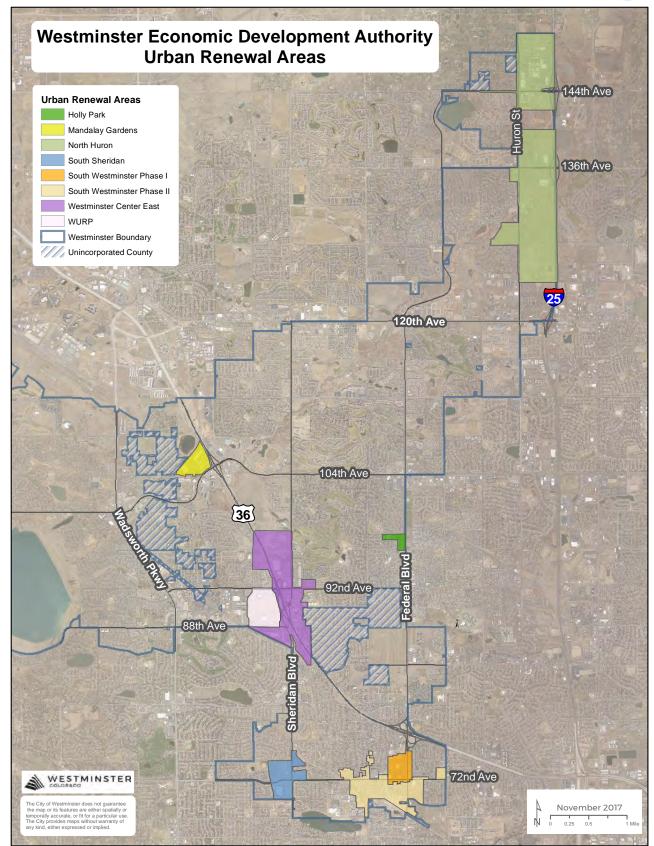
#### Westminster Center Reinvestment Plan Area (WURP)


The purpose of this URA was to redevelop the site formerly known as the Westminster Mall. Formed in 2009, the TIF period was established in 2013 and will run through 2038. It corresponds to the redevelopment Focus Area known as Downtown Westminster, which follows the Downtown Specific Plan. Additionally, this area received designation as a federal Opportunity Zone as part of an investment program created by the Tax Cuts and Jobs Act of 2017, which allows for certain private investments to receive tax benefits.

#### South Westminster


This URA was established in two phases: Phase I was initiated in 1988 and collected its last TIF in 2013, and Phase II TIF ran from 1992 to 2017. It was established to revitalize and redevelop older commercial areas in the general vicinity of West 72nd Avenue and Federal Boulevard. While the first phase focused exclusively on commercial properties, the second covered the industrial area that is now the Focus Area of Westminster Station, which is governed by the Westminster Station Area Specific Plan. Some of the commercial and industrial properties in the Transition Area of Westminster Station were also included in the boundaries of the URA, whereas the residential Harris Park neighborhood was mostly left out. This area is also covered by two Opportunity Zones.







Mandalay Gardens URA



Westminster Center East URA

#### **North Huron**

This is the largest of the urban renewal districts and generally covers the properties between West 124th and West 150th Avenues between I-25 and Huron Street. Historically used for agricultural uses, this area lacked sufficient infrastructure to support the level of development activity desired at these I-25 interchange areas. Established in 2004, the TIF period will end in 2029. This URA corresponds to the North I-25 Focus Area.

#### **Mandalay Gardens**

Established in 2003, this URA was intended for redevelopment of the area generally bound by US 36, Church Ranch Boulevard, and the Burlington Northern Santa Fe (BNSF) railroad line. The TIF period will end in 2028. Commonly known as The Shops at Walnut Creek, a portion of it overlaps with the Church Ranch Focus Area.

#### **South Sheridan**

This URA was formed in 2004, and the TIF will run until 2029. Centered around the commercial intersection of Sheridan Boulevard and West 72nd Avenue near the historic Shoenberg Farm property, it covers properties from West 70th to West 75th Avenues, generally bound by Depew and Xavier Streets. The Walmart property makes up the largest portion of the district.


#### Westminster Center East

Formed in 2003 with TIF expiring in 2028, this district overlaps with the Downtown Westminster Vicinity Transition Area along the southern and eastern boundaries of Downtown, as well as properties to the north. It was established to redevelop the commercial area generally bound by the BNSF railroad line south of Downtown, running north to West 98th Avenue on the west side of Sheridan Boulevard, as well as east of Sheridan Boulevard to Harlan Street up to West 92nd Avenue.

#### **Holly Park**

The smallest of the urban renewal districts, this one was formed for the more traditional type of slum/blight clearance when a partially built residential project was abandoned by the developer and left in unsafe condition that posed a threat to public health and safety. Formed in 2004, the TIF will end in 2029. This 23-acre area along the west side of Federal Boulevard between West 96th and just past West 97th Avenues is proposed for new affordable housing, in keeping with the goals and policies established in the Affordable and Workforce Housing Strategic Plan.





# **OVERVIEW**

For the purposes of this Plan and its goals, the term neighborhood refers to geographic areas tied together by community-identifying elements such as schools, churches, shopping areas, parks, cultures, and/or identifiable boundaries. Within Westminster there are a range of neighborhood types and scales that offer a variety of living environments, housing types, and levels of affordability.

Reflecting broader changes in society, an increasing proportion of housing will need to meet the changing demands for multigenerational, or specialized units, and to provide options for affordable and workforce housing. Contextual and integrated architectural and site design can weave together different uses and housing types to promote diversity and variety to build **Great Neighborhoods**.

# 6.1 COMMUNITY DESIGN & BUILT FORM

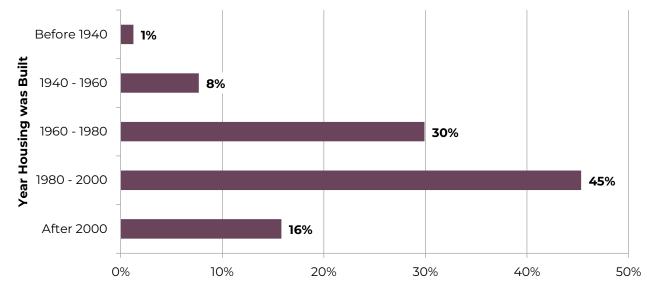
The public realm, including streets, landscape, and buildings comprise the visual and physical fabric of a city. The quality of design and organization of these components directly impacts the perception and experience of a place. From a residential neighborhood to the development along commercial corridors, the design and construction of the built environment plays an important role in the way people live in and experience the city. Neighborhoods that are thoughtfully designed connect people to amenities and services in a safe and equitable way, and, inhabitants are more likely to walk or bike to a destination, enhancing the public life and social fabric of a community. Connecting new development into the surrounding context and existing neighborhood fabric creates the opportunity for longterm community resilience, retained social and economic value, and continued investment over time.

This section provides direction for overall design of the city's built environment in the context of neighborhoods. The goals and policies provide a framework for community design and are further delineated by the design guidelines and standards found in the Westminster Municipal Code (W.M.C.), which may be updated from time to time. General design direction for specific mixed-use and activity centers in the city is provided in chapter 2, Community Places, with further detail provided in specific plans for those areas.



# DISTINCT NEIGHBORHOOD IDENTITY

Westminster is primarily comprised of established and older neighborhoods with nearly 87% of Westminster's homes built before 2000. Much of that was post-war development with modest home sizes and narrow sidewalks reflecting the auto-oriented culture. A later wave of construction in the 1970s and 80s created a built environment that reflects the curvilinear subdivision design typical of that era. Both of these patterns of segregated residential uses will be difficult to adapt to the changing needs of an aging and more diverse population because they create unnecessarily long travel distances to goods and services and limit feasibility for transit. *Westminster Forward* feedback indicates a preference for new neighborhoods to be more walkable and integrated with other uses.





Source: American Community Survey 2019 5yr estimate

Most neighborhoods in Westminster were created through a Planned Unit Development (PUD) process. This provides developers flexibility in housing and neighborhood design reflective of the location and conditions of a particular site. The Preliminary Development Plan (PDP) is the regulating plan for land use and establishes neighborhood design elements that have created the unique character of neighborhoods throughout the city. These include:

- amenities and community gathering locations;
- design standards;
- · landscaping requirements;
- · streetscape requirements;
- views; and
- identity promotion through monuments, public art, and/or retention of historic sites.

#### **GREAT NEIGHBORHOODS**

*Great Neighborhoods* typically have a multitude of characteristics such as:

- Identity shaped by its physical setting, streets, architecture, history, and residents;
- Housing types to support different needs, preferences, and lifestyles;
- Gathering places that may take the form of parks, plazas, sidewalks, shops, or dining establishments;
- Access to services including recreation, education, public safety, and other amenities that support quality of life;
- Proximity to opportunities for retail, personal services, and employment to fulfill daily needs; and
- Mobility options that may include travel by foot, bicycle, transit, or automobile.

The 2004 Comprehensive Plan created the Traditional Mixed-Use Neighborhood Development (TMUND) designation as an option for new neighborhoods to incorporate a mix of housing types, neighborhood businesses and services, parks, community facilities, and a neighborhood focal point, which reflects the planning principles of New Urbanism. Integration of access to and location of amenities are also included in the design of new residential neighborhoods. Bradburn Village is the most wellknown TMUND neighborhood in Westminster. This concept is continued with the 2040 Comprehensive Plan through the Mixed-Use Neighborhoods designation. Regardless of terminology, these planning practices are founded upon historic patterns of land use that have been shown to support enduring communities with a strong social fabric that promotes resiliency.

The remaining inventory of vacant land in Westminster is dominated by smaller parcels by passed by previous developments for various reasons including ownership, limited infrastructure, or other site constraints. Neighborhood planning in Westminster historically involved large subdivisions consisting of hundreds of acres and identified locations for housing, parks, and civic uses, as well as potentially non-residential uses such as neighborhoodserving retail or office sites. With the exception of the 235-acre Pillar of Fire property, there are no remaining opportunities for such large-scale neighborhood planning in Westminster. Therefore, consideration needs to shift to the remaining infill and redevelopment sites and how these locations may connect to the existing fabric in complementary ways. Similarly, with review of proposed future developments, the evaluation will need to shift from considerations of the parcel in question to consideration of the broader surrounding neighborhood context. A general framework for this is the Neighborhood Unit concept introduced in Chapter 3, Land Use & Growth.

The unique parts that collectively form a Neighborhood Unit may be established on different timelines; therefore, the Neighborhood Unit concept can be used to evaluate infill development and the degree to which proposals complement the area in support of the **Thriving Community** and **Great Neighborhoods** guiding principles. Bringing smaller neighborhood elements together is what creates a distinct sense of place that gives a community an identity. It is often found that residents in vibrant, active neighborhoods are more likely to support local businesses, work together to solve neighborhood issues, and contribute more to the local community.

Implicit in the Neighborhood Unit concept is a community that works for all. The concept of 8/80 cities are becoming increasingly popular around the world. The 8/80 paradigm espouses that if communities are designed to work well for an 8-year old and an 80-year old, then wellbeing for the greater population can be achieved. 8/80 cities improve the quality of life for people in cities by bringing different populations together to enhance the built environment, resulting in more vibrant, healthy, and equitable communities.



### **Neighborhood Services**

Neighborhood Services help maintain community safety and appearance, enhancing the quality of life for Westminster residents. With the care and attention that the community has placed into the development of distinctive neighborhoods, an equal or greater level of attention is necessary to maintain these places for future generations. Currently, various types of neighborhood services are maintained by multiple city departments including the City Manager's Office; Community Development; Economic Development; Parks, Recreation and Libraries; Police; and Public Works and Utilities. Services cover many areas such as responses to complaints and enforcing code compliance, housing and utility assistance, small business support, landscape and streetscape improvements, and animal control.

The city maintains a responsive code enforcement program that works closely within the community to protect public health, safety, and welfare by enforcing city codes related to property standards, nuisance issues, and land use violations. They also enhance the neighborhood quality of life through education, guidance, and community engagement and programming. Continuation of these activities will maintain and sustain Westminster's **Great Neighborhoods**.

A high level of engagement in neighborhoods also promotes the sense of community cohesion that residents appreciate and value. Throughout Westminster's neighborhoods, there are over 130 registered Homeowners Associations (HOAs) and various neighborhood organizations. The neighborhood registration service helps the city communicate with residents on development-related matters and other city services and programs.

Neighborhood services programs in the Colorado Front Range also typically include various types of enhancement or beautification programs, capacity building for neighborhood associations, and support for special events.



Neighborhood Services

#### 8/80 PARADIGM

8/80 cities prioritize people's well-being. It is grounded in the belief that if everything we do in our public spaces is great for an 8 year old and an 80 year old, then it will be great for all people. 8/80 cities strive to improve the quality of life by bringing residents together to enhance mobility and public space resulting in vibrant, healthy, and equitable communities.



Westminster Station Facilities



# 6.2 HOUSING DIVERSITY

Westminster neighborhoods are mainly comprised of lower density housing, making up roughly one-third of the city's land area. Having a variety of architectural styles and housing typologies within a neighborhood provides interest to the built environment and the opportunity for different generations to live in close proximity to one another. Providing housing choices also allows people to stay in the same neighborhood as their housing needs change throughout their life. Having long-term residents in a neighborhood also brings stability and cohesion.

# **HOUSING NEEDS**

It is important for the city to consider planning for economic mobility, social equity, increased community investment, improved sustainability, and maintaining the desirability of Westminster as a place to live, work, learn, and do business. Studies have consistently shown that stabilizing housing costs facilitates upward mobility and reduced long-term public sector costs in services. Further, households in stable housing environments are more likely to spend money in the local economy. From a fiscal perspective, there is also a benefit to local jurisdictions when commuting can be reduced with workers able to live closer to places of employment.

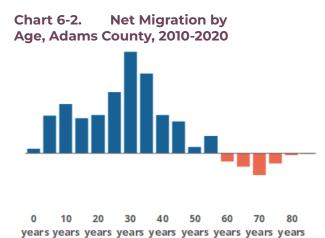
As housing costs continue to outpace wage growth and demographics change, the city will need to respond with policies and actions that serve all members of the community. According to the 2017 and 2020 Housing Needs Assessments, the future of housing in Westminster will be heavily influenced by formation of households by millennials, retired persons, and aging baby boomers; shifts in housing composition and employment growth; and relative affordability compared to the Denver Metro region.

Westminster has made a strong commitment to support investments in affordable housing options and to the diversification of product types throughout the community. The city completed an Affordable and Workforce Housing Strategic Plan (2017), which outlines policies with strategies and action items to work toward meeting current and future needs for renters, homeowners, and vulnerable populations. A Housing Task Force, made up of industry professionals, housing advocates, and elected leaders, was used to guide development of the Affordable and Workforce Housing Strategic Plan. Many issues identified in the plan touched on the city's development and design requirements. In addition to considerations for the Comprehensive Plan, specific development requirements need to be revisited to allow attainment of this goal.

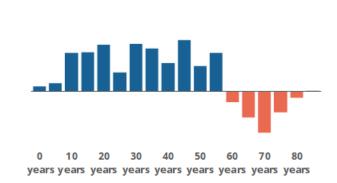


#### **Housing Affordability**

A gap analysis of current conditions and unmet housing needs for renters, homeowners, and senior and disabled populations provides the rationale for Westminster's approach to addressing these issues into the future. While overall population growth in the city has been relatively low over the past decade, there has been a shift in age cohorts and the income levels of renters that have had an influence on both housing availability and affordability. Despite the national increase in the number of adults over age 65, Metro Denver and Westminster have seen an influx of millennials, a number of whom have high incomes and choose rental housing options. The number of residents living in Westminster and commuting to work in other cities, such as Denver and Boulder, has also gone up sharply. Together, these trends have lowered the poverty rate while also reducing the availability of unrestricted affordable units and widening the disparities between different income groups.







#### Table 6-1. Income Shifts in Westminster, 2015-2018

	2015		2018		2015-2018 Numerical	2015-2018 Percentage
	Number	Percent	Number	Percent	Change	Change
Total Households	42,844		46,002		3,158	7%
Owners						
Less than \$25,000	1,724	8%	1,772	496	48	3%
\$25,000 to \$50,000	4,873	1196	5,010	1 196	137	3%
\$50,000 to \$75,000	4,820	13%	4,771	1 096	-49	-196
\$75,000 to \$100,000	4,415	12%	4,234	9%	-181	-4%
\$100,000 or more	12,134	20%	12,395	27%	261	2%
Total	27,966	64%	28,182	61%	216	1%
Renters						
Less than \$25,000	4,353	1196	3,526	896	-827	-19%
\$25,000 to \$50,000	3,547	11%	5,206	1 196	1,659	47%
\$50,000 to \$75,000	3,158	9%	4,065	9%	907	29%
\$75,000 to \$100,000	1,310	3%	1,059	2%	-251	-19%
\$100,000 or more	2,510	2%	3,964	9%	1,454	58%
Total	14,878	36%	17,820	39%	2,942	20%

Source: Westminster Housing Needs Assessment; 2015 and 2018 ACS; and Colorado Department of Local Affairs

#### HOUSING COST BURDEN

Cost burden exists when households pay more than 30 percent of their gross household income for housing costs. Housing costs include the rent or mortgage payment, homeowners' association (HOA) fees, utilities, mortgage insurance, renter or homeowner insurance, and property taxes. Cost burden does not take into account transportation costs.



Households paying >30% for housing are **"cost burdened"** 



Households paying >50% for housing are "severely cost burdened"

(Housing Market Analysis & Needs Assessment 2020)

Recent data gathered from the 2020 Housing Needs Assessment identified several critical areas to address: availability of deeply affordable units, opportunities for home ownership for low- to moderate-income buyers, attention to the special needs of the senior and disabled populations, and dispersion of affordable housing citywide. In general, the city has very few areas of concentrated poverty, but where poverty rates are highest, there is a correlation with single-parent households, higher numbers of Limited English Proficiency (LEP) populations, and ethnic concentrations. All of which suggest a need for other supportive community and neighborhood resources paired with affordable housing.

In general, renters are carrying a greater cost burden than homeowners with 51 percent of renter households compared to 26 percent of owner households. However, since 2015 the cost burden has increased for owner-occupied households and decreased for renters. This is reflective of incomes being outpaced by home prices at a rate of 35% to 1.7% and identifies a need for policies that enable development of a greater diversity of housing types and price points.

		20	18	2015-2018	Change
Household Income		Owner	Renter	Owner	Renter
Total Households					
Less than \$20,000		1,306	2,254	-64	-454
\$20,000 to \$34,999		1,809	1,770	75	-968
\$35,000 to \$49,999		3,523	4,038	27	1,821
\$50,000 to \$74,999		4,771	4,065	-39	911
\$75,000 or more		16,629	4,978	73	1,154
	Total	28,182	17,820	216	2,942
Cost Burdamad Hou	sahoids				
Less than \$20,000		1,111	2,126	-64	-448
\$20,000 to \$34,999		1,333	1,655	606	-889
\$35,000 to \$49,999		1,655	3,136	33	1,425
\$50,000 to \$74,999		1,673	1,960	722	859
\$75,000 or more		1,497	130	882	-93
	Total	7,269	9,007	2,179	854
Percent Cost Burde	med				
Less than \$20,000		85%	94%	-196	-196
\$20,000 to \$34,999		74%	94%	32%	196
\$35,000 to \$49,999		47%	78%	196	0%
\$50,000 to \$74,999		35%	48%	1596	1396
\$75,000 or more		996	396	596	-396
	Total	26%	51%	8%	-49%

Table 6-2.Cost Burden by Income and Tenure

Source: Housing Market Analysis & Needs Assessment 2020; ACS 2018



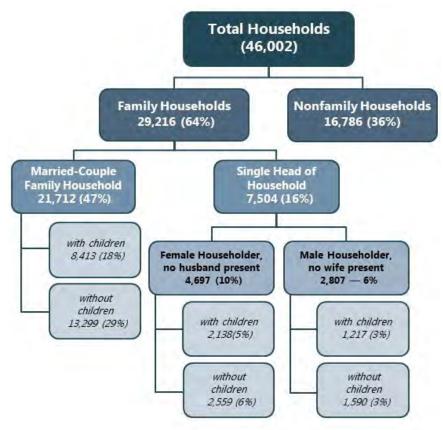
		5	
	All Households	Owners	Renters
Median Household Income			
2000	\$56,429	\$63,870	\$41,040
2015	\$70,212	\$87,578	\$45,858
2018	\$71,626	\$89,041	\$50,859
Percent Change in MHI			
2000 to 2018	27%	39%	24%
2015 to 2018	2%	1.7%	11%

#### Table 6-3. Median Household Income by Tenure

Source: Housing Market Analysis & Needs Assessment 2020; 2000 Census; 2015 and 2018 ACS

One of the recommendations related to land use in the Affordable and Workforce Housing Strategic Plan was an allowance for accessory dwelling units (ADUs). Appropriate standards for ADUs would be necessary to garner community support, but the provision of ADUs could supplement solutions for multigenerational housing and a continuum of care for seniors, for which demand is increasing.





Source: Housing Market Analysis & Needs Assessment 2020; ACS 2018





Keystone Place at Legacy Ridge

#### **Senior Needs**

The creation of additional senior housing requires policy considerations in the Comprehensive Plan, as well as in the city's development requirements. The fastest growing age cohort between 2000 and 2018 were those 60 to 75 years old, increasing by over 9,000 residents. However, the 2020 Housing Needs Assessment reflected an out-migration of this age group, which may be indicative of a need for accessible, affordable senior housing. Opportunities will need to be considered including "downsizing" to different product types, as well as opportunities to support a continuum of care from independent living to assisted living to transitional facilities. Westminster has historically promoted senior housing within and among residential neighborhoods to allow seniors to feel part of the community and to be adjacent to housing where families may live that support seniors. Other locational considerations for senior housing, where many residents may not have access to a vehicle, including proximity to senior services programs, medical facilities and public facilities such as libraries and recreation centers.

#### **Missing Middle**

"Missing middle" housing is identified in the Affordable and Workforce Housing Strategic Plan as a strategy to meet current and future demographic needs. Most residential development focuses on low density, single-family development under 5 units per acre, or multifamily development with densities over 15 units per acre. In the "middle" is a housing type often overlooked, but important for young families, middle-income workers, and downsizing empty-nesters. The typologies of "missing middle" housing include townhomes, clustered cottages, paired homes, and triplex/fourplex units, as well as small-scale courtyard apartments. A balanced approach that carefully weaves missing middle housing within other types of development creates a more diverse and sustainable approach to housing opportunities.

#### Figure 6-2. Illustration of Missing Middle Housing





#### **Additional Housing Needs**

Finally, the city recognizes housing for persons who have special needs, temporary or long-term mental and physical health conditions, or who may be homeless and striving to attain self-sufficiency merits additional consideration and thoughtful planning. The city, working in partnership with service agencies, non-profit organizations, and the community, should identify avenues to provide permanent supportive housing, transitional housing, and seasonal sheltering for these populations to retain the ability to live safely and with human dignity. Meeting the need for this type of housing in the community, while also meeting the goal to maintain **Great Neighborhoods**, will be addressed by ensuring locations are evaluated relative to the necessary supportive resources and connections to health and human services.

## 6.3 IDENTITY & GATEWAYS

Westminster is a unique community with an extensive amenity infrastructure—from its trails and open spaces to its distinctive civic venues and activity centers. Ensuring the city's character and identity are visible at the city's edges and gateways is equally as important as the internal composition of the city. Establishing a strong identity within the Denver metro area begins with the city's visual presence along major transportation corridors, including freeways and regional arterials.

#### STREETSCAPE DESIGN

Street design influences the perception of the city. Regardless of mode of transportation, residents, workers, and visitors must travel on streets—the experience on these streets is often the first impression of a community. The combination of street design, level of comfort and ease of travel, and the quality and character of development along the street edge all have an impact on how the city is perceived. Many of Westminster's major arterials have been designed or improved with high-quality streetscape schemes. These streets incorporate landscaped medians, decorative street lights, and "amenity zones" with a detached sidewalk and landscaping along the edge of the street. Recently, the city has embraced Compete Streets concepts to enable safe use and mobility for all users, including people of all ages and abilities, and regardless of whether they are travelling as drivers, pedestrians, bicyclists, or by transit. As new development occurs throughout the city, including infill and redevelopment in older areas, there will be opportunities for improving streetscape design and further deployment of Complete Streets concepts further identified in the Transportation & Mobility Plan.

As streetscape improvements are implemented, Westminster's multimodal street network will become an extension of the community's identity and character, with enhanced transit



104th Avenue



100th Avenue and Sheridan Boulevard



108th Avenue and Wadsworth Parkway



82nd and Lowell Boulevard



Standley Lake

stops, distinctive lighting and pedestrian furnishings, bicycle facilities, and public art, where appropriate. These improvements are a distinct opportunity to underline gateway locations and distinguish the city from other communities.

#### GATEWAYS

Gateways can promote identity of the community and distinct areas within the community. Gateways can take many forms, whether identification markers such as monuments or signage, public art, the strategic placement of a landmark or building, or civic space. The city has established gateway signage as shown in Map 7-2 and identification markers at most major gateways and has worked to create distinctive bridges along major arterials and highways like US 36 and I-25. New gateway elements may be appropriate to highlight Westminster's distinct neighborhoods and business districts. Placement of high-intensity development at key gateway locations will be encouraged to create a physical and visual presence that signifies the arrival into a unique subarea.

#### VIEWS

Scenic vistas to the mountains, Downtown Denver, or the city's open spaces resulting from the city's varied topography are a key element of Westminster's identity. Views are enjoyed from most areas of the city, although the best publicly-accessible views are found at points along many of the city's arterial streets and open spaces.

View corridors are not intended to preserve views from private properties or individual buildings, but rather, from the public realm, including the street network, trails, open spaces, and public facilities. Areas with a designated view corridor may be subject to additional setback requirements, height restrictions, and modified perimeter landscaping or site configurations to ensure that new development will not restrict views. Development proposed within these corridor areas will be evaluated to preserve views from the public realm wherever possible.

## 6.4 HISTORIC PRESERVATION

Westminster is a mature city with most development occurring from approximately 1960 to 2000 with few remaining lands for new growth and limited annexation opportunities. The city routinely looks inward to recognize and preserve unique spaces that contribute to community identity.

Westminster's first settler established his farm in what is now the Harris Park Neighborhood in 1863. Soon, others began to move into the area. One early settler was Edward Bruce Bowles, who arrived in 1870. His red brick home at the corner of West 72nd Avenue and Newton Street is now listed on the National Register of Historic Places.

In 1890, the village of DeSpain Junction was renamed Harris (after real estate developer CJ Harris)—the vestiges of which are present today as the Harris Park neighborhood in the vicinity of West 73rd Avenue and Bradburn Boulevard. The city officially incorporated in 1911, at which time the name was changed to Westminster, after Westminster University that was founded in 1908. As the City of Westminster expanded, other ranch and farm homesteads were folded into the city limits including the Town of Semper, Mandalay Gardens (Church Ranch), and portions of the Westminster University (now known as the Pillar of Fire) property.

In 2003, the Westminster city Council established the Historic Landmark Board and adopted the Historic Preservation Ordinance. Since that time, the city has been actively involved in identifying and partnering to preserve and restore many historic artifacts, buildings, and property. While historic preservation efforts seek to preserve elements of the city's past, they also



Westminster Plaza Photo credit: Joyner



Westminster University



Turnpike Construction Photo credit: Carnegie Library for Local History in Boulder

promote the evolving culture of the community as the city grows and changes. For example, in Historic Westminster, the Harris Park area has seen investment by the city in preservation and restoration of historic buildings and giving recognition to artifacts, stories, and structures lost over the years. These efforts are integral to the city's pursuit of revitalization in the historic neighborhood. The recognition of the area's history combined with historic preservation efforts has made the neighborhood an attractive location for artists to live and/or conduct business, contributing to the revitalization of the area into a dynamic, eclectic, and diverse mixed-use neighborhood and local destination. As a means of attracting new investment and development activity in the Harris Park area, the city continues to prepare and implement planning tools to promote and facilitate such activity. Key initiatives include designation of the Historic Westminster Arts District in the area and creation of design guidelines for historically sensitive infill development and renovation.

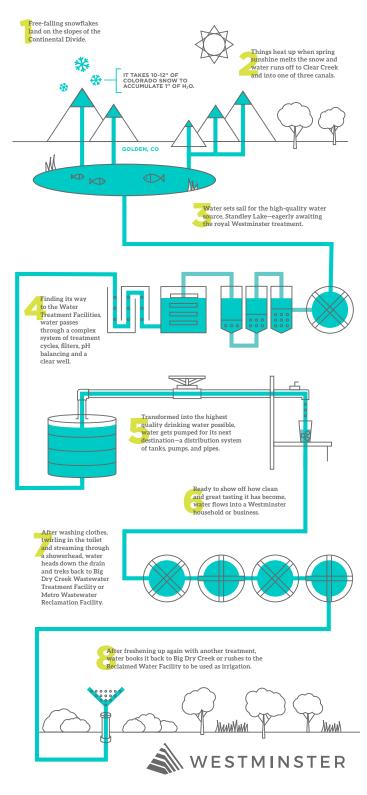
The city's historic preservation efforts also incorporate preservation and reuse of historic and cultural remains, from the Shoenberg Farm to the Ranch Open Space and its barn structure. The city intends to continue to support and encourage sustainable design and historically sensitive adaptive reuse throughout the community, with city-led building and planning efforts serving as an example for private development.



Lower Church Lake Barn and Silo

# 7.0 Unitres and Resources

## WHERE DOES YOUR WATER WANDER?



#### **OVERVIEW**

A key focus of the Comprehensive Plan is to ensure that the city is able to continue to provide adequate water supply and delivery to the Westminster community as it continues to grow in population and development intensity. This is embodied in both the **Healthy Places** and **Managed Growth** guiding principles. Water availability and utility infrastructure are essential considerations of future land use choices moving forward. Utility sizing and availability will also be important for higher-intensity redevelopment areas.

As a full service community, Westminster owns and maintains its own water. and, stormwater utilities, wastewater The associated infrastructure system is valued at over \$4 billion, plus a water supply portfolio valued at \$1 billion. This system includes water treatment plants, wastewater treatment. а reclaimed water system, hundreds of stormwater treatment ponds, thousands of miles of pipes, fire hydrants, pumps, tanks, valves, and other critical infrastructure to ensure exceptional water. wastewater. and stormwater service for the entire city.

Provision of utilities and services outside of the city's purview, such as solid waste, energy, and telecommunications, will be evaluated for adequacy and potential improvements as new development is proposed.

Through recent and ongoing utility planning efforts, Westminster hopes to harness momentum to promote water smart principles and increase sustainable planning. These goals will be balanced with the need to address current market challenges while allowing enough flexibility to accommodate future market trends. The Comprehensive Plan and companion plans, such as the Water Supply Plan, Sustainability Plan, and Unified Development Code (UDC), should continue to be evaluated and updated as needed to ensure alignment.

## 7.1 WATER SUPPLY

Water supply, treatment, and distribution are essential elements of Westminster's high quality of life and services. Ensuring that all residents and businesses in the city have access to high-quality water service, even in periods of drought, is a necessity for both existing and future development in the city. As Westminster intensifies and builds out, and cost of purchase of water rights continues to rise, maintaining a water supply to meet demand will be a key focus of land use and water supply planning. Water security depends upon appreciation of the semi-arid environment and responsible management of water resources. In 2015, the Colorado Water Conservation Board has completed a statewide analysis identifying the State's water gap by 2050. This gap is estimated between 2.5 and 7.5 million acre-feet depending on the modeling scenario. For perspective, Westminster uses 20,000 to 23,000 acre-feet. The Clear Creek Basin, where most of Westminster's water originates, is already almost entirely converted to municipal use. There are no significant water supplies remaining to purchase. With water shortfalls expected state-wide and limited ability to purchase new water supplies, it is critical to ensure development occurs thoughtfully and in close coordination with water resources.

#### WATER SUPPLY PLAN

The Westminster Comprehensive Plan and Water Supply Plan are closely correlated and the city's development standards provide one of the primary implementation tools. Concurrent updates to these documents ensure these efforts are aligned to appropriately address water supply and infrastructure resources. Marrying the demand associated with development shown in the Comprehensive Plan to water supply modeling efforts has resulted in an integrated planning document.

The primary goal of the Water Supply Plan is to ensure the city has reliable, high-quality water supplies available for current and future customers as the city builds out. As part of this effort, multiple development scenarios were evaluated for the impact to water supply, to ensure that the Comprehensive Plan's Future Land Use Diagram can be successfully served by the city's buildout water supply. Water supply modeling has also been analyzed in conjunction with water quality models to not only ensure reliability in the quantity of water but also ensure that the water is of highquality and fully compliant with applicable regulations.

The Water Supply Plan is driven by two primary factors: available water supply, and the amount and type of water demand on the system both today and into the future. Assumptions regarding climate change, conservation awareness, and system efficiencies are also variables evaluated with water supply. Low snowpack and watershed degradation due to wildfire, invasive species, and other factors have the potential to reduce the quantity and quality of the water supply. Recently, there have been significant



Water Taste Test at Westminster Forward Event

enhancements to the water supply model on the supply side of the equation. The model has been updated with the newest, best information available on the city's facilities, water rights, and Clear Creek water availability and quality.

#### CONSERVATION

Westminster has actively promoted water conservation and efficiency for nearly 45 years, and will continue promoting smart water use and water-wise development for all residents and businesses. Over time, the city's water conservation program offerings have changed to adapt to changing regulations, social norms, and water use patterns.

Moving forward the focus is on: 1) modeling water use efficiency at all municipal-owned buildings, parks, and golf courses; 2) improving indoor efficiency for low-income and multi-family residential properties; and 3) improving outdoor efficiency for single-family residential customers. About half of the city's treated drinking water is used outdoors for irrigation purposes, so the following programs are offered to help customers manage their water bill and outdoor use:

- · Free irrigation system consultations,
- · Water-wise garden kit discounts,
- · Grass to Garden landscape remodel assistance, and
- · Lawn removal service

To further promote conservation, as part of the effort to update Westminster Municipal Code, the city has identified proposed landscape ordinance updates, including standards for droughttolerant and native plantings. By planning ahead for future drought conditions, appropriate landscaping techniques will improve resiliency for lawns, gardens, street trees, and park facilities.



## 7.2 SYSTEM OPERATIONS & CONSIDERATIONS

#### WASTEWATER INFRASTRUCTURE

Indoor water use is closely tied to wastewater creation and sewer flows to the point where it can often be used as a proxy for sewer infrastructure demands, and vice versa. The main difference is that potable water rights and availability can generally be transferred across the whole city, but sewer pipes must be sized according to local demand.

Over \$20M in improvements to the Little Dry Creek sewer interceptor are complete and thus establish a finite capacity within the basin for the long term. Two Focus Areas are entirely located within Little Dry Creek basin—Downtown and the Station Area, and a portion of the Brookhill Focus Area flows to Little Dry Creek sewer basin. The Little Dry Creek Interceptor Sewer has been sized to accommodate planned development according to the 2013 Comprehensive Plan. Land uses projected in the 2040 Comprehensive Plan have been coordinated to benefit from the significant investment.

The Big Dry Creek Interceptor Sewer project will address critical sanitary sewer capacity issues in the area of the city generally north of 92nd Ave. The base project for Big Dry Creek was an identified 4.5 miles of interceptor in need of replacement located between Church Ranch and the Big Dry Creek Wastewater Treatment Facility (BDCWWTF), located at 132nd Ave and Huron St. Significant land use changes further upstream may be limited by capacity of tributary sewer interceptors. For example, while interceptor improvements between Church Ranch and the BDCWWTF may allow additional capacity in locations such as the Church Ranch Focus Area in this section, significant changes in land use resulting in increased sewer flows where these sites are served by tributary lines in the outer edges of the service area such as along Simms or near Standley Lake may not be possible.

The BDCWWTF treats an average of seven million gallons of wastewater per day from the northern two-thirds of the city. Recent work on the facility includes a new dewatering operation. The biosolids by-product produced during the treatment process is stabilized, thickened, and beneficially utilized as a soil supplement and fertilizer on permitted farms fields in the eastern part of Colorado. This project improves the efficiency of the overall solids management program, resulting in more efficient plant operations, reduced truck traffic, and improved farm operations. Future projects at BDCWWTF will be regulation driven due to more stringent regulations to improve water quality of receiving waters. Finally, both the amount of flow and the amount of solids sent to the facility, must be evaluated to ensure that the treatment capacity at BDCWWTF will be sufficient to meet buildout demands.



Reclaim Water System



Semper Water Treatment Plant

#### WATER TREATMENT FACILITIES

The City of Westminster has two water treatment facilities that produce drinking water that continually meets or exceeds all state and federal drinking water quality standards. The facilities are designed to remove dissolved and suspended solids, manganese, iron, offensive tastes and odors and pathogenic micro-organisms. The Northwest Water Treatment Facility is capable of treating up to 15 million gallons per day using state-of-the-art membrane micro-filtration. The Semper Water Treatment Facility is capable of treating 44 million gallons per day using conventional filtration technology.

The City is currently in a long-term planning project to replace the city's aging Semper Water Treatment Facility and ensure highquality drinking water for our community now and into the future. A safe and reliable drinking water system is one of Westminster's greatest assets. The community is fortunate to enjoy a high-quality water supply originating in the Rocky Mountains. As Westminster and all of the Front Range continues to grow, responsible planning for the needs of future generations is critical to promote the same quality of life as exists today.

Like any complex system, Westminster's water distribution system requires continuous maintenance and planned upgrades. As Westminster's current drinking water system continues to age, it becomes more expensive to maintain and increasingly vulnerable to threats posed by drought, invasive species, and wildfire.

Semper Water Treatment Facility has served the Westminster community for over 50 years and has the ability to continue providing high-quality drinking water for 15 to 20 more years. In recognition of the need to plan ahead, in 2015 the city-initiated planning for a new drinking water treatment facility to meet the needs of our current and future generations who rely on this essential public service. Future decommissioning of Semper should be considered in the context of the Brookhill Focus Area and other municipal facility needs that exist in the area.

A new drinking water facility using advanced technology will provide:

- Greater resiliency in times of challenging treatment, such as a wildfire in our watershed.
- · Greater flexibility to adapt to changing regulatory standards.
- Greater security to address future shortages in our water supply.
- Greater opportunities for environmental sustainability and resource stewardship.

Planning for a new water treatment plant began in early 2018 with the goal of identifying the best location for the city's new drinking water treatment facility. The site selection phase has been completed, identifying a site near 98th Ave and Westminster Blvd., and design work is underway to be followed by the construction phases. The facility will need to be considered in the context of the Church Ranch Focus Area and compatible with adjacent open space lands.



## 7.3 FEASIBILITY OF FUTURE INFRASTRUCTURE & SERVICE COSTS

The city's Utility Fund is an enterprise fund established to ensure that customer rates and fees are directly invested in the water and wastewater system and segregated from the city's General Fund. The utility fund has only two sources of revenue: customer rates and tap fees. The Utility's rates and fees are charged to customers to recover the costs of providing drinking water and wastewater services. The balance and appropriate setting of these rates and fees is crucial to the short- and long-term sustainability of the Utility Fund.

Water and sewer rates pay for the costs to operate and maintain the Utility, including the costs for labor, chemicals, parts, and contracts. Rates also pay for personnel benefits, debt service (the principal and interest payments due for debt issued to fund projects), and a portion of the costs to repair/replace parts of the utility system.

Tap fees are charged to new utility customers to connect to the city's water and wastewater systems, and are based on the current value and size of the water and sewer utility systems and on the value of the city's water rights portfolio. These fees generally follow the philosophy that growth pays for growth, therefore tap fee revenues are intended to pay for improvements to the Utility and to purchase water supplies. Occasionally when the success of a development requires off-site utility improvements to water or sewer, the development must also pay for those improvements.

All utilities must deal with the reality that while the vast majority of costs are fixed, the vast majority of revenue is variable. Water sales are impacted by climate, including rain and drought, and water and sewer tap fees are impacted by the timing and amount of development in the city. Westminster adopted a set of financial policies in 2006 to address this revenue variability. A cost of service study was completed in 2018 that resulted in updated policies, adopted by city Council. As the city approaches buildout, the Utility will gradually increase its reliance on rate revenue as fewer tap fees for new developments are sold. This strategy will allow the Utility to remain sustainable into the future.

Westminster's population has increased significantly since the water and wastewater utilities were first created, and the Utility has required improvements over time to meet that growth. Improvements are also needed in anticipation of future growth and ongoing repair and replacement work required to keep an aging water and sewer utility system functioning. Over time, the utility system will continue to depreciate and will need additional repairs. City staff regularly performs a robust "eyes on all assets" review. This comprehensive and time-intensive effort provides staff with solid data regarding the condition and anticipated repair/replacement cost of the Utility's capital assets to best inform the rate and tap fee recommendations.

The city has experienced both a significant growth in new customers and major changes in water use patterns by its customers such as more compact development, revitalization of older neighborhoods and an increase in restaurants and microbreweries. These changes affect the amounts of revenue collected by different customer classes and by customers within a given class of customers.





## 7.4 STORMWATER QUALITY

The City of Westminster is located within the South Platte River basin with 69 miles of tributary drainageways running through the city. Major drainageways that are tributary to the South Platte basin include Big Dry Creek, Little Dry Creek, and Walnut Creek. Defined and regulated floodplains are located along all of these drainageways, providing a riparian environment of wetlands, water bodies, and natural drainage areas that also provide important wildlife habitat and which protect source water from pollutants. The city continues to identify opportunities to improve drainage and flood control citywide—an effort that will become more essential as the city builds out and intensifies in already urbanized areas. Unlike the wastewater system, the city's stormwater system largely goes untreated before it is discharged into drainageways.

#### STORMWATER MANAGEMENT

The city has a stormwater utility enterprise that protects people, property and the environment through floodplain management, federal and state permit compliance, capital improvement projects and, infrastructure repair and replacement. The existing drainage system in Westminster is comprised of an integrated system of treatment ponds, curbside gutters, underground storm sewer pipes, drainage ditches, lakes, open channels, and natural creeks. The city generally maintains drainage facilities within the public right-of-way, on public easements, and on property owned by the city such as Open Space. Components of the drainage system on private property, or within private drainage easements, are maintained by the underlying property owner, metropolitan service district, homeowner association or other private party. As a Phase II Municipal Separate Storm Sewer System (MS4) community within the federally regulated National Pollutant Discharge Elimination System (NPDES) program, the city is required to comply with Federal Clean Water Act laws and the State issued stormwater discharge permit.

On a regional level, the City of Westminster falls within the Mile High Flood District (MHFD) and actively participates with MHFD on major drainageway planning. These plans have been adopted by the city with several proposed capital improvement projects having already been constructed or under design. Any new development that falls within a drainageway shown on a master plan will be required to follow MHFD criteria for the design and construction of such facilities. Upon approval, MHFD will assume long term maintenance of the drainageway. In general, the city seeks to consolidate treatment facilities that feed into regional drainageways, particularly when serving higher density development. As the city becomes denser, planning impacts and improvements to the city's drainage system, as well as opportunities for expansion, will be evaluated and implemented in concert with new development.

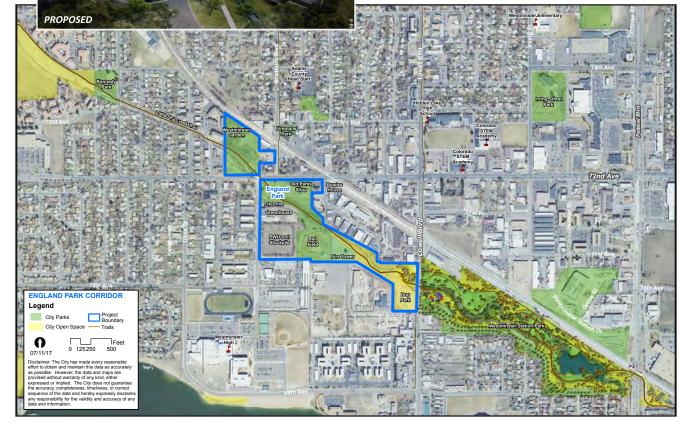






#### FLOOD CONTROL

Flood control is one of the key elements of the city's stormwater management planning efforts. The probability of future flood events will be influenced by water storage in the city's reservoirs and the rate and amount of rainfall. Flood waters are managed as part of the overall stormwater drainage system. The city partners with the MHFD and Federal Emergency Management Agency (FEMA) for mapping of floodplains. Development and/ or additions of fill material within identified floodplains is not permitted. For several decades, the city has prohibited or severely limited development within the 1 percent annual chance flood area, commonly referred to as the 100-year floodplain, including grading to modify the floodplain. Based on the city's flood control measures and infrastructure facilities, Westminster has a Class 6 rating through the FEMA Community Rating System (CRS) program—one of the highest ratings in the state. The Class 6 rating allows Westminster residents up to a 20 percent reduction on flood insurance











Painted Stormwater Drains

premiums for properties located in floodplains, and up to 10 percent reduction on flood insurance premiums for properties located outside of the floodplain.

Over 80 percent of lands located within 100-year floodplains are within city-owned open space. This is most evident in the wide Big Dry Creek Open Space system and its network of trails from Standley Lake to Interstate 25. Little Dry Creek in the southern section of the city is managed from flood hazards by channel improvements and open spaces, most notably the recently completed Westminster Station Park.

#### STORMWATER CAPITAL IMPROVEMENTS

Capital improvements are typically a physically constructed stormwater infrastructure project. These projects fall into a wide range of improvements that can be large regional flood control basins like at Westminster Station or repair of a sink hole caused by a collapsed pipe or even removing an illicit connection that dumps pollutants into the storm pipe system. The city makes annual requests of MHFD to leverage matching capital project funds for major drainageway improvements. Since the MHFD was created in 1969 the city has received tens of millions of dollars in matching funds from them and has performed dozens of capital projects on the 69 miles of creeks running through the city.


#### STORMWATER PERMIT COMPLIANCE

The city is required by Federal Clean Water Act and State of Colorado water quality regulations to comply with a stormwater discharge permit and report on those activities annually. Permit requirements are broken into five sections of compliance each with their own specific requirements. Permit sections include public education and outreach, construction site discharges, post-construction treatment, municipal operations and, illicit discharges. These sections require city staff to perform educational outreach activities to inform the public about stormwater pollution, to inspect, document and enforce construction site pollution runoff controls, require treatment facilities to be installed with each new development or redevelopment site, maintain good housekeeping, pollutant runoff controls, inspections and record keeping at all municipal facilities and, have an active program to investigate, remove and legally enforce upon any illegal connection made to the stormwater collection system. Reports on these activities are required to be provided to the State Water Quality Control Division annually with penalties for noncompliance with any of these permit terms being \$1,000 per day per violation.



#### STORMWATER INFRASTRUCTURE MANAGEMENT

As introduced above, most of the city's utility infrastructure was installed in the 1970s. Stormwater infrastructure follows that same timeline with a couple notable deviations. Flood control historically was a practical issue. The early pioneers had no choice but to manage drainage in the arid west where flash flooding is common. In the early days, diversions were created and pipes were installed mostly to alleviate as much of the flash flooding as was possible. Today, development and redevelopment are required to design and install stormwater infrastructure much different than the pioneers. Those early residents of the city installed inlets, pipes, manholes and outlets well over 50 years ago just to collect and divert flood flows away from town. The design lifespan of stormwater infrastructure is generally fifty years. Back then is was not common to preserve records of locations of infrastructure or materials used. Today, the city is embarking on an ambitious effort to update mapping data and assess the condition of all the stormwater infrastructure throughout the city. This is a multiyear process that will ultimately prioritize and rank necessary repairs and replacement projects from most critical to least. It will also establish a need-based level of service for future funding of long-term preventative maintenance, repair and replacement of a stormwater system that has median age of about 40 years and a design lifespan of 50 years. It is estimated that 30% of the stormwater infrastructure is over 50 years old, 30% is between 20 and 50 years old and 30% is under 20 years old and considered in good shape. These numbers will be more precise when the city has completed its full condition assessment and has prioritized and mapped the entire stormwater infrastructure system.



Water Quality Testing at Stormwater Facility

#### SUSTAINABLE SOLID WASTE MANAGEMENT

In Front Range communities reduc-Westminster, like ing waste at the source and increasing diversion efforts have the potential to produce substantial environmental and economic benefits. By recycling and composting, communities can reduce greenhouse gas emissions and energy associated with the extraction and production of new materials and the decomposition of organic waste in landfills. Material reuse and waste diversion also have the potential to boost Westminster's economic resilience by creating new jobs. (2020 Sustainability Plan)

## 7.5 SOLID WASTE & RECYCLING

The City of Westminster does not manage or operate trash and recycling services. Solid waste collection in the city is contracted independently by property owners and homeowners associations. Companies that are contracted must be licensed to offer the service through the Solid Waste Collection section of the W.M.C. Solid waste collectors haul trash to multiple landfills that serve the Front Range and Denver metro area, including Foothills Landfill in Golden, Denver Regional Landfill in Commerce city, and Front Range Landfill in Erie. Capacity issues within these landfills are not anticipated.

All companies licensed to collect solid waste are also required by the city to offer curbside recycling options to all of their customers. Currently, 11% of all waste collected in Westminster is diverted from reaching the landfill by recycling or composting, which is below the 18% regional diversion rate, according to the Colorado Department of Public Health and Environment.

In addition to household solid waste recycling efforts, the city encourages construction and business recycling efforts. All city facilities provide recycling for employees. In conjunction with the Sustainability Plan, the Comprehensive Plan builds upon current material management efforts, including yard waste composting locations, city-run recycling drop-off centers, and household hazardous waste programs. By enhancing and expanding recycling and composting programs and employee education, the city can increase its waste diversion rate.



Single Stream Recycling Downtown

RECYCLE CELL PHONES HERE -

Cell Phone Recycling

## 7.6 UTILITIES

Although the City of Westminster does not operate energy and telecommunications utilities, city residents and businesses do benefit from ready availability of electricity and gas as well as high-speed cable, phone, and internet service. This section provides background on the city's utilities provision and accommodation of these services.

#### **ELECTRICITY AND GAS**

Electricity and gas service for the city is primarily provided by Xcel Energy, a regional entity that provides energy to many states in the Midwest. Xcel Energy's company-wide power supply is generated by a variety of fuel sources including coal, natural gas, nuclear fuel, wind, and a combination of other sources including water, oil, solar, and refuse. Xcel's goal is to reduce its electricity carbon emissions by 80% by 2030, and to be 100% carbon-free by 2050. Westminster is also home to the headquarters of Tri-State Generation, one of the city's largest employers. Tri-State is a notfor-profit power supply cooperative of 46 members, including 43 electric distribution cooperatives and public power districts in four states that together deliver power to more than a million electricity consumers across nearly 200,000 square miles of the West. In 2020, Tri-State announced plans to retire all coal generating power in Colorado and New Mexico, which is a good example of private sector support for the city's sustainability goals.

The City of Westminster participates in Xcel Energy's Partners in Energy offering, which leverages existing utility programs to improve municipal, residential, and commercial energy efficiency. The company will continue to make significant changes to the power supply composition and operation, to meet Colorado's Clean Air Clean Jobs Act and the goals outlined in Xcel Energy's Colorado Energy Plan. With their current renewable energy programs, the company expects to meet the goal of the Colorado renewable energy standard of providing 30% of electricity from renewable sources (note: in 2018, 28% of their power came from renewable sources).

In addition to Xcel Energy service, a small portion of the city's northernmost extents is served by United Power, whose energy is provided by Tri-State Generation. Additionally, some individual property owners, including the city, produce solar energy on-site with the use of solar panels. The city encourages and supports onsite solar energy production for both residential and commercial uses. Location of on-site solar panels is subject to city zoning standards and guidelines to ensure visual impacts are minimized. The city has subscribed to 4.2 megawatts of community solar garden energy, enough to power city Hall, the Public Safety Center, and city Park Recreation and Fitness Centers. This example is matched by Westminster residents with more than 2,788 solar installations, currently representing 6.2% of Westminster homes.



Xcel Substation



The Westminster Sustainability Plan establishes an objective of a resilient, equitable, and reliable energy future powered by lowcarbon and renewable energy. This Plan identifies strategies and actions to support this objective.

#### **TELECOMMUNICATIONS TECHNOLOGY**

The availability and quality of communications infrastructure directly impacts the city's business environment. While also a priority for residential use, high-quality internet, fiber optic and cell service are key amenities for employers. Although these services are not directly provided by the city, the Comprehensive Plan supports continued efforts to upgrade existing telecommunications infrastructure.

The City of Westminster has made a commitment to excellence in information technology and has ranked in the top ten in the National League of Cities' Center for Digital Government Center "Digital Cities" for cities between 75,000 and 125,000 in population. This effort looks for cities nationwide who align their technologies with city goals in order to improve the interactive experience for citizens and others doing business with the city; save tax dollars through newfound efficiencies; boost transparency, cybersecurity, and engagement; and innovate through unique and exciting projects. Of particular interest is deployment of broadband and wireless infrastructure, and opportunities to increase access for the entire city. The 2020 COVID-19 pandemic brought to light the "digital divide" with many households lacking access to learning, services, and transportation.

#### **Cable and Internet Service**

Cable and internet service for residents and businesses in the city is provided by Comcast and CenturyLink. These services are currently available to all areas of the city as well as to those that are likely to buildout over the Plan horizon. Upgrades to the infrastructure are the responsibility of each private enterprise and will be evaluated and conducted in response to demand. The city holds a franchise agreement with Comcast to provide service in areas with a minimum density of potential subscribers. Additionally, the city encourages undergrounding of all cable and internet utilities and will work with service providers to coordinate improvements as streets are constructed or improved, and this may include installation of conduit to support broadband infrastructure with new development and ensuring fiber to public facilities such as schools and libraries.

#### **Cell Towers**

Westminster allows the construction of Wireless Communication Facilities (WCFs) on private property and, on a more limited basis, on public property. City public rights-of-way may also be considered for small cell applications, but must meet specific placement, spacing, and appearance guidelines. Upgrades and refinements to existing sites are encouraged over new sites. Both the Comprehensive Plan and the Westminster Municipal Code emphasize proper placement, screening, integration of equipment into building design, and other similar strategies to reduce visual clutter, avoid unnecessary proliferation, and to minimize negative aesthetic impacts wherever possible. Current trends in wireless development are focused on augmenting older 4G and 4G/LTE network infrastructure with newer 5G technology, especially as seen with new small cell poles in the public right-ofway.



Cell Tower

#### PAGE INTENDED TO BE BLANK.



## B.O Issues and Planning IMPLICATIONS

FE

### 8.1 ISSUES & PLANNING IMPLICATIONS

The single greatest issue and planning challenge relates to the limited inventory of vacant developable land, currently estimated at less than 5% of the city's land area. This suggests that a significant portion of new development activity will be through the redevelopment of sites where existing conditions may require reinvestment.

The city must be strategic with decisions regarding the remaining land and pursue development that is consistent with long-range vision and economic and financial needs. Water and utility constraints represent a serious limitation to development, and thoughtful attention should be given to economic considerations in land use decisions. Of particular priority are primary employers, specific retail uses that help to diversify the sales tax base, and redevelopment that encourages the investment of private capital.

Given the long-term nature of the Comprehensive Plan, departmental strategic plans refine policies and actions that respond to short-term influences and immediate needs. The following sections articulate some specific issues of concern.

#### Land Use & Development

- · Shrinking land inventory.
- · Balance land uses to ensure housing diversity and opportunities for economic development.
- · Respond to changing retail patterns.
- · Incorporate sustainability concepts into new development.
- Support public health through the built environment.
- · Sensitivity to operations at Rocky Mountain Metropolitan Airport.

#### **Transportation, Mobility & Connections**

- Provide choices for travel in Westminster with opportunities to access multiple modes of transportation.
- Align new development with opportunities for strategic improvements to streets including vehicle travel, sidewalks, bicycle facilities, transit and access to off-street trails.
- Manage the transportation system through parking, transportation demand management and engaging with emerging technologies.
- Continue partnerships with surrounding jurisdictions to support corridor planning and improvements.

#### Health, Wellness and Community Services

- Manage park usage and identify opportunities for new facilities.
- Continue to support access to recreation through robust City programming and through external partnerships.
- Support healthy living through both recreation programs as well as through support for food access.
- Showcase the city's diversity through arts and culture.
- Support education and literacy through public library programming and partnerships with other library districts, school districts and higher education facilities.
- Anticipate and respond to declining school enrollment.



- Continue Westminster's "full service" model of providing municipal police and fire and ensure buildout of the city is serviceable within department goals.
- Ensure resiliency to hazard events including wildfires, floods, drought and other extremes.
- Continue services and partnerships to support delivery of human services across all parts of the city, including the needs of homeless, special needs and senior populations.

#### **Economic Resilience**

- · Adaptation to changing community demographics.
- · Geographic distribution and location quality for jobs.
- · Business attraction and skilled workforce.
- · Changing retail environment.
- Housing needs.
- · Slowing population growth.
- Potential long-term impacts of COVID-19 as related to real estate development trends.

#### **Housing and Neighborhoods**

- Support aging neighborhoods and their varied and changing needs, including access to amenities and services to fulfill every day needs.
- Support coordinated delivery of neighborhood services.
- Respond to changing demographics and the different housing needs resulting from decreasing household sizes, a growing senior population and special needs populations.
- Support access to housing opportunities with sensitivity to housing cost burden.
- Continue to support Westminster's unique identity with programming of the public realm and protection of key view opportunities.
- · Continue to build upon Westminster's historical assets through programming and reinvestment.

#### **Utilities and Resources**

- Continue to coordinate comprehensive planning with water supply planning.
- Continue access to conservation programs.
- Support infrastructure resiliency and strategies to support financial sustainability as the City reaches buildout and relies upon ratepayer revenue as opportunities to collect tap fees from new development diminishes.
- Continue ramping up the stormwater program to balance environmental quality, compliance with updated federal and state mandates and efficient use of land.
- Integrate Sustainability Plan strategies for solid waste and recycling.
- Coordinate with external providers for electricity, gas and telecommunications.

#### PAGE INTENDED TO BE BLANK.


Attachment 9



-----

1 8 4 1

This document provides an overview of proposed implementation actions for the 2040 Comprehensive Plan. This is an operational work plan that will be maintained under the purview of the City Manager and therefore bifurcated from the Comprehensive Plan, which as a policy document is under the purview of Westminster City Council.



## **1.1 IMPLEMENTATION**

#### A LIVING PLAN

The Implementation Action Plan is intended to be a living document that city staff, elected officials, and community partners use to support the intent of the 2040 Comprehensive Plan to manage growth in support of a thriving and healthy community comprised of great neighborhoods. The Implementation Action Plan can be applied by staff to guide work plans, by elected officials to prioritize policy action, and by community partners to identify opportunities to collaborate and contribute.

This Implementation Action Plan identifies a broad range of strategies, some with specific actions that can be taken immediately and others that contain broader ideas requiring further exploration. Some strategies can be implemented by staff or elected officials alone, and some require partnerships across local, regional, and state government or between the public and private sector. These strategies are scheduled to be implemented over the next 5 to 10 years; however, as a living plan, strategies should be revisited regularly to address new information, technologies, and resource development.

In order to track implementation progress and adapt to changing community needs, the city's Planning Manager will facilitate a regular strategy review in coordination with city staff and community partners, noting the implementation status of each strategy as complete, in progress, upcoming, on hold, or removed.

#### **IMPLEMENTATION STRATEGIES**

A preliminary list of major initiatives to further the vision and policies of the Comprehensive Plan was developed as part of the Westminster Forward engagement and plan development process. The initiatives are identified below and are intended to provide guidance to department directors in the development of strategic and capital improvement plans, and to City Council in the budget development process. The timing, prioritization, costs, and funding of these initiatives will be regularly reviewed by the Planning Manager.

The strategic initiatives to implement the Comprehensive Plan are organized into the following categories:

- 1. Capital Projects and Investments
- 2. Implementation of Supporting Plans and Policies (continued implementation of existing plans and creation of or updates to supporting plans and policies)
- 3. City Programs and Services (something that the city will take on, but not a capital project)
- 4. Partnerships and Agreements (someone else with whom the city will coordinate)
- 5. Regulatory Reform (changes to codes or ordinances)



Each of these categories and their relationships to other city decision-making processes are explained below.

#### 1. Capital Projects and Investments

The projects identified are major investments into city infrastructure and facilities and can include new construction, as well as major renovations or replacements. The capital projects and investments identified are particularly related to implementation of the Comprehensive Plan, but should be considered among all other capital requests. Consideration and inclusion of these projects during the city's capital improvement plan process will help ensure that future investments align with the community vision and priorities.

## 2. Implementation of Supporting Plans and Policies

Since the Comprehensive Plan sets broad community vision and policies, some additional planning will be necessary to provide more detailed guidance and direction for specific topics and areas of the community. Furthermore, additional policies may need to be adopted to guide decision-making in accordance with these supporting plans. While the needs for further plans, studies and policies may emerge, the list contained in this Comprehensive Plan reflects identified needs and supports the concepts of the Comprehensive Plan. As such, this list will be considered in future budgeting discussions.

#### 3. City Programs and Services

Many of the Comprehensive Plan policies may be implemented through continuation, modification, expansion or addition of programs and services offered by the city. Some may require additional staffing or resources, but others might be accomplished through existing programs or service offerings. As future budget requests are reviewed and approved, it will be valuable to review these program and service ideas to align future staffing and funding levels to support implementation of the Comprehensive Plan.

#### 4. Partnerships and Agreements

Many policies will be implemented through collaborative partnerships with business, and community and non-profit groups. Additionally, some will be most successful through formal partnerships, or Intergovernmental Agreements (IGAs) between the city and other governmental entities, such as Adams and Jefferson counties, the surrounding municipalities, DRCOG, RTD, and other special districts or agencies. Each partnership opportunity and IGA should be reviewed individually to determine its applicability to future budget needs. These policies will be contingent on the policy and funding priorities of these plan partners as well as their resource and organizational capacity.

#### 5. Regulatory Reform

Since the Comprehensive Plan establishes the direction and vision for the future, it is important that city regulations support consistent guidance and decision-making. While the UDC within the W.M.C. has been coordinated in conjunction with the Comprehensive Plan amendments and updates are implemented, the UDC or other sections of the W.M.C. may need to be reviewed and amended as necessary to ensure ongoing consistency. While many regulatory revisions may be led by city staff, it will be necessary to consider these initiatives during the budgeting process to ensure that appropriate resources are available.



## **1.2 LAND USE & DEVELOPMENT**

The proposed actions in this section are provided to illustrate the connection between the 2040 Comprehensive Plan and future implementation actions. Upon adoption of the Unified Development Code or future Specific Plans these items may be updated, replaced or removed.

#### Table 1-1. Land Use & Development Implementation Strategies and Initiatives

Initiative Description	Туре	Dept. Lead	<b>Timing</b> (ongoing,, near- term, mid-term, long-term)	Cost (\$, \$\$, \$\$\$)	Relevant Policies
Use the PDP and ODP processes to clarify allowable uses and where necessary, establish performance standards for uses with significant impacts.	5	CD	Ongoing	\$	LU-1.1
Periodically review land uses established in the Comprehensive Plan for feasibility relative to vision, infrastructure, public services, market conditions and opportunities and proposed map changes as appropriate.	3	CD	Ongoing	\$	LU-1.1
Update the Municipal Code to support mixed-use development, land use densities and development standards to ensure it facilitates realization of the Comprehensive Plan.	5	CD	Ongoing	\$	LU-1.1
Align zoning districts with Comprehensive Plan land use categories.	5	CD	Near-Term	\$\$	LU-1.1
Ensure that new development and redevelopment is consistent with the Comprehensive Plan's intended intensities and densities.	3	CD	Ongoing	\$	LU-1.2
Incentivize the use of on-site alternative energy sources.	5	CD	Ongoing	\$	LU-6.2
Manage stormwater runoff through measures detailed in the Stormwater Management Plan, and update the Plan as needed.	3	CD	Ongoing	\$	LU-6.3
Continue to strategically acquire new open space land.	1	PRL	Ongoing	\$\$\$	LU-7.2



Initiative Description	Туре	Dept. Lead	<b>Timing</b> (ongoing,, near- term, mid-term, long-term)	Cost (\$, \$\$, \$\$\$)	Relevant Policies
Establish buffers for waterways through the Westminster Municipal Code.	5	CD	Near-Term	\$\$	LU-7.2
Evaluate establishment of impervious cover limits adjacent to water sources.	5	CD	Near-Term	\$\$	LU-7.2
Refine the development process to reflect the infill and redevelopment nature of the remaining land inventory.	5	CD	Near-Term	\$\$	LU-8.1
Update design standards to adjust for changes in development typology, such as encouraging more pedestrian- oriented multifamily developments, as well as new technology in building structures, materials and sustainability.	5	CD	Near-Term	\$\$	LU-9.1
Develop design standards appropriate for office, light industrial, mixed-use development, and residential infill typologies.	5	CD	Near-Term	\$\$	LU-9.1
Require physical connections to sidewalks, bicycling infrastructure, trails and transit wherever possible.	5	CD	Ongoing	\$	LU-9.2
Regularly review and as needed update the Comprehensive Plan to ensure all physical planning efforts continue to support one another.	2	CD	Ongoing	\$	LU-10.1
Coordinate revisions to the Urban Centers and Station Area Master Plans with the Denver Regional Council of Governments and the affected counties.	2	CD	Ongoing	\$	LU-10.1



## **1.3 TRANSPORTATION & MOBILITY**

The proposed actions in this section are provided to illustrate the connection between the 2040 Comprehensive Plan transportation and mobility actions and future implementation actions. Upon completion of the Transportation & Mobility Plan these items may be updated, replaced or removed.

#### Table 1-2. Transportation & Mobility Implementation Strategies and Initiatives

Initiative Description	Туре	Dept. Lead	T i m i n g (ongoing,, near- term, mid-term, long-term)	Cost (\$, \$\$, \$\$\$)	Relevant Policies
Develop cohesive streetscape plans for multimodal corridors identified in the Transportation & Mobility Plan.	2	CD	Near-term	\$	TM-1.1, TM-1.2, TM-2.1, TM-2.5, HN-5.3
Identify, complete, operate and maintain a multimodal transportation network	1, 2, 4	CD, PWU	Ongoing	\$\$\$	TM-1.1, TM-1.2, TM-2.2, TM-2.5, TM-5.3, TM-6.1
Develop a citywide complete streets policy	2	CD	Near-term	\$	TM-1.1, TM-3.1, TM-3.2
Create a Vision Zero plan and associated policies and goals	2	CD	Near-term	\$	TM-1.1, TM-3.3
Ensure sidewalks, landscaping and other right of way amenities are maintained, safe and accessible by the responsible entity as defined in Westminster Municipal Code and City Standards & Specifications for the Design and Construction of Public Improvements.	5	CD	Ongoing	\$	TM-1.1, TM-1.2, TM-1.4, TM-2.1, TM-2.3, TM-3.1, TM-3.2
Update design standards to improve connections between new neighborhoods and existing developments through pedestrian paths, trails, wayfinding, continuous sidewalks, bike lanes, lighting, and safe crossings.	5	CD	Near-term	\$	TM-1.4, TM-1.5, TM-2.1, TM-2.3, TM-3.1, TM-4.2, TM-4.3, TM-5.3



Initiative Description	Туре	Dept. Lead	T i m i n g (ongoing,, near- term, mid-term, long-term)	Cost (\$, \$\$, \$\$\$)	Relevant Policies
Continue to expand the city's wayfinding program and related promotional materials that create identity for the city's Focus Areas	1, 3	PRL, PWU	Mid-term	\$\$	TM-1.4, TM-1.5, TM-1.6, TM-2.4, TM-2.6, TM-6.2, HN-5.3
Expand the city's program to improve access to transit and provide passenger amenities such as benches and shelters at highly used bus stops throughout the city.	1, 3	CD	Mid-term	\$\$	TM-1.6, TM-2.1
Coordinate with RTD to ensure transit stops are located at safe, efficient and convenient locations.	4	CD	Ongoing	\$	TM-2.1
Create a strong sense of entry into and passage through the city at key locations and along key corridors through streetscape enhancements, development scale and orientation, lighting, signage, and public art.	1	CD, PRL	Mid-term	\$\$\$	TM-2.5
Update parking standards and create parking management at key destinations.	3, 5	CD	Near-term	\$\$	TM-4.3
Regularly evaluate funding priorities for capital improvement programming and the improvement and expansion of transportation facilities and services.	3	CD	Ongoing	\$	TM-5.1, TM-5.2, TM-5.3
Prepare for and integrate sustainable technology.	4, 5	CD	Ongoing	\$	TM-7.1, TM-7.2
Coordinate revisions to the Urban Centers and Station Area Master Plans with the Denver Regional Council of Governments and the affected counties.	2	CD	Ongoing	\$	LU-10.1



## 1.4 HEALTH, WELLNESS & COMMUNITY SERVICES

The proposed actions in this section are provided to illustrate the connection between the 2040 Comprehensive Plan and future implementation actions. Upon completion of the Parks, Recreation and Libraries Plan or related functional plans these items may be updated, replaced or removed.

#### Table 1-3. Health, Wellness & Community Services Implementation Strategies and Initiatives

Initiative Description	Туре	Dept. Lead	<b>Timing</b> (ongoing,, near- term, mid-term, long-term)	Cost (\$, \$\$, \$\$\$)	Relevant Policies
Review infrastructure needs for recreation, and where appropriate, identify required improvements or new facility needs in the city's Capital Improvement Program.	3	PRL	Ongoing	\$	HWS-1.1
Integrate satellite library kiosks into high-intensity development areas such as Downtown Westminster and Westminster Station.	1, 2, 3	PRL	Long-term	\$\$	HWS-1.1
Pursue updated master plans for City Park and Standley Lake Regional Park.	2	PRL	Mid-term	\$\$	HWS-2.1
Conduct a community needs assessment for parks, available and identify gaps to be addressed in future offerings.	2	PRL	Near-term	\$	HWS-2.1
Maintain the Parks, Recreation and Libraries Master Plan to reflect the city's community needs assessment and planned emphasis on maintenance, operations and optimization of use.	2	PRL	Ongoing	\$	HWS-2.1
Continue to expand the community gardens program	2, 3, 4	PRL	Ongoing	\$\$	HWS-3.1
Identify partnership opportunities and locations for farmers markets and other food access programs.	4	PRL	Near-term	\$	HWS-3.2
Provide incentives for farmers markets that accept Double Up Food Bucks Colorado or similar programs making healthy food accessible to all residents, regardless of income.	2	PRL	Near-term	\$\$	HWS-3.2



Initiative Description	Туре	Dept. Lead	<b>Timing</b> (ongoing,, near- term, mid-term, long-term)	Cost (\$, \$\$, \$\$\$)	Relevant Policies
Identify areas with limited food retail options and assess any local zoning, ordinances, policies or programs to find ways to ensure all have access to healthy food.	2, 5	PRL, CD	Mid-term	\$	HWS-3.2
Streamline regulator barriers to year-round urban agriculture such as provisions for allow greenhouses, hoop houses and food access within residential areas.	2, 5	CD	Near-term	\$	HWS-3.3
Evaluate and reduce the concentration of poverty indicator businesses through distance requirements in the Westminster Municipal Code.	5	CD	Near-term	\$	HWS-3.3
Identify areas with large percentages of persons without vehicle or below poverty level and identify avenues to support access to programs and services such as health care, mental health, education, healthy food options, job training, and/ or substance abuse treatment.	2, 3, 4	PRL	Ongoing	\$	HWS-3.3
Utilize the Trails Master Plan to develop connections between open space areas.	2	PRL	Mid-term	\$\$	HWS-4.1
Work with proposed development projects to provide new linkages to existing trails and create new trails where feasible.	2, 5	PRL	Ongoing	\$	HWS-4.1
Continue to identify and evaluate opportunities for strategic property acquisitions that enhance access to the city's trail corridors and public open space.	2	PRL	Ongoing	\$	HWS-4.1
Enhance and fund the city's open space properties to provide public access while preserving the environmental and wildlife integrity of the property.	2	PRL	Ongoing	\$\$	HWS-4.2
Utilize and keep the Open Space Stewardship Plan updated for operations and maintenance.	2	PRL	Ongoing	\$	HWS-4.2

Initiative Description	Туре	Dept. Lead	<b>Timing</b> (ongoing,, near- term, mid-term, long-term)	Cost (\$, \$\$, \$\$\$)	Relevant Policies
Work with partners in open space programs, including the Adams County Open Space Program, the City and County of Broomfield Open Space and Trails Program, Jefferson County Open Space Program and Great Outdoors Colorado Trust Fund.	2	PRL	Ongoing	\$	HWS-4.2
Coordinate with school districts to ensure that sufficient facilities are available to accommodate projected school enrollment.	2	CD	Ongoing	\$	HWS-6.1
Coordinate with school districts to identify opportunities for beneficial uses as facilities close as a result of falling student enrollment.	2	CD	Ongoing	\$	HWS-6.1
Update strategic plans for the Police and Fire Departments in concert with Comprehensive Plan updates.	2, 3	FD, PD	Near-term	\$\$	HWS-7.3
Continually assess and evaluate Police and Fire Department staffing, equipment and training to ensure emergency response, investigative processes and victim services are fully functional and meet the growing demands of the community.	3	FD, PD	Ongoing	\$	HWS-7.3
Develop checklists for Crime Prevention Through Environmental Design considerations to facilitate public safety through ODP review.	2, 5	CD, PD	Near-term	\$	HWS-7.4



## 1.5 ECONOMIC & FINANCIAL RESILIENCE

The proposed actions in this section are provided to illustrate the connection between the 2040 Comprehensive Plan and future implementation actions. Upon completion of related master plans or departmental strategic plans these items may be updated, replaced or removed.

#### Table 1-4. Economic & Financial Resilience Implementation Strategies and Initiatives

Initiative Description	Туре	Dept. Lead	<b>Timing</b> (ongoing,, near- term, mid-term, long-term)	Cost (\$, \$\$, \$\$\$)	Relevant Policies
Keep the business community informed and provide appropriate business assistance and networking opportunities.	3	ED	Ongoing	\$	ER-1.4
Explore opportunities for partnerships with the private sector, Counties and other regional partners.	4	ED	Ongoing	\$	ER-1.4
Market unique local businesses and experiences.	3	ED	Ongoing	\$	ER-1.5
Partner with the K-12 school system and technical and community colleges to prepare the workforce, and support workforce training opportunities for local job placement.	3	ED	Ongoing	\$	ER-5.2
Study revenue opportunities to support financial sustainability.	3, 5	СМО	Near-term	\$	ER-7.1
Identify options to diversify sources of sales tax revenue.	3, 5	СМО	Near-term	\$	ER-7.1



## **1.6 HOUSING & NEIGHBORHOODS**

The proposed actions in this section are provided to illustrate the connection between the 2040 Comprehensive Plan and future implementation actions. Upon completion of an updated Housing Needs Assessment, master plans or strategic plans these items may be updated, replaced or removed.

#### Table 1-5. Housing & Neighborhoods Implementation Strategies and Initiatives

Initiative Description	Туре	Dept. Lead	T i m i n g (ongoing,, near- term, mid-term, long-term)	Cost (\$, \$\$, \$\$\$)	Relevant Policies
Create a neighborhood planning program for residential and commercial areas without a mandatory homeowners association	2, 3	CD	Mid-term	\$\$	HN-1, HN-2
Update development regulations as needed relative to infill development to contribute to the vitality of the area with compatible design	5	CD	Near-term	\$	HN-2.1
Proactively educate the community and enforce the municipal code in locations with frequent code violations and reported property crimes.	3	CD	Ongoing	\$	HN-2.2
Coordinate municipal neighborhood services in one operational unit to promote healthy neighborhoods with capacity building, partnerships for events and enhancements, nuisance abatement, and services for renters and mobile home communities.	3	CD	Mid-term	\$\$\$	HN-2.2
Continue HOA registration and notification process.	3	CD	Ongoing	\$	HN-2.4
Coordinate the formation of HOA governing documents with new development and establish a model template for HOAs.	5	CD	Near-term	\$	HN-2.4
Update design standards to ensure an expansive menu of housing product types, including accessory dwelling units (ADUs) and "missing middle housing", as well as options for supportive housing, transitional housing, rapid re- housing and emergency shelters.	5	CD	Near-term	\$	HN-3.1



Initiative Description	Туре	Dept. Lead	T i m i n g (ongoing,, near- term, mid-term, long-term)	Cost (\$, \$\$, \$\$\$)	Relevant Policies
Develop programs to ensure smoke and carbon monoxide detectors are included in existing housing.	3	CD, Fire	Mid-term	\$\$	HN-3.3
Continue the rental housing inspection program and plan for future inspection resources as the inventory of rental units increases.	3	CD	Ongoing	\$	HN-3.3
Establish streamlined processes for proposed development and redevelopments that provide housing for seniors or people with special needs.	5	CD	Near-term	\$	HN-4.1
Update the Municipal Code to allow senior and special needs housing in areas with access to transit, social services and medical services.	5	CD	Near-term	\$	HN-4.1
Update the municipal sign ordinance to balance aesthetics, business visibility and legal considerations.	5	CD	Near-term	\$	HN-5.3



## **1.7 UTILITIES & RESOURCES**

The proposed actions in this section are provided to illustrate the connection between the 2040 Comprehensive Plan and future implementation actions. Upon enactment of other master plans, strategic plans or related operational plans these items may be updated, replaced or removed.

#### Table 1-6. Utilities & Resources Implementation Strategies and Initiatives

Initiative Description	Туре	Dept. Lead	T i m i n g (ongoing,, near- term, mid-term, long-term)	Cost (\$, \$\$, \$\$\$)	Relevant Policies
Coordinate development reviews to ensure development and water supply are designed and built in concert with each other.	3	CD & PWU	Ongoing	\$	UR-1.1
Identify and monitor trends in development that could impact water demand.	3	PWU	Ongoing	\$	UR-1.1
Provide decision-making bodies with appropriate information to create or update policies.	3	PWU	Ongoing	\$	UR-1.1
Enact the program and outreach recommendations from the 2020 Water Efficiency Plan or successor.	2	PWU	Near-term	\$	UR-1.2
Lead by example on efficiency actions with city facilities and properties.	1	GS, PRL	Ongoing	\$-\$\$	UR-1.2
Enforce and adapt regulations that promote low water use and native and pollinator-friendly landscaping.	5	CD	Near-term	\$	UR-1.2
Encourage use of high-efficiency indoor technologies as they become available and are appropriate.	3	PWU	Ongoing	\$	UR-1.2
Utilize reclaimed water when and where appropriate to reduce potable water demand.	2	PWU	Ongoing	\$	UR-1.2
Align conservation program with city goals for equity and sustainability.	2	CMO, PWU	Ongoing	\$	UR-1.2
Evaluate developer responsibility for on-site and off-site water and wastewater infrastructure in accordance with City Standards and Specifications so as not to hinder the city's ability to provide exceptional water and wastewater service to rate payers.	3	PWU	Ongoing	\$	UR-2.1, UR-2.2. UR-2.5



Initiative Description	Туре	Dept. Lead	T i m i n g (ongoing,, near- term, mid-term, long-term)	Cost (\$, \$\$, \$\$\$)	Relevant Policies
Adopt tap fees that promote water efficiency and fully recover the impact new growth places on the infrastructure system.	5	PWU	Near-term	\$	UR-3.1
Adopt rates that are fair and equitable to each customer class, and reliably fund the Minimally Responsible CIP and utility services.	5	PWU	Near-term	\$	UR-3.1
Maintain income-qualified water bill assistance programs to support affordability.	2	PWU	Ongoing	\$	UR-3.1
Implement a needs-based stormwater fee structure that promotes people, property and environment through floodplain protection, stormwater permit compliance, appropriately managed infrastructure and capital improvements.	5	CD	Near-term	\$	UR-4.6
Increase education, information, and signage about ways to recycle and properly dispose of waste at city facilities.	2	GS	Near-term	\$	UR-5.1
Continue to provide disposal options for household hazardous waste disposal.	2	GS	Ongoing	\$	UR-5.1
Explore opportunities to achieve a zero-waste approach for city rental facilities, city employee events, city-sponsored community events, and city purchasing policies.	2	GS, PRL	Near-term	\$	UR-5.1
Ensure adequately sized and conveniently located solid waste collection facilities are provided in new development and redevelopment.	5	CD	Near-term	\$	UR-5.1
Work with service providers to coordinate improvements as city streets are constructed or improved.	2	CD	Ongoing	\$	UR-6.2

Initiative Description	Туре	Dept. Lead	T i m i n g (ongoing,, near- term, mid-term, long-term)	Cost (\$, \$\$, \$\$\$)	Relevant Policies
Update city standards and specifications to ensure deployment of broadband infrastructure during construction projects that disrupt the public right-of-way.	5	CD	Near-term	\$	UR-6.3
Evaluate feasibility of constructing fiber to connect learning facilities (such as schools and libraries) that currently pay for commercial broadband services.	1	CD	Mid-term	\$-\$\$\$	UR-6.3
Work with cable and internet providers to provide service delivery equitably to all areas of Westminster.	5	CD	Ongoing	\$	UR-6.3
Require appropriate screening of all wireless communications facilities and supporting equipment.	2	CD	Ongoing	\$	UR-6.4
Prioritize rooftop (rather than facade-mounted) installations for wireless communications facilities and supporting equipment.	2	CD	Ongoing	\$	UR-6.4
For small cell wireless poles placed in the public right-of-way, or on private property, promote forward- looking technology installations to avoid additional disruption of the public right-of-way to accommodate changing technologies.	2	CD	Ongoing	\$	UR-6.4
Require small cell installations follow the hierarchy of placement/ location requirements found in the City of Westminster's Small Cell Infrastructure Guidelines.	2	CD	Ongoing	\$	UR-6.4





## **1.8 PLAN ADMINISTRATION**

The proposed actions in this section are provided to illustrate the connection between the 2040 Comprehensive Plan and future implementation actions. As a result of future plan reporting, indicator results or related plan administration activities the items below may be updated, replaced or removed.

#### Table 1-7. Plan Administration Implementation Strategies and Initiatives

Initiative Description	Туре	Dept. Lead	T i m i n g (ongoing,, near- term, mid-term, long-term)	Cost (\$, \$\$, \$\$\$)	Relevant Policies
Organize an implementation team to begin plan implementation, communication efforts and participation initiatives.	2	CD	Near-term	\$	PA-1.1
Identify and request budget resources to implement the plans policies, as applicable.	2	CD	Ongoing	\$	PA-1.1
Prepare a Biennial Report on plan compliance and implementation activities.	2	CD	Near-term	\$	PA-1.1
Educate future elected officials and city staff about the Plan.	2	CD	Ongoing	\$	PA-1.1

#### PAGE INTENDED TO BE BLANK.

Attachment 10

## Comments Received Since the December 5, 2022 Production of the Revised 2040 Plan Draft



February 7, 2023

Andrew Spurgin, AICP Principal Planner City of Westminster | Community Development Department 4800 West 92nd Avenue, Westminster, CO 80031 Via email: <u>aspurgin@cityofwestminster.us</u>

Dear Mr. Spurgin:

As owners and property managers in the City of Westminster, we are writing in support of the proposed 2040 Comprehensive Plan.

Our involvement in the City of Westminster comes from our acquisition of the Church Ranch Business Center portfolio at 7399, 7401, 7403, 7237 Church Ranch Boulevard in 2021. During our time as owners and managers of these properties, we have been involved with the business needs of our tenants and have kept abreast of the needs of potential tenants looking to move their operations to Westminster. Our tenants cover a variety of industries including oil & gas, health care, and technology. Additionally, the potential tenants interested in this property represent industries in biotechnology, life sciences, cloud technology, family care, health care, and manufacturing. Our active involvement in the real estate market has allowed us to gain a clear understanding of the changing needs and necessities of tenants looking for leased real estate space in Westminster.

The current market conditions in the wake of COVID are leading tenants to reevaluate their space needs. In many cases, use restrictions, inflexible zoning, and lack of desirable spaces force tenants to look to municipalities and properties that can meet their needs. The potential tenants that have requirements in the northwest submarkets of Denver today are looking for flex-industrial spaces like the Church Ranch Business Center that can accommodate their changing needs. The current Westminster comprehensive plan contains restrictions that make it difficult or not feasible for us to consider constructing a new property on our vacant 6-acre lot at the Church Ranch Business Center that can accommodate the needs of tenant's seeking space in the economy of tomorrow.

Flex industrial space is a sub-class of traditional industrial real estate. These spaces cater to a variety of industries other than traditional distribution, manufacturing, and logistics users. Tenants looking for flex industrial space are those in the sustainable growth industries mentioned above. The most active firms seeking this type of real estate are firms in biotechnology and life sciences. This unique location at



Church Ranch Boulevard and US 36 can capture these tenants due to its centralized location for both urban and suburban employees, but the current comprehensive plan will not allow space to be constructed to meet these tenant's needs. To accommodate these tenants the available space must allow for industrial, laboratory, warehouse, and other lower density uses, including a requirement for taller single-story and delivery access characteristics.

The proposed 2040 Comprehensive Plan and the specific employment–flex designation will allow this important employment center of Westminster to attract these potential tenants. This designation will allow for more flexibility than the current plan and help the City of Westminster house some of the leading and innovative companies in the world.

As representatives of the private sector, we at Kenai Capital Advisors encourage the City Council to pass and adopt the 2040 Comprehensive Plan. Passing this plan will provide the City of Westminster opportunities to house growth in both innovation and employment.

Thank you,

Jules Sherwood Kenai Capital Advisors

#### Examples of optimal flex industrial assets in the Denver metro area:

- Address: 8560 Upland Drive, Englewood, CO 80112 Tenants: Charter Communications & Quantum Corp
- Address: 8490 Upland Drive, Englewood, CO 80112 Tenants: LabCorp USA & Technetix
- Address: 4510 Byrd Dr, Loveland, CO 80538 Tenants: Beckman Coulter
- Address: 14800 Grasslands Dr, Englewood, CO 80112 Tenant: Zynex Medical
- 5) Address: 4545 Viking Way, Loveland, CO 80538 Tenant: Growcentia
- 6) Address: 600 Tech Ct, Louisville, CO 80027 Tenant: Loxo Oncology



Westminster City Council c/o Andrew Spurgin, Principal Planner City of Westminster 4800 W. 92<sup>nd</sup> Ave. Westminster, CO 80031 Via email: aspurgin@cityofwestminster.us

January 31, 2023

Dear Mr. Spurgin,

On behalf of Tri-State Generation and Transmission Association, Inc. I want to thank you for your consideration of Tri-State's input regarding the proposed 2040 Westminster Comprehensive Plan. Tri-State appreciates your work to develop the plan. Tri-State supports the plan as proposed, and specifically supports the change in designation for a portion of its property at 1100 W. 116<sup>th</sup> Ave. from Office/R&D to Residential. Tri-State believes the amendment better aligns with surrounding uses and fairly balances types of development, including land preservation.

Tri-State looks forward to the completion of the 2040 Comprehensive Plan and the increased certainty that it will provide for potential purchasers/developers of Tri-State's property. Thank you again for including us in the process.

Sincerely,

H. Steven Gray Senior Manager, Land Rights and Permitting



January 30, 2023

James Boschert, Chair Westminster Planning Commission City of Westminster 4800 W. 92nd Ave. Westminster, CO 80031

Re: 2040 Comprehensive Plan - Letter of Support

Dear Chair Boschert and Members of the Planning Commission:

I am writing this letter in support of the 2040 City of Westminster Comprehensive Plan. My husband and I have called the Westminster area home since 2010. We own two properties within the city limits – one of them my mother lives in. Also, our primary home is within an enclave that will someday be annexed into Westminster. So, I've been following the long-range plan closely since the process started.

I am a city planner by profession and a realtor. I have been involved in drafting comprehensive plans and updates in both smaller and larger communities, and I use comprehensive plans in my current professions on a daily basis. Because I know a plan has to be used to be helpful, I appreciate the shorter format of the revised plan.

The Plan is well-thought out and well-organized. I think it was a good move to reorganize the chapters with water and sustainability toward the front. The tables, graphs, graphics, and general educational information, such as on water resources, are very helpful and easy to understand. Sustainability and resiliency principles (environmental, economic, social) are woven throughout the plan and will help to ensure Westminster remains a healthy, vibrant, and inclusive community. I appreciate the work that went into the Focus and Transition areas since they are key to setting up expectations for development and also informing the public for possible changes in those areas. Most importantly, the goals and policies appear to be achievable and implementable.

The public outreach for the Plan has been excellent. Regular emails regarding the process and the website have been my main source of information, and I've also participated in community workshops and surveys. I've also had numerous discussions with City staff, who have all been extremely helpful.

I very much appreciate the effort, forward thinking, and consideration of existing and future residents and business owners that went into the Plan. Westminster is unique in that it is a complete city where residents can live, work, and recreate, and I am anxious to see what the next 20 years brings.

Finally, thanks to each of you for your work on the plan and your volunteer role in the city to help guide future development.

Very Sincerely,

Jana Easley



#### RE: Updated Westminster 2040 Comprehensive Plan

January 30, 2023

Dear Westminster City Council Members and Planning Commissioners,

<u>Please let this letter serve as support for the adoption of the updated Westminster 2040</u> <u>Comprehensive Plan</u>. As the lines of traditional, single-purpose land use and zoning continue to blur because of society's adoption of communication technologies, changing work/office environments, and the proliferation of on-line shopping and delivery services, updating the Comprehensive Plan is a significant step toward addressing the evolving way people live, work and play today. The 2040 Comprehensive Plan puts the City in a better position to achieve long-term economic and quality-of-life success.

While there are a number of positive updates to the Westminster Comprehensive Plan, one example of how the new Comprehensive Plan addresses our changing economy stands out: the creation of the new "Employment-Flex" land use classification. This classification creates opportunities for a greater mix of professional office, flex office, R&D, hotel, manufacturing with storefront/showroom, flex/light industrial, medical facilities, etc. in a combination of primary and secondary uses, and with floor area ratios that better reflect the market demands of today's commercial users (versus just a focus on outdated mid-rise suburban office uses). "Employment-Flex" locations are strategically located along key transportation corridors and at major intersections in a manner intended to create key employment and commerce centers within the City. Since the Westminster Comprehensive Plan is a prescriptive planning document and is not intended to only be a flexible "vision and guidance" document, as used by many/most other jurisdictions in Colorado, it is important these new land use classifications are properly defined and included in the updated 2040 Comprehensive Plan.

Thank you for your thoughtful consideration and adoption of the new Westminster 2040 Comprehensive Plan.

Sincerely.

Brock R. Chapman President & CEO

### Traffic & Safety



Region 1
2829 W. Howard Place
Denver, Colorado 80204



COLORADO Department of Transportation

Project Name:	Westminster 2040	) Comp Plan	
		Highway:	Mile Marker:
Print Date:	12/27/2022	036	
Resident Engineer Cor	mments:		
no comments, thank	you - AMP 12/23/22		
Permits Comments:			

Map 4.1 shows roadway classification. US 36 and I-70 are clearly unique freeway highways that have special rules for access. Wadsworth, 120<sup>th</sup>, Sheridan and Federal (Note Federal is not labeled on map 4.1) are different functional highways – and offer more frequent local access based on the roadway Access code classification. Map 4.1 does not appear to be helpful in understanding what would be the Westminster's proper RoW for Wadsworth, 120<sup>th</sup>, Sheridan and Federal. Are the RoW profiles for these 4 highways shown in the Transportation Master Plan? CDOT does not define roadway profiles, or the public improvements within (i.e. center medians, detached multi-modal paths and landscape, etc.) so the question is where are these illustrated that advance the vision for the City of these major arteries.

#### No further comment at this time

RS 12-23-22

Overall, the plan is legible, has good flow and is well written.

• Chapter 4, we are unable to locate in the tables, figures, maps or appendices where the roadway cross sections are illustrated that would accompany Figure 4-3. The RoW profiles are critical in planning for future growth, coordinating with adjacent communities (especially on roadways that are edges to the community) and to illustrate the RoW's function to accommodating storm drainage, utilities and multi-modal public improvements.

• We noted the mention of the Jefferson Parkway in the executive summary, yet Figure 4-3 does not show this planned alignment. While mostly on the western outskirts of town, it will become a factor in traffic patterns if it is built. Not to show its planned location-alignment on figure 4-3 or include the City's acknowledgement of it in Chapter 4 is either an oversight or omission?

• Recently, the State of Colorado updated the Utility Accommodation Code. This code speaks to the need, rules and best practices for sharing the roadway / rights-of-way with the lifeblood of the community. (water-sewer-power-communications, etc.). While this Comprehensive plan has excellent grasp of the community's needs, what is missing from Chapter 8 is the status and strategy for the utility grid that lies beneath. In the executive summary, it is mentioned that most of the City's utility network was originally put in through developer funded programs more than 50-years ago. Now that they are aging, challenges lie ahead for sustaining, building resiliency, and increasing the delivery of power and broadband that will be needed for efficient (and green) mobility's of the near future. It is most certain that by 2040, the vehicles that use our roadways will evolve. To advance the strategies of TDM, a paragraph of two is recommended to recognize how utilities (especially power and broadband) are tightly entwined, and

planned for, particularly that which exists within the public RoWs.

• The State Access Code, sections 2.12 and 2.13 promote and support the concepts and adoption by local agencies of both Access Control Plans and Interchange Management Plans. These are effective tools, which can shape growth and protect the functional integrity of our roadways. CDOT has also been supportive of Planning Environmental Linkage Studies (PEL's) of select corridors. We are also supportive of Safety and Operational studies for critical corridors. It is recommended that within this "Comprehensive" Plan, a placeholder be established to accommodate these smaller area plans, sometimes which Westminster is a stakeholder or partner of, that are important to guiding community growth.

RS 04-22-21

#### Spurgin, Andrew

From:	Matt Schaefer-ESC <matt.schaefer@adams12.org></matt.schaefer@adams12.org>
Sent:	Wednesday, December 21, 2022 11:51 AM
То:	Spurgin, Andrew
Cc:	JDuffy@westminsterpublicschools.org; Pswanson@westminsterpublicschools.org; Hanks
	Matthew; pzweb@jeffco.us
Subject:	[EXTERNAL] Re: Referral review: Westminster 2040 Comprehensive Plan

CAUTION: This email originated from outside of the organization. Do not click links or open attachments unless you recognize the sender and know the content is safe.

Hello Andrew, I hope you are doing well and having fun preparing for the holiday!

We have reviewed the Comp Plan and just have one comment related to the school land dedication reference in section 9.5. It states that "All three types of exactions are annually reviewed and adjusted to the consumer price index." While I understand that the ordinance references a mechanism to make "annual adjustments to keep pace with the real estate market and land values", to our knowledge, the school land dedication fee has not been updated since the ordinance was passed in 2002. The methodology is still using a per acre land cost of \$60,000 but our most recent purchases in the last few years were in the \$150,000/acre range.

We actually met with City of Westminster staff and leadership right before the pandemic to request that the fee be updated and were told the city would be going through an update to all three exactions and preferred to do them all at the same time. Unfortunately, the pandemic hit and we never heard back from the staff we had met with. We understand that the pandemic might have stalled this project.

As an example, we would suggest raising the cash-in-lieu of land dedication value for single-family detached homes from the current \$876 to somewhere in the \$1200 range if it were to be based on current land values across Adams 12. Considering the values in the ordinance have stayed the same for about 20 years it doesn't seem like the current statement about annual adjustments based on CPI is accurate. We recognize it is possible that we aren't fully aware of all of the analysis that the city might be doing behind the scenes but felt it necessary to share this feedback with you.

Sincerely, Matt

#### Matt Schaefer, MPA, GISP

Senior Planning Manager Planning and Admissions Department Business Services Adams 12 Five Star Schools <u>1500 E 128th Ave, Thornton, CO 80241</u> <u>matt.schaefer@adams12.org</u> 720-972-4289

https://www.adams12.org/enroll/enroll-now

NOTICE: This email may be a public record subject to disclosure under the Colorado Open Records Act.

# Comments Provided on Prior 2021 Draft of the 2040 Comprehensive Plan

#### Adair, Elaine

From: Elaine Adair <elaine.adair1@gmail.com>
Sent: Friday, October 8, 2021 12:43 PM
To: Westminster Forward <westminsterforward@CityofWestminster.us>; PCPubComm
<PCPubComm@CityofWestminster.us>; Public Comment
<publiccomment@CityofWestminster.us>; City Clerk <CityClerk@CityofWestminster.us>
Subject: [EXTERNAL] Comments on 2040 Comprehensive Plan- City Council Vote

To Whom It May Concern:

My name is Elaine Adair, and I am a homeowner in the Shaw Heights Neighborhood, off of Hastings Way and 88th Avenue.

I would like to express my opinion on a topic within the proposed 2040 Comprehensive Plan regarding Westminster Heights, and development throughout the city as a whole. Overall, I think that the proposed plan has too large of an emphasis on developing vacant parcels of land, and I believe that the city should focus more efforts/resources on upgrading existing infrastructures to meet its desired goals surrounding future growth of the city. For example, I believe that areas designated as Urban Renewal Areas should be made a top priority for future development, rather than those currently designated as Focus Areas or Transition Areas.

The plan states that there are currently "1,071.8 acres of vacant developable land in the city," and I believe that is the opposite perspective of how the City Council should view those land parcels. Vacant land should be valued as assets that allow for the health and wellness of community members to thrive. These spaces provide access to fresh air, view corridors, and escapes from urban heat islands, all of which are incredibly beneficial to Westminster residents.

In particular, I would like to see the plans for the Westminster Heights area to be *exclusively* allocated/zoned for parks, open space, and/or agrihoods, with no future plans to allow for residential, commercial, or mixed use zoning. As the Comprehensive Plan states regarding Westminster Heights, "This area lacks access to open space and trail facilities and has very few parks available. The community has a need for neighborhood and community parks." Therefore, I propose that Westminster Heights no longer be included within the Transition Area portion of the Comprehensive Plan, and no longer be considered as a place to project future population growth.

As a closing statement, I'd like provide a quote by American author and environmentalist Aldo Leopold that I deeply urge the City Council to consider when making decisions regarding the Comprehensive Plan's notions around future development:

"To those devoid of imagination, a blank place on the map is a useless waste; to others, the most valuable part."

Sincerely, Elaine Adair

#### Apex P&R District

From: Katie Groke <katieg@apexprd.org>
Sent: Monday, August 9, 2021 10:33 AM
To: Spurgin, Andrew <aspurgin@CityofWestminster.us>
Subject: [EXTERNAL] RE: City of Westminster Comprehensive Plan

#### Andrew,

I am sorry no one ever got back to you. Justin Howe has not been with Apex for some time now. If you ever need anything, please feel free to reach out to me any time.

As for the document, it looks good to me. I am not sure what kind of feedback you are needing? The one place where Apex is mentioned, if you could edit it to spell our name Apex and not APEX, that would be great (page 76).

Let me know if there is specific feedback you are seeking.

Thanks!

Katie Groke, MPA, CPRP Marketing and Communications Director Apex Park and Recreation District 303.463.4270 (office)

303.718.1818 (cell) KatieG@ApexPRD.org ApexPRD.org

#### **Berkeley Homes**

From: Jeff Willis <jwillis@liveberkeley.com>
Sent: Wednesday, April 7, 2021 3:19 PM
To: Spurgin, Andrew <aspurgin@CityofWestminster.us>
Cc: Kasza, Jacob <jpkasza@CityofWestminster.us>; Downing, Dave
<DDowning@CityofWestminster.us>; Tyler Jones <tjones@liveberkeley.com>
Subject: Westminster Draft Comp Plan Comments

Andrew,

As a follow-up to our discussion earlier today I am providing Berkeley Homes' comments to the draft 2040 City of Westminster Comprehensive Plan. I commend you and the City on your efforts to update the City's Comprehensive Plan. It is a huge undertaking and your draft is very thorough.

My comments relate to the Land Use Diagram on Page 67. As you are aware Berkeley Homes is in the process of amending the existing Comp Plan for the three parcels located at the southwest corner of 104<sup>th</sup> Ave and Sheridan. We are proposing a combination of R-5 and R-8, including four different housing types. We believe this plan is in line with the City's desire for

housing diversity and attainability. On the draft Land Use Diagram the existing areas to the south and northeast of our parcels are shown as Residential Medium Density and the area to the west and southwest are shown as Residential Low Density. All three of our parcels are shown as Residential Low Density. Based on the land use descriptions on pages 71-72, we believe it would be more appropriate to designate all or a portion of our parcels as Residential Medium Density. All of our proposed housing types are listed as primary uses in the Residential Medium Density category-- single family detached, paired homes, and townhomes. In fact, the photo of the house on the right is from our Connections neighborhood an is exactly the housing we are proposing. While I realize these uses may still be allowed in Residential Low Density, it appears in reading the descriptions this would be more of the exception, than the norm. Whereas the Residential Medium Density matches our proposed land use almost exactly.

We strongly believe given the adjacent uses and densities, as well as the proximity to Sheridan and 104<sup>th</sup>, Residential Medium Density is the appropriate land use category for this area.

Regards,

Jeffrey D. Willis

President/Owner

jwillis@liveberkeley.com

C: 303-916-9139

D: 303-756-8500 ext: 122

Bird, Pat

From: Pat Bird <<u>patbird27@gmail.com</u>> Sent: Tuesday, September 14, 2021 9:32 AM To: PCPubComm <<u>PCPubComm@CityofWestminster.us</u>> Subject: [EXTERNAL] comments re: Westminster Heights

I think there are many negatives to the proposed development of the area west of Federal and between 84th Ave. and 88th Ave.

1. Lack of water. We are in an extreme drought situation and from what I've read, we will not be out of the drought soon. Aquifers are drying up, ranchers are having to sell cattle because it is too dry to grow enough feed for the cattle, reservoirs are at an all time low, the Colorado River is so low that the water allocation from it to states is being decreased and Standley lake is low because it has been published that Northglenn's allocation has dropped. 2350 units will cause millions of gallons of water to be used. If there are commercial units, more water will be used. And the HOA will be watering grass. That is a lot of water when we are in an extreme drought situation already.

2. **Traffic**. I think that to afford a unit, there will have to be at least 2 working adults for each unit. That is at least 4700 people in a 2350 unit development. That means at least 4700 cars. Where will they all park? I'm sure each unit will not have a 2 car garage. Even if only half

of them drive to work, that will cause a lot of traffic problems. Can you imagine 2350 cars spilling onto Federal in the morning?? The light rail isn't the answer. Probably only a few of them will take the light rail.

3. Very few parks are planned. The city has a policy that requires a certain amount of space for parks and the developer has already been told to pay cash instead of providing the required amount of parks. That part of Westminster already has very few parks and the plan is to add at least 4700 more people and very little park space?? At least the minimum required park space should be enforced. The shutdown because of the pandemic has shown that parks are needed.

4. **Climate Change**. All of the concrete for the development would add a huge heat island and increase climate change. We don't need more concrete!!

5. **Commercial space.** Why put in commercial space when there are many commercial sites vacant?

6. Lack of Infrastructure. Sewer lines, water lines, streets will all have to be built. Who is going to pay for that? Currently many new developments create Metropolitan Districts to pay for infrastructure. Who pays for that? The home owners through property taxes. And the taxes are huge. Reunion is one example. Taxes there are large because of the bonds created by the Metropolitan District (usually controlled by the builder not the home owners). There have been many articles in the Denver Post about Metropolitan Districts.

Submitted by:

Pat Bird

10662 Brewer Dr.

Northglenn, CO 80234 (If this development is built that lack of water and traffic problems caused will affect more than Westminster.)

#### Broomfield, City of

From: Andrew Collins <andrew.collins@broomfield.org>
Sent: Friday, May 14, 2021 9:30 AM
To: Spurgin, Andrew <aspurgin@CityofWestminster.us>; Westminster Forward
<westminsterforward@CityofWestminster.us>
Cc: Anna Bertanzetti <abertanzetti@broomfield.org>
Subject: RE: FW: Reminder - Referral - first draft Westminster 2040 Comprehensive Plan

Hi Andrew, thanks for letting us review the draft Westminster Forward Comp. Plan update, it looks great so far. We have a few minor comments that we wanted to pass along at the draft stage. In general, the proposed update looks to have minimal concerns to Broomfield. Chapter 2 Community Places, and Chapter 3 Land Use and Development, do identify development and character areas for development (*Focus Areas* and *Transition Areas*) with a few adjacent to Broomfield. There are no real red flags, just a few minor considerations noted for a couple locations, noted below:

Chapter 2 Community Places

Five Focus Areas are identified "that have the greatest potential for growth and change in Westminster, with more compact mixed-used development". Two of these Focus Areas are adjacent to Broomfield: The North I-25 North Focus Area, and the Church Ranch Focus Area.

#### North I-25 Focus Area page 35.

Comment: Broomfield adjacent areas along 136th Ave. are designated as retail/commercial as well. However, it seems like an opportunity for *mixed-use* commercial land use here along 136th Ave. as it moves into Broomfield. Consider broadening the Land Use designation to more mixed-use here. See comment under Map 3.3 Land Use Diagram below also.

#### **Church Ranch Focus Area page 38**

Comments: Proposals seem in-line with Broomfield's goals of transit supportive development, density, and mixed-use along the US 36 corridor. Nothing of specific concern noted.

#### Chapter 3 Land Use Development

#### Map 3.3 Land Use Diagram page 67

Comments: Could encourage considering a future *Mixed Use* designation on the area of 136th Ave. and Huron. St. / Orchard Parkway, instead of strictly commercial or office. More mix of uses with greater housing allowance (and densities) would be transit supportive and indicative of future vision of a gateway at this location (recognizing the existing character is big box and retail). This area is also located along an RTD bus route (8), and within a quarter mile of a second RTD bus route along Huron St. and 134th Ave.). Broomfield's land use designation is strictly commercial here as well, but would make sense to consider mixed use designations in this area moving forward.

Thanks again, and let us know if you have any questions.

#### Andrew Collins, AICP

Senior Urban Designer City and County of Broomfield Community Development I Planning Division 303-438-6318 andrew.collins@broomfield.org

#### Byrne, Mike

From: Mike Byrne <mbyrne@brealtyadvisors.com>
Sent: Tuesday, May 25, 2021 3:42 PM
To: Spurgin, Andrew <aspurgin@CityofWestminster.us>
Cc: Seitz, Anita <aseitz@CityofWestminster.us>; Demott, David
<ddemott@CityofWestminster.us>; Rich Seymour (rich4westminster@gmail.com)
<rich4westminster@gmail.com>; Smith, Lindsey <llsmith@CityofWestminster.us>; Skulley,
Kathryn <kskulley@cityofwestminster.us>; Jjvoelz@cityofwestminster.us; Tripp, Don
<DTripp@CityofWestminster.us>; Downing, Dave <DDowning@CityofWestminster.us>; Jeffery
D Willis - Berkeley Homes (jwillis@liveberkeley.com) <jwillis@liveberkeley.com>; William R
Kearney <wmkearney@sbcglobal.net>; Linnea Nichols - The Estate of Ruby V. Holtzclaw
(Lnichols20171@gmail.com) <lnichols20171@gmail.com>; Edward Ruvins
(eruvins@yahoo.com) <eruvins@yahoo.com>
Subject: [EXTERNAL] FW: Westminster 2040 Comprehensive Plan-- FEEDBACK FROM 3

VACANT LAND PROPERTY OWNERS IN WESTMINSTER ALONG SHERIDAN BLVD

FROM: LINNEA NICHOLS- HOLTZCLAW PROPERTY- 8.8 ACRES AT 101 ST TO 102ND AND SHERIDAN

EDWARD RUVINS- AMBERWOOD PROPERTY 4.62 ACRES AT 101 ST AND SHERIDAN BILL KEARNEY- HEWIT- HAWN PROPERTY 25.6 ACRES AT SWC 104<sup>TH</sup> AND SHERIDAN MIKE BYRNE- LANDOWNER CONSULTANT

PER THE CITY'S REQUEST FOR LANDOWNER FEEDBACK IN EMAIL BELOW FROM CITY STAFF WE HAVE THE FOLLOWING INPUT REGARDING THE PROPOSED REVISED COMPREHENSIVE PLAN.

WE ARE 3 PROPERTY OWNERS THAT OWN VACANT LAND ALONG SHERIDAN BLVD. WE HAVE BEEN WORKING WITH CITY STAFF AND BERKELEY HOMES OVER THE PAST 3 YEARS TO CREATE A LAND PLAN THAT ALLOWS THE 3 PARCELS OF LAND TO DEVELOP AS A RESIDENTIAL COMMUNITY. THE PLAN SHOWS AND OVERALL DENSITY OF 5.18 UNITS TO THE ACRE SO LOW/MEDIUM DENSITY RESIDENTIAL.

BECAUSE 102<sup>ND</sup> AVE GOES THROUGH THE MIDDLE OF THE PROPERTIES CITY CODE REQUIRES US TO CALCULATE DENSITY SEPARAETLY ON THE NORTH AND SOUTH SIDE OF 102<sup>ND</sup> VERSUS JUST SHOWING ONE OVERALL DENSITY.

BECAUSE CITY STAFF HAVE ASKED FOR OPEN SPACE/PARKS AND 160 FOOT SETBACKS ALONG 104<sup>TH</sup> AVE WE HAVE HAD TO BREAK UP THE DENSITY INTO A COMBINATION OF R-5 AND R-8.

ALSO IN ORDER TO CREATE A VARIETY OF HOUSING TYPES FOR WESTMINSTER RESIDENTS AFTER RECEIVING FEEDBACK AT APPROXIMATELY 10 NEIGHBORHOOD MEEETINGS OUR BUILDER, BERKELEY HOMES, HAS DESIGNED A PLAN WITH 2 TYPES OF SINGLE FAMILY HOMES, PARIED HOMES AND TOWNHOMES.

THE CITY'S CURRENT PROPOSED COMP PLAN CHANGES SHOWS ALL 3 PARCELS AT THE R-5 DENSITY WHICH IS IN LINE WITH OUR OVERALL DENSITY OF 5.18 DUI.

BUT FROM A PRACTICAL STANDPOINT IN ORDER TO PROVIDE THE MAJORITY OF THE OPEN SPACE ALONG 104<sup>TH</sup> AND IN ORDER TO PROVIDE THE 4 HOUSING TYPES SOME OF OUR LAND NEEDS TO SHOW R-8 AND SOME R-5. (SEE ATTACHED). WE ASK CITY STAFF AND CITY COUNCIL TO CHANGE THE PROPOSED DENSITY ON THE REVISED COMP PLAN TO COINCIDE WITH OUR BUILDERS LOT PLAN.

WE BELIEVE CITY STAFF SUPPORTS OUR PLAN BECAUSE IT CREATES HOUSING DENSITY AND DIVERSITY THAT IS CONSISTANT WITH THE SURROUNDING NEIGHBORHOODS AND IT ALLOWS THE 3 PARCELS TO BE PLANNED TOGETHER VERSUS EACH PARCEL TRYING TO DEVLOP SEPARATELY.

THANK YOU.

#### <u>CDOT</u>

From: Loeffler - CDOT, Steven <steven.loeffler@state.co.us>
Sent: Tuesday, April 27, 2021 3:37 PM
To: Westminster Forward <westminsterforward@CityofWestminster.us>
Subject: CDOT comments for Westminster 2040 Comp Plan

Our comments are attached.

· Overall, the plan is legible, has good flow and is well written.

• Chapter 4, we are unable to locate in the tables, figures, maps or appendices where the roadway cross sections are illustrated that would accompany Figure 4-3. The RoW profiles are critical in planning for future growth, coordinating with adjacent communities (especially on roadways that are edges to the community) and to illustrate the RoW's function to accommodating storm drainage, utilities and multi-modal public improvements.

• We noted the mention of the Jefferson Parkway in the executive summary, yet Figure 4-3 does not show this planned alignment. While mostly on the western outskirts of town, it will become a factor in traffic patterns if it is built. Not to show its planned location-alignment on figure 4-3 or include the City's acknowledgement of it in Chapter 4 is either an oversight or omission?

• Recently, the State of Colorado updated the Utility Accommodation Code. This code speaks to the need, rules and best practices for sharing the roadway / rights-of-way with the lifeblood of the community. (water-sewer-powercommunications, etc.). While this Comprehensive plan has excellent grasp of the community's needs, what is missing from Chapter 8 is the status and strategy for the utility grid that lies beneath. In the executive summary, it is mentioned that most of the City's utility network was originally put in through developer funded programs more than 50-years ago. Now that they are aging, challenges lie ahead for sustaining, building resiliency, and increasing the delivery of power and broadband that will be needed for efficient (and green) mobility's of the near future. It is most certain that by 2040, the vehicles that use our roadways will evolve. To advance the strategies of TDM, a paragraph of two is recommended to recognize how utilities (especially power and broadband) are tightly entwined, and planned for, particularly that which exists within the public RoWs.

• The State Access Code, sections 2.12 and 2.13 promote and support the concepts and adoption by local agencies of both Access Control Plans and Interchange Management Plans. These are effective tools, which can shape growth and protect the functional integrity of our roadways. CDOT has also been supportive of Planning Environmental Linkage Studies (PEL's) of select corridors. We are also supportive of Safety and Operational studies for critical corridors. It is recommended that within this "Comprehensive" Plan, a placeholder be established to accommodate these smaller area plans, sometimes which Westminster is a stakeholder or partner of, that are important to guiding community growth.

#### **Steve Loeffler**

Permits Unit- Region 1

#### Chamber of Commerce, Westminster

January 19, 2022

Dear Mayor and City Council,

On behalf of our members who comprise Westminster's business community, we write today to encourage the prioritization of the city's comprehensive land use plan during your strategic planning meeting this month. As you are aware, this is a crucial city document. A draft was presented in September 2021 to council, before being temporarily delayed prior to elections. With no apparent date announced for when this item will be discussed again, and after nearly 4 months has passed since it was last presented; we urge the Council to prioritize bringing this up for discussion.

While all parts of the plan are of importance to the future vision of our city. The third chapter included in the plan, Land Use & Development, to update municipal codes relative to development to ensure the goals and policies of the Westminster Forward plans are actionable relative to land development, is integral to our existing and future businesses; and the ability for us to continue to provide a competitive environment for our local economy.

In addition, we encourage the prioritization of economic resiliency in a way that allows for synergy between Chamber, City and Council. This priority item could manifest in a working group that takes actionable steps to best support our local economy as we have lobbied for particularly when COVID unfolded. And it could be made up of leadership of both our organizations and interested councilors. This same group can handle implementation of listening tours, administration and marketing of business funding opportunities (i.e. water assistance fund) etc.

As separate entities, we individually offer programs that benefit the business community, and this synergy would allow us to work collaboratively on ideas and initiatives rather than the Chamber simply disseminating information. This relationship would also help us avoid duplicative programs as have occurred in the past and allows us to leverage one another for our individual strengths. For example, where items that require swift action could be handled by a private organization that is more agile, readily gets the unvarnished truth and has a direct feed to our businesses.

As always, the Westminster Chamber stands ready to continue to assist with providing input on city projects, representing business interests in working groups, and engaging with our business community as a private sector stakeholder.

Sincerely, Juliet Abdel, MS, IOM President & CEO Westminster Chamber of Commerce

<u>Coyne, Jerrie</u> From: Jerrie Coyne <<u>jitterbuggers@comcast.net</u>> Sent: Monday, September 13, 2021 7:35 PM To: PCPubComm <<u>PCPubComm@CityofWestminster.us</u>> Subject: [EXTERNAL] Opposition of Westminster Heights

I am totally opposed to the plan to develop the property currently called the "farm" into the proposed development of Westminster Heights.

First off, the last thing this area needs is more density. Everywhere you look in Westminster apartments are sprouting up and the traffic is becoming more crowded with each project.

The water required to furnish 5,000 people is huge and it doesn't make sense to tax our current system about which there are already huge concerns.

Furthermore, this area does not have enough parks and open spaces for the current residents. According to current information this area surrounding the proposed development does not have the required open space and parks that is specified in the minimum Public Land Dedication code requirements. Having the city accept money instead of supplying this area with open space and parks does not solve the problem of too little open space/parks for its citizens

Lastly, the amount of traffic generated by adding 5,000 or so cars to this area is unthinkable. Consider now that the only two main ways to exit this property going north to south is Lowell Blvd and Federal Blvd. and the only east to west roads are 88<sup>th</sup> Ave. and 84<sup>th</sup> Ave

This is a horrible plan and I urge you to think of the current residents and their desires and not the amount of money that the City of Westminster would gain in revenue

Please, Please listen to the residents and do not approve this horrible idea.

Sincerely,

Jerrie Coyne.

#### Cronenberg, Heather

From: Heather Cronenberg <heatherc@taibuild.com>
Sent: Thursday, June 24, 2021 12:52 PM
To: Spurgin, Andrew <aspurgin@CityofWestminster.us>; Downing, Dave <DDowning@CityofWestminster.us>
Cc: Dana Talarico <dana@taibuild.com>
Subject: [EXTERNAL] Comp Plan Submittal- 84th Campus

Good afternoon Andrew and Dave,

On behalf of St. Anthony North 84<sup>th</sup> Campus- Centura Health and The Talarico Company, please see attached narrative around the redevelopment of the 84<sup>th</sup> campus site.

#### 84<sup>th</sup> Campus Redevelopment Opportunity

#### **Mission and Values**

Centura Health has served the health needs of this community for more than 50 years and considers this a legacy site in the City of Westminster.

Centura Health alongside a respected developer intends to reimagine the site with this history and tradition in mind, continuing the long-term relationship with its patients, residents, and generations of families it has served over the years.

Centura Health lead a community-based needs assessment for this area in 2019/2020. Through this process, the community and stakeholders identified the need for a new Emergency Room facility and a variety of housing options including, multi-generational independent living, senior living, and continuum of care.

Centura and its development partner intend to facilitate the intentional repurposing of the entire site with more efficient, state of the art uses and a cohesive design.

By redeveloping the site, SAN is seeking to serve the population who:

- Desire to remain in their community as personal needs require alternative living options and opportunities.
- Seek familiarity, safety and comfort.
- Reimagine the site in a new sustainable manner with a vision to the future.

#### **Opportunity Reimagined**

Centura envisions the 84<sup>th</sup> Avenue health campus as the future home of a continuum housing community that serves the same diversity of constituents which Centura serves daily for their medical needs and services.

This is similar to many other metro Denver communities who seek multi-generational housing which will afford residents to remain in one area of the city for their entire life and lifestyle.

#### **Campus Land Uses**

St. Anthony's believes that a combination of the following uses can best accommodate the needs of the community and benefit this region:

- Medical Approximately 10,000SF single story
  - Emergency Room Services 24/7
  - o Primary Care clinicians
  - Behavioral Health services
- Senior Living 5-6 Stories with higher density/FAR
  - o Independent
  - Assisted
  - Memory Care
- Housing 3-4 Stories with higher density/FAR
  - o Apartment Homes
  - Multi-Generational housing
  - Townhomes
  - Affordable
  - Attainable
  - Market Rate

#### Plan Framework:

With the City's assistance, these land uses, along with a campus concept will allow for the continuation of emergency medical services at the site. This will further enhance the City's economic resilience and help to fill in gaps around housing needs including the missing midc affordable, attainable, and senior living opportunities.

To accomplish these key goals, St. Anthony's and its development partner ask for flexibility around density, height, and the FAR requirement. In addition, we ask for transition language the Comprehensive Plan that acknowledges unique considerations around the site and that allow for flexibility and the natural progression of the campus well into the future for long te sustainability.

We believe it is critical that the City of Westminster and Centura explore adequate redevelopment tools, land use programs, and custom zoning options for the 84<sup>th</sup> campus an surrounding area so that the community will continue to be served with quality healthcare options they have come to expect, well into the future.

In redeveloping the site, Centura is seeking a true PUD process to reimagine and craft a cohesive site plan that best serves the needs of the community.

We truly appreciate the opportunity to collaborate and discuss options on this site with the City over the past few months.

Sincerely,

Heather Cronenberg

The Talarico Company 303-250-9987 HeatherC@taibuild.com

## Davis, AJ Dear AJ,

Thank you for taking the time to reach out to council in regards to your concern on the zoning of this parcel in the proposed comprehensive plan. I am forwarding your email on to the appropriate city staff member and make sure this issue is addressed during our discussion tonight.

Anita Seitz

Westminster Mayor

She/Her/Hers

(303) 817-5237

On Oct 25, 2021, at 11:49 AM, AJ Davis cprojectstreetgold@gmail.com> wrote:

Dear Mayor and City Council of the City of Westminster,

I am writing this letter because I have been a part of the community at the Westminster Station Area since the 2020 mural festival, Babe Walls. The experience was magical and we interacted with the community for days there and made new friends. The area is primarily working minority families. There are some market rate units mixed with affordable housing units. Art brought together everyone in a joyous fashion and we heard how the art created from the Mural Festival made them feel safe. A little girl approached us with tears in her eyes and said the art made her feel safe in her neighborhood and she thanked us. This also brought tears to our eyes.

The planners have decided to zone the Junkyard (7071 Lowell Blvd) and Stoneyard (6921 Lowell Blvd) in ways that make it unappealing to most developers. The recommendation for these sites are continued commercial use and not matching the mixed-use vision for the area as the TOD station becomes more activated. Thus, the area would remain blighted as everywhere around it grows. This area abuts the creek, is walking distance from Westminster station, and is surrounded by the Nature Play Park and Little Dry Creek Dog park. There is potential for community activation and housing that fits diverse needs in this area that does not currently exist. This area is the most blighted area in the station area, if not the city.

It makes no sense to not make this place safe and inspiring. The area beckons for life. Now it is crime-ridden.

We beg you as Council to make a choice for life in this area. To make the Station all that it can be. This is more than just a land use matter. This is our community.

#### Easley, Jana

September 23, 2021

Westminster City Council 4800 W. 92<sup>rd</sup> Ave. Westminster, CO 80031

Re: 2040 Comprehensive Plan – Letter of Support

Dear Mayor Seitz and City Councillors:

I am writing this letter in support of the 2040 City of Westminster Comprehensive Plan as an owner of property both within the City and within its enclaves. My husband and I have called the Westminster area home since 2010. I am also a city planner by profession. I have been involved in drafting comprehensive plans and updates in both smaller and larger communities, and I use comprehensive plans in my current profession on nearly a daily basis.

The public outreach for the Plan has been very good. I received consistent email updates on the progress of the Plan, participated in community workshops and surveys, and have had numerous discussions with City staff, who have been very helpful.

The Plan is well-thought out and well-organized. The tables, graphs, graphics, and general educational information, such as on water resources, are very helpful. Sustainability and resiliency principles (environmental, economic, social) are woven throughout the plan and will help to ensure Westminster remains a healthy, vibrant, and inclusive community. I appreciate the work that went into the Focus and Transition areas since they are key to setting up expectations for development and also informing the public for possible changes in those areas. Most importantly, the goals and policies appear to be achievable and implementable.

I very much appreciate the effort, forward thinking, and consideration of existing residents and business owners within the area that went into the Plan. Westminster is unique in that it is a complete city where residents can live, work, and recreate, and I am anxious to see what the next 20 years brings.

Very Sincerely,

Jana Easley

<u>Eisenstein, Michael</u> From: Michael Eisenstein <<u>eisenstein.mike@gmail.com</u>> Sent: Tuesday, September 14, 2021 12:49 PM To: Baden, Jennifer <<u>ibaden@CityofWestminster.us</u>> Subject: Re: [EXTERNAL] Planning Commission 9/13 Testimony I recorded part of my message. It's entirety is here...

Hello my name is Michael Eisenstein and thank you for taking time to listen to my testimony at today's planning commission.

I currently own property at Westminster Station and have been working hard alongside my wife in rehabilitating different structures and welcoming exciting new tenants to the area.

I am also the proud landlord to the Larosa Saron Church at the Station and value them as an integral part of the Station community.

I work on various real estate projects throughout the front range but Westminster Station has always been closest to my heart.

Why? Because it is magnificent. So much care and though was put in its planning and execution. So many partners came together to help fund and bring this project to life. Everyone should be so proud of themselves.

We are trying to improve the perimeter of the Station Park because the Station community deserves that.

Our area of focus is the neighborhood and blight of the Stoneyard & Junkyard on Lowell Blvd where the new nature park is being constructed. This area surrounds the Nature Park and the Little Dry Creek Dog Park. It fronts the creek and it's pathways lead directly to the Station.

It is now a dead zone. It is now blight and a high crime area. We want to revitalize it. We are requesting the area be included in the station area so we can make it magnificent.

The current zoning and form controls in the proposed Comprehensive plan will keep it blight for many years to come. And that was not the intent when creating Westminster Station. That is not in the interest of the community or city.

We believe the way the Comprehensive Plan is currently drafted not only negates the vision but also downgrades density for the Stoneyard and Junkyard which kills any development. Instead of appreciating the moment to finally spark the station it is ending any talk of development for this area.

If possible we would like to meet with you at the location and give you a walking tour. I think this is an important moment to fully realize the early sentiment to revitalize a neighborhood.

We believe this is an opportunity to remove one of it's most blighted areas and create happiness, health, and revenue for the city and its citizens.

Thank you for your time.

#### Fell, Jeffrey B

From: Jeffrey B Fell <jeff@sulitgroup.com> Sent: Friday, July 2, 2021 12:52 PM To: Westminster Forward <westminsterforward@CityofWestminster.us> Subject: [EXTERNAL] Comment Letter – Westminster Comprehensive Plan Please see the attached letter to Westminster City Counsel and Dave Downing, Community Development Director.

Dear Westminster City Counsel and Dave Downing, Community Development

#### Director

We write in support of the Westminster Forward 2040 Comprehensive Plan, as presented to the City Council on April 5, 2021. We commend the City for its thoughtful approach and for the robust public outreach.

While there are many aspects of the Plan, these comments focus on updated Land Use designations of Medium Density Residential.

We recently acquired undeveloped property in the Park Center neighborhood and have been discussing development options with City Planning. Although there are myriad development options for our property, some form of residential seems to best suit the neighborhood, best meet the community's needs and offer the most viable path forward.

The Comprehensive Plan wisely identifies the "Missing Middle" of housing options, as well as the need for employee housing. In addition, the Plan addresses the City's approach to the outdoors through a comprehensive, integrated parks and open space system, as well as the City's goal to be one of the most sustainable, safe and healthy cities in the United States.

By designating a new area of the Park Center neighborhood for medium density residential use (See Map 3-3), the City follows through on the worthy goals and objectives articulated in the Plan. This designation paves the way for development of employee housing to serve the high concentration of businesses near Park Center and to provide additional inventory of residences to begin addressing the "Missing Middle".

Allowing for sensible residential development near employment centers increases sustainability and quality of life. The newly designated area is also adjacent to City open space and trail systems, allowing for seamless integration of the outdoors into any new residential development, which facilitates the health of residents through outdoor recreation and also increases the ease of alternative forms of transportation, such as biking to work using the City's extensive trail network, which is increasingly regionally integrated allowing for residents to bike to work at employers as far away as Boulder and Denver.

Further, increasing the availability of appropriate residences in the Park Center area contributes to the "Neighborhood Unit" concept embraced by the Plan.

The Park Center neighborhood currently contains substantial employment opportunities, commercial businesses with both neighborhood and regional appeal, single-family homes and high density residences. The only missing component is medium density residential, which will provide additional housing opportunities for area employees, as well as low maintenance options for aging residents or those who prefer a townhome or similar residential option.

Beyond our encouragement to "stay the course" and approve a version of the Plan that includes additional medium density land use designations in the Park Center neighborhood, we would encourage the City to consider a land use designation that also allows for some flex commercial uses. As the Plan correctly identifies, employer demands are evolving and seem to embrace land uses that allow for additional innovation and entrepreneurship. Allowing some flex

commercial use would serve as a transition from the "Employment Flex" designation that dominates the Park Center area and adjacent residential and open space designations. Expanding land use to include some flex commercial uses would also further animate the area, creating more jobs and building a stronger neighborhood.

Thank you for considering these comments. We look forward to continuing to participate in the public process regarding the Comprehensive Plan and to moving forward with a land use proposal once the new Plan is adopted.

Sincerely,

Jeffrey Fell

JAFT Development

6521 W. 91st Ave. Westminster, CO 80031

Mobile: 720-253-5923


#### Garcia, Veronica

From: Veronica Garcia <<u>vrongarcia@gmail.com</u>> Sent: Friday, September 10, 2021 3:15 PM To: PCPubComm <<u>PCPubComm@CityofWestminster.us</u>> Subject: [EXTERNAL] Westminster city planning

Hi, I would like to add my comments and pictures for responsible development to the public record for consideration in the Planning Commission vote on the comprehensive report.

Once this is gone, it will be gone forever.





From: Veronica Garcia <<u>vrongarcia@gmail.com</u>>
Sent: Friday, September 10, 2021 3:09 PM
To: PCPubComm <<u>PCPubComm@CityofWestminster.us</u>>
Subject: [EXTERNAL] Westminster Heights/Farm Comp Plan

Hi,

I would like to add my comments for responsible development to the public record for the Planning Commission vote on the comprehensive plan.

The plans don't appear to align with city goals - historical and new. They also don't align with the current structure and pristine nature of the neighborhood as is or was historically developed. The plan includes more density via more apartment buildings. There are little to no plans for parks and open space. Current antiquated infrastructure will be impacted by the development with through streets to take on all of the new traffic, however improvements/upgrades and safety is not included for those streets that fall outside of the development such as 82nd...which is set to become the next condescended and heavily trafficked road where people can't even get out of their driveways similar to Lowell. Additionally, many surrounding streets have no sidewalks, little to no street lights and no stop signs, speed bumps or traffic signs or lights for speeders.

There is a major problem in this city with inequality in access to parks. Not to mention this destruction/obstruction of view corridors with building heights.

The Water Supply Plan is not approved nor has answers to density proposals.

The traffic and congestion will be dangerous for those traveling on foot, by bike or by car.

There is a total lack of infrastructure holistic supporting infrastructure inside and outside of the planned development area to sustain the high density plans. Do not be fooled by the perceived pros of argument for high density living. Would you want a massive apartment building and no parks near your homes?

This puts a heavy strain on the existing communities within our beautiful and unique city.

How would this really meet the goal of sustainability without a canned and unproven sound bite for high density living? How has that faired for cities in other states and countries? There will be little to no privacy as well.

Why is City planning okay with not complying with the minimum Public Land Dedication code requirements in 11.6.8? The minimum bar is not being met!

Once this is gone, it will be gone forever :(.

#### **Growing Home**

From: Karen Fox Elwell <Karen@growinghome.org>
Sent: Thursday, August 19, 2021 8:24 PM
To: Spurgin, Andrew <aspurgin@CityofWestminster.us>
Subject: [EXTERNAL] RE: input requested - Westminster Comprehensive Plan Hi Andrew,

Thank you so much for this opportunity to provide comments. Please see my comments in the attached document. Please let me know if you have any questions about my comments.

16 comments

PAGE 1
<b>FoxElwell</b> Aug 18
Would the word "equitable" or "inclusive" be appropriate to use here too? I think it would be a beneficial concept to include at the onset.
PAGE 2
<b>FoxElwell</b> Aug 18
Could you use the word residents here? Inhabitants feels very impersonal.
<b>kFoxElwell</b> Aug 18
While I think I understand what "buildout" means, you might want to better explain this for external audiences.
<b>FoxElwell</b> Aug 18
Do you explain underserved somewhere else? This term can be used in a lot of ways so it would be good to explain what it meant.
PAGE 10 3 N
FoxElwell Aug 19
I don't like the division of food assistance and food access. In my min this paragraph is also about food access. I think there should be some data in this section about prevalence of hunger/food scarcity in Westminster. Some of the info on pg. 129 might be relevant here.
<b>FoxElwell</b> Aug 19
Should this be "complements" instead of "compliments"? I think the word "pairs" might be even better.
kFoxElwell Aug 19
Is there a way to make this sound more substantial? Something like "The City's Human Services Board provides \$XX each year to support XX food banks that serve XX people."? Do you want to mention how COVID has impacted food insecurity anf the City's increased efforts in

partnership with Growing Home during the pandemic?

PAGE 11 🗩 kFoxElwell Aug 19 I'm not sure if this is due to me not reading the preceeding chapters, but this phrase about seniors seems out of place and not related. You might need to better explain the connection kFoxElwell Aug 19 Do you want to mention how the pandemic raised awareness of how close to crisis so much of our community is in and that with crisis comes a need for more food access supports? This might go in the section above too. **kFoxElwell** Aug 19 What is a walkshed? I don't think this is a commonly understood term. 🗩 kFoxElwell Aug 19 Is this the community garden with Growing Home at the Irving Street Library? If so, it is past planning and is in its 2nd grow season. PAGE 19 **kFoxElwell** Aug 19 I'd be curious if this data is available broken down by demographics & if so, if there are disparities in demographics. If so, maybe it's worth noting that as it relates to being an inclusive and equitable community PAGE 21 **kFoxElwell** Aug 19 I feel like this statement needs to come earlier in this chapter. It sets the stage for some of the food assistance & food access work. It also relates to the need for healthy recreation PAGE 23 **kFoxElwell** Aug 19 Could Growing Home be a services called out here? PAGE 28 kFoxElwell Aug 19 What about culturally relevant foods - could this be "access to healthy and culturally relevant foods"? PAGE 30 kFoxElwell Aug 19 Can you use a different term than "the needy"? Best wishes in finishing the plan!

Karen Fox Elwell (she/her/hers) what's this? President & CEO O: 720-407-1974 | C: 303-482-0702 | E: karen@growinghome.org 4 \

### Jenkins, Brandon

On Oct 25, 2021, at 9:49 AM, Brandon Jenkins <<u>bjenkins@sjpicolorado.com</u>> wrote:

Councilors and Mayor,

My name is Brandon Jenkins and I'm the Managing Partner for St John Properties. We are a long-time landowner in Westminster and have partnered with the city, through economic development and other avenues, to provide homes for countless businesses over the past 20 years.

This comprehensive plan change has been in the works for several years, and I personally experienced an unprecedent amount of outreach from the city in conjunction with the efforts to find a plan that addresses major concerns and lays a blueprint for the future. No plan is ever perfect, but surly a plan that has received community input and was drafted by city staff to meet the needs of today will be better equipped to support the city's long-term goals than a plan that was set into motion eight years ago.

There has been discussion about a perceived increase in residential density through this Comprehensive Plan change, but I have not seen that in the documents. It's my understanding that the Plan reduces the amount of residential.

As a business owner I have a lot of things pulling for my time, but I feel I have a civic responsibility to let my representatives know my perspective. I think the council took the right step on the 11<sup>th</sup> to allow some additional time for members to become familiar with the plan, and right now I believe the correct thing to do is **vote yes on its approval**.

Please allow me to share some of my thoughts regarding the Comprehensive Plan you are set to vote on.

I am highly supportive of the recommendation to change the Office/R&D Low Intensity designation to Employment- Flex. Weathering the pandemic has not been easy for any business, or sector of the economy. However, the flex R&D buildings we operate in Westminster have exceeded expectations during the pandemic because they provide housing for a wide array of businesses.

It may seem like my interest in promoting the Employment-Flex designation is self-serving, but I truly believe Westminster would be keeping in line with other local municipalities with this forward-thinking change. I do business several local municipalities, including the City and County of Broomfield. Most have recently embraced the employment-flex business model in their business communities. Today's research and development "flex buildings" are highly sought after among startup companies and the full spectrum of small and large businesses. I truly appreciate the time and effort you have put into reviewing the Comprehensive Plan and don't take lightly the decisions you must make in voting in favor or against the plan; However, I ask you to now please support the small business and startups that would like to call Westminster their home by voting to pass the plan.

Thank you, Brandon

### Jourgensen, Michael

From: Michael Jourgensen <<u>iourgensenmichael@gmail.com</u>> Sent: Saturday, October 23, 2021 6:16 PM To: Public Comment <<u>publiccomment@CityofWestminster.us</u>>; Seitz, Anita <<u>aseitz@CityofWestminster.us</u>>; Demott, David <<u>ddemott@CityofWestminster.us</u>>; Seymour, Rich <<u>rseymour@CityofWestminster.us</u>>; Skulley, Kathryn <<u>kskulley@cityofwestminster.us</u>>; Smith, Lindsey <<u>IIsmith@CityofWestminster.us</u>>; Voelz, Jon <<u>jvoelz@CityofWestminster.us</u>> **Subject:** [EXTERNAL] Concern About 2040 Comprehensive Plan Hi,

I am writing as a Westminster resident in opposition to the adoption of the 2040 comprehensive plan. I stand with my fellow residents who I've spoken with against this plan. The overwhelming majority of us are against this plan. It does not fit the vision of Westminster that we all chose to live in. We do not want this much massive growth in such a short time, with so little remaining space. This plan is incongruous with the city's history and does not belong here. This is upsetting and depressing and outrageous, and will have negative consequences on the way we all live.

Thank you, Michael Jourgensen

### <u>Kaiser, Mark</u>

From: MARK KAISER <<u>mlkddk@outlook.com</u>> Sent: Tuesday, September 14, 2021 8:14 AM To: PCPubComm <<u>PCPubComm@CityofWestminster.us></u>

**Subject:** [EXTERNAL] A suggestion for the "Farm" and many reasons why developing this area is not a wise use for the parcel'

Climate change is a real and present danger. Air pollution negatively impacts Coloradans and residents of Westminster. I was happy to have the opportunity to testify at the Air Quality Control Commission (AQCC) to adopt regulations that will make a meaningful pathway to achieving Colorado's carbon reduction goals and improve air quality. I was joined by many local leaders

This was a statement made by Mayor Seitz and Legislator Faith Winter. Yet when a project that would negatively affect the environment and raises the temperature of a project within their own city, all the people who talk about the things that would affect the climate adversely within their own city advocate for a project that would have a negative effect on the climate and of their home city. And I believe this project would have all of the below listed problems if allowed to go forward.

- More density, more apartment buildings.
- Destruction of view corridors with building heights.
- Lack of parks and open space.
- Inequality in access to parks.
- Water Supply Plan is not approved nor has answers to density proposals.
- · Climate Change and urban heat islands
- Traffic and congestion.
- · Lack of infrastructure.
- The strain on existing communities.
- Does not meet the goal of sustainability.

City Comp Plan is not emphasizing/complying with the minimum Public Land Dedication code requirements in 11.6.8--the minimum bar not being met!

Therefore, I would like to propose a different solution to this development. Several years ago, the City of Westminster and the City of Broomfield came together and purchased the Metzger Farm on 120th and Lowell Blvd for open space to be utilized by the citizens of both cities. Why can't a partnership be formed in conjunction with Adams County, City of Westminster, the City of Federal Heights to save this area for open space and benefit the citizens of all entities instead

of developing a project that will cause so many problems in the environment for our communities? In closing, *We should be thriving community of safe neighborhoods and beautiful open space that is sustainable and inclusive. This development is neither sustainable or inclusive for Westminster or South Adams County.* 

Mark Kaiser 7035 Zenobia Street Westminster, Co 80030 3035980630

### <u>Kalavity, Karen</u>

From: Karen Kalavity <integradesign1@yahoo.com> Sent: Monday, November 29, 2021 11:45 AM To: Seymour, Rich <rseymour@CityofWestminster.us>; Smith, Lindsey <llsmith@CityofWestminster.us>; ddmott@cityofWestminster.us; rmconne@cityofwestminster.us; Caldwell, Patrick <PCaldwel@CityofWestminster.us>; Spurgin, Andrew <aspurgin@CityofWestminster.us>; Baker, Bruce <bbaker@cityofwestminster.us>; Nurmela, Sarah <snurmela@cityofwestminster.us>; McNally, Nancy <nmcnally@cityofwestminster.us>; Ezeadi, Obi <oezeadi@cityofwestminster.us>; City Clerk <CityClerk@CityofWestminster.us>; Save the Farm <savethefarm2019@gmail.com>; Karen Ray <2karenray@gmail.com>; John Palmer <kustomjohnny@msn.com>; Elaine Adair <elaine.adair1@gmail.com>; Karl Merida <kmerida@gmail.com> Subject: [EXTERNAL] Westminster Water Study and More....

All,

I am very glad to know that **City Council** is re-considering the water treatment plant and other water issues in Westminster. There have been a lot of distracting, confusing and just plain dishonest assertions made with regard to the water supply and its impact on existing residents and businesses as well as the true availability of water in Colorado, as a whole. This definitely needs to be cleared up before any & all new construction/development can proceed, or before we can actually OK any 2040 Comprehensive Land Use Plan for the future. As a citizen who has a right to know about the City and Planning Department's plan for water. land use and more, I have been in contact with Andrew Spurgin and Patrick Caldwell of the Westminster Planning Department. These people seem to be reluctant to share - or are actually ignorant - of any real "concrete" information about the availability of water, especially considering that ALL municipalities within the state of Colorado are facing water shortages and a lack of water sources. This is because we have used up all available water sources and are now looking to steal even more water from the Western Slope (now in severe drought - partly due to overuse of water brought to the Front Range), mountains and other remote areas to accommodate excessive home-building and construction along the Front Range at the expense of natural areas within the state. This has got to stop. Our natural areas are now at risk of having rivers dry up, of having ecosystems destroyed and of having land dry up and become even more susceptible to fire risk and damage. We cannot build out the Front Range at the expense of the natural habitat and beauty of the rest of the state of Colorado! The Planning Department also seems to be unwilling - or unable - to be accountable to the number of people our current water infrastructure and supply is now handling or will be able to handle within just the next couple of years. On the one hand, we seem to have a current population of just under 119,000 people in Westminster with several ongoing and pending

homebuilding and commercial projects underway which will add even more people, water needs and resource use to the current count. Some of these include:

- 1. Legacy Ridge West
- 2. Winters Subdivision
- 3. Northwest Business Park
- 4. Moorings (Hidden Lakes)
- 5. Lucent Technologies
- 6. Promenade West
- 7. Country Club Village
- 8. Laurel Business Park
- 9. Schoenberg Farm
- 10. Brookhill Focus Area
- 11. Mandalay Gardens (Senior Housing)
- 12. Orchard Town Center
- 13. Builders Square (Westglenn)
- 14. Westminster Senior Living
- 15. 108<sup>th</sup> and Wadsworth (homes and mixed use)
- 16. St . Mark Village
- 17. New Downtown
- 18. Uplands

At a maximum build out population count of 130,000 people or so by 2035, it appears that Westminster has already maxxed that number out in the year 2021. If we include the proposed Uplands population to the mix....then we are actually OVER the maximum build out number for the year 2035 ...**RIGHT NOW**!

This is crazy and just plain irresponsible planning.

Planning Departments used to be watchdogs over irresponsible developers. Now, the planning departments within the state have become nothing more than "handmaidens" for greedy and corrupt developers who want to cash in on the housing market here in Colorado. We have got to re-evaluate the role of planning departments and city official's roles and expect to see these departments and people **PROTECT** citizens and their city's resources, rather than becoming tools for the exploitation and selling out of these natural resources such as land, water and infrastructure amenities, through shady dealings with developers.

We also need to re-evaluate the role of the **2040 Comprehensive Plan** to provide a framework for responsible growth within the next few decades, rather than using this important document to become nothing but a handbook for the developers to push through any and all non-sustainable projects that THEY WANT, rather than projects that are actually **GOOD FOR THE** 

**COMMUNITY**. To this end, it will be important for the city of Westminster to incorporate these workable strategies within the new 2040 Comprehensive Plan rather than simply stating non-attainable and wishy-washy "goals":

### Workable Strategies for Sustainable 2040 Goals:

1. Set aside 30% of land within Westminster for Open Space, Parks & Agricultural Lands.

2. Reduce Potable Water Use by incorporating Reclaimed Water for landscaped areas, rather than taking out plants altogether. Plants, including trees, are very important since they remove toxins from the air, create carbon sinks, and provide beauty & shade for humans and habitat for animals.

3. Plan for Appropriate Public Transit instead of depending on heavily increasing fossil-fuel dependent auto use (electric vehicles still depend on fossil-fuel sources for electricity). We must plan for effective multi-modal roadways and paths and reduce our carbon footprint.

4. Ban the use of pesticides and herbicides within Westminster – especially within our park system. Pesticides and herbicides are poisons that kill insects/animals and contaminate our water supply.

5. Require all new architecture and construction to be net-zero energy-consumptive by requiring: Passive solar, solar roofs, geothermal components, etc.

6. Require that newly proposed and existing apartments/large housing projects include recycling containers and appropriately sized dumpster containers within their complexes. Strongly "encourage" dumped furniture, etc. find "new homes" by way of thrift stores, etc. before dumping perfectly good materials into landfills.

7. Many, many other important strategies that will allow us to go into the 21<sup>st</sup> century with a real plan of action, rather than a poor copy of what really never even worked out that well, even in the last century....

Thanks, Karen Kalavity

**To:** savethefarm2019@gmail.com; Public Comment; City Clerk; refarmer81860@gmail.com; pottercourtney16@gmail.com; Kathleen.Dodaro@gmail.com; kristinejuddireland@gmail.com; integradesign1@yahoo.com; sarahnurmela.cc@gmail.com; jonvoelz.council@gmail.com; reelect@daviddemott.com; nancy@mcnallyformayor.com; Bruce Baker; Kathleen Dodaro; Skulley, Kathryn;

Seymour, Rich; Obi Ezeadi; Voelz, Jon; Seitz, Anita; Seitz, Anita L; Smith, Lindsey; David DeMott; Sarah - CPD

CE3124 City Planning Manager Nurmela; Sarah Nurmela; Shannon Bird

**Subject:** [EXTERNAL] Importance of NOT rushing through the Westminster 2040 Comprehensive Land Use Plan

Date: Monday, October 25, 2021 11:40:13 AM

CAUTION: This email originated from outside of the organization. Do not click links or open attachments unless you

recognize the sender and know the content is safe.

### All,



This map is a reminder of how important it is to have a good land use policy in place. As you can see, Haiti and the Dominican Republic are both part of the same island of Hispaniola. But Haiti has had a far different environmental history than the Dominican Republic, and that has made ALL the difference. We are now hearing of thousands of Haitian refugees who want to pass the Mexican/U.S. border for asylum, whereas, there are far fewer people come to the U.S. from the Dominican Republic. Some people coming from the Dominican Republic are actually highly regarded professional Baseball players

### that the U.S. has actively recruited. What has been the difference? Well, the big difference has been the two countries land use policies and implementation, throughout the years:

Haiti shares the island of Hispaniola with the Dominican Republic. It is a beautiful country but has a long and difficult history. As a French colony with hundreds of thousands of slaves, Haiti was one of the wealthiest countries in the Caribbean through the sugar and forestry industries and the importation of African slaves. In 1804 after 500,000 slaves revolted, Haiti became the first black republic to declare independence. But one of the ways that Haiti chose to finance its new government was to further decimate its forests through sales of timber. Ensuing years of political corruption, violence, and a debilitating annual hurricane season have turned Haiti into one of the poorest countries in the Caribbean.

One of the biggest problems was the deforestation and cutting of old growth timber for sugar cane plantations and for premium lumber. This left the country without any natural buffers from hurricanes and now, many decades later, people are suffering from actions that took place over 200 to 300 years ago...that is the devastation of the environment for capital gain. If the old growth forests had been kept in place for buffering, the hurricanes would have been far less damaging, leaving people with a home to live in. Unfortunately, because of human greed, the natural environment was destroyed for short-term gain, while people (and other creatures) are paying the price for damage that was done years and years ago.

The Dominican Republic, on the other hand, did not destroy so much of its forests for lumber and sugar-cane production. It left much of its land in its natural and beautiful condition. This country still shares some of the basic destructive history of being a place of gentle people who were "conquered" by Columbus and other Europeans, but the people of the Dominican Republic took out far less of its forests and natural areas. Therefore, it has been able to better withstand hurricanes, earthquakes and other natural disasters. It has also been advanced in its adoption of "plant-based water treatment plants", versus industrialized plants, while also using far more renewable energy than Haiti. We can see the difference in how people live from country to country – even though they are right next door to each other. And the biggest difference has been their take on how the "natural environment" is to be handled. Do you take out the natural environment for short term gain, or do you keep it relatively intact for long-term stability. I would say that long term stability is the highest priority.

Right now, in Westminster, we have an opportunity to create a 2040 Comprehensive Land Use Plan for the future. We need to take this seriously and not rush it through just so some out-of-town developers can cash in on the latest land exploitation trends. We need to be thoughtful about our open space and park lands, about how much pollution we are producing, and about how many natural resources we are putting at risk and more.

At a minimum, we need to flesh out the Parks and Open Space portion of the plan as a key component to the rest of the Comprehensive Plan before we can consider the Plan complete enough to vote on or "adopt".

This is an important document that we need more time to perfect. Please wait until the new City Council and Westminster's own residents can truly weigh in on rules and policies that will greatly affect our ability to maintain and create a great city going forward.

Thanks, Karen Kalavity From: Karen Kalavity < integradesign1@yahoo.com>

Sent: Sunday, September 12, 2021 1:00 PM

To: PCPubComm < <u>PCPubComm@CityofWestminster.us</u>>

Subject: [EXTERNAL] Westminster "Heights" comments for Planning Board Review, etc.

### Regarding the Westminster "Highlands", etc.:

In Denver, there is a lawsuit that has been filed against the Denver Planning Department for a perceived Conflict of Interest. That is, the planning department personnel is being paid by the constituents and taxpayers of Denver while accommodating the profits and interest of developers.

I believe that the same thing is occurring in Westminster.

Many residents have let it be known that we do not want to see our special spaces like the Westminster Farm ruined with generic & unsustainable housing, asphalt, cement and view corridor damage. Instead, developers keep pushing for just that. These particular developers, along with their municipal bond investors, can make a lot of money by destroying Westminster and other open lands. They have done a great job of turning much of Adams County into even more low-class nonsense...but these same developers have been thwarted by residents of Ft. Collins who voted in favor of special zoning for a large tract of land to make sure that it remains as Open Space in Larimer County.

The Westminster Farm needs to remain as Open Space as well.

Construction of SUSTAINABLE as well as affordable housing can take place in the NEW DOWNTOWN between 88<sup>th</sup> and 92<sup>nd</sup> west of Sheridan, or in areas of the transit area at 72<sup>nd</sup> between Federal and Lowell. Both of these large-acreage locations already have needed water hookup. We do not need unnecessary construction at the Westminster Farm that will destroy beautiful natural lands and views.

Sincerely, Karen Kalavity

### Kamp, Marge

-----Original Message-----From: Marge Kamp <<u>kamp1@comcast.net</u>> Sent: Monday, September 13, 2021 1:42 PM To: PCPubComm <<u>PCPubComm@CityofWestminster.us</u>> Subject: [EXTERNAL] Development 84th and Federal

We have just experienced the worst summer for climate change and the City of Westminster in its infinite wisdom wants to continue with the high density building. Why? The people don't want this. Why is it that where the ex mayor lives the HOA can require more plants and trees to be planted but other sections of Westminster are unable to maintain their landscapes. Seems like social status discrimination! So my property values go down. What does the city care! How does building in probably one of the most gorgeous views in Westminster full of housing make any sense? You could create a beautiful park here! The whole space and not some little park to appease the masses! It creates so many problems. Maybe it is time we elect people who don't refuse to recognize the problems this city, this state and this nation are enduring! Get you head out of the sand and do what is right! Quite frankly I don't think you have the guts!

From: Marge Kamp <<u>kamp1@comcast.net</u>> Sent: Monday, September 13, 2021 1:52 PM To: PCPubComm <<u>PCPubComm@CityofWestminster.us</u>> Subject: [EXTERNAL] Fwd: Development 84th and Federal Sorry I didn't include my name and address. I wouldn't want to give you an excuse not to include my comments. My name is Marjorie Kamp and I live at 7361 Jay Street Westminster Colorado.

### Kearney, William

From: William R Kearney <wmkearney@sbcglobal.net> Sent: Monday, October 4, 2021 4:39 PM To: Spurgin, Andrew <aspurgin@CityofWestminster.us>; McConnell, Rita <rmcconne@CityofWestminster.us>; McConnell, John <jmcconne@CityofWestminster.us> Cc: Michael G Pharo <mplandplan@gmail.com>; Downing, Dave <DDowning@CityofWestminster.us> Subject: [EXTERNAL] Westminster Comp Plan

### Ms. McConnell, Mr. McConnell, Mr. Spurgin,

Thank you for offering to meet by phone or in person which Andrew extended September 21st for specific times on the 23rd, 27th or 28th. It wasn't clear the Planning Commission meeting on the previous September 14th had already approved the changes to the Comp Plan so it now goes to City Council on October 11th. I was in Denver September 6th thru 9th and was waiting for two separate phone calls to Dave Downing in the previous months to be returned. Was recently informed he is away from September 17th thru October 24th. I have been available but making another trip after the Comp Plan has already been approved by Planning Commission a week before you reached out to me seems fruitless. I don't plan to make another trip to Denver before the City Council meets on Oct 11th.

All three of you are relatively new hires with the City, compared to Dave Downing, so do not have a clear understanding of the agreements entered into between the City and our family through the years since the annexation of our property in 1970 when Westminster was less than 20,000 population. Guarantees of water and sewer connections were made in 1970 & 1973. We agreed to annexation for the water and donated the ROW for the Big Dry Creek Interceptor line from west of US 36 to 112th Avenue for all future major sewer connections. We subsequently donated sewer ROWs for surrounding developments with written understandings the lines would be sized for the maximum future density of our properties.

In 1982 the City condemned 70 acres for the initial City Park site. Acknowledging the NWC of 104th & Sheridan would be a commercial site the City carved out 7 acres on the corner to avoid paying commercial values. It's size has been reduced to 5.6 ac. by additional ROW takings for widening Sheridan Blvd. and the extension of 104th to US 36. In those takings access points to our property were granted as part of the cash consideration.

In 1992 the City asked our family to join with the Bruchez family and the City to develop a luxury Golf Course Community for the City. In October 1992 the City approved the PDP for the Golf Course Community. Attached is the Golf Course Development and LOI Agreements for reference.

In the Agenda Memorandum No. B-E dated September 28, 1992. Under Plan Description one of the design objectives is **"5. Provide added value to the non-golf course land to compensate the land owners for the value of the land dedicated to the City for the course;"** The Commercial zoning was included. Please research your archives to read the complete Agenda Memorandum for details. These agreements were in place five years before the first Comprehensive Plan in 1997. We were granted 957 Water taps for the project without expiration and have used just 604 taps with 353 remaining.

Our family determined the goal of a luxury golf course community could not be met using the plan designed by the City's Community Design Consultant, Barry A. Berkus, A.I.A, which called for 1,178 MF units from 4 to 18 du/ac on the parcels between the north edge of Golf Holes 14 & 15 up to Big Dry Creek. Working with City Planner Max Ruppeck and the City Managers we converted those parcels to 550 Single Family Detached Luxury Homes now selling between \$650K to \$2M. Had the MF been left in place the luxury price ranges would not have been achieved. As illustrated in the attached graphic the plan was to move the MF zoned on the south side of Big Dry to the north side at 112th as the Commercial sites on the other 3 corners of 112th & Sheridan. Manager McFall is housing balance person who still wanted some MF in Legacy Ridge West. Other Commercial corners of Legacy Ridge were allowed up MF 30 du/ac. Our efforts to bring in the Spanos family to develop the MF on the 112th site was stymied by replacement of staff and City Manager. The Sewer Moratorium contrived at the same time discouraged Spanos from continuing.

Recent effort to develop the Commercial sites on both northerly corners of 104th & Sheridan were opposed by Staff and voted down by a split City Council for the NWC but encouraged to be reconsidered after the election.

On the NWC of 104th Ms. McConnell stated she would not allow the Commercial Use next to the City's World Class Park and Recreation Center. Planning Commission was misled as to the history of property not being told by staff the commercial concept was for the remainder 7 ac in 1982 and formally zoned Commercial in 1992 to "5. Provide added value to the non-golf course land to compensate the land owners for the value of the land dedicated to the City for the course;"

Certain access points into the property in lieu of cash considerations were granted by the City for settlement of Condemnation cases for the widening of Sheridan Blvd. and extension of 104th to US 36, by the City Attorneys Martin "Marty" McCullough, Marlin Opperman and William Schell then signed by the presiding Judge Gasper Perricone. Dave Downing was Project Manager but would not step up in his current role as Director of Community Development to acknowledge he played a key role in granting those access points. The City's traffic engineer would not state using the access points would significantly increase traffic but merely stated "it could" and "maybe" but did not refute the developer's traffic engineer study showing limited increase in traffic within norms.

The NEC at 104th 12.44 ac. was designated for Commercial Uses since 1992. Adams County purchased about half the property and our family donated a portion to preserve habitat for an Albino Red Hawk. The Amended PDP clearly states it does not change any provisions on the remainder from the original PDP [except acreage].

The proposed Comp Plan 2040 adds additional limitations to our Commercial uses on the three sites which violates the provisions and spirit of the 1992 Golf Course Development Agreement and its zoning. Limiting language such as:

"Auto service stations, convenience stores, drive-through facilities, and other similar uses may be permitted when incorporated into a larger commercial development but may be limited in quantity and scale and may be prohibited in locations that directly abut residential uses, public/quasi-public or institutional uses, or parks and open spaces if their impacts cannot be sufficiently mitigated"

All three of our commercial properties along Sheridan would be further limited in land use abilities due to these arbitrary provisions. We are surrounded by Parks and Open Space much of which we donated to the City.

At this point we are asking for language in the Ordinance to adopt the revised Comp Plan that clearly states the Revised Comp Plan 2040 will not alter any land uses, previous development agreements or zoning entered into by the City with landowners or Developers.

Proposed language for our specific properties:

"Nothing in the City's revised 2040 Comprehensive Plan is intended to, nor shall it, alter any land uses, zoning, previous agreements regarding water, sewer, access or any other commitments or agreements previously made by the City with respect to the properties owned by Hewit-Hawn Properties LLC, Hawk Perch LLC, R. Dean Hawn Interests, Ltd or Hewit Hawn Joint Venture."

Finally, if you want find something World Class look no further than the Legacy Ridge Golf Course Development. Besides being named a Top Ten Course in Colorado, it was named in the top 65 public courses nationwide and received numerous other awards in the attached memo. More importantly it is a gold standard for a successful private/public development venture which has not needed any additional public funding to be successful. Compared to the Promenade and Westminster Mall in which the City has plunged millions of additional dollars all that is needed at Legacy Ridge is for the City to honor its commitments. Regards

Wm Kearney 972-620-1976

Additional attachments beside the main one repeated from April (below):

#### BY AUTHORITY

ORDINANCE NO. 208/

COUNCILLOR'S BILL NO. 44

SERIES OF 1992

INTRODUCED BY COUNCILLORS

Ellen-Dixion

#### A BILL

FOR AN ORDINANCE APPROVING CERTAIN DEVELOPMENT AGREEMENTS RELATED TO THE CITY OF WESTMINSTER GOLF COURSE COMMUNITY PROJECT

THE CITY OF WESTMINSTER ORDAINS:

Section 1. The City Council hereby finds and determines:

(a) that execution of the two Developer Agreements, attached hereto as Exhibit "A" and "B", is in the best interests of the City, and the Mayor and the City Clerk are hereby authorized to execute the Agreements on behalf of the City; and

(b) the agreements are instrumental in achieving the Council's objective to plan, organize, and develop a golf course community as an economic development objective; and

(c) that City services and capacity, including raw water supply, water treatment plant capacity, and wastewater treatment capacity, are or will be available to support the City's award of Service Commitments as set forth in said Agreements.

Section 2. This ordinance shall take effect upon its passage after second reading.

<u>Section 3.</u> The title and purpose of this ordinance shall be published prior to its consideration on second reading. The full text of this ordinance shall be published within ten (10) days after its enactment after second reading.

INTRODUCED, PASSED ON FIRST READING, AND TITLE AND PURPOSE ORDERED PUBLISHED this /9th day of October, 1992.

PASSED, ENACTED ON SECOND READING, AND FULL TEXT ORDERED PUBLISHED this 30th day of October, 1992.

ATTEST:

arcy W Here

I, Michele Gallegos, the duly appointed and acting City Clerk of the City of Westminster, Colorado, do hereby certify that this is a true and exact copy of the original ordinance No. 2081 as passed and adopted by the Westminster City Council.

Michele Sallego

### GOLF COURSE COMMUNITY DEVELOPMENT AGREEMENT BETWEEN HEWIT-HAWN AND THE CITY OF WESTMINSTER

This Agreement is made this 30th day of October, 1992, among William D. Hewit, a resident of Arapahoe County, Colorado ("Hewit") and R. Dean Hawn Interests, a Texas limited partnership ("Hawn"), Hewit and Hawn being collectively referred to as the "Sellers," and the City of Westminster, Colorado (the "City").

IN CONSIDERATION of the premises and the mutual promises herein contained, the parties hereto agree as follows:

1. <u>Purchase of Land By City</u>. On the terms and subject to the conditions of this Agreement, the City agrees to purchase from the Sellers, and the Sellers agree to sell to the City, the following tracts of land located in Adams and Jefferson Counties, Colorado:

(a) Fee simple title to the tracts of land described on the "Boundary Survey of Westminster Golf Course Community Planned Unit Development" attached hereto as Exhibit A and recorded at Reception No. B1098364, File 17, Map 97, in the Clerk and Recorder's Office of Adams County, Colorado, (the "Land Survey") as Tracts B, F, G, H, Q, DD, EE, JJJ, and MMM;

(b) Fee simple title to the tracts of land described on Exhibit B hereto (collectively, the "Fee Land");

(C) Easements for slope purposes over the tract of land described as Tract GGG on the Land Survey, and the tracts of land described on Exhibit C attached hereto (the "Slope Easement"); and

(d) A fifteen-foot easement for trail purposes over the land described on the Land Survey as Tract C (the "Trail Easement"), which will connect the Cotton Creek Trail to the Big Dry Creek Trail and which will be located by mutual agreement of the City and the then owners of Tract C at the time of approval of the Official Development Plan for Tract C or such earlier time as the parties may agree and shall be located so as to minimize the impact on the development of Tract C for residential purposes;

(e) A quit claim of Sellers' interest in Tract KKK and Tract LLL as shown on the Land Survey.

(collectively, the "Purchased Land"). The purchase price for the Purchased Land shall be \$2,972,725.00 of which \$183,718.38 shall be paid by retention of Sellers of deposits in such amount made by the City in connection with the City's pending condemnation actions against the Sellers, and the remaining \$2,789,006.62 being payable (i) \$1,389,006.62 in cash at the Closing, and (ii) \$1,400,000 by execution and delivery by the City of two non-recourse promissory notes in the principal amount of \$700,000 each and payable to Hewit and Hawn, respectively (the "City Notes"). Each City Note will bear interest at the rate of 7.5% per annum. Each of the City Notes shall be payable in two principal installments in the amount of \$350,000 each, with accrued interest, through the date of payment, and shall be due on November 1, 1993, and November 1, 1994.

Interest on the City Notes shall be exempt from federal and State of Colorado income taxation. The City Notes shall be secured by a first deed of trust (the "City Deed of Trust") on the tracts of Land described on the Land Survey as Tracts B, D, F, G, H, L, M, P, Q, R, S, V, X, Y, CC, DD and EE. The City Notes and the Deed of Trust shall be in substantially the forms of Exhibits D and E hereto.

The Fee Land shall be conveyed to the City at the Closing by special warranty deed. The easement over the Slope Easement shall be created by a Slope Easement Agreement in substantially the form of Exhibit F hereto (the "Slope Easement Agreement").

Donation of Golf Course Land. On the terms and 2. subject to the conditions of this Agreement, the Sellers agree to donate to the City by special warranty deed the tracts of land described on the Land Survey as Tracts D, M, R, S, V, X, Y, and CC (the "Golf Course Land") for use by the City to construct a portion of a new 18-hole municipal golf course and related facilities (the "Golf Course"). Dedication of the Golf Course Land to the City shall be deemed to satisfy all City public land dedication requirements now or hereafter imposed by the City in connection with the eventual development of the land (the "PDP Land") covered by the Preliminary Development Plan described in Paragraph 8 hereof pursuant to such Preliminary Development Plan. The deed from the Sellers to the City conveying the Golf Course Land shall specifically provide that such land shall revert to the Sellers if (i) the construction of the Golf Course on the Golf Course Land is not completed and operational by the fifth anniversary of the Closing, or (ii) following the completion of the construction of the Golf Course on the Golf Course Land, the City does not continuously operate the Golf Course, or cause the Golf Course to be operated, on such land for fifty years.

3. <u>Dedication of Community Parkway Right-of-Way</u>. On the terms and subject to the conditions of this Agreement, the Sellers agree to dedicate to the City by special warranty deed the tracts of land described on the Land Survey as Tract WW (the "Community Parkway Right-of-Way") for use by the City for road right-of-way purposes. The deed from the Sellers to the City conveying the Community Parkway Right-of-Way shall specifically provide that the Community Parkway Right-of-Way shall revert to the Sellers if (i) the City does not commence construction of a road on the Community Parkway Right-of-Way by January 1, 1994, or (ii) the City does not diligently pursue construction of the road until completion.

4. Land Exchange. On the terms and subject to the conditions of this Agreement, the City agrees to convey to the Sellers as tenants in common, with each Seller to receive an undivided 50% interest, the tracts of land described on the Land Survey as Tracts U and AA, (the "Niver Canal Land"), and, in exchange therefor, the Sellers agree to convey to the City the tracts of land described on the Land Survey as Tracts L and P (the "Farmer's High Line Canal Land"). The conveyance by the City of the Niver Canal Land shall be by special warranty deed and the conveyance by the Sellers of the Farmer's High Line Canal Land shall be by duit claim deed.

Title Matters. The City shall obtain, at its own 5. cost and expense, owner's policies of title insurance for the Fee Land, the Golf Course Land, the Community Parkway Right-of-Way and the Farmer's High Line Canal Land. The Sellers shall obtain, at their own cost and expense, an owner's policy of title insurance for the Niver Canal Land. In each case, the party responsible for obtaining title insurance shall immediately apply therefor, and upon receipt of a commitment therefor, shall provide the other party with a copy thereof. The City and the Sellers shall each have a period equal to the lesser of fifteen (15) business days after receipt of a title insurance commitment or the period until October 28, 1992, to object in writing to title to the property covered by the commitment. If no written objection is received by the other party hereto during such period, title to the property covered by the commitment shall be deemed to be accepted. If any written objection to the title is made in such period, the Sellers (in the case of deemed to be accepted. objections by the City) or the City (in the case of objections by the Sellers) shall have until November 2, 1992, to cure any defaults to title, and if any such defects are not cured (or the objection thereto is not waived) by November 2, 1992, this Agreement shall terminate and no party shall have any liability hereunder.

### No Representations as to Conditions of Land.

(a) The City acknowledges that it has had ample opportunity to inspect the Purchased Land, the Golf Course Land, the Community Parkway Right-of-Way, and the

Farmer's High Line Canal Land, and, in recognition of such inspection opportunity, agrees that it is purchasing such land in an "as-is" condition, and acknowledges and agrees that except for the warranties of title inherent in a special warranty deed with respect to the Fee Land and the Golf Course Land, or as may otherwise be expressly provided in this Agreement, the Sellers have made no representations or warranties of any kind or nature as to such land, including, without limitation, representations or warranties as to (i) the area of the land being transferred, (ii) the condition of the land (including the condition of any soils) or its suitability for any use, (iii) the presence or absence of any hazardous waste on such land or the compliance of such land with any laws, rules or regulations concerning or governing hazardous waste or underground storage tanks, or (iv) the existence or adequacy of any water rights.

(b) The Sellers each acknowledge that they have had ample opportunity to inspect the Niver Canal Land, and, in recognition of such inspection opportunity, agree that they are acquiring such land in an "as-is" condition (subject, however, to the obligations of the City pursuant to Paragraph 12(a)(2) hereof), and each acknowledge and agree that except for the warranties of title inherent in a special warranty deed, or as may otherwise be expressly provided in this Agreement, the City makes no representations or warranties of any kind or nature as to such land, including, without limitation, representations or warranties as to (i) the area of such land, (ii) the condition of such land (including the condition of any soils) or its suitability for any use, (iii) the presence or absence of hazardous waste on such land or the compliance of such land with any laws, rules or regulations concerning or governing hazardous waste or underground storage tanks, or (iv) the existence or adequacy of any water rights.

7. <u>Payment of Certain Condemnation Costs</u>. In addition to the purchase price for the Purchased Land, the City shall pay the Sellers' statutory interest, appraisal costs and other costs incurred by the Sellers in connection with the City's pending condemnation actions against the Sellers with respect to the R-O-W Land and the tract of land described on the Land Survey as **Tract G** and which the City is obligated by law to pay. The City and the Sellers agree that the amount which the City is obligated to pay hereunder through October 15, 1992, is \$36,594.55 and that such amount shall increase by \$49.36 per day for each day after October 15, 1992, to and including the date of the Closing. Such amount shall be paid in cash at the Closing. 8. <u>Conditions Precedent to Sellers' Obligations to</u> <u>Close</u>. The obligation of the Sellers to close the transactions contemplated by this Agreement shall be expressly subject to the final approval by the City of the Sellers' Preliminary Development Plan in substantially the form approved by the City at a first reading on September 28, 1992, with such changes as to which the Sellers may from time to time agree (the "PDP"). If the PDP is not finally approved on or before October 26, 1992, the Sellers may terminate this Agreement and have no further obligation hereunder.

9. <u>Closing</u>. The Closing of the transactions contemplated by this Agreement shall take place at the offices of Faegre & Benson, 2500 Republic Plaza, 370 17th Street, Denver, Colorado 80202 on October 28, 1992, or on such other date occurring on or before November 2, 1992, or place as to which the parties may agree. At the Closing:

(a) The Sellers shall deliver to the City the following:

(1) An executed special warranty deed conveying title to the Fee Lands, the Golf Course Land, and the Community Parkway Right-of-Way to the City with title warranties against defects created by, through, or under the Sellers, but not otherwise;

(2) An executed quit claim deed conveying all of the Sellers' right, title and interest to the Farmer's High Line Canal Land to the City, without warranty of title;

(3) The executed Slope Easement Agreement; and

(4) Appropriate Releases of any deeds of trust to which the Sellers are a party which encumber the Purchased Lands, the Golf Course Land, the Community Parkway Right-of-Way, or the Farmer's High Line Canal Land.

(b) The City shall deliver to the Sellers:

(1) \$1,425,601.17 in immediately available funds (plus any additional amounts payable pursuant to Paragraph 7 hereof);

(2) The City Notes and the City Deed of Trust duly executed on behalf of the City together with an agreement by Chicago Title Insurance Company to issue a Mortgagee's Policy of Title Insurance in the aggregate amount of the City Notes insuring the priority of the lien of the City Deed of Trust and containing only such exceptions as existed at the time of acquisition by the City of the land covered by the City Deed of Trust from the Sellers;

(3) An executed Special Warranty Deed conveying title to the Niver Canal Land to the Sellers, with warranties of title against defects created by, through, or under the City but not otherwise;

(4) An ordinance of the City Council of the City duly certified by the City Clerk evidencing the authority of the City to enter into this Agreement and to consummate the transactions contemplated by this Agreement, together with the opinion of the City Attorney of the City that the City Notes and the City Deed of Trust are the duly authorized obligations of the City, enforceable against the City in accordance with their terms and that the interest on the City Notes is exempt from federal and State of Colorado income taxation.

10. <u>Payment of Recording Fees, Transfer Taxes and</u> <u>Similar Charges</u>. The cost of recording any and all documents delivered at the Closing shall be borne by the City. Any transfer taxes shall be borne by the transferee.

11. Default Remedies. In the event of a material breach or default in this Agreement by either party hereto, the other party shall have the right to either (i) demand and have specific performance of the Agreement, or (ii) terminate this Agreement upon written notice to the other parties hereto, in which case, no parties hereto shall have any further obligation or liability hereunder.

Post Closing Agreements of the City.

(a) <u>Construction of Golf Course</u>. The City agrees to commence construction of the Golf Course on the Golf Course Land so that the Golf Course is completed and operational by the fifth anniversary of the Closing. Revenues from the operation of the Golf Course may be used by the City solely for (i) operation and maintenance of the Golf Course, (ii) improvements to the Golf Course, (iii) payment of debt service on funds borrowed by the City to finance the construction of the Golf Course and the Community Parkway described in Paragraph 12(c) hereof, or (iv) other capital improvements (including payment of debt service on funds borrowed by the City to finance such improvements) within the area covered by the "Preliminary Development Plan--West Section" for the Westminster Golf Course Community Planned Unit Development. As part of the construction of the Golf Course, the City shall:

(1) Relocate that portion of the Farmer's High Line Canal described on the Land Survey as Tract J with an alternative water conveyance system to be located in the Community Parkway Right-of-Way and cause the Farmer's High Line Canal and Reservoir Company to abandon any interest that it has in and to Tract J to the Sellers.

(2) Fill and grade at no cost to the Sellers Tracts J, U, and AA to the contours of the existing embankments using clean fill. All permissions and permits necessary to fill and grade such land shall be obtained by the City at its own cost and expense.

(3) Where proposed streets in the PDP Land cross the Golf Course or connect with the Community Parkway, as shown on the PDP, the City shall contour the Golf Course and the Community Parkway in a manner to provide reasonably level interfaces between the Golf Course and the streets.

(b) Construction of Community Parkway. The City agrees to commence construction of a road in the Community Parkway Right-of-Way (the "Community Parkway") by January 1, 1994, and to diligently pursue construction until completion. The Community Parkway shall be designed to serve as the primary collector street for the maximum zoned density of the PDP Land. At the time of construction of the Community Parkway, the City shall install a water line in the Community Parkway Right-of-Way of sufficient capacity to serve the Golf Course club house and the maximum zoned density of the PDP Land which would logically be served by such lines, with the water line being estimated to be twelve inches in diameter. The Community Parkway shall be designed to pass the run-off from the PDP Land in accordance with the Preliminary Drainage Plan prepared by RBD, Inc., dated September 1992.

(c) To recover the costs of construction of the Community Parkway, Sellers agree and consent to the City imposing impact fees (the "Impact Fees") to recover the following costs incurred by the City:

(1) The lesser of (1) \$825,000 or (11) 37.5% of the City's total actual cost of construction of the entire Community Parkway within the PDP West Section of the Westminster Golf Course Community (the "Community Parkway West Section Project") excluding any costs associated with the placement of utilities in the Community Parkway Right-of-Way or associated with the construction of the Golf Course, Golf Course club house or related facilities or the relocation of any portion of the Farmer's High Line Canal;

(2) 37.5% of the issuance costs actually incurred by the City in connection with the issuance by the City of bonds to finance the Community Parkway West Section Project (the "Community Parkway Bonds");

(3) 37.5% of the "capitalized interest" included in the principal amount of the Community Parkway Bonds; and

(4) Interest on the sum of (1), (2), and (3) from the date the capitalized interest fund is exhausted and non-capitalized interest payments commence (collectively, the "Recoverable Costs").

The Impact Fees shall be imposed on each single family unit constructed on the PDP Land in accordance with the following schedule:

### Period

#### Impact Fee

Prior to January 1, 2000	\$1,600.00
Jan. 1, 2000 through Dec. 31, 2004	\$1,900.00
Jan. 1, 2005 and thereafter	\$2,000.00

and shall be payable at the same time as the water and sewer tap fee for such unit is paid. If the PDP Land is rezoned after the Closing so that land shown on the PDP as single family becomes multifamily, an impact fee shall be payable with respect to each new multifamily unit equal to the aggregate Impact Fees which would have been payable with respect to the rezoned single family units (assuming construction of the maximum number of single family units on the rezoned land) divided by the maximum number of multifamily units which could be constructed on the rezoned land. No Impact Fees shall be payable after the City has recovered the Recoverable Costs or if the City does not complete the construction of the Community Parkway. The obligation to pay the Recoverable Costs shall not

be a personal obligation of the Sellers or any subsequent owner of the PDP Land and shall be collectable solely from the Impact Fees which are imposed on the privilege of building housing units on such land.

(d) All normal City fees and recoveries will apply to the developments covered by the PDP Land, except as specifically exempted by the PDP or any other written agreement, and except that the City agrees that the PDP Land shall not bear (i) any recoverable costs incurred by the City in connection with the widening of 104th Avenue to four lanes, (ii) except as may be paid pursuant to the Impact Fees, any recoverable costs incurred by the City in connection with the construction (including construction of medians and sidewalks and installation of landscaping and lights) of the Community Parkway, and (iii) any costs incurred in connection with the regrading contemplated by Paragraph 12(a)(2) or 12(a)(3).

(e) The City agrees that it will at all times make available to the Sellers and any subsequent owner of the PDP Land sufficient water and sewer taps to permit the construction of the maximum zoned density on the PDP Land, without regard to any phased development, controlled growth or other restrictions which may directly or indirectly limit the number of water or sewer taps which may be available at any time.

(f) The City agrees that it shall provide the Sellers or their successors in interest to the PDP Land with utility easements over the Purchased Property, the Golf Course Land and the Farmer's High Line Canal Land as may be necessary to permit development of such land in accordance with the PDP. The location of the easements shall be in general accord with the locations for such easements shown on the PDP, subject to the final locations to be determined in the final utility study for the land to be developed.

(g) The City agrees to refer to the pond located in Tract Q shown on the Land Survey as "Margaret's Pond."

(h) The City agrees to indemnify Sellers from any liability or claims arising out of or relating to the design, construction or operation of the Golf Course. As part of the City's Official Development Process, it shall be required that any purchasers of property adjacent to the Golf Course will be required to execute appropriate agreements acknowledging and assuming the risks of property ownership adjacent to a golf course operation. This indemnity shall not be construed to extend to any subsequent purchaser of the PDP Land unrelated to the Sellers.

13. <u>Post-Closing Agreement of the Sellers</u>. The Sellers agree to convey to the City at no cost reasonably limited temporary construction easements at mutually agreeable locations, as needed, for the construction of the Golf Course and the Community Parkway.

14. <u>Real Estate Commissions</u>. The Sellers and City each acknowledge and agree that they have not engaged any broker with respect to this transaction to whom the other party hereto may be obligated to pay a commission.

15. <u>Proration of Taxes</u>. Property taxes for the year in which the Closing occurs and installments of special assessments payable in the year in which the Closing occurs shall be prorated to the date of Closing based on days of ownership in such year; <u>provided</u>, <u>however</u>, that if any taxes cannot be determined on the date of Closing, such taxes shall be estimated in good faith and the proration of such taxes based on such estimate shall be deemed for all purposes to be a final settlement.

16. Address for Delivery of Documents. Any notice required or permitted to be delivered hereunder shall be deemed to be delivered when personally delivered or deposited in the U.S. mail, postage prepaid, certified or registered mail, return receipt requested, or sent by overnight express or courier service, addressed as follows:

To Sellers:

William D. Hewit 621 - 17th Street, Suite 2555 Denver, Colorado 80293

R. Dean Hawn Interests 101 North Shoreline, Suite 204 Corpus Christi, Texas 78401

Attn: Dorothy Hawn Kearney, General Partner

With a Copy to:

Thomas J. Moore Faegre & Benson 2500 Republic Plaza 370 - 17th Street Denver, CO 80202-4004

To City:

City of Westminster 4800 West 92nd Avenue Westminster, Colorado Attn: City Attorney Either party hereto may change such address by written notice delivered in accordance herewith.

17. Miscellaneous.

(a) <u>Entire Agreement</u>. This Agreement contains the entire agreement between the parties and may not be modified in any manner except by an instrument in writing signed by both parties.

(b) <u>Section Headings</u>. The section headings are inserted only for convenient reference and do not define, limit or prescribe the scope of this Agreement.

(c) <u>Governing Law</u>. This Agreement shall be construed under and governed by the laws of the State of Colorado.

(d) <u>Time of Essence</u>. Time is of the essence of this Agreement.

(e) <u>Severability</u>. In case any one or more of the provisions contained in this Agreement shall for any reason be held to be invalid, illegal or unenforceable in any respect, such invalidity, illegality or unenforceability shall not affect any other provision hereof, and this Agreement shall be construed as if such invalid, illegal or unenforceable provisions had never been contained herein.

(f) Assignment. The City's rights under this Agreement may not be assigned without the prior written consent of Sellers.

(g) <u>Due Authorization</u>. The City and the Sellers each represent and warrant that the execution of this Agreement has been duly authorized by all necessary action and is the valid and enforceable obligation of the City and the Sellers, respectively, enforceable against the City and the Sellers, respectively, in accordance with its terms.

(h) Execution in Counterparts. This Agreement may be executed in counterparts, each of which, when so executed and delivered, shall constitute an original; but all such counterparts shall together constitute but one and the same Agreement.

(i) <u>Agreement Binding</u>. The provisions of this Agreement shall be deemed as binding upon the heirs, successors, and assigns of the Sellers and further, shall be deemed as covenants for the benefit of and which shall run with the PDP Land. This Agreement may be recorded by either party in the real estate records of Adams and Jefferson Counties, Colorado. In the case of any conflict between this Agreement and the PDP, the provisions of this Agreement shall control.

(j) The provisions of paragraphs 1(d), 7, 10, 12, 13, 14, 15, 16, and 17 of this Agreement shall survive the Closing contemplated herein.

IN WITNESS WHEREOF, the parties hereto have caused this Agreement to be duly executed on the date first above written.

SELLERS:

CITY OF WESTMINSTER, COLORADO

William D. Hewi

Bγ Its Attest: Its

R. DEAN HAWN INTERESTS a Texas limited partnership

By Dorothy Hawn Kearney,

Sole General Partner of () R. Dean Hawn Interests, a Texas limited partnership

ĥ



### CITY of WESTMINSTER

#### September 25, 1992

Office of the City Manager

4800 West 92nd Avenue Westminster, Colorado 8 0 0 3 0

303,430 2400 FAX 303,430 1809 William D. Hewit 621 17th Street, Suite 2555 Denver, Colorado 80202

R. Dean Hawn Interests, a Texas Limited Partnership 101 Shoreline, Suite 204 Corpus Christi, Texas 78401

Dear Mr. Hewit and Mrs. Kearney:

This letter is intended to confirm the agreements which we have reached concerning the Golf Course Project.

A. Intent of the Parties:

- 1. This letter is intended to constitute the preliminary agreement between the City and you (the "Hewit-Hawn Joint Venture") regarding the issues discussed to date for the dedication of land, purchase of land, exchange of land and Preliminary Development Plan for the Golf Course Project. The parties agree to pursue in good faith a final agreement for the project which will incorporate these preliminary agreements, and the agreements contained in this letter of intent are expressly conditioned upon the parties entering into such a definitive agreement. It is the intent of the parties that the transactions contemplated in this letter of intent will close by October 15, 1992. If the transactions are not closed by that date, either party can terminate its participation in the transactions by 15 days prior written notice to the other.
- 2. It is the intent of the parties that the conveyances described below will be concurrent with the approval of the Preliminary Development Plan (the "PDP") to be submitted by the Hewit-Hawn Joint Venture for the development of a golf course community. The parties agree that if, for whatever reason, the PDP is not approved substantially as submitted or as may be mutually agreed upon, this agreement shall have no further effect and shall not be binding upon the parties. In such event, neither party shall have any right to seek the performance of this agreement, nor to seek reimbursement for any expenses incurred in connection with this agreement. Furthermore, the preliminary agreements contained in this letter of intent cannot be used by the parties for any purpose, including, without limitation, for the purpose of determining the value of any land or other property whether or not such land or property is the subject of this letter of intent.
- B. Property to be purchased by the City:

The City will purchase the following parcels of land from the Hewit-Hawn Joint Venture:

 The right-of-way defined in the pending condemnation case, including the necessary slope easement;



- b. The right-of-way needed for the widening of Sheridan Boulevard as shown on current engineering plaas that have been provided by the City to the Hewit-Hawn Joint Venture, including necessary slope easements;
- c. The right-of-way needed for the future widening of 112th Avenue;
- Approximately 2.185 acres for the Farmers' High Line trail system as it crosses under 104th Avenue;
- The pond area (excluding the Farmers' High Line Canal), which is approximately 4.77 acres;
- f. The floodplain/wetland area related to the Hylands Creek west of the spine road north of the golf course which is approximately 2 acres;
- A .54 acre expansion to Wandering View Park in the northeast portion of the property;
- h. The property south of the north floodplain line for Hylands Creek to 104th Avenue as it lies between Sheridan Boulevard and the power lines, which is approximately 7 acres; and
- i. Approximately 7.5 acres in a configuration that will encompass an approximate 100 foot swath along Big Dry Creek. The Hewit-Hawn Joint Venture will grant, at no cost to the City, a fifteen-foot wide trail easement from Big Dry Creek to the main trail through Cotton Creek subdivision, in a mutually agreeable configuration compatible with development and located in the existing drainage and wetland areas.

The City will purchase these parcels for an aggregate purchase price of \$2,972,725. With respect to the parcels of land described in subparagraphs (a) and (d), the City will also pay statutory interest, plus appraisal and other costs associated with the condemnation (less amounts already paid by the City). The purchase price is based on the City Engineer's estimate of the amount and configuration of the land described in subparagraph (c). If more land, or a different configuration of land in subparagraph C, is required, the purchase price is subject to adjustment. The City has the option to pay cash at closing or to pay 1/3 at closing with remaining 2/3 in two annual installments, with tax-free interest at seven and one-half percent (7.5%).

- C. The golf course property:
  - 1. The City will receive at no cost to the City, through dedication or other mutually agreeable document, approximately 86.1 acres of land (exclusive of the Farmers' High Line Canal and Niver Canal rights-of-way) on which and in combination with other properties, the City will construct an 18-hole golf course, driving range, and club house. The configuration of the 86.1 acres will be substantially as shown on the Preliminary Development Plan. The land will be surveyed to provide accurate boundaries. The golf course land will revert back to the Hewit-Hawn Joint Venture if the golf course is not fully constructed and operational within 5 years from the time of the conveyance or



> if, thereafter, the property is no longer used for golf course purposes. Conveyance of the golf course land to the City will be deemed to satisfy all City public land dedication requirements for the eventual development of the Hewit-Hawn Joint Venture property located east of Sheridan Boulevard and north of 104th Avenue.

 The City will use all revenues generated by the golf course only for golf course improvements, operations, and maintenance, including payment of debt service on the golf course bonds, payment of debt service on the spine road bonds, or for funding other improvements in the golf course community commensurate with the life of the bonds.

3. The City will construct a collector spine road within an 80 to 100 foot right-of-way as shown on the Preliminary Development Plan for the Hewit-Hawn Joint Venture property. Construction of the spine road shall begin by January 1, 1994, whether or not the golf course has been constructed. The spine road will be the main street located in the golf course community, allowing access to the golf course and golf course community, as shown on the Preliminary Development Plan. The right-of-way for the spine road through property owned by the Hewit-Hawn Joint Venture, will be dedicated by the Joint Venture at no cost to the City, concurrent with the golf course land conveyance. If, for any reason, the construction of the spine road is not begun by January 1, 1994, the road right-of-way will revert to the Hewit-Hawn Joint Venture. Construction of the spine shall include providing drainage in the road right-of-way to handle runoff from the Hewit-Hawn Joint Venture Property when developed.

4. The City will be allowed to recover 75% of the costs of the spine road, up to a maximum amount of \$825,000, plus interest and issuance costs, as built through the Hewit-Hawn Joint Venture property (the "Recoverable Costs"). No cost of the golf course, utilities or other costs not specifically agreed to as part of the spine road costs will be considered in establishing the cost of the road. The City shall recover the Recoverable Costs by imposing an impact fee on each single family unit constructed on the Hewit-Hawn Joint Venture property payable at the same time a water and sewer tap fee for the unit is paid in accordance with the following schedule:

Prior to January 1, 2000	\$1,600
January 1, 2000 - December 31, 2004	\$1,900
January 1, 2005 and thereafter	\$2,000
January 1, 2005 and dierealter	4-1000

If the Hewit-Hawn Joint Venture Property is rezoned so that single family land as shown on the Preliminary Development Plan is changed to multi-family land, an impact fee shall be imposed with respect to each new multi-family unit in the amount necessary to spread the fees payable with respect to the aggregate single family units lost because of the rezoning over the number of multi-family units gained because of the rezoning. No fee shall be charged after the Recoverable Costs have been paid through the application of the impact fees. The obligation to pay the Recoverable Costs shall not be a personal obligation of the Hewit-Hawn Joint Venture, its owners or successors and assigns, and costs may be collected only through the imposition of the impact fee described in this paragraph.



- 5. At the time of construction of the spine road, the City will place a twelve inch water main in the spine road with sufficient capacity to serve the planned development for the Hewit-Hawn Joint Venture property which would be logically served by the water line and will install water and sewer lines to serve the golf course club house. All lines will be sized to serve the zoned maximum development of the adjacent private properties that would logically be served by the lines. Use of the water and sewer lines will be subject to normal City policies.
- At the time of construction of the golf course, the City will, at its expense, realign a portion of the Farmers' High Line and replace that portion of the canal with an alternative conveyance system, as shown on the PDP.

#### D. Land Exchange:

The City will exchange its fee simple ownership of the 100 foot wide Niver Canal property as it passes through the Hewit-Hawn Joint Venture property, except for these portions that will be used for part of the golf course, for a quit claim of the Hewit-Hawn Joint Venture's ownership interest and right to those portions of land consisting of the Farmers' Highline Canal Property that will be made part of the golf course, trail system, pond area or spine road. Any part of the Farmers' Highline Canal, as it currently exists, that will be abandoned as a result of the transactions contemplated by this letter of intent, will revert to the Joint Venture. The City will agree to fill and grade the abandoned portions of the Farmers' Highline Canal and Niver Canal as part of the golf course construction. The City will also secure agreement to the land exchange and construction from all necessary regulatory agencies and the Farmers' Highline Canal and Reservoir Company.

- E. The Preliminary Development Plan:
  - The Hewit-Hawn Joint Venture will submit two Preliminary Development Plans, one for development of the golf course community in substantially the same form as the draft PDP document dated September 16, 1992, and one for the 6.9 and 22 acre parcels on the west side of Sheridan Boulevard in Jefferson County. To the extent that issues not specifically dealt with in this letter of intent, but which are part of the agreements of the parties, are not included in the PDPs, the issues will be included in the final definitive agreement.
  - Except as specifically exempted by the PDPs or any other written agreement, and except that there will be no recovery for the costs associated with any construction on 104th Avenue, all normal City fees, charges and recoveries will apply to the developments covered by the PDPs.
  - Service commitments without expiration for this entire project will be granted at the time of the PDP final approval.
- F. Lot 30, Semper Gardens Subdivision



R. Dean Hawn Interests has proposed that the City acquire Lot 30, Semper Gardens Subdivision. The City will purchase the property at the appraised value of the parcel, using an appraiser chosen by the R. Dean Hawn Interests, with the City to pay appraisal costs. (An appraisal must be done because the City may seek participation from Jefferson County Open Space and Jefferson County Open Space requires an appraisal supporting the acquisition price.) Once the appraisal is obtained, the R. Dean Hawn Interests can decide whether to sell this property at the appraised value. If R. Dean Hawn Interests is satisfied with the appraised price, the City will purchase the property at the appraised price for cash within 30 days. If the R. Dean Hawn Interests are not satisfied, the City will not purchase the property and the Golf Course Project will proceed without this component.

Please sign below if this letter of agreement correctly states the preliminary agreements we have reached. The City Council, which has the final authority on this agreement, will be reviewing this agreement as soon as this letter of intent is signed by both of us. We very much appreciate the time, effort and cooperation you have extended in reaching this point in the development of this exciting project.

Sincerely,

Milles

Alan Miller Assistant City Manager

AGREED AND ACCEPTED:

WILLIAM D. HEWIT

R. DEAN HAWN INTERESTS, A Texas Limited Partnership

By Dorothy Hawn Keamey,

Sole General Partner of R. Dean Hawn Interest, a Texas Limited Partnership

NAHB Gold Award for Legacy Ridge Development Page 2

1997

Gold Awards in the following category: 1.

Best Signage Campaign

Silver Awards in the following categories:

1. Best Logo Design for Single Product or Community

Best Brochure - Master Planned Community 2.

- Best Black and White Print Ad Less than 1/2 Page 3.
- 4. Best Community Presentation
- Community of the Year 5.

In addition the Legacy Ridge Golf Course has received national and local recognition for excellence in design and maintenance. These awards include:

- Environmental Steward Award 1994 presented by Golf Course Superintendents < Association of America <
- Top Ten New Public Golf Courses 1994 presented by Golf Magazine
- Top Ten Public Golf Courses 1994, 1995, 1996 presented by Colorado Golf < Magazine <
- Best Clubhouses, William Zmistowski, Architect, 1994 presented by Crittenden Golf Inc. Top 75 Affordable Courses 1996, 1997 presented by Golf Digest Magazine. 1996-1997 Golf Digest's "Places to Play" 4 star rating 1997-1998 Golf Digest's "Places to Play" 4 star rating <
- < <

The City is justifiably proud of the nation-wide recognition it has received for both the quality of the development and the excellence of its public golf course.

Respectfully submitted,

Alan P. Miller Acting City Manager

7833773 01 P



Post-itº Fax Note 7671	Date 5 14 pages 2	
TO Bill Kenner	From (- Phara	, 4D
Co/Dept.	Co.	
Phone #	Phone #-783-3772	
Fax# 469-4439	Fax#	

Agenda Memorandum

Date: April 27, 1998

Subject: NAHB Gold Award for Legacy Ridge Development

Prepared by: Max Ruppeck, Planner III

Introduction

Art Bruchez of the Bruchez Farms Development will present the National Association of Home Builders (NAHB) Best in American Living Gold Award for "Best Community - 151 Units and Over" to City Council.

#### Summary

On January 16-19, 1998, the National Association of Home Builders held their International Builders' Show in Dallas, Texas. The show was attended by over 65,000 people from 93 countries. Legacy Ridge, Westminster's premier master planned golf course community, won the Gold Award for "Best Community - 151 Units and Over". The "Gold Award" is exceeded only by the "Platinum Award" which was won by Celebration, the Disney development near Orlando, Florida. The third place "Silver Award" was captured by Lakewood Ranch in Sarasota, Florida.

#### Staff Recommendation

The Mayor on behalf of City Council accept the National Association of Home Builders Best in American Living Gold Award for "Best Community - 151 Units and Over" as presented by Art Bruchez of Bruchez Farms Development.

#### Background Information

Legacy Ridge is a 700-acre mixed use community. Planned by a partnership of private developers/owners and the City of Westminster. Downing, Thorpe and James of Boulder was the land planning consultant, and Arthur Hills of Toledo, Ohio was the golf course architect. Because the City, the developers and the golf course designer were all involved in the planning of the development from the onset of the project, a quality development and an award-winning golf course were realized which reinforce each other's efficiency and design.

Besides the current NAHB Gold Award, the Legacy Ridge Development has won a number of Metropolitan Area Marketing Excellence (MAME) awards from the Home Builders Association of Denver as follows:

#### 1996

- Gold Awards in the following categories:
- 1. Best Logo for Single Product or Community
- 2. Best Color Ad Full Page and Smaller
- 3. Best Signage

#### Silver Awards in the following categories:

- 1. Best Brochure Master Planned Community
- 2. Best Community Presentation
- 3. Community of the Year

e



.

12

# WESTMINSTER

# Legacy Ridge Golf Course Awards at Westminster

City of Westminster Department of Community Development

. .

2

4800 West 92nd Avenue Westminster, Colorado 80030

303-430-2400 FAX 303-426-5857 TDD 303-428-0648

NAME OF THE AWARD	PRESENTER	YEAR AWARDED
Environmental Steward Award	National Golf Course Superintendent Association	1994
#5 of the Top Ten Public Courses	Statewide Colorado Golf Magazine's Annual Top Ten Poll	1994
Top Ten New Public Courses for 1994	National Golf Magazine	1994
#3 Top Ten Public Courses	Statewide Colorado Golf Magazine's Annual Top Ten Poll	1995
State's Most Challenging Public Course	Colorado Golf Magazine	1996
#16 America's Top 75 Affordable Courses	Golf Digest	1996
#3 Top Ten Public Courses	Statewide Colorado Golf Magazine's Annual Top Ten Poll	1996

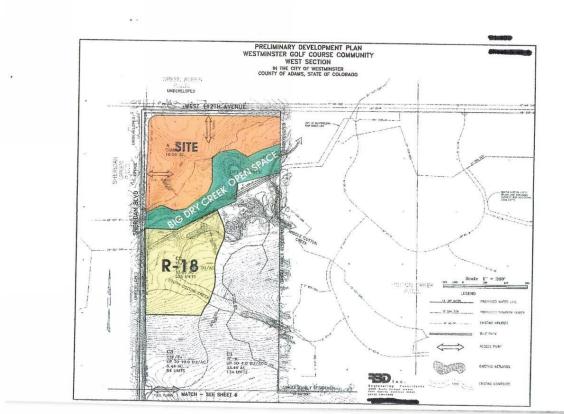
.

2

i

Printed on recycled paper

.



The hearing on October 11 is City Council first reading and consideration of the 2040 Comprehensive Plan. The Planning Commission hearing occurred on September 14. I have confirmed that you are on our mailing list with this email address that announced the hearing dates in emails that went out on August 26, September 2 and again on September 13. If you did not receive these emails we can add another address to our email list to ensure you are kept informed.

Based on your correspondence to Mr. Downing dated April 29, 2021 (attached) the commercial designation was retained in the final draft for both of the properties on either side of Sheridan at 105<sup>th</sup> and at Sheridan and 112<sup>th</sup>. As a long time partner in the community we know you are an important stakeholder and realize you continue to have concerns. As offered previously we are happy to schedule a meeting with you whether in person or remote, and can include the acting Director in Mr. Downing's absence if you would like. Let us know and we can get it scheduled for you.

### Andrew Spurgin, AICP | Principal Planner

From: Downing, Dave
Sent: Saturday, May 1, 2021 9:47 AM
To: Spurgin, Andrew <aspurgin@CityofWestminster.us>
Cc: McConnell, Rita <rmcconne@CityofWestminster.us>
Subject: FW: Comp Plan Changes

I responded to Bill yesterday simply to acknowledge receipt of his email, and I promised that you would advise consultants, as necessary.

DRD

From: William R Kearney <<u>wmkearney@sbcglobal.net</u>> Sent: Friday, April 30, 2021 4:32 PM To: Downing, Dave <<u>DDowning@CityofWestminster.us</u>> Cc: Michael G Pharo <<u>mplandplan@gmail.com</u>> Subject: Comp Plan Changes

Dave

I have attempted to use the interactive electronics for the Comp Plan but may have been unsuccessful. Also was not sure if the deadline for comments was May 1st or May 31st so sending this information today.

Attached is a letter from Hawn Perch regarding the land use changes for the 3 sites along Sheridan, north of 104th. Also a copy of the Golf Course Development Agreement is attached for reference.

Would you make sure all the Consultants receive this information or provide me with contacts for:

Logan Simpson Felsberg Holt & Ulivig [FHU] Root Policy Research Gruen Gruen & Associates.

Appreciate your consideration in this regard. Feel free to contact me if you wish to discuss or need additional information. Regards, Bill 972-620-1976

Main attachment: HAWK PERCH LLC 3030 LBJ FRWY STE 1640 DALLAS, TX 75234 E-mail: <u>wmkearney@sbcglobal.net</u> Tel: [972] 620-1976 Fax: [972] 620-2086 April 29, 2021

Re: City of Westminster Comprehensive Plan Project

Hawk Perch LLC is the owner of the following Parcels of Land being considered for change in Comprehensive Land Use Designations. We offer the following information for your recollection and information:

- All three parcels were zoned for Commercial Uses as part of the Golf Course Development Agreement of 1992 [attached] and the subsequent original Comprehensive Plan 5 years later confirmed the Commercial Uses. Hawk Perch LLC is an entity of the Hewit Hawn Family [HH] owners of the properties since 1956.
- In the Golf Course Development Agreement HH donated and exchanged a number of parcels of land with the City most notably the donation of 86 acres for the Golf Course.

In exchange the City granted specific zoning, water and sewer taps without expiration. Only approximately 60% of the water and sewer taps have been used to date.

# SEC W. 112<sup>TH</sup> Ave. and Sheridan Blvd.: 16.44 ac.

This parcel is designated as Medium Density Residential characterized by the following:

- Up to 8 dwelling units per acre (with allowance to 12 du/ac under certain circumstances).
- Primary uses include single-family attached and detached, paired homes, duplexes, patio homes and townhomes.
- Secondary uses include non-commercial recreational use, child care facilities and congregate care facilities.

# **Objections:**

- Developers proposed a Townhouse development and a Multi- Family Development on the site but rejected by Staff with Multi Family also rejected by City Council. Councilors said they were misled by water tap issues.
- Single Family attached and detached, paired homes, duplexes, patio homes and townhomes will be limited in density due to setbacks required from Sheridan and 112<sup>th</sup> in the Westminster Development Code. Additional setbacks from Big Dry Creek Open Space may further reduce an economically viable development.
- Legacy Ridge West HOA will strongly object to land uses annexable into their HOA.
- Construction Defect Litigation will continue for all attached uses.

# Hawk Perch LLC Recommendations:

- Retain Commercial Zoning and Land Use Designation with Flexibility.
- Multi-Family up to 18 du/ac. Single owner with amenities not part of HOA.
- Senior Living should be an allowed Land Use.

# NEC W. 104th Ave. and Sheridan Blvd.:

- This parcel was originally 12.44 ac. until City acquired about 50% for habitat for the Albino Red Hawk. Revised PDP confirmed Commercial zoning for remaining 5.6 ac.
- Designated Medium Density Residential. Up to 8 dwelling units per acre (with allowance to 12 du/ac under certain circumstances).
- Primary uses include single-family attached and detached, paired homes, duplexes, patio homes and townhomes.
- Secondary uses include non-commercial recreational use, child care facilities and congregate care facilities.

# Objections:

- The change in allowable use is in conflict with the Golf Course Development agreement under which this parcel was zoned for commercial uses.
- Single Family attached and detached, paired homes, duplexes, patio homes and townhomes will be limited in density due to setbacks required from Sheridan and in the Westminster Development Code. Additional setbacks may be required from the Albino Red Hawk Habitat. Open Space may further reduce an economically viable development.
- Legacy Ridge West HOA will strongly object to these land uses which are annexable into their HOA.
- Construction Defect Litigation will continue for all attached uses.
- The proposed land uses severely limits exposure in the marketplace.
- Residential land uses cannot efficiently be developed on smaller sites. No economy of scale can be achieved. Site design criteria imposed by the City is not conducive to efficient development.

# Hawk Perch LLC Recommendations:

- Retain Commercial Zoning and Land Use Designation with Flexibility.
- Multi-Family up to 18 du/ac. Single owner with amenities not part of HOA.
- Senior Living should be an allowed Land Use.

### NWC W. 104th Ave. and Sheridan Blvd.:

- This parcel is 5.6 ac. remaining from a 70-ac. original Park acquisition in the 1980s, was designated a Commercial remainder and formally zoned Commercial as part of 1992 Golf Course Development Agreement.
- City made a number of attempts to acquire the property for additional Park and Open Space but an erroneous appraisal report using old floodplain maps versus revised LOMR/CLOMR of very limited floodplain created value differences.
- More recently the City offered the idea the owners should donate the site for a Community Garden in exchange for it to be named after the owner Family.
- City Staff rejected the site for use as a Post Office not wanting postal vehicles to be seen from the Rec Center.
- City Council on a close vote, voted against a Quik Trip Convenience Facility but Council has indicated willingness to reconsider once political recalls are settled.
- City wants the site but not willing to pay Fair Market Value
- Site has numerous Access Points granted in previous eminent domain cases to the site. Perfect pubic access.

### **Objections:**

Remove the City's self-serving language that Convenience Store with Fueling stations must be part of a larger Commercial Development. City used this language in previous Comp Plan in 2014 to sell Open Space land condemned from our family for use as a Hotel, Convenience Store with gas pumps.

### Hawk Perch LLC Recommendations:

- Retain Commercial Zoning and Land Use Designation.
- Remove language that Fueling stations must be part of larger commercial developments.

It has been a number of years since we initially met with Staff on possible changes to the Comp Plan so would welcome an updated meeting with the outside consultants. City says there is only about 1,000 acres left to be developed in the City with much of it owned by Hawk Perch LLC and R. Dean Hawn Interests, Ltd. of the Hewit Hawn family.

Feel call to discuss or schedule a meeting.

Regards Hawn Perch LLC

By: William R. Kearney, Manager

### Lawrence, Edite

**From:** Edite Lawrence KW <editellawrence@gmail.com> **Sent:** Friday, May 28, 2021 1:15 PM **To:** Spurgin, Andrew <aspurgin@CityofWestminster.us>; mlock85886 <mlock85886@aol.com>; Russ Sindt <sindtlaw@aol.com> Subject: [EXTERNAL] Letter to Object proposed zoning for 6821 Lowell Blvd

Andrew,

Per our phone conversation, please see a letter of objection to proposed zoning for my listing on Lowell blvd attached.

Attached letter:

May 28, 2021

Mr. Spurgin,

I am the listing agent for property located on 6821 Lowell blvd working on behalf of owner Michael Lockwood. I have been working on selling this project for over 2 years now. Michael Lockwood has spent his entire life working hard on this property, growing a business there to provide for his family and giving back to community for many decades.

As his heath declines and he is ready to retire, the sale of this property is essential to his comfortable retirement and taking care of his health. As you know, we have produced a strong, willing buyer who has been working diligently with the city to attempt rezone current zoning to a multi family use. We were hopeful that the city officials would be listening to owner's and community needs for what is demanded here, however the latest turn of events and proposed flex employment zoning has deeply disappointed us all.

We strongly object to this proposed zoning. As the listing agent, working on this project for 2+ years, marketing and working with potential buyers locally and across the country, I can attest that there has been ZERO demand for the proposed zoning. There have been 20 or more strong buyer inquiries to put multifamily residences because of the location and what it will be adding to the community.

I understand from current proposal and reasoning that there won't be enough land left for employment flex zoning from the stand point of city officials. However, again, being on the field every single day, there is no demand there for it. If the city of Westminster is willing to pay the price and cover the loss what this proposed zoning will create for the current owner, the city should purchase and resell the property. It is not fair to put this loss on current owner Michael Lockwood, who has been giving to the city of Westminster for his entire life.

Owner will be consulting with his attorney and will be communicating with the city in the next couple weeks.

You can reach me anytime for any questions or information needed at 303 909 5742 or edite@kw.com

Thanks, Edite Lawrence Director, KW Commercial Division

303 909 5742

Below, I am attaching below other logical reasons from land developers perspective why multifamily zoning is the highest and best use of the land there:

1) It's a given that TOD (transit oriented development) areas should always allow for higher density residential projects. That's just basic TOD planning theory.

2) The stone yard land is literally right at the entrance to Little Dry Creek Park and Creekside Drive in a prime residential location.

3) There is absolutely no need to have an industrial/office project at the entrance to a \$38 million dollar beautiful park.

4) The property already has a long-established residential and commercial/retail use in the existing building fronting onto Lowell Blvd. So there is already residential precedent that is

grand fathered in, with the Outpost Lounge, liquor store, the apartments above.

5) The land is already adjacent to residential apartment usage with the long-existing Hidden Lake Apartment on its south side.

6) The Urban Multi-Family zoning fits like a glove, the description page states as to buildings "allowed higher along arterial or collector roads....with access to community parks, trails and open space", as per their new Comp Plan. In addition, the land is also bordered by a park on the west side on the Elks land, and a doggie park on the north side, along with the station park on the east side. Parkland on 3 sides. This is where people need to conveniently live. 7) The stoneyard building on Lowell could even be repurposed to include its existing retail uses and others as well, that could generate tax revenue for the City. It could be expanded on the back side even, to add more shops. The Station Plan itself encourages repurposing of existing structures.

8) The property begs for people to be living on it, with its immediate access to all the bike trails, dog parks and open space -- with the nature park/children's play center right across the street.....and the train station a very very short walk away.

9) Repurposing the existing building could also provide for more employees, and potentially offices upstairs, which would satisfy some of the goals desired in the current Employment-Flex zoning. This could all be blended into a specialized PUD zoning, if higher density apartment zoning could be created beyond the 36 du/acre.

10) The City owns so much land along the winding 69th Way corridor that could easily allow for more employment-flex uses, such as where the fire tower is. Coupled with the very large Elks land and the two existing large properties on the north side of 69th -- all that land could easily provide for future employment-flex type land use. In addition, you have the existing Newton Street land already with much industrial use, that can be redeveloped over time as well, with nicer looking industrial flex and offices.

11) Mike and Curt have convinced Crestview W/S to provide sufficient water and sewer service to the Lowell Corridor, in order to provide for apartment complexes on the stoneyard and the salvage yard, up to approximately 250 units per site. This could obviously serve townhome communities as well. This would allow Westminster to allocate their water to many other locations in the City, without having to service the Lowell Corridor. In conjunction with Denver Water, the upsizing of pipelines necessary along Lowell Blvd, is currently being designed and engineered -- the cost of which will be initially paid for by the Clear Creek Transit Village project at 60th/Federal. We and other developers along Lowell will share some of the cost as our projects move forward. This should be of great benefit to the City of Westminster -- and allow for fine high density residential development along the Lowell Corridor as the future unfolds.

12) High density multi-family development in Westminster is not unprecedented, as the 255 unit Ascent complex in the new downtown area was built on 2.57 acres, with density of 99 units per acre. And the neighboring Aspire project has 226 units on 2.37 acres, which is a density of 95 du/acre. Seeking apartment densities of 75 to 80 du/acre along the Lowell Corridor Transition Area, which wraps around the west end of the park and the Station Area, does not appear to be an unreasonable request.

13) One major goal of the City as per the Station Plan and the new Comp Plan is to activate the beautiful park and the Station Area itself. There is no faster way to do this, than by allowing for more residential housing to first be constructed. In my 25 year history of participation in the evolution of RINO in Denver, I have seen this first-hand. The existing beds and bodies will act like a magnet and begin to attract the developers to create all the other ancillary land uses, which will then create the jobs and the tax revenue. In addition, the simple commencement of construction of apartments and townhomes, will create the same synergy that will quickly attract other projects to come. It does not make good economic sense to preclude high density residential development from the Lowell Corridor

Transition area, simply because it is presently outside the formal boundaries of the Station Area -- when it is in fact adjacent to it.

14) The Lowell Corridor is rather unsightly and blightful in its present configuration. But the land is extremely well-located, as it wraps right around the west end of a gorgeous park that the City spent tens of millions of dollars of taxpayer money on. The fastest way to begin to get a return on this investment is to populate this land, and clean it up. You now have developers that would jump in and do this, if they could achieve the proper residential densities that make their numbers work. We are in a great window of time to start this process, as one never knows when the music stops, like in 2008 -- and then nothing happens for years. Residential is where the sweet spot is right now, and we believe that the City would be wise to take advantage of that timing. In the alternative, you may well be looking at an auto salvage yard and a stone yard for many years to come, which would be quite insulting to such a gorgeous and beautiful park that the City has created.

15) In the interest of fairness and equity as well, we feel that the stone yard should be granted the same Urban Multi-Family zoning in the new Comp Plan, that has been afforded to Norman Wright's auto salvage yard, as they both front onto Little Dry Creek Park and Lowell Blvd. This would allow for very fine book-end residential projects to be built there one day soon -- on both sides of the creek. These are both key sites in the big picture. And as such we would also request that once residential land use is granted, that the City consider as well, a potential upgrade in density, via PUD's that could allow for higher density apartment projects as well, similar to the 75 units per acre currently being sought on the 71st Avenue land that is under review.

(16) In the new Comp Plan, it states that "Westminster Station is envisioned as a vibrant district that will act as a node of energy and activity around the station." We believe the best and quickest way to achieve this, is to populate the area with new residents right away, while the bloom is on the rose. Higher density will allow for this, especially on the naked and unsightful west end of the park. Clustered high-density residential in a TOD area is not an anomaly -- it's the norm. It will create its own vibrancy and energy. After all, this is the southern entrance to Westminster, as Mitch Terry of Crestview told me yesterday. It's on a major federal highway, Federal Boulevard -- just like downtown Westminster on Highway 36. It begs for the highest density and the tallest buildings, all clustered around a train station and a beautiful park.

Owner of the property is consulting his attorney and will be in touch with the city in the next following weeks. Due to the deadline, I wanted to send you this letter to present to other city officials to show where we stand.

Please let me know if there is anything else I can do to help with this situation.

Thanks, Edite

### LeRossignol, Curt

From: Curt LeRossignol <CurtLeRossignol@hotmail.com> Sent: Tuesday, September 14, 2021 10:52 AM To: PCPubComm <PCPubComm@CityofWestminster.us> Cc: Mike Eisenstein <eisenstein.mike@gmail.com>; Jonathan Alpert <jalpert@westfieldco.com>; Hugo Weinberger <hugow@thesitusgroup.com>; Curt LeRossignol <CurtLeRossignol@hotmail.com>; Spurgin, Andrew <aspurgin@CityofWestminster.us> **Subject:** [EXTERNAL] LOWELL CORRIDOR ASSEMBLAGE -- Planning Commission Request

Hello to the Westminster Planning Commission:

My name is Curt LeRossignol, and I am part of a team that since 2017, has been acquiring redevelopment land in southern Westminster, around the B-Line FasTracks Station. In 2019 we completed the purchase of the 28 acre Northgate property at 70th and Federal. My partner Michael Eisenstein has also acquired several properties on Hooker Street in the Station Area, over the last few years. In addition, our team has acquired several land parcels on Lowell Blvd, adjacent to the beautiful Little Dry Creek Park. We are now under contract to purchase two more tracts of land, that may likely be the two most blighted properties in the City -- and they are directly adjacent and across the street from the new park -- on the west side of Lowell. The dog park and the new exciting nature park and playground sit right between these two unsightly properties. The southern 4.12 acre property we call the Stoneyard, which stores, cuts and sells all sorts of landscaping rock, which is scattered all over the land. It's been family-owned for decades. The northern property is a 4.63 acre tract of land that we call the Salvage Yard, that stores junked autos. This has also been family-owned for decades. We encourage you to drive down and look at both of these properties up close, and imagine what could replace them.

Our goal is to change the land use from heavy industrial, to nice looking mixed-use apartment projects, with densities of at least 60 units per acre, which is a very reasonable density level for an urban TOD (transportation oriented development). We are paying fair and reasonable market prices for the land, and for the projects to be financially feasible, we need this level of density, to justify moving forward. We feel there are many reasons for the City to embrace this type of development:

1 -- These two properties are the classic definition of blighted real estate.

2 -- These two properties are in the now-expired Urban Renewal Area that the City created in 1992, as shown on the attached map -- and they are begging for urban renewal to finally occur. Unfortunately, the City let the program expire in 2017, which should be renewed. A good discussion and analysis of this is attached hereto, along with aerial maps that show our holdings.

3 -- These two properties bracket the west end of the beautiful \$40 million dollar Little Dry Creek Park, that the City has created, and are right across the street from the new nature playground and amphitheater, where drug use and camping now occur frequently.

4 -- This property is classic TOD land as it is a short walk (1/4 mile) to the FasTracks B-Line station, and literally right across the street from the designated Westminster Station Special District. It is TOD theory 101, that cities allow the highest housing densities in TOD areas, so that more people can walk to the train, take it to work, and leave the car at home.

5 -- A major goal of the existing Station Plan is to activate the Station and the Park. Maximizing the beds and bodies around the Station and Park, will accomplish that goal sooner, than later.

6 -- Another major goal of the existing Station Plan is to generate tax revenue for the City. More beds and bodies will quickly create the impetus for this. This requires higher housing densities.

7 -- South Westminster and the Station Area are now in a food desert, as both the Safeway and Walmart grocery stores on Federal Blvd are now closed. One major reason for this is that the urban renewal program has died on the vine. More beds and bodies can help alleviate this. However, this will not happen, unless cities allow for sufficient densities to be obtained by the developers, without which there will be no development taking place. Development of this nature needs to be encouraged by the planning department, as it achieves many goals.

8 -- It makes no sense to have an industrial-flex project on the stoneyard land, which is literally right at the western entrance to the park on Creekside Drive and Lowell. This is a gateway tract to the park, and should allow for residential mixed-use, which already exists in the building fronting onto Lowell, with a bar/restaurant, liquor store and apartments. There is adequate surrounding industrial land, some of which the City owns, to use for the light industrial-flex land uses, that is being proposed. This would be a waste of an outstanding tract of land. Our sites cry out for residential housing, in order to populate and activate the area.

9 -- We have also made arrangements to have Crestview W/S be the utility provider for these sites, which will allow the City to ration and use their water elsewhere.

10 -- If higher density and increased population helped bring a grocery store back to the area, the surrounding neighborhoods would very likely support projects like we are proposing. Nice looking homes and buildings on Lowell, that would replace the existing blight, also should be appealing to the Goat Hill neighborhood, as their property values would also likely be enhanced.

11 -- High density multi-family development in Westminster is not unprecedented, as the 255 unit Ascent complex in the new downtown area was built on 2.57 acres, with a density of 99 du/acre. And the neighboring Aspire project has 226 units on 2.37 acres, which is a density of 95du/acre. Seeking densities of 60 to 70 units per acre along the Lowell Corridor Transition Area, which wraps around the west end of the park and the Station Area, does not appear to be an unreasonable request. Clustered high density housing around TOD stations is the norm, not the exception.

12 -- Our proposed site plans for the salvage yard property, also allow for the extension of Newton Street to Lowell Blvd, which will improve traffic circulation and also allow for the light industrial office-flex land uses to develop over time, along the existing Newton Street, which currently dead-ends at the west side of the salvage yard. We can provide the land for the street without the necessity of the City paying for it in a condemnation proceeding.

13 -- If sufficient development densities cannot be obtained on the stoneyard and salvage yard properties, in order to justify the purchase prices, then we will have no choice but to terminate our purchase contracts and move on, which could leave those properties in their current blighted configurations for quite some time.

Our goal since 2017, is to bring urban renewal and vitality to the station area and its surroundings. These are, in fact, stated goals of the City as well -- in the URA plan of 1992, the Station Plan of 2017 and the new Comp Plan of 2021. It will all be triggered by the increased population that can be clustered around the train station. This dynamic will then be the magnet that attracts all the other desired land uses to come in -- which would also include retail venues such as grocery stores. This could become a very special place in Westminster, as it evolves. We currently have control of land that can provide for this. And all we ask for is sufficient development density and residential multi-unit zoning to allow for it to happen. It's

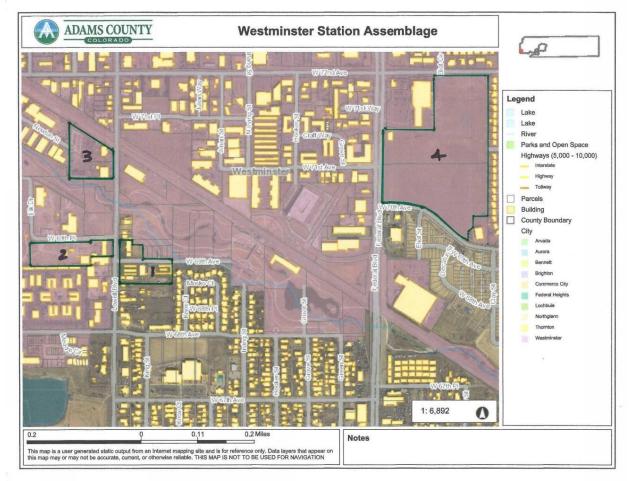
quite logical, and just makes good sense, for many reasons. We hope that you will agree with this, so that we can begin to move things forward.

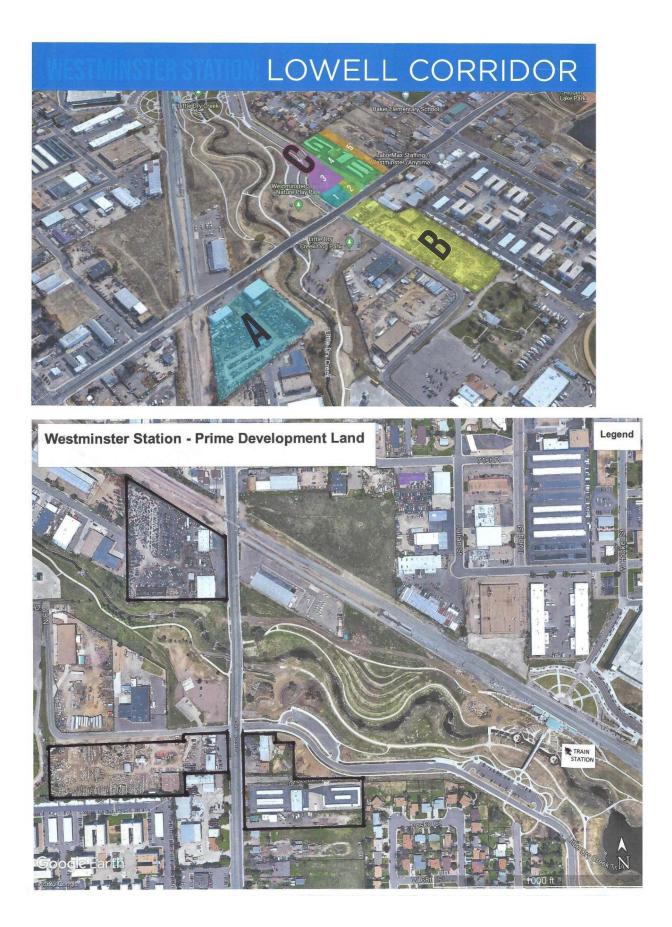
Thanks for your time and consideration.

Sincerely,

Curt LeRossignol 1551 Larimer Street, Suite 902 Denver, CO 80202 303-295-1495

CC: Michael Eisenstein Jonathan Alpert Hugo Weinberger







### WESTMINSTER

### **Staff Report**

TO:	The Mayor and Members of the City Council
DATE:	September 3, 2014
SUBJECT:	Briefing and Post-City Council Briefing Agenda for September 8, 2014
PREPARED BY:	Steve Smithers, Acting City Manager

Please Note: Study Sessions and Post City Council briefings are open to the public, and individuals are welcome to attend and observe. However, these briefings are not intended to be interactive with the audience, as this time is set aside for City Council to receive information, make inquiries, and provide Staff with policy direction.

Looking ahead to Monday night's Briefing and Post-City Council meeting briefing, the following schedule has been prepared:

Dinner	6:00 P.M.
Council Briefing (The public is welcome to attend.)	6:30 P.M.
DOOT DRIFFING (The sector is set all)	

POST BRIEFING (The public is welcome to attend.)

### PRESENTATIONS

1. Urban Renewal Designation Relative to Westminster Station TOD Area

CITY COUNCIL REPORTS None at this time.

### EXECUTIVE SESSION

1. Review of semi-finalist recommendations for City Attorney position and discussion of issues that may be subject to negotiation pursuant to Section 1-11-3(C)(1) and (7), W.M.C., and Section 24-6-402(4)(e) and (f), C.R.S. (Verbal)

### INFORMATION ONLY

None at this time.

### PLEASE NOTE THAT THE PROPOSED 2015/2016 BUDGET WAS DELIVERED ON 8/28/14.

Items may come up between now and Monday night. City Council will be apprised of any changes to the postbriefing schedule.

Respectfully submitted,

Stephen P. Smithers Acting City Manager

**NOTE:** Persons needing an accommodation must notify the City Manager's Office no later than noon the Thursday prior to the scheduled Study Session to allow adequate time to make arrangements. You can call <u>303-658-2161 /TTY 711 or State Relay</u>) or write to <u>mbarajas@cityofwestminster.us</u> to make a reasonable accommodation request.



### **Staff Report**

City Council Study Session Meeting September 8, 2014



SUBJECT: Urban Renewal Designation Relative to Westminster Station TOD Area

PREPARED BY: Tony Chacon, Senior Projects Coordinator

### **Recommended City Council Action**

Authorize Staff to proceed with an evaluation relative to the restructuring of the South Westminster Urban Renewal Area to better support improvements and development within the Westminster Station Transit Oriented Development area.

### Summary Statement

- In an effort to redevelop the old dilapidated Westminster Plaza shopping center, the City of Westminster established the initial phase of the South Westminster Urban Renewal Area (URA) in 1988.
- The URA was expanded in 1992 to incorporate most of the remaining commercially developed and zoned property in the South Westminster area as shown in Attachment "A".
- Colorado State Statute allows the Westminster Urban Renewal Authority to collect tax increment for a period of 25 years from within a designated URA.
- Tax increment collections relative to Phase I of the South Westminster URA expired in 2013, with collections in the Phase II area due to expire in September, 2017.
- The Westminster Station Transit Oriented Development (TOD) area lies within the boundaries of Phase II of the South Westminster URA, and thus any tax increment that could be applied to supporting new development in the area will expire in September, 2017.
- Needed infrastructure improvements and prospective new development will require a significant infusion of public funding into the foreseeable future.
- Tax increment resulting from new development activity could provide a substantial funding resource that would reduce the need to rely on the City's standard capital improvement program to fund such improvements and support new development.
- By effectively restructuring the URA, WEDA could access up to 25 years of tax increment funding to invest in supporting development around the Westminster Station commuter rail project.

Expenditure Required: \$50,000 (estimated)

Source of Funds:

General Capital Improvement Fund - South Westminster TOD capital project account

Staff Report – Urban Renewal Designation Relative to Westminster Station TOD Area September 8, 2014 Page 2

### **Policy Issue**

Should the City of Westminster give consideration to establishing an urban renewal district to support infrastructure improvements and development within the Westminster Station TOD Area?

### Alternative

The City Council could choose not to consider establishment of a new urban renewal district to provide financial support towards infrastructure improvements and development projects. Staff recommends the Council not give consideration to this alternative because the urban renewal powers would greatly assist in the redevelopment of the south Westminster area.

### **Background Information**

At the time the Westminster Mall was completed in 1984, the south Westminster area began to face many socio-economic and infrastructure challenges and blighting factors. The area, having generally been built out between the late 1800's and mid-1970's, started to show the effects of 40 to 100 years of aging and wear. This transition from its economic heyday between 1960 and 1980 resulted in significant change relative to the socio-economic characteristics of the population, the economic and business base, and the physical attributes of structures and public infrastructure. The most notable manifestation of this change was the Westminster Plaza shopping center that had experienced a notable deterioration in its physical condition, tenancy, and economic stability since the opening of the Westminster Mall. Given this situation, the Westminster City Council created the Westminster Economic Development Authority (WEDA), conducted a blight study in 1987 (updated and expanded in 1992), prepared an urban renewal plan, and designated the City's first urban renewal area (URA) in 1988 (referred to as Phase I) to provide the authorization to acquire the site and the financial means to assist in redeveloping the shopping center. In 1992, the URA was expanded by City Council action to incorporate a larger area of south Westminster that included almost all commercial and industrial zoned property (referred to as Phase 2) to facilitate redevelopment in that area. The redevelopment of the Westminster Plaza was completed in 1999. Attachment "A" shows the boundaries of the existing South Westminster Urban Renewal Area.

The URA designation in south Westminster provided WEDA with tax increment that would be generated from redevelopment and property improvements for a period 25 years. Based on projected tax increment revenue, WEDA issued revenue bonds to assist in funding the redevelopment of the Westminster Plaza shopping center. WEDA has been using the tax increment proceeds to make the annual debt payment on the bonds, leaving little to nothing available to support other revitalization or redevelopment efforts. Most of the tax increment generated in the South Westminster URA resulted from the redeveloped Westminster Plaza shopping center and the accompanying Safeway grocery, which is located in Phase I. Phase 1 of the South Westminster URA expired in October 2013 thereby reducing the amount of tax increment received to finish paying off the bonds. The remaining financial obligation is being paid off through Phase II tax increment collections that are due to expire the end of September 2017. Minimal tax increment revenue has been generated in Phase II given the nominal development activity having occurred in the area. The Northgate shopping center was partially redeveloped and the existing grocery building renovated; however, this project has produced little in the way of sales tax revenue given the lengthy amount of time the grocery store has remained vacant.

The Westminster Station Transit Oriented Development (TOD) Area is situated within the Phase II boundary of the URA. In support of the forthcoming commuter rail station, the City is required, under agreement with the Regional Transportation District (RTD), to make substantial infrastructure

Staff Report – Urban Renewal Designation Relative to Westminster Station TOD Area September 8, 2014 Page 3

improvements. Planned improvements include the construction of a parking garage, a bus transfer facility, public plazas on both the north and south side of the tracks, water quality and detention facilities, and sections of new streets providing the minimal vehicular and pedestrian access to the commuter rail train station. These improvements are currently estimated to cost about \$40 million. Staff is currently anticipating covering these costs using proceeds provided by other jurisdictions (i.e. RTD, Adams County, Urban Drainage and Flood Control District, etc.) and general City revenues made available through the Capital Improvement Program. While Staff believes that sufficient funding can be found through these sources, factors such as increasing commodity and labor costs could result in the City having to reduce or modify the initial project scope and/or find additional funding sources. Beyond the initial required improvements, the City will need to address the construction of additional utility, street, and park improvements from General Fund revenue proceeds is questionable for the foresecable future.

The City's interest in spurring new development activity around the commuter rail station will also require some level of public financial assistance, at least in the TOD area's formative years, given the current market discrepancy between development costs and potential developer profitability. For example, the cost for a developer to purchase land for a residential development within the TOD area will be significantly higher than the cost to purchase vacant "greenfield" land in growing areas of the City. This higher cost is due to the land in the TOD area usually having buildings on the property that add value regardless of the building's age or condition. While having to pay more for the land, a prospective developer also has to contend with having to rent an apartment at lower rates given the current market conditions in the neighborhood. These circumstances make it less appealing to developers to pursue development in south Westminster. However, City investment into some of the earliest development, which will thereafter make the TOD area more inviting and attractive to financially self-sufficient development. Without public financial support, new development activity would be unlikely to occur in the near future.

Utilization of tax increment proceeds generated through an urban renewal district can provide a means of generating funding for infrastructure and development. As noted previously, however, the current URA, within which the Westminster Station TOD Area is located, does not generate sufficient discretionary funding and only has three years of revenue generation remaining. Reestablishing a "new" urban renewal district more specific to the Westminster Station TOD Area would be capable of providing a more significant source of tax increment revenue given the capture period of 25 years and prospective development activity occurring based on the opening of the commuter rail station in 2016. Accordingly, Staff is proposing to evaluate the feasibility of establishing a new URA to further support redevelopment in south Westminster by addressing short and long-term financial needs.

Should the City Council authorize Staff to proceed with an assessment of establishing a new URA, the following steps would be followed:

- The City would proceed with preparation of a blight study to determine eligibility to form an
  urban renewal district pursuant to State Statute. Attachment "B" shows the proposed boundaries
  within which the blight study would be conducted. Property owners within the boundaries of the
  blight study would be advised accordingly;
- The City would have an Impact Study prepared, the results of which would be presented to Adams County staff for their review and comment per State Statute;
- The City would have a Tax Increment Study completed so as to evaluate the financial viability of
  establishing the URA; and,

Staff Report – Urban Renewal Designation Relative to Westminster Station TOD Area September 8, 2014 Page 4

 The City would prepare an Urban Renewal Plan identifying prospective improvements and investments that could benefit from the tax increment proceeds.

Upon completion of these steps, the City Council would choose whether or not to give consideration to the creation of the new URA.

The creation of an URA for the Westminster Station TOD Area could provide funds needed to stimulate redevelopment by funding infrastructure and by assisting developers reduce excessive land assembly costs. It further could assist in providing a more readily available source of funding that could stimulate and accelerate development in the Westminster Station TOD Area, which in turn could stimulate general financial benefit to the City from other areas immediately adjacent to the district boundaries. Such an investment would provide a significant boost to the south Westminster revitalization efforts in the immediate future.

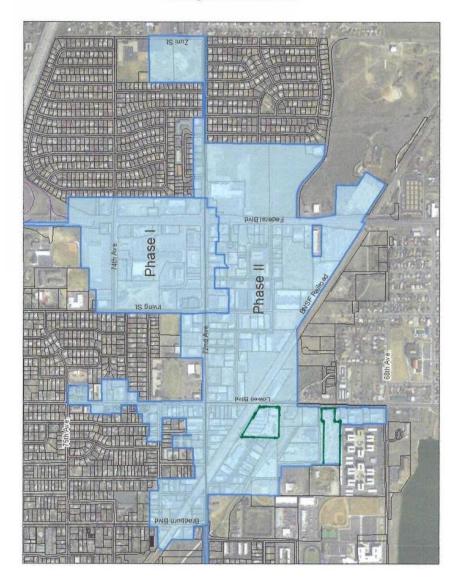
The establishment of a new URA in support of the Westminster Station TOD Area works towards the City Strategic Plan Goal of creating *Vibrant and Inclusive Neighborhoods* where tax increment revenues could be used towards constructing infrastructure and promoting new commercial and residential development activity. It further promotes meets the goal of building a *Dynamic, Diverse Economy* within the Westminster Station TOD Area by stimulating development leading to long-term financial stability and sustainability. The goal of *Ease of Mobility* is also achieved by providing a financial means of investing in infrastructure and development that promotes and supports mobility choices including automobile, bus, train, bicycle and pedestrian transportation modes.

Respectfully submitted,

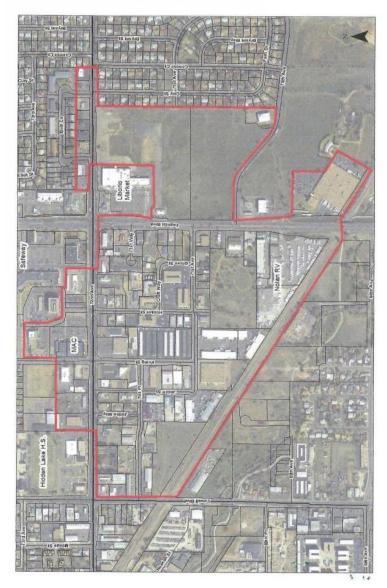
Stephen P. Smithers Acting City Manager

Attachment(s)

### ATTACHMENT "A" Existing Urban Renewal Area



### ATTACHMENT "B" Proposed Blight Study Boundaries





### 2.4 URBAN RENEWAL AREAS

Urban renewal is a statutory tool to support the redevelopment or rehabilitation of real property in a city through cooperative efforts by private developers and local government. In addressing these barriers to development, urban renewal promotes both private and public investment, leading to job creation, economic development, and increased tax revenue. The formation of an Urban Renewal Area (URA) is governed by Colorado Statute, which defines the criteria for blight designation and establishes the requirement for an urban renewal plan. These plans work in tandem with the Comprehensive Plan to provide vision and direction for redevelopment activities specific to a given URA.


Urban Renewal Areas are administered by the Westminster Economic Development Authority (WEDA), for which city Council members serve as the Board Members. The URA designation allows WEDA to finance capital improvements and land assembly to incentivize redevelopment and improve physical conditions in these designated areas of the city. WEDA collects revenues from property taxes and sales taxes within these areas during the 25year Tax Increment Financing (TIF) period. This revenue can be used on investments that serve a public purpose, such as parks, utilities, and roads, which then helps to bolster additional private investment.

### Westminster Center Reinvestment Plan Area (WURP)


The purpose of this URA was to redevelop the site formerly known as the Westminster Mall. Formed in 2009, the TIF period was established in 2013 and will run through 2038. It corresponds to the redevelopment Focus Area known as Downtown Westminster, which follows the Downtown Specific Plan. Additionally, this area received designation as a federal Opportunity Zone as part of an investment program created by the Tax Cuts and Jobs Act of 2017, which allows for certain private investments to receive tax benefits.

### South Westminster

This URA was established in two phases: Phase I was initiated in 1988 and collected its last TIF in 2013, and Phase II TIF ran from 1992 to 2017. It was established to revitalize and redevelop older commercial areas in the general vicinity of West 72nd Avenue and Federal Boulevard. While the first phase focused exclusively on commercial properties, the second covered the industrial area that is now the Focus Area of Westminster Station, which is governed by the Westminster Station Area Specific Plan. Some of the commercial and industrial properties in the Transition Area of Westminster Station were also included in the boundaries of the URA, whereas the residential Harris Park neighborhood was mostly left out. This area is also covered by two Opportunity Zones.

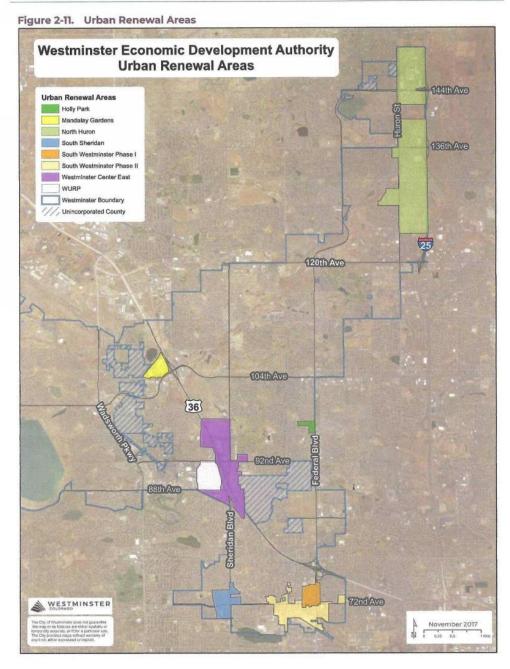


Shoenberg Farm in South Sheridan URA



Westminster Station in South Westminster URA





50 2040 COMPREHENSIVE PLAN

From: Curt LeRossignol <CurtLeRossignol@hotmail.com> Sent: Tuesday, May 11, 2021 5:20 PM To: Grafton, Jenni <jgrafton@CityofWestminster.us>; Spurgin, Andrew

### <aspurgin@CityofWestminster.us> Cc: Mike Eisenstein <eisenstein.mike@gmail.com> Subject: The Lowell Corridor Renaissance

### Hi Jenni and Andrew:

I write to you with the hope of creating the Renaissance of the Lowell Corridor, with the City's assistance. Without the City allowing for it to take place, it will not happen.

As you well know, Mike Eisenstein and I have worked as hard as any private party has, to augment and enhance the land around the Westminster Station Area. Our first effort has borne fruit with the Northgate assemblage that we created by merging the two disparate land parcels together under common ownership, obtaining funding to complete the purchase, and then engaging with the developer that desires to build it out into something special. We are quite excited about seeing that come to fruition and reality. The east side of the Station Plan is now poised to embrace positive change.

And now our second effort is underway......to bring positive change to the south and west side of the Station Area. We have created 3 outstanding redevelopment tracts of land, that are shown in the attachment to this email. One is a collection of 5 properties that we have assembled all together and currently own together with our Situs partners. That is shown on the first map as Tract 1, or Parcel C as shown on the second page of the attachment. All that land is in unincorporated Adams County, and a great deal of money has been invested by Situs and us in order to purchase and consolidate this land into one very attractive development site right on Little Dry Creek Park. This could become a stunning signature project one day soon, if it is allowed to take place by the County, or the City.

The purpose of this letter is to request the City's assistance on allowing the west side of the park and Station Area to become the best it can be. To that extent, I would direct you to Tracts #2 and #3 on the first page map of the attachment, which are also shown as Parcels B and A respectively on the second map page. For the sake of referencing, Tract #4 is our 28 acre Northgate land. And on Page 3 of the attachment you can see a close up Google image of Tracts 1, 2 and 3. These 3 tracts of land are the most blighted parcels of land on Lowell Blvd by far..... and Tracts 2 and 3 are the worst.

Tract 2 we call the stone yard, which is 4.12 acres of ugliness. Tract 3 we call the salvage yard, which is equally ugly and blightful. And these properties are directly across the street from the beautiful park that the City has created and spent a lot of money on -- with the salvage yard being adjacent and catty-corner to the formal Station Plan. In our opinion, all three of these prime redevelopment sites should be made part of the Station Plan, as they completely wrap around the west end of a \$40 million dollar park that you are trying to finish off and activate. We strongly believe that the only way to accomplish that activation, is to put more beds and bodies on this prime and well-located land. If they are not made a part of the formal Station Plan, these tracts should at least be rezoned to allow for high density residential mixed-use.the

We are thrilled that the City felt it wise to designate the Lowell Corridor as a formal Transition Area in the new draft Comprehensive Plan that is now close to being finalized. That is the good part of what we had been hoping to accomplish -- as this corridor from 72nd down to 68th, is in fact the west side and entrance to the park, and the station area. It deserves to have the highest, best and most attractive uses of the land. However, we are very disappointed to see the land-use designations that have been applied to our land in your draft land-use map. These new proposed zonings, if kept in place, will absolutely kill our two deals in the City, and force us to abandon our efforts to redevelop the stone yard and the salvage yard.

First off, the stone yard has been given "employment-flex" zoning. That will not work for us. Our vision for this Tract 2 site is high density mixed-use residential apartments and/or townhomes. with up to 5 stories, and a commercial bar/restaurant component fronting onto Lowell -- possibly even with a re-purposing of the existing building fronting onto Lowell. In fact, one of the stated goals relating to the Focus Areas and Activity Centers (Goal LU-5) says: "Cultivate higher density residential development in the Focus Areas to establish activity centers that create a sense of place and concentrated nodes to support transit per the Transportation and Mobility Plan". This land on Lowell could become such an activity center itself, as it sits right on the west entrance to the park. We are under contract on this land for \$5,000,000, and Mike and I have invested hard non-refundable option money of \$30,000 to the seller, in order to keep our contract in effect, while waiting for the City to complete the new Comp Plan. That price is \$28/sf of land, which is about \$6/sf more than ULC paid Norman Wright for his land in the Station Plan, which already has existing residential zoning in place. The bottom line is that if we are stuck with the proposed zoning in the Comp Plan for this site, then this kills our deal, and we will lose our money and be forced to walk away from it. And then the City will be stuck with an ugly blighted property full of rocks, right at the entrance to their new park. However, if the City allows for a PUD to be filed with a density of 75 to 80 units per acre, similar to the pending project on W. 71st, then the west end of the park and Station Plan will be quickly activated. It only makes good sense, as your Plan states, to allow higher buildings and densities along arterials or collector roads or within or around Focus Areas. We totally believe that this beautiful new park needs to have as many people living around it as possible. If you want to activate it quickly, along with entire Station Area, then we

believe that's the way to do it. Put the beds and bodies right at the front door to the park!

Secondly, the salvage yard is begging to be redeveloped also, and is in a close race with the stone yard for the most blighted property in the Lowell Corridor -- or maybe in all of Westminster. However, the "urban multi-family" zoning in the Comp Plan will not work for this property either. Our vision for this land is to have a premier first class apartment complex on this property, with possibly a townhome and commercial flavor as well. Having a density of only 36 units per acre will not allow this to take place. We are under contract on this 4.3 acre site with Norman Wright for \$6,172,433, or just under \$33/sf for the land. That's about \$10/sf more than his land sold for across the street to ULC. Unless a similar density of 75 to 80 dwelling units/acre is obtained, this deal will not make financial sense, and we will be forced to abandon it. That will hurt, because we have already paid Norman \$50,000 in non-refundable option money, and we don't even have a contingency for rezoning to first occur, prior to closing, which is set for September 7th. But even if we did have a contingency, this deal just won't work with the current zoning of only 36 du/acre. If possible, we would like to file a PUD similar to the stone vard PUD, and obtain a higher mixed-use density. The one thing the City should consider also, is that higher densities are absolutely necessary in this market, to justify the exorbitant construction costs and land prices that developers are now faced with. Higher density also allows for more affordability to the end-user, whether it is for rent or purchase. And as stated above, the more people you have living in the area, the faster it will become activated ----- which will then bring in the commercial and retail components that generate revenue for the City. Retail components first require population to be close by, in order to make the wheel spin.

In addition, through our efforts for the last 2 years, Mike and I have created the Lowell Corridor Water Enhancement Project, with the great assistance of Crestview W/S and Denver Water. This is all now a work in progress that we conceived, so as to allow for the Lowell Corridor to

emerge, and its blight to be removed -- while enhancing the park and the Station Area with the activation power of new residents. This also takes a big load away from the City, by having another utility provider supply the necessary resources. That's a pretty big boost to the neighborhood in our view. If there are not enough people living on the south and west end of the park and station area, then this water project was all for naught.

In order to obtain the necessary funding to bring life to all 3 of these prime development sites, we have sent solicitation packages out to 50 of the top developers and builders that are active in Colorado. The Westminster Station area has thusly received more promotion and awareness than you can imagine, which will likely all accrue to its benefit. But unless the developers and builders get sufficient density and land use to make the numbers work, none of this will matter. We have recently been in touch with a company that appears very interested in engaging with us to seek new entitlements on all 3 of our development sites that we control. They are even capable of building them out as well. They are The True Life Companies (TTLC). You can review their credentials on "thetruelifecompanies.com". They really like the area and our 3 sites, and especially the TOD aspect of it. But they need the sufficient residential density to make it work. And that will be true for any developer we bring into this emerging and nascent neighborhood. Mass transit locations beg for the highest densities. That's their purpose.....so people can leave the cars at home and ride the train to work and play. Clustered high density makes it all work. And if the developers can't make it financially feasible, then nothing happens....and prosperity and activation die on the vine. We, and TTLC, would like to create a Lowell Corridor Master Plan of sorts, and activate all three of these prime development sites with PUD's that will allow for it to all happen. TTLC is currently doing a similar TOD project on 22 acres in Thornton, in addition to another new residential project on the NWC of 64th and Lowell. So they could be a good fit for us.

We are hopeful that Westminster can work with us at least on the two sites on the west side of Lowell. Mike and I would like to do a walking tour of this area with you this week and discuss all this further with you both, if you have some time. You can better get a feel for the existing blight, along with the potential improvements that could replace it, if we can obtain the proper land use in place. We have put the elements and infrastructure in place, and now we would just like to see our vision come to fruition. The City of Westminster can be of great assistance with this effort.

Sincerely,

Curt and Mike

### Pappageorge, Willow

From: WP <<u>willowpappa@gmail.com</u>>
Sent: Saturday, October 23, 2021 5:54 PM
To: Public Comment <<u>publiccomment@CityofWestminster.us</u>>; Seitz, Anita
<<u>aseitz@CityofWestminster.us</u>>; Demott, David <<u>ddemott@CityofWestminster.us</u>>; Seymour,
Rich <<u>rseymour@CityofWestminster.us</u>>; Skulley, Kathryn <<u>kskulley@cityofWestminster.us</u>>;
Smith, Lindsey <<u>llsmith@CityofWestminster.us</u>>; Voelz, Jon <<u>jvoelz@CityofWestminster.us</u>>;
Subject: [EXTERNAL] 2040 Comprehensive Plan Concerns

CAUTION: This email originated from outside of the organization. Do not click links or open attachments unless you recognize the sender and know the content is safe.

Dear City Councilmembers,

I'm writing today to ask that you DO NOT adopt the 2040 Comprehensive Plan as it stands. This plan states that it is community driven, but it has obviously been written for developers and not residents. I am a resident and not a developer so this plan is difficult to understand. What I do understand is that it is pushing more of the same, which is build build build and dense dense dense. I believe the actual community clearly desires our suburb to remain suburban, and what we crave most is more open space, more parks, more nature, and better ways to access all of the above. We also want forward-thinking for solutions for sustainability and water issues. I didn't read anything exciting or innovative or even anything new at all in this plan. I think this plan was developed under the "old quard" to protect the status quo and that is very unfortunate. We have very little undeveloped space left in our beautiful community and this is a special opportunity to really make Westminster the shining jewel of a community that it could become, but this plan destroys any hope of that. The world has been given the chance to see itself more clearly over the past few years and none of the lessons we've learned are included in this plan. This plan is just not right for the time we now find ourselves in and it would be shameful to adopt what is clearly now wrong, just because it is the easy and expected thing to do. I urge you to have the courage to be truthful and say that we need to re-work this plan in order to do what is right for Westminster. We deserve more forward-thinking, innovation, and protection for our community. Please do not ruin the future of our wonderful community by adopting this plan.

Additionally, I am asking you to tell me how adoption of Comprehensive Plans does not effectively rezone without proper public notice. I've been told by city staff in the Planning department repeatedly that zoning does not really matter because the Comprehensive Plan takes precedence. I still find that answer unsatisfactory. When I was deciding if I would purchase a home in Westminster in 2015, I looked at the zoning map to inform my decision. As a reasonably intelligent person, with reasonable knowledge about how local government works, I looked at the zoning map on the City's website and believed that information to be true and correct. After purchasing my home, I've come to learn that the zoning map is basically meaningless because the Comprehensive Plan takes precedence. I ask again (for what feels like the hundredth time)... first, how is a regular person with reasonable knowledge supposed to know that the zoning map is meaningless? And second, how do all of the changes made to zoning in the Comprehensive Plan meet the requirements for public notices and hearings that rezonings, justly, require?

I am unable to attend the October 25, 2021 City Council meeting so please enter this letter into the official record. I would also like answers to my questions. Thank you.

Sincerely, Willow Pappageorge 323.385.2830 willowpappa@gmail.com

From: Spurgin, Andrew
Sent: Tuesday, September 14, 2021 3:57 PM
To: Caldwell, Patrick <PCaldwel@CityofWestminster.us>; WP <willowpappa@gmail.com>
Subject: RE: [EXTERNAL] Quick question

Willow good afternoon nice to meet you. I think the intent of this statement is that Oread's applications are currently under review with the existing 2013 Comprehensive Plan. To make a land use change through the proposed new 2040 Comprehensive Plan on the parcels subject to

the Upland's applications will not stop or change the applicability of the existing Comprehensive Plan to govern these applications.

Andrew Spurgin, AICP | Principal Planner City of Westminster Community Development

From: Caldwell, Patrick
Sent: Tuesday, September 14, 2021 3:54 PM
To: WP <<u>willowpappa@gmail.com</u>>
Cc: Spurgin, Andrew <<u>aspurgin@CityofWestminster.us</u>>
Subject: RE: [EXTERNAL] Quick question

Hi Willow,

I have forwarded your question to the author of the note. Andrew Spurgin, Principal Planner, is copied on this email.

Patrick Caldwell, AICP

From: WP <<u>willowpappa@gmail.com</u>> Sent: Tuesday, September 14, 2021 3:40 PM To: Caldwell, Patrick <<u>PCaldwel@CityofWestminster.us</u>> Subject: [EXTERNAL] Quick question

CAUTION: This email originated from outside of the organization. Do not click links or open attachments unless you recognize the sender and know the content is safe.

Hi Patrick,

Will you please explain what the following highlighted section from tonight's package means? What does the word "Including" refer to?

Previously filed development applications are processed and considered under the existing adopted Comprehensive Plan. Previously filed development applications include those filed by Oread Capital and Development for the proposed Uplands development. Including a land use change in the proposed 2040 Comprehensive Plan for a site under consideration with an existing development application will not change the land use allowances since the existing adopted Comprehensive Plan is the governing document.

Thank you, Willow Pappageorge

### Ragonetti, Thomas

From: Crocker, Correen R. <ccrocker@ottenjohnson.com>
Sent: Monday, August 23, 2021 11:59 AM
To: Westminster Forward <westminsterforward@CityofWestminster.us>
Cc: 'blake@carlsonld.com' <blake@carlsonld.com>; Ragonetti, Thomas J.<<tjr@ottenjohnson.com>; Haggarty, Alexandra A. <ahaggarty@ottenjohnson.com>
Subject: [EXTERNAL] Flatirons Academy - Comprehensive Plan Update

On behalf of Tom Ragonetti, please see the attached. Thank you.

## OTTENJOHNSON ROBINSON NEFF + RAGONETTI»

August 23, 2021

THOMAS J. RAGONETTI 303 575 7509 TJR@OTTENJOHNSON.COM

### VIA E-MAIL AND HAND DELIVERY - WESTMINSTERFORWARD@CITYOFWESTMINSTER.US

Westminster City Council c/o City Manager's Office 4800 West 92<sup>nd</sup> Avenue Westminster, CO 80031

Re: Comprehensive Plan Update

Dear Council Members:

Our firm represents Flatirons Academy, a non-profit K-12 Christian school located at 1200 North Zuni Street. We understand that the City of Westminster (the "<u>City</u>") may be considering amending the Comprehensive Plan (the "<u>Plan</u>") land use designation of certain property owned by Flatirons Academy, and we write this letter to voice our opposition to such an amendment.

For nearly 11 years, Flatirons Academy has provided not only an important educational option for families in Westminster, but also stable and meaningful employment for teachers, coaches, counselors, office professionals, and staff. These employees are highly-skilled, valuable community members. Flatirons Academy has consistently grown, and for years has planned a campus expansion on property located adjacent to the northeast side of the school building (the "<u>Property</u>"), as depicted on the Subdivision Final Plat attached hereto as **Exhibit A**. This expansion will provide much-needed facilities that are valuable to the entire community, including baseball fields. Flatirons Academy is currently in the process of obtaining City approval of this project.

Under Section 11-3-2 (C)(1) of the Westminster Municipal Code, a property cannot be developed in a way inconsistent with its land use designation under the Plan. The Property is designated by the current Plan for "Office/R&D Low Intensity" use. Per a summary prepared following a January 22, 2020 meeting with Flatirons Academy, attached hereto as **Exhibit B**, City staff confirmed that the "Office R&D Low" designation "allows public/quasi public [sic] land uses including assemblies and private schools." The summary further clarified, "[n]o Comprehensive Plan amendment is required to consider the expansion of the existing school campus onto the adjacent property." Flatirons Academy understood this to allow its planned expansion on the Property under the existing Plan designation; please let us know if we misunderstood your position on what the Plan currently allows.

Flatirons Academy has moved forward with necessary approvals, including those for a Preliminary Development Plan and Official Development Plan, in reliance on the above understanding. A change to the Property's land use designation under the Plan risks thwarting this important expansion. What's more, an amendment would fail to guarantee the City any specific land use outcomes, as merely designating a property for a specific use will not necessarily draw that use. Developers often strategize and make decisions based

2161453,4

Westminster City Council August 23, 2021 Page 2

more on market and geographic conditions than on entitlements. For example, a city may amend an area's comprehensive plan designation or zoning to allow only retail uses, but if that area is not near a certain number of residences, no developer will buy the area to build a shopping mall. Here, any change to the designation of the Property under the Plan could result only in an educator and employer being unable to better serve its community.

We respectfully ask that the City retain the Property's "Office R&D Low" land use designation under the Plan, unless it amends the designation to another district that fully accommodates the existing school and planned athletic fields. Please do not hesitate to contact me with any questions or concerns.

Very truly yours,

Im

Thomas J. Ragonetti For the Firm

TJR/aah

cc: Blake Carlson (blake@carlsonld.com)

### EXHIBIT A

Subdivision Final Plat


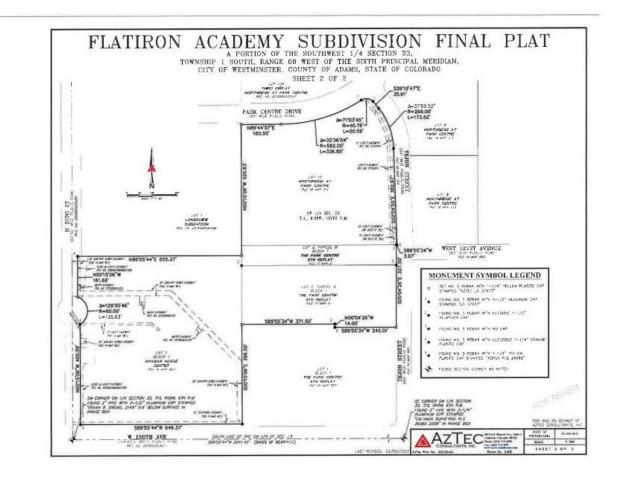


Exhibit A Page 1



### EXHIBIT B

### **Post-Meeting Summary**



### Pre Application Summary

Project Name:	PRE20-0001	_
Date:	Wednesday, January 22, 2020	_
Time of Meeting:	9:30am - 11:00am	
Location of Meeting:	CD Conference Room C	

Project Planner:	Stephanie Ashmann
Staff Attendees:	John McConnell, Principal Planner (imcconne@cityofwestminster.us) Stephanie Ashmann, Planner (sashmann@cityofwestminster.us) Mikele Wright, Senior Engineer (mwright@cityofwestminster.us) Alex Gan, Engineer (agan@cityofwestminster.us) Drew Beckwith, Project Specialist (dbeckwit@cityofwestminster.us) Heath Klein, Senior Traffic Engineer (hklein@cityofwestminster.us); Kristina Evanoff, Transportation/Mobility Planner (kevanoff@cityofwestminster.us) Nathan Enck, Senior Engineer (nenck@cityofwestminster.us) Scott Wimmer, Fire Lieutenant; Fire Plans Examiner (swimmer@cityofwestminster.us)

Development Team Primary Contact:	Blake Carlson, Flatirons Academy School Principal
Development Team	Mitch Doughty, Property Owner
Attendees:	Chris March, Pianner/Landscape Architect Tess Hogan, Civil

### Dear Development Team:

It was a pleasure meeting with you. Thank you for introducing your project to our staff and allowing us to provide you with feedback prior to the submittal of your development application. Below, you will find important information, comments, and suggestions intended to help guide your project through the review process. <u>The information contained in this document is intended to supplement the comments embedded in your submittal documents by our Review Team (please see redlines.</u>) This information is intended to summarize your Pre-Application Meeting and in some cases, provide additional detail to items discussed in the meeting. Please don't hesitate to contact your Project Planner if you have any additional questions or concerns.

Below is an outline of the process and position the City will be taking on your application:

### 1. Comprehensive Plan Designation:

- The properties identified for the ballfields and parking lot expansion (Lots 10 and 2, Parcels A & B) are designated "Office R&D Low" within the Comprehensive Plan. The Office/R&D Low land use category allows public/quasipublic land uses including assemblies and private schools. No Comprehensive Plan amendment is required to consider the expansion of the existing school campus onto the adjacent property.
- City Staff is NOT in support of any proposed Comprehensive Plan amendments to the property.

2. Preliminary Development Plan Amendment (PDP):

- The properties identified within your site plan exist within three different PDPs
  - 1. Registry (Arabian Horse Center) 2011 (Lot 1)
  - 2. Park Centre 1982 (Lot 2, Parcels A & B)
  - 3. Northridge at Park Centre 2000 (Lot 10)
- The application would require an amendment to the PDP for "The Registry" to include Lots 10 and 2, Parcels A & B to add "Private school accessory uses to include parking, landscape, detention, ball fields and ancillary structures" as an allowed land use to facilitate an expansion. Lot 2, Parcels A & B are identified within the existing PDP for Park Center as "Industrial" and Lot 10 is identified within Northridge at Park Centre PDP part of a "full service office/business park". The amendment to the PDP and the Official Development Plan would require a public hearing and City Council action.
- City Staff is NOT in support of said PDP amendment. The Office/R&D Low land use designation was intended for campus-like development with office, research and development facilities, medical facilities and supportive uses. The greater Park Center development was intended to be a key employment center for the City of Westminster. The expansion of the school campus into this area conflicts with the intent and vision of the Office/R&D land use designation and impedes the City's ability to expand employment uses in this area.

The City's position on your application does not preclude you from making a formal submittal and going through the public hearing process. However, please keep in mind that you do not have Staff support and the agenda memo to City Council will represent Staff's position.

Please note that Pre-Application reviews automatically expire 6 months after the date of the Pre-Application Meeting if the applicant has failed to submit a completed Preliminary Development Plan or Official Development Plan application or completed amendments thereto.

Review Timing:	Follows review time identified within the Development Review Guide
Review Type:	ODP Amendment and PDP Amendment
Public Hearing Required:	Yes, adding a land use to a PDP requires a public hearing. ODP over 10 acres also requires public hearing with both Planning Commission and City Council.
Neighborhood Informational Mailer Reguired:	Yes
Planning Review Fees:	ODP - 1st Submittal - \$400.00 x sq rt of acres PDP - 1st Submittal - \$350.00 x sq rt of acres Public Hearing Fee = \$350 per hearing
Public Land Dedication Required:	No - Not required
School Fees Required:	No - not required
Public Art Required:	Yes - Cash-in-lieu of art and in-lieu of an improved site will be accepted. See RCDG IV(E)(2)(c)
Park Fee Required:	No - not required

### Planning & Landscape Review & Comment: Stephanie Ashmann

### General Site Information

Comprehensive Plan Designation:	Public/Quasi Public
Zoning:	PUD - Planned Unit Development
Subdivision Name:	The Registry
Proposed Amendment Number:	31 Amended PDP "The Registry" & 5th Amended ODP "The Arabian Horse Center"
Urban Benewal Area:	No - site not located in urban renewal district.

Landscape and Private	Yes, LPIA is required. See Section XV of the WMC - Landscape Regulations and Section
Improvements Agreement	11-6-4 (A) WMC.
Reguired:	

### Engineering Review & Comment: Nathan Enck, Senior Engineer

Recoveries Required:	No - Recovery fees are not required at this time.
Undergrounding Required:	No - Undergrounding of utilities will not be required
Public Improvements Agreement Required:	Yes - Public improvements will be required. See Section 11-6-4 WMC.
	Required prior to the approval of a Final Plat or issuance of a Building Permit for the construction of public and private improvements associated with the development.
Surety Required:	Yes - Surety will be required as part of this project. See Section 11-6-4 WMC.
Detention Required:	Yes, Per The City of Westminster Storm Drainage Design and Technical Criteria Manual, all new and redevelopment sites are required to provide on-site detention and water quality or via a regional detention pond. A portion of this site is served by a regional detention pond, it will be necessary to show that the existing pond is sufficient to meet the water quality and detention needs associated with the proposed improvements. The remainder of the site's runoff is routed to en-site detention ponds, similarly it would be necessary to show that these facilities can accommodate the runoff.

### Public Works Review & Comment: Drew Beckwith & Ryan Decker

Separate Irrigation Tap Required:	Yes - seperate irrigation tap will be required.
Reclaimed Waterline Required?	Yes - Connection to reclaimed water will be required.
Was sufficient information provided to calculate water tap fees?	No - Please provide more information on fixtures.

### OTHER RESOURCES: (Links from the City's Website)

Develop in Westminster Webpage

Development Review Resources

Landscape Regulations

Water and Sewer Tap Fee Changes

Neighborhood Meeting and Mailer Information

Example of Neighborhood Mailer for an Application Under Review

2161453.4

Exhibit B Page 4

**Correen R. Crocker** Legal Assistant

Otten Johnson Robinson Neff + Ragonetti PC Suite 1600 | 950 17<sup>th</sup> Street | Denver, Colorado 80202 DIRECT 303.575.7541 | MAIN 303.825.8400 | FAX 303.825.6525 ccrocker@ottenjohnson.com | vCard

### Ray, Karen

From: Karen Ray <2karenray@gmail.com>
Sent: Tuesday, November 2, 2021 7:20 AM
To: Spurgin, Andrew <aspurgin@CityofWestminster.us>
Cc: McConnell, John <jmcconne@CityofWestminster.us>; Caldwell, Patrick
<PCaldwel@CityofWestminster.us>
Subject: [EXTERNAL] Note on the Comp Plan Discussion and Uplands Proposal

Hi Andrew;

I have hesitated writing this note for the last couple weeks, but now that the Planning Commission is scheduled to vote on the Uplands proposal I feel like I want to make a brief point about the debate at the City Council meeting on "Westminster Heights" in the 2040 Comp Plan proposal.

During the discussion, you made the point that some of the comments came from Shaw Heights residents and they live in unincorporated Adams County. I felt that those remarks were directed to me in particular.

First of all, I live 23 feet from the Westminster boundary. My next-door neighbor's property is actually split between AdCo and the city boundary line. In addition, I work full time at 1100 W. 116th Ave, at the corporate headquarters of a large Westminster-based company. Both my personal life and work-life are here in Westminster.

As you probably know, Shaw Heights is divided between the City and unincorporated Adams County. While I don't know the historical reasons for this division, the fact is residents, whether in AdCO or inside the city boundaries, take most services and do their personal business inside the city limits. We are all affected directly by decisions made by the city.

While you made the remarks directed to the resident's comments, you made no mention of the long commentary from the developer out of Colorado Springs who spoke in favor of the Flexbuilding type that was in the plan.

I hope that during the upcoming Planning Commission and City Council debate on Uplands, we can stick to the debate about the best way to move our community forward.

Feel free to add this to the public record.

Regards,

Karen Ray

From: Karen Ray <<u>2karenray@gmail.com</u>> Sent: Monday, October 11, 2021 8:40 AM To: Public Comment <<u>publiccomment@CityofWestminster.us</u>> Cc: City Clerk <<u>CityClerk@CityofWestminster.us</u>> Subject: [EXTERNAL] City Council Hearing on Comprehensive Plan 10-11-2021 - Public Comment

Karen Ray, 4060 Shaw Blvd., Westminster 80031

To: City Council 10-11-2021

### Re: Comprehensive Plan 2040

I have read through the Comprehensive Plan 2040 provided to council tonight and find flaw in the conclusions being made.

With only 1,100 acres of lands left in this city which have not been built out, this Comprehensive Plan is missing the opportunity to serve the community.

- It misses an opportunity to provide equal access to Open Space and Parks to underserved communities.
- It continues on a course of undermining the purpose of City Code 11.6.8 -- by not mandating the requirement of Public Land Dedication on new development be enforced.
- It <u>reinforces what has been de-facto **redlining** in the city -- underserving the most vulnerable populations-- denying them equal access to healthy open space.</u>
- The Plan continues on a course of adding more urban heat islands in an era where climate change is affecting the quality of life -- and where what we do today impacts future generations.
- The Comp Plan comes before the Water Supply Plan has been vetted and adopted. The Water Supply Plan says Climate Change is not a factor in the city long range view, contradicting what science says. How is it possible that Westminster is an exception to Climate change?

# Study after study proves, the less affluent the population the more impacted by climate change.

A new EPA analysis, released September 2, shows that the most severe harms from climate change fall disproportionately upon underserved communities.

It is a Public Health Crisis.

There is only one sentence in the entire document the recognizes the growing Latino community, and no mention of the African American, Asian American and Pacific Islander, or indigenous populations.

There is <u>nowhere</u> in this Comp Plan that concretely addresses the unequal access to open space and parks, in particular, in the older south part of the city. The South part Westminster is where there is the highest number of people of color, the area of the city with the lowest median income, and where the highest percentage of the city's senior population lives. Yet, this area has the lowest percentage of parks. For example, In the city boundaries of Shaw Hts. only 27% OF CHILDREN ARE within a 10-minute walk of a park.

In the new transition area called "Westminster Heights" the plan even uses a schematic from the Uplands developer and their city-submitted proposal, to depict the concept of the large farm parcel at 84<sup>th</sup> and Federal (pg. 43), ignoring the pleas from the surrounding community on what should be done with the land to serve the community.

On page 42 of the Comp Plan, is the description for buildout of "Westminster Heights". It is centered by the centennial farm today that sits at the apex of the city.

Here there is an opportunity to preserve for the community and for future generations, a PUBLIC open space.

Instead, the plan starts with business, not the community. It continues the decades of ignoring and redlining the south end of the city.

"The Westminster Heights area is envisioned to locate residential densities along the east side of Federal Boulevard to help support transit lines and employment development at the St. Anthony campus."

It is over a 2 mile walk to the B-line and over 3 miles to the Park and Ride from this area and there is only one bus that runs along Federal. This is not a transit-oriented area.

The area to the east of the farm is blighted with derelict commercial space and the neglected old St. Anthony hospital.

While there is a statement about something called an "agri-hood", it completely <u>misses</u> what could-- and must happen to this land-- if there is truly the will to put community before private business interests.

Over this past year Westminster has been recognized as having the third highest numbers of apartments built outside of Denver. Is this really the vision the city wants?

I ask the City Council to not approve this plan as it stands. Return this to staff.

A study and **concrete proposals** on how to address the inequity in Open Space access needs to be presented with serving the community as the starting point.

The Water Supply Plan must be vetted before the Comprehensive Plan.

I believe this Comp Plan *fails* the test of the city adopted city vision statement:

# We are a thriving community of safe neighborhoods and beautiful open space that is sustainable and inclusive.

It does not achieve the goals of :

### Thriving City, Healthy Places, Great Neighborhoods, Managed Growth.

Attached: EPA September 2, 2021

EPA Report Shows Disproportionate Impacts of Climate Change on Socially Vulnerable Populations in the United States | US EPA

### Schroeder, Lori

From: Lori Schroeder <lorischroeder80@gmail.com>
Sent: Saturday, September 4, 2021 1:34 PM
To: Westminster Forward <westminsterforward@CityofWestminster.us>
Subject: [EXTERNAL] Comprehensive Plan 2040

First I have to ask, what good is a "Comprehensive Plan" when it gets updated every 5 years to accommodate developers and not the residents that live here?

I am not opposed to development in general, I AM opposed to Oread/Uplands development. If a developer, any developer, REALLY cared what the housing needs are in this area, they would be building single family starter homes that match the neighborhood that is already here and established. Smaller ranch homes.

If a city wants to developed then they need to be able to pay for the infrastructure of said development, or make the developer pay for it as a cost of doing business, not a cost to pass on to a home buyer, that can last forever.

They would be TRULY affordable, not "attainable" as they call them. Seriously, how can you buy into "this is what the city wants" when not a single one of them lives IN THIS CITY, let alone this neighborhood.

All the high density apartments do nothing to strengthen our community. They are stop over neighbors that will not invest in the community they live in, as renters.

I believe there are more pressing matters that this city should be addressing.

WESTMINSTER PUBLIC SCHOOLS

Have any of you seen what the HOA, and/or special tax district, has let happen to the area around the Connections development?? ALL of the grass along 88th is dead. I'm sure the folks that live in that row of houses are not happy with the extra money they are paying a made up "tax district" for dead grass out their doors.

We've had young families move into our neighborhood of Shaw Heights leave as soon as their kids became of school age so as to not put them in WPS.

Building high density neighborhoods does nothing for the city as they don't spend here. Where are they supposed to spend it? The "new downtown" which is only full off more apartments and office buildings?

The overall development of every inch of open space in Westminster needs to hit the brakes. You can build as many new water treatment plants you want to, it doesn't mean we'll have the water available to treat.

Our little sleeper community has become #DENSEMINSTER.

Lori Schroeder

8712 Quigley St

303-429-8366

### SeeWalker, Danielle

From: Danielle SeeWalker <<u>danielleseewalker@gmail.com</u>>
Sent: Sunday, October 24, 2021 10:11 AM
To: Public Comment <<u>publiccomment@CityofWestminster.us</u>>; Seitz, Anita
<<u>aseitz@CityofWestminster.us</u>>; Demott, David <<u>ddemott@CityofWestminster.us</u>>; Seymour,
Rich <<u>rseymour@CityofWestminster.us</u>>; Skulley, Kathryn <<u>kskulley@cityofwestminster.us</u>>;

Smith, Lindsey <<u>IIsmith@CityofWestminster.us</u>>; Voelz, Jon <<u>ivoelz@CityofWestminster.us</u>>; **Subject:** [EXTERNAL] Comprehensive Plan Comments - October 25 2021

Dear and City Council of the City of Westminster,

I am writing this letter because I have been a part of the community at the Westminster Station Area since the 2020 mural festival, *Babe Walls*, in which I was a participating artist. The experience was more than an art festival - I was able to engage and interact with community members that lived in the neighborhood and that meant a lot to me. The area is primarily working minority families and as a minority, working woman myself, this project especially hit home for me. I'll never forget a young woman that came up to me almost in tears stating she could not believe the beauty of art that was being installed in her neighborhood. She described to me that she walks through the neighborhood daily to/from the train and some days she felt extremely unsafe. She said by simply installing these mural pieces, it made her feel safe and proud to live in this neighborhood. Let me say it again: **public art made her feel safe**.

I received recently news that the planners have decided to zone the Junkyard (7071 Lowell Blvd) and Stoneyard (6921 Lowell Blvd) in ways that make it unappealing to most developers. The recommendation for these sites are continued commercial use and not matching the mixeduse vision for the area as the TOD station becomes more activated. Thus, the area would remain blighted as everywhere around it grows. This area abuts the creek, is walking distance from Westminster station, and is surrounded by the Nature Play Park and Little Dry Creek Dog park. There is potential for community activation and housing that fits diverse needs in this area that does not currently exist. This area is the most blighted area in the station area, if not the city.

It makes no sense to not make this place safe and inspiring. The area beckons for life. Now it is crime-ridden.

I sincerely urge you, as Council, to make a choice for life in this area. To make the Station all that it can be. This is more than just a land use matter. This is our community.

### Danielle SeeWalker

ARTIST | WRITER | CURATOR

(303) 928-0088

### Sieber, Lucy

From:	LUCY
To:	Public Comment
Subject:	[EXTERNAL] Fwd: 2040 comprehensive Land use plan
Date:	Monday, October 25, 2021 9:18:55 AM

CAUTION: This email originated from outside of the organization. Do not click links or open attachments unless you recognize the sender and know the content is safe.

Sent from my iPhone

Begin forwarded message:

From: Lucy <edandlucy@thesiebers.com> Date: October 24, 2021 at 5:44:47 PM MDT To: Lucy Sieber <edandlucy@thesiebers.com> Subject: Fwd: 2040 comprehensive Land use plan

Sent from my iPhone

Subject: 2040 comprehensive Land use plan

Lucy Sieber 5408 West 100th Court Westminster 80020

I realize that city personnel have spent hundreds if not thousands of hours

developing the "what" of the comp plan under review. However, I have some questions as to why certain elements are included or excluded.

WATER. Why does the city believe that "if "we conserve this limited resource we can add thousands of additional residents. One cannot "if "one's way out of a mega drought.

> I came across an interesting article in The Western Planner Journal (May 8, 2020) by Andrew Spurgin. You may know him. The article is in entitled "Integrating Water and Land-use Planning in Colorado". Mr. Spurgin states that "the city (Westminster) has seen new patterns of development in contrast to the traditional style single family development... Although compact development results in less outdoor usage, indoor usage may increase when calculated on a per acre basis. " Really?

> WATER SUPPLY PLAN. The study states that "climate change is not a major driver of the ultimate water needs." Why is No evidence given to support this statement?It exhibits quite a cavalier attitude.

> WESTMINSTER HIGHLANDS. Why add 6000 to 7000 more residents when our current infrastructure is burdened? You are adding a city the size of Gunnison Colorado into our midst.

> Additionally, this parcel has a majestic view corridor, which can never be replaced.

Why should this land be developed? Forget the slogan "development pays its own way ". We all know that isn't true. We do know that a development of this magnitude, will negatively impact the surrounding neighborhood.

I received an email marketing piece from the wanna be developer of this property. It claims that if built out, it would add tens of millions of dollars in infrastructure to this area. Oh really? If this developer has its way it will implement several metro tax districts. The homeowners will be burdened by extra layers of tax and will have no voice in the matter.

OPEN SPACE. So where in the city planning guide book does it state that every inch of available space must be built upon? Why? Our city code allows for 12 acres of open space per 1000 residents. (It's 20 acres per thousand In Broomfield.)

Why has this become a negotiating tool for developers? And if they pay cash in lieu of public land dedication

can the city provide tangible evidence of where this money is going?

> In the frequently asked question section, public land dedication has been modified to include such municipal additions as fire stations, libraries and utilities. Why?This most certainly defeats the intention of the article in the current city code.

Remember this?

On October 16, 2019 the Westminster Window published the top three priorities of then city council candidates.

 Handle growth to minimize negative impacts to residents

 Sustainability, controlled and quality growth and transportation

 Approved development in a responsible way so that unchecked growth doesn't fall on the pockets of residents. Water rate increases being one. If a city counselor made the statement, I believe they should ask them selves why they haven't followed their public sentiment.

That being said, please remember that the verbiage "urban corridor" was deleted from the city's vision statement based on feedback from the the 2020 community survey. Why do I see more of the "urban wanna be "landscape?

Finally, why is the city Council voting on this plan? Next week, there may be some new faces on this council. Not wishing anyone ill will, but a fresh and synergistic viewpoint is needed. Why not?

#### Sent from my iPhone

From: Lucy <<u>edandlucy@thesiebers.com</u>>

Sent: Monday, September 13, 2021 9:38 PM

To: PCPubComm < PCPubComm@CityofWestminster.us>

Subject: [EXTERNAL] Comprehensive land use plan

Lucy Sieber

5408 West 100th Court

Westminster 80020

I have reviewed the Westminster comprehensive land-use plan for 2040. In my opinion it fails to support the city's vision statement. Over the past years, the city has engaged in an era of hyper urbanization. Our citizens reacted to this by way of the Community Survey of 2020. Consequently, the Urban Corridor label was dropped.

My objections to the Comprehensive Land-use Plan 2040 are as follows

Westminster Highlands. If build out is as projected, 6 to 7000 residents will be occupying that plot of land. We will be dropping a city the size of Gunnison Colorado in our midst. Currently, the city is struggling to provide for the infrastructure needs for our citizens.

South Westminster. There is a paucity of parks/open space in the southern part of our city. One case in point is Oakwood Park. I've seen dog runs more spacious and welcoming.

Water supply plan. The study states that "climate change is not a major driver of the ultimate water needs." No evidence is given to support the statement. It exhibits quite a cavalier attitude.

Office parks. Given that we are living in a post pandemic world, how can one justify additional office space? Right now thousands of square feet of corporate space is standing vacant.

Public land dedication. In the frequently asked question section, public land dedication has been modified to include such municipal additions as fire stations libraries and utilities. This most certainly defeats the intention of the article in the current city code.

I addressed this issue in an email to the city this past June. I was told that the city did not offer exceptions but rather alternatives. Alternatives are gluten-free items on the menu. I believe developers view these as "Givens". The rapid growth has been incentivized.

In summary, I believe that the current draft of this plan will not alleviate Westminster citizens' displeasure regarding their city leadership. Please give this plan a critical eye and restore citizens' faith in good governance.

# Sullivan, Kristin

From: Kristin A. Sullivan <ksullivan@fostergraham.com>
Sent: Monday, May 31, 2021 8:16 AM
To: Spurgin, Andrew <aspurgin@CityofWestminster.us>
Subject: [EXTERNAL] Comments on Draft Comprehensive Plan

Hi Andrew,

Our firm represents several property owners with an interest in the update to the City's comprehensive plan. I recently met with Jenni Grafton to discuss the integration of the housing and land use policy goals. Please see the attached comment letter on this topic as it relates to the draft plan.

Is it possible to schedule a short meeting with you for a time in early June to discuss this a bit further?

Thank you for all the work and effort put into the draft.

Sincerely,

# Kristin Sullivan

Senior Advisor, Land Use and Infrastructure



360 South Garfield Street 6<sup>th</sup> Floor Denver, CO 80209 T 303-333-9810 F 303-333-9786

DENVER – BOULDER fostergraham.com

May 18, 2021

Andrew Spurgin, AICP Principal Planner City of Westminster 4800 W. 92<sup>nd</sup> Ave. Westminster, CO 80031

#### Re: Draft 2040 Westminster Forward Comprehensive Plan

Dear Mr. Spurgin:

Thank you for the opportunity to comment on the draft 2040 Westminster Forward Comprehensive Plan ("Draft Plan"). We commend the City for taking this important step to update the Plan to respond to changing conditions, shifting demand for certain land uses, updated demographic projections, and growth that has occurred since the last update to the Plan in 2013. Our firm represents several property owners within areas covered by the Draft Plan and we appreciate the opportunity to make comments at this stage of the plan development process.

The Draft Plan establishes land use character types, each with density and intensity expectations. The Draft Plan describes these as "tools to define the City's vision and intent for development citywide." Further, development of property within the City requires an approved Planned Unit Development ("PUD"), which must be consistent with the property's land use designation within the comprehensive plan. For these reasons, our analysis of the Draft Plan is focused closely on the land use character types and the ways in which these have changed from the 2013 Comprehensive Plan ("2013 Plan").

The 2013 Plan establishes seven straight residential land use categories and three mixed-use categories that include residential uses. This created an overly specific structure for guiding residential land uses. With so many precisely defined residential land use categories, the 2013 Plan lacked a bit of flexibility and was not well suited to address issues such as the surrounding context the neighborhood and adjacent land uses, the physical characteristics of a property, and other relevant constraints and opportunities that influence site design and density for a development.

The Draft Plan reduces the number of straight residential character types from seven to five, and there is a greater degree of flexibility within the five character types. The Draft Plan states that the purpose of the Residential Medium Density Character Type is to accommodate a mix of housing types from single family residences (attached and detached) and duplexes to townhomes to support missing middle housing choices. The table below is included in the draft plan.

Land Use	Requirement	
Primary Uses	Single Family Detached; Single Family Attached; Paired Homes; Duplexes; Patio Homes; Townhomes	
Secondary Uses	Non-commercial Recreational Uses; Child Care Facilities; Congregate Care Facilities	
Development Characteristics	Requirement	
Form and Guidelines	Buildings 1 to 2 stories (not including basements), but allowed up to 3 stories where the context is supportive;	
	Setbacks sufficient for a degree of private open space on each lot, or aggregated into a neighborhood scale park;	
	Interconnected street system	
Density	Typically up to 8 du/acre; allowed up to 12 du/acre where authorized by City Council through a development plan in consideration of prevailing densities, adjacency to employment centers and/or adjacency to rail or express bus service.	

In the Draft Plan, the density anticipated for Residential Medium Density character type is described as "typically up to 8 dwelling units per acre; allowed up to 12 dwelling units per acre where authorized by City Council through a development plan in consideration of prevailing densities, adjacency to employment centers and/or adjacency to rail or express bus service." The table above does not establish objective guidelines to guide the City Council's decision on an increase in density from 8 dwelling units to 12 dwelling units. As written, this language will be interpreted in different ways by various readers, likely creating conflict and controversy in future land use applications that will come to City Council for a decision. Predictability is incredibly important for all stakeholders involved in a development project, including the property owner, City Council, and members of the public. We recommend a change to this chart to simply allow up to 12 dwelling units per acre within this character type. This change would create more certainty and clarity for all parties while also supporting the development of a broader range of housing choices for residents of the City.

Creating more predictability within this character type is important to support the City's housing policy goals described in the Draft Plan within Chapter 7: Housing and Neighborhoods. The Draft Plan includes Section 7.2, Housing Diversity, which focuses on the need to diversify the City's housing stock. This section explains that "having a variety of architectural styles and housing typologies within a neighborhood provides interest to the built environment and the opportunity for different generations to live in close proximity to one another. Providing housing choices also allows people to stay in the same neighborhood as their housing needs change throughout their life."

This section includes the following goals:

Goal HN-3 Provide opportunities for a range of housing types and affordability to accommodate all incomes, lifestyles, and age groups within the city.

3.1 Continue to provide a variety of both urban and suburban neighborhood types with a diversity of housing choices.

3.2 Blend "missing middle" housing types within other types of development to ensure neighborhoods that are resilient over time to demographic changes.

Goal HN-4 Continue Westminster's tradition as a caring community by ensuring housing options for seniors and residents with special needs.

4.2 Expand housing options for the aging population with a spectrum of types including options to facilitate aging in place such as ADUs and intergenerational housing products for downsizing households.

This change to the Residential Medium Density Character Type will support these goals by encouraging the development of additional housing options for residents of the City to continue to meet the needs of the community. Our proposed change to the Residential Medium Density Character Type will make the Draft Plan more cohesive, with a greater degree of alignment between the land use designations and the housing policy goals.

We appreciate the tremendous level of work and collaboration that has gone into the Draft Plan. Thank you again for the opportunity to provide comments.

Best personal regards,

FOSTER GRAHAM MILSTEIN & CALISHER, LLP

Kristin Sullivan

Kristin Sullivan Senior Advisor, Land Use & Infrastructure

# Thornton, City of

From: Glenda Lainis <Glenda.Lainis@thorntonco.gov> Sent: Wednesday, May 5, 2021 3:32 PM To: Westminster Forward <westminsterforward@CityofWestminster.us> Subject: Comments on Westminster 2040 Comprehensive Plan

# Hello Andrew,

Thank you for the opportunity to review the Westminster 2040 Comprehensive Plan. We have the following comments:

- 1. The regional map/diagram on page 25 focuses on transportation access and does not show jurisdictional regional context. Additional information would be useful to reference later in the document when there is discussion about intergovernmental agreements, annexation policy and surrounding communities.
- 2. For someone not familiar with the Westminster land use system it is not clear how the Community Places identified in Chapter 2 relates to the direction given in the Land Use and Development Chapter, particularly since they are in different chapters. Possibly a diagram could be included illustrating their relationship and how they work together.
- 3. In some cases it is useful to only allow secondary uses after the primary use has been established in certain land use categories.
- 4. It would be helpful to show street names on the annexation maps in Appendix D

Congratulations on all the hard work involved to produce the Plan especially during challenging COVID times. Please let me know if you have any questions or require further information.

Thank you

Glenda

Glenda Lainis, AICP Policy Planning Manager City of Thornton 303-538-7438

glenda.lainis@thorntonco.gov

<u>Travis, James</u> From: <u>trvsjim@aol.com</u> <<u>trvsjim@aol.com</u>> Sent: Monday, September 13, 2021 6:01 PM To: PCPubComm <<u>PCPubComm@CityofWestminster.us</u>> Subject: [EXTERNAL] e mail testimony to commissioners

Re: Planning Commission Vote on Comprehensive Plan

From: James Travis

3685 W 94th Ave

Westminster CO 80031

Comment: I have been a resident of Westminster for nearly 25 years. I would like to see a continuation of the adopted vision statement of safe neighborhoods and beautiful open space which attracted me and many others to live here and call it home.

Your packet p. 66 and 67 Westminster Heights Transition Area is not in alignment with great neighborhoods and managed growth and I am opposed to including this proposed high density development in the Comprehensive Plan. Although there are many reasons for this opposition from many residents besides me I would like to point out a couple things.

I cannot imagine that managed growth and harmony with existing neighborhoods is possible by the addition of potentially 7,000 people in 5 story buildings. What happens to the dramatic views that you mention in the packet? Is this the same city of Westmister that values open space that is now seeking to destroy it? Can you really have that many people without infrastructure, an approved water plan, schools, public safety and other services needed? It is inevitable that crime would increase--great neighborhoods? healthy places?

Now to address traffic and congestion. Here is a quote from your packet: "Convenient access along Federal Boulevard connects this Transition Area to US 36."

This is not true whatsoever. Traffic is taxed to the limit at the present time as it is not to mention if you were to add 7,000 people?? I want to relate a personal experience:

A few weeks ago, I was coming home around 5 p.m. and took the US 36 exit to Northbound Federal with the intent of turning left to go West on 84th Ave. There are 3 lanes on Federal. In spite of having many blocks to do so, navigating through traffic on Federal was at great peril to me as I was trying to switch lanes safely from the far right to the far left. No one was allowing me to get over to the left lane. It was very congested and although I did finally manage to get over I was quite rattled and stressed at the difficulty.

Please do not give the green light to a City Comp plan that does not fit with the vision of a beautiful city with beautiful neighborhoods!

Thank you.

# Tri-County Health

From: Land Use <LandUse@tchd.org>
Sent: Thursday, May 13, 2021 4:18 PM
To: Spurgin, Andrew <aspurgin@CityofWestminster.us>
Cc: Sheila Lynch <slynch@tchd.org>; Monte Deatrich <mdeatric@tchd.org>; Kate Fury
<kfury@tchd.org>; Caitlin Matthews <cmatthews@tchd.org>; Michael Weakley
<mweakley@tchd.org>; Jennifer Charles <jcharles@tchd.org>
Subject: RE: Reminder - Referral - first draft Westminster 2040 Comprehensive Plan

A comment letter for this project is attached. If you have any questions, please let me know. Thank you for including TCHD in the process!

# Kathy Boyer, REHS

Land Use and Built Environment Specialist

Environmental Health 6162 S. Willow Drive, Suite 100 Greenwood Village, CO 80111 720-200-1575 kboyer@tchd.org | www.tchd.org

She/her/hers



May 13, 2021

Andrew Spurgin City of Westminster Community Development 4800 W 92<sup>nd</sup> Avenue Westminster, CO 80031

RE: Westminster Forward 2040 Comprehensive Plan TCHD Case No. 6887

Dear Mr. Spurgin,

Thank you for the opportunity to review and comment on the Westminster Forward 2040 Comprehensive Plan. Tri-County Health Department (TCHD) staff has reviewed the application for principles of healthy community design. After reviewing the plan, TCHD has the following comments.

#### **Chapter 1, Introduction**

Because chronic diseases related to physical inactivity and obesity now rank among the country's greatest public health risks, TCHD encourages community designs that make it easy for people to include regular physical activity, such as walking and bicycling, in their daily routines. Because research shows that the way we design our communities can encourage regular physical activity, TCHD strongly supports community plans and intentional design practices that incorporate pedestrian and bicycle amenities that support the use of a broader pedestrian and bicycle network. Increasing multi-modal transportation has additional co-benefits including improved air quality, which can reduce contributions to climate change and exposure to pollutants associated with a number of health problems including asthma, lung cancer, and heart disease.

Emerging evidence makes a strong connection between access to parks and open spaces and mental and physical health outcomes. Studies have shown that contact with nature is associated with medical benefits including lower blood pressure and cholesterol levels, more rapid recovery after surgery, and lower self-reported stress. There is strong evidence that proximity of one's residence to a park influences a person's level of physical activity.

TCHD commends The City of Westminster for making Health one of five cross-cutting topics, and integrating it into each chapter.

#### Chapter 2, Community Places

#### Mixed-Use Places

Research indicates that mixed-use zoning can promote physical activity and minimize travel distances by locating residential, commercial, and recreational destinations in

Westminster Forward 2040 Comprehensive Plan May 13, 2021 Page 2 of 5

close proximity, making walking or biking viable modes of transportation. Mixed-use can also improve perceived safety and vitality of an area by increasing the number and activity of people on the street.

Engaging environments can greatly contribute to walkable places. Incorporating smallscale signage, clear frontage windows, outdoor seating, and interactive amenities greatly contributes to a walkable environment. Research has shown that people who use transit regularly gain tremendous health benefits.

TCHD commends the City for prioritizing mixed-use development, particularly near existing and future transit stations.

#### Westminster Heights Transition Area – Agrihood

TCHD commends the City for including the vision for an agrihood within the plans for the Westminster Heights Transition Area. Land for agricultural production can enhance a neighborhood by providing close access to locally produced food, outdoor recreation, and educational experiences, as well as addressing sustainability goals. However, land located in prime areas adjacent to urban and suburban areas can be unaffordable for agricultural producers. To support the development of an agrihood in the Westminster Heights Transition Area, TCHD recommends that the City of Westminster consider cost-sharing or incentive strategies such as urban agriculture incentive zones (UAIZ). For more information about UAIZs and examples from around the United States, visit <a href="https://www.ncsl.org/research/agriculture-and-rural-development/urban-agriculture-state-legislation.aspx">https://www.ncsl.org/research/agriculture-and-rural-development/urban-agriculture-state-legislation.aspx</a> and <a href="https://ucanr.edu/sites/UrbanAg/files/190763.pdf">https://ucanr.edu/sites/UrbanAg/files/190763.pdf</a>.

The City of Westminster may also consider expanding the language of Goal HWS-3.3 to incentivize urban and suburban agricultural production in housing developments, in addition to green space, gardening, and healthy food outlets already referenced in the goal. There are opportunities to learn from existing models throughout the U.S. and in Colorado.

The City of Arvada included community agriculture as a priority in its Comprehensive Plan and included community agriculture as a future park type in its 2016 Parks, Trails and Open Space Master Plan

(<u>https://arvada.org/source/Parks/Arvada%20Master%20Plan.pdf</u>). These efforts include permitting community gardens in all zoning districts and developing a community agriculture master plan to "identify and implement appropriate community agriculture sites and programs" (p. 67).

Westminster Forward 2040 Comprehensive Plan May 13, 2021 Page 3 of 5

#### Chapter 4, Transportation, Mobility, and Connections

#### Air Quality

According to EPA records, the Denver Metro experienced 247 days of poor air quality in 2020. Exposure to air pollution is associated with a number of health problems including asthma, lung cancer, and heart disease. Vulnerable populations, such as children, the elderly, and those with existing cardiovascular or chronic respiratory conditions are especially susceptible. <u>https://www.epa.gov/outdoor-air-quality-data/air-quality-index-report</u>

The state has outlined greenhouse gas reduction goals of 26% by 2025, 50% by 2030, and 90% by 2050 from 2005 levels. The transportation sector is the largest source of greenhouse gas emissions in Colorado, and the largest source within the sector is light duty and passenger vehicles. Reducing vehicle miles travelled through increasing multimodal options and density, reducing trips by encouraging mixed-use zoning, and encouraging the adoption of electric vehicles through installation of electric vehicle charging infrastructure are effective strategies to achieve reductions in greenhouse gas emissions in the transportation sector.

https://drive.google.com/file/d/1jzLvFcrDryhhs9ZkT\_UXkQM\_0LiiYZfg/view

Westminster is located within Jefferson and Adams Counties which are included in the 9-county Denver Metro-North Front Range ozone non-attainment area which is currently classified in serious non-attainment under the 2008 8-hour national ambient air quality standard and will be reclassified in severe non-attainment by 2022. The transportation sector is a large source of ozone precursor emissions. The same strategizes used to reduce greenhouse gas emissions will reduce ozone precursor emissions from the transportation sector. https://raqc.egnyte.com/dl/g2nFZlaoLc/Ozone\_SIP\_Element\_-Adopted\_121820%2BApdx12-C.pdf.

#### Transportation for Food Access

Distance to a full-service grocery store or food pantry, access to a private vehicle or public transit, and limited physical mobility are some of the most common barriers for residents to access nutritious and affordable food. TCHD commends the City of Westminster for highlighting Access-a-Ride as a resource for older adults and people living with disabilities. To better serve all Westminster residents, TCHD recommends that public transit routes and stops to access essential services, including full service grocery stores and food pantries or food banks, should be a priority when planning for transportation infrastructure improvements.

Westminster Forward 2040 Comprehensive Plan May 13, 2021 Page 4 of 5

#### Chapter 5, Health, Wellness, and Community Service

#### Access to Parks

There is strong evidence that proximity of one's residence to a park influences a person's level of physical activity. Research suggests that exercise is more beneficial when it occurs in a natural setting like a park, rather than on an urban street. TCHD supports the plan to prioritize underserved areas, and the goal of the 10-minute, or half-mile walk to a park for residents.

#### Food Access

TCHD commends the City of Westminster for the Sustainability Plan Action to conduct an inventory of food retailers, markets, and food banks. TCHD recommends that the City of Westminster uses this inventory for various purposes, including to identify residential areas underserved by full service grocery retailers, devise strategies to attract and retain food retailers in underserved areas, and/or identify opportunities to link underserved areas to food retailers via regular and reliable public transit service.

#### Chapter 7, Housing and Neighborhoods

#### Housing

Access to safe, attainable housing is directly associated with positive physical and mental health outcomes and underlies one's ability to access jobs, food, medical services, and other essentials that are vital to well-being. Providing permanent supportive housing and a diversity of housing options are integral elements of promoting health in our communities. TCHD commends the County for highlighting Housing Diversity as an area in the Goals and Polices in Chapter 7: Housing and Neighborhoods, which supports opportunities that increase access to diverse and attainable housing despite income, lifestyle, age, and mental and physical abilities, and addresses the "missing middle" situation within the county.

To achieve a spectrum of housing options that meet the needs of the diverse residents of Westminster, it is important that a comprehensive plan encourages many densities of housing including high density multifamily and medium density housing. It is also important to consider how to allow for greater flexibility in single-family neighborhoods to support greater housing diversity. Accessory Dwelling Units are one way to provide affordable housing stock in single-family zone districts. TCHD supports ADU's as one solution to housing attainability.

#### Displacement

Studies have shown that neighborhood revitalization projects can disproportionately impact already marginalized communities specifically communities of color and low-income. Displacement can be a consequence of revitalization without strategic planning and meaningful community engagement and outreach. The Comprehensive Plan includes goals of revitalization and redevelopment of neighborhoods and focus areas.

Westminster Forward 2040 Comprehensive Plan May 13, 2021 Page 5 of 5

Because of this, TCHD strongly recommends that the County encourages positive development practices that place community and people at the center of decision-making and development.

#### **Chapter 8, Utilities and Resources**

#### Conservation

Maintaining sufficient water supplies and the efficient use of existing water supplies are important issues throughout the entire Front Range. Innovative ways to efficiently use existing and limited water supplies is a critical component of healthy communities, maintaining affordable water prices, and furthering recreational opportunities. Tri-County Health Department commends the City of Westminster on its existing programs to help citizens manage their outdoor water use. Tri-County Health department also commends the City of Westminster for updating the landscape ordinance to plan in advance for ongoing drought conditions by including standards for drought tolerant and native landscaping.

#### Graywater

The reuse of graywater from sinks, showers, bathtubs, and laundry machines can be part of an overall water conservation strategy. Department of Public Health and Environment Water Quality Control Commission Regulation No. 86 – Graywater Control Regulation outlines requirements, prohibitions, and standards for graywater use for nondrinking purposes. TCHD encourages the City of Westminster to explore implementing a graywater program in their jurisdiction.

Thank you for allowing TCHD to be a part of the comprehensive plan process. We look forward to continuing to work with the City on implementation. Please feel free to contact me at 720-200-1575 or <a href="mailto:kboyer@tchd.org">kboyer@tchd.org</a> if you have any questions on TCHD's comments.

Sincerely,

&By

Kathy Boyer, REHS Land Use and Built Environment Specialist III

cc: Sheila Lynch, Monte Deatrich, TCHD



Westminster City Council c/o Andrew Spurgin, Principal Planner City of Westminster 4800 W. 92<sup>nd</sup> Ave. Westminster, CO 80031 Via email: <u>aspurgin@cityofwestminster.us</u>

September 30,2021

Dear Mr. Spurgin,

On behalf of Tri-State Generation and Transmission Association, Inc. I want to thank you for your consideration of Tri-State's input regarding the proposed 2040 Westminster Comprehensive Plan. Tri-State appreciates your work to develop the plan. Tri-State supports the plan as proposed, and specifically supports the change in designation for a portion of its property at 1100 W. 116<sup>th</sup> Ave. from Office/R&D to Residential. Tri-State believes the amendment better aligns with surrounding uses and fairly balances types of development, including land preservation.

Tri-State looks forward to the completion of the 2040 Comprehensive Plan and the increased certainty that it will provide for potential purchasers/developers of Tri-State's property. Thank you again for including us in the process.

Sincerely,

H. Steven Gray Senior Manager, Transmission Land Rights and Permitting

Trujillo, Michele From: Michele Trujillo <<u>mlwtrujillo@icloud.com</u>> Sent: Friday, October 22, 2021 7:53 AM To: Public Comment <<u>publiccomment@CityofWestminster.us</u>> Subject: [EXTERNAL] 2040 plan

To be included in public comment for City of Westminster 10/25/21 meeting.

The Uplands should NOT be a part of the 2040 plan or its graphics since it has NOT been approved and is still in transition - as are many other properties in the City.

And with all the City employee turnover, I seriously lack any confidence in the prepared document. Many of whom signed off on the content and preparation of this plan, are no longer a part of us,

And therefore have invested accountability for the future of this City.

The 2040 Land Use Plan needs many updates and improvements before it should ever be "adopted" by Westminster as a means for a clean and vibrant 21<sup>st</sup>-century future!

Michele Trujillo

4371 Wagner Drive

Westminster, CO 80031

<u>Wycoff, Eric</u> From: Ski <ski5280ft@yahoo.com> Sent: Tuesday, September 14, 2021 9:51 AM To: Westminster Forward <westminsterforward@CityofWestminster.us> Subject: [EXTERNAL] Development

I have lived in Westminster all my life and I love my city but the way it's being overdevelopment is scary. The Westminster Heights project is a very bad idea it's going to bring too much traffic and put more stress on our Police and Fire departments as well as water. The City needs to enforce code 11.6.8 Public Land Deduction of 12 acres per 1000 people on all development and not take cash in lieu for the park space.

City Council needs to listen to the people and not a developer who doesn't give a crap about the people who live here all they care about is money.

Thank you

Eric Wycoff

Westminster Colorado

# Criteria of Approval

#### 11-3-2. Adoption, Implementation and Compliance with City's Comprehensive Plan.

- (B) Approval Criteria:
  - (1) *Plan Contents.* The City Council shall evaluate the plan's contents to determine that the following criteria are met:
    - (a) The plan identifies goals that are consistent with adopted City policies, plans and regulations;
    - (b) The plan is appropriate for future consultation and reference by the City Council, departments, boards and commissions;
    - (c) Comments and recommendations from pertinent City departments and referral agencies have been considered; and
    - (d) Issues raised by stakeholders that are outside of the City's jurisdiction have been identified.
  - (2) *Planning Process.* The City Council shall evaluate the planning process to determine that the following criteria are met:
    - (a) The public was afforded opportunities to participate in the development of the plan;
    - (b) Appropriate municipal departments and referral agencies have reviewed the plan; and
    - (c) The Planning Commission has properly considered the plan.

			Prior 2021 Plan	Revised 20	23 Plan	Property Specific Requested	Land Use	
					Change in		Change in	
Map Location					Water		Water	
(attachment 7)	Site Name	Acres	Land Use	Land Use	Demand	<b>Owner/Developer Request</b>	Demand	Notes
						Employment -		Since the Employment designation does not
						Office/Institutional Campus		include housing, the Suburban Multi-Family
				Employment -		with amendments to allow		designation was used to approximate water
4	Hawn	66.5	Mixed Use Activity Ctr	Flex	-160	housing	+82	demand based on applicant's materials
								Mixed Use Neighborhood would represent a
								lower water use than the Residential Medium
								Density and Commercial, however multi-family
				Residential Low		Residential Medium Density		would be a permitted use in the Mixed Use
8	Northgate	27.9	Mixed Use Neighborhood	Density	-8	26.9 acres; Commercial 1 acre	+16	Neighborhood.
					-168		+98	

# **Property Specific Requests**

Request #1 Hawn Property



February 8, 2023

City of Westminster Planning Commission 4800 West 92nd Avenue Westminster, CO 80031

Dear Members of the Planning Commission,

Thank you for the opportunity to participate in the City of Westminster 2040 Comprehensive Plan public adoption process. Erickson Senior Living is one of the nation's leaders in developing and managing highquality continuing care retirement community ("CCRC") providers. As the Westminster area's senior population continues to grow at a rapid pace, we hope to provide critically needed senior care facilities near 104<sup>th</sup> Avenue and Westminster Boulevard, which would allow many seniors the ability to age in place in the town they call home. We appreciate the opportunity to work with planning staff to offer suggestions to the draft 2040 Comprehensive Plan that would allow such a project.

Erickson Senior Living supports the revision of the Employment-Office/Institutional Campus land use designation in the 2040 plan to include CCRC as a defined use. This provision would allow Erickson to provide a continuing care model for people over the age of 62, along with onsite medical facilities, primary care, skilled nursing programs, and memory care services to name a few. Further, providing these facilities and uses at a centralized location near 104<sup>th</sup> Avenue and Westminster Boulevard allows for easy, convenient opportunities for Westminster seniors to access everyday amenities and needs such as transportation, shopping, dining, recreation centers, outdoor trails, libraries, and parks.

Erickson is proud of the fact that our CCRC model provides a significant reduction in the amount of water usage compared to the prior Comprehensive Plan proposal. While the previous Comprehensive Plan proposal called for a mixed-use activity center at this location, our CCRC model provides an estimated 2.0 acre-feet per acre of water savings as compared the previously proposed mixed use activity center designation. Much of this water savings comes from a tiered Water Efficiency Plan ("WEP"), which details specific instructions on indoor and outdoor requirements implemented to maximize water efficiency and provide for responsible resource management.

Finally, our use complements the 2040 Comprehensive Plan's Economic Resilience goals by supporting long term, economic and fiscal health strategies through Erickson's high-paying job opportunities and career pathways. This includes our CCRC model that employs doctors, nurses, medical assistants, and other health-care affiliated workers. Our use provides a unique and much-needed opportunity to offer the necessary clinical training hours for certified nursing assistants (CNAs) and licensed practical nurses (LPNs) through partnerships with local community colleges and medical training programs. In addition to health-care focused positions, our facilities also employ personnel within hospitality, dining, administration, security, management, and other affiliated positions. Erickson's facilities have proven to

be key workforce development centers in many parts of the country, and we envision providing similar workforce development opportunities in the City of Westminster through the proposed Employment-Office/Institutional Campus land use designation.

Thank you for the opportunity to comment and provide additional information regarding the proposed CCRC amendments to the 2040 Comprehensive Plan. We appreciate the ability to partner and collaborate with the City of Westminster on such a vitally important need for local senior citizens.

Sincerely,

Monimu Nonano

Marianne Navarro Director, Entitlements & Business Strategy Erickson Senior Living

# EMPLOYMENT - OFFICE/ INSTITUTIONAL CAMPUS

This character type identifies areas where destination employment and institutional uses are appropriate. These areas are located along major transportation corridors with high visibility and accessibility. Employment uses are emphasized, including high-rise or campus-like office developments, medical centers, Continuing Care Retirement Communities (definition provided below) that includes a medical facility and supportive research and development uses. Accessory or small-scale supporting retail or personal/business service uses integrated into primary use office buildings are permitted up to 10% of gross floor area. Hotel uses that support employment uses may be permitted through a master planned development. Strategically located assisted living/long term care facilities, skilled nursing/rehabilitation centers may be permitted through a master planned development, where a medical facility exists. where a full-service community hospital is established, subject to resource and infrastructure availability. Overnight stays may be limited in consideration of the composition of the employment area and sensitivity of adjacent uses. The desired type of development is multistory buildings served by a mix of structured and surface parking. Table 3-13. Employment - Office/Institutional Campus Development Standards

Primary Uses Professional offices; Research and development labs; Hospitals; Medical clinics; Medical laboratories<u>, Continuing Care Retirement Communities that include</u> <u>a medical facility (up to 24 du/acre).</u> Secondary Uses Hotel; Manufacturing1; Warehouse1; Production1; Support Commercial2 including eating establishments, pharmacies, personal business services, office supply; Overnight stays; Rehabilitation Facilities; Hospice; Longterm

nursing/care facilities (up to 18-24 du/acre)

Form and Guidelines Buildings 2 to 6 stories but may be allowed higher in Focus Areas or adjacent to expressways; Buildings arranged to create a walkable environment; High lot coverage due to large building scale; Limited surface parking Mix of surface and structured parking; Employee and customer amenity spaces; Amenity spaces for on-site uses and tenants; Loading, service or storage areas screened from view; All-sided architecture Floor Area Ratio Minimum 0.3 FAR

Maximum 2.0 FAR

<sup>1</sup> Max 10% of GFA for mfr, warehouse, and/or production uses unless otherwise authorized by City Council <sup>2</sup>Max 10% of GFA for support commercial or 15,000 SF whichever is less

### PROPOSED DEVELOPMENT STANDARDS

A. DEFINITIONS

1. CONTINUING CARE RETIREMENT COMMUNITY (CCRC)

CONTINUING CARE RETIREMENT COMMUNITY (CCRC) SHALL MEAN A LARGE SCALE FACILITY (OR INTEGRATED GROUP OF FACILITIES) WHICH HAS A PRIMARY PURPOSE OF PROVIDING HOUSING AND CONTINUING CARE FOR PEOPLE OVER THE AGE OF 62, AND WHICH CONSISTS OF CCRC INDEPENDENT LIVING UNITS. CCRC ASSISTED LIVING AND MEMORY CARE UNITS, CCRC SKILLED CARE NURSING UNITS, AND CCRC ACCESSORY USES, ALL AS DEFINED HEREIN. FOR PURPOSES OF THIS CHARACTER TYPE, "CONTINUING CARE' MEANS THE PROVISION OF LODGING, AMENITY AND NURSING, MEDICAL, OR OTHER HEALTH-RELATED SERVICES AT THE SAME OR ANOTHER LOCATION TO AN INDIVIDUAL PURSUANT TO AN AGREEMENT EFFECTIVE FOR THE LIFE OF THE INDIVIDUAL OR FOR A PERIOD GREATER THAN ONE YEAR INCLUDING MUTUALLY TERMINABLE CONTRACTS AND IN CONSIDERATION OF THE PAYMENT OF AN ENTRANCE FEE WITH OR WITHOUT PERIODIC CHARGES TO AN INDIVIDUAL WHO IS AT LEAST 62 YEARS OF AGE.

2. OCRC INDEPENDENT LIVING UNIT

CCRC INDEPENDENT LIVING UNIT SHALL MEAN A DWELLING UNIT WITHIN A CCRC CONTAINING LIVING AREA(S), BEDROOM AREA(S), KITCHEN AREA, AND BATHROOM(S), WHICH HOUSE ONE OR MORE PEOPLE OVER THE AGE OF 62 IN A MANNER IN WHICH THEY MAY LIVE INDEPENDENTLY WITH PROVISIONS FOR A VARIETY OF RESTAURANT-STYLE MEAL SERVICES THROUGH A DECLINING BALANCE PROGRAM.

3. CCRC ASSISTED LIVING AND MEMORY CARE UNIT

CCRC ASSISTED LIVINGAND MEMORY CARE UNIT SHALL MEAN A UNIT LOCATED WITHIN A CCRC BUILDING THAT PROVIDES A RESIDENTIAL LIVING ENVIRONMENT, ASSISTED BY CONGREGATE MEALS, HOUSEKEEPING, AND PERSONAL SERVICES FOR PERSONS AGE 62 OR OLDER, WHO HAVE TEMPORARY OR PERIODIC DIFFICULTIES WITH ONE OR MORE ESSENTIAL ACTIVITIES OF DAILY LIVING, SUCH AS FEEDING, BATHING, DRESSING, OR MOBILITY. A CCRC ASSISTED LIVING AND MEMORY CARE UNIT SHALL INCLUDE DWELLING UNITS, AS WELL AS ACCESSORY DINING ROOM(S), BATHING AREA(S), COMMON AREA(S), OFFICES, AND OTHER SPACES NECESSARY TO PROVIDE THE ABOVE SERVICES LOCATED WITH THE CCRC.

4. CCRC SKILLED CARE NURSING UNIT

CCRC SKILLED CARE NURSING UNIT SHALL MEAN A UNIT LOCATED WITHIN A CCRC WHICH PROVIDES BOARD, SHELTER, AND 24-HOUR SKILLED NURSING AND MEDICAL CARE TO CHRONIC

OR CONVALESCENT PATIENTS. A CCRC SKILLED CARE NURSING UNIT SHALL INCLUDE NURSING BEDS AND/OR INDIVIDUAL ROOMS, AS WELL AS ACCESSORY DINING ROOMS, BATHING AREAS, COMMON AREAS, OFFICES, CLINICS, THERAPY AREAS, MEDICAL FACTLITIES, AND OTHER SPACE NECESSARY TO PROVIDE THE ABOVE SERVICES LOCATED WITH THE CCRC.

#### 5. CCRC ACCESSORY USES

THE CCRC MAY BE DEVELOPED THROUGH CLUSTERS OF MID-RISE BUILDINGS THAT SURROUND A CCRC STAND-ALONE BUILDING OR INTEGRATED WITH CCRC INDEPENDENT LIVING UNITS AND FORM A NEIGHBORHOOD.

CCRC ACCESSORY USES WITHIN A CCRC SHALL MEAN ANY USE NECESSARY FOR OR INCIDENTAL TO THE OPERATION OF THE FACILITY OR FOR THE BENEFIT OR CONVENIENCE OF THE RESIDENTS AND THEIR GUESTS INCLUDING. BUT NOT LIMITED TO: KITCHEN AND DINING FACILITIES. RESTAURANTS, PLACES OF WORSHIP, INDOOR AND OUTDOOR RECREATIONAL BUILDINGS AND USES. RETAIL AND BANKING FACILITIES. BEAUTY SALONS AND BARBER SHOPS. GIFT SHOPS, CLASSROOMS, SECURITY FACILITIES, CONFERENCE ROOMS, SOCIAL ROOMS, COMMON AREAS, QUEST ROOMS, MEDICAL OFFICES, MEDICAL CLINIC, DIALYSIS CENTER, LABORATORY SERVICES, DENTAL OFFICES, PHYSICAL THERAPY AND REHABILITATION CENTER, WELLNESS CENTER, AMBULATORY SURGERY, DIAGNOSTIC IMAGING SERVICES, POSTAL CENTER, PHARMACY, MAINTENANCE FACILITTES, CRAFT AND MUSIC ROOMS, VARIOUS CRAFT, HEALTH, EXERCISE AND VOCATIONAL ACTIVITIES, CLASSROOMS, SWIMMING POOLS, LIBRARY AND TELEVISION ROOM, AS WELL AS FACILITIES RELATED TO THE OPERATION OF THE CCRC SUCH AS BUT NOT LIMITED TO ADMINISTRATIVE OFFICES, FOOD AND RECORD STORAGE AREAS. PROPERTY MAINTENANCE FACILITIES, RADIO AND SATELLITE DISH ANTENNAE, NON-AGE-RESTRICTED DAY CARE CENTER FOR RELATIVES OF EMPLOYEES. SECURITY OPERATIONS, OFF-STREET PARKING AND OFF-STREET PARKING STRUCTURES, AND HEATING AND COOLING EQUIPMENT STRUCTURES. PROVIDED THAT THE CCRC ACCESSORY USE IS FOR THE PRIMARY BENEFIT OF THE CCRC.

# Erickson Westminster

**Annual Water Consumption Analysis Summary** 

January 25, 2023

## Introduction

Appropriate water budgeting is a key factor for the City of Westminster in planning and developing the necessary water resources needed to serve new development. As part of the proposed Erickson Westminster Senior Housing development ("Project"), AquaSan Network, Inc. ("AquaSan") and Norris Design ("Norris") have analyzed water budgets for both domestic and irrigation uses expected at the Project. These water budgets were examined under a tiered Water Efficiency Plan ("WEP"), which gives specific instructions on indoor and outdoor requirements implemented to maximize water efficiency and provide for responsible resource management.

The current land use designation for the Project is *Mixed-Use Activity Center*, which has the highest water use impact out of all the designations at approximately 5.2 acre-feet per acre and results in a total water allocation of 340 acre-feet for the 65.2-acre site. The October 3, 2022, Staff Report suggests *Employment-Flex* as an alternative land use designation for the Project. The water use impact for this land use designation is identified as low to moderate and aims to reduce the water use at the site by a median value of 160 acre-feet, resulting in a total water allocation of approximately 180 acre-feet.

Analyzing data collected from several water consumption and occupancy studies, as well as detailed landscape and irrigation analysis, AquaSan and Norris have developed the following water budgets for the Project to achieve a similar water reduction through the alternative land use designation:

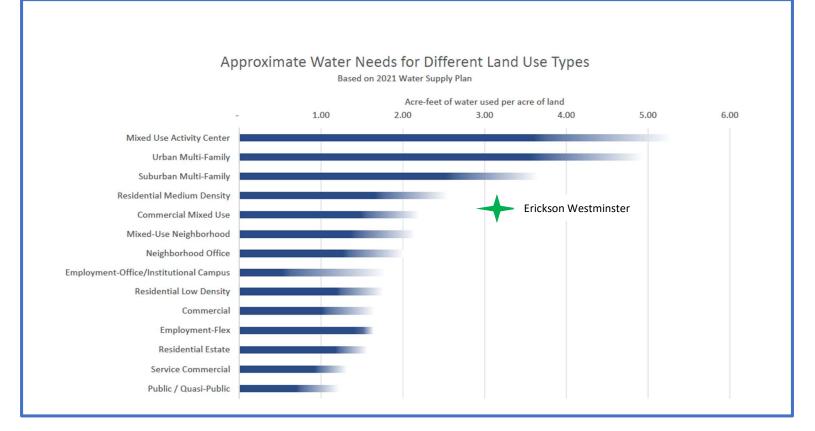
Туре	Units or SF	Water Budget (Acre-Feet/Year)	Acre-Feet/Acre
Residential	1,550 Units	102	1.56
Nonresidential	135,000 SF	74	1.13
Irrigation	1,289,060 SF	32	0.49
Тс	tal	208	3.19

### Water Budget Projections

Table 1: Domestic and Irrigation Water Budgets



# Figure 1: Water Needs for Different Land Use Types



# Request #2 Northgate Property

# Spurgin, Andrew

From: Sent: To: Cc: Subject: Attachments:	Hugo Weinberger <hugow@thesitusgroup.com> Monday, February 6, 2023 8:56 AM Spurgin, Andrew Curt LeRossignol [EXTERNAL] Northgate - Letter of Intent 2023-01-30 Westminster City Council_Land Use Recommendation.pdf; 2023-01-30 Westminster City Council_Land Use Recommendation-1.png</hugow@thesitusgroup.com>
Follow Up Flag:	Follow up
Flag Status:	Flagged

CAUTION: This email originated from outside of the organization. Do not click links or open attachments unless you recognize the sender and know the content is safe.

## Dear Mr. Spurgin,

The Westminster Station area represents hundreds of millions of dollars in public investments meant to revitalize southeast Westminster into a vibrant and thriving community hub. Consistent with this vision, and in support of the Comprehensive Plan, the Situs Group via it's entity Westminster Station Northgate LLC, is pleased to provide this letter of intent for the 28-acre parcel of land at 72nd and Federal. We ask for planning guidance for a traditional mixed-use neighborhood, anchored by a new music and arts district in partnership with Colorado Sound.

### Vision for this Site:

- The proposal envisions a vibrant music and arts district located just minutes away from the B Line.
- The housing component consists of single-family attached and detached homes, including 3- and 4-bedrooms.
- This plan will prioritize housing for families and Westminster's workforce, particularly first responders, teachers, nurses, and other professionals who otherwise can't find housing in the community they serve.
- As informed by extensive community feedback and input, this plan does not include apartment buildings.
- The site will be the lowest-density development area among all new projects near Westminster Station.
- We anticipate that the new rooftops can help attract a grocer or high-quality retailer to the vacant Walmart store.

#### Intention:

- Our intention is to build single-family homes for Westminster's workforce at Residential Medium Density (which allows up to 12 du/gross acre).
- Although the allowable density in the 2013 Comp Plan is 18 du/acre, we intend to voluntarily reduce our density by more than 30% to 12 du/gross acre.

# Sufficiency of Water:

- Prior to initiating our current planning exercise, the City's community development and public works departments confirmed sufficiency of the water supply and utility infrastructure.
- This decision was relayed to the landowner and carried out in accordance with the 2013 Comp Plan, Utility Master Plans, and the City's Water Plan.
- Our plan will include aggressive water-savings technology, native and drought-resistant landscaping, and other measures to dramatically reduce water usage.

#### Attachments:

- Please see attached a land use map showing the updated designation.
- For your reference, the attached PDF tells a more complete story of the existing, drafted, and recommended land use designations.

Sincerely,

Hugo Weinberger President, The Situs Group



# HUGO WEINBERGER

The Situs Group

Office: <u>(303) 789-3030</u> Cell: <u>(512) 695-9673</u> Fax: (303) 789-3055 <u>HugoW@TheSitusGroup.com</u>

3333 S. Bannock Street, Suite 900 Englewood, CO 80110

HTTPS://WWW.THESITUSGROUP.COM

Sent via Superhuman

The land use recommendation consists of 26.5 acres of Residential Medium Density and 1.4 acres of Commercial.

Residential Medium Density allows up to 12 du/acre upon City Council approval. Primary uses would include Single Family Detached, Single Family Attached, Paired Homes, Duplexes, Patio Homes, and Townhomes.

Commercial allows buildings 1 to 3 stories with maximum 60% lot coverage and 0.45 FAR. The intended use is Live Entertainment, which is an allowable secondary use. (Note: Live Entertainment does not occur as a primary use in any land use category.)

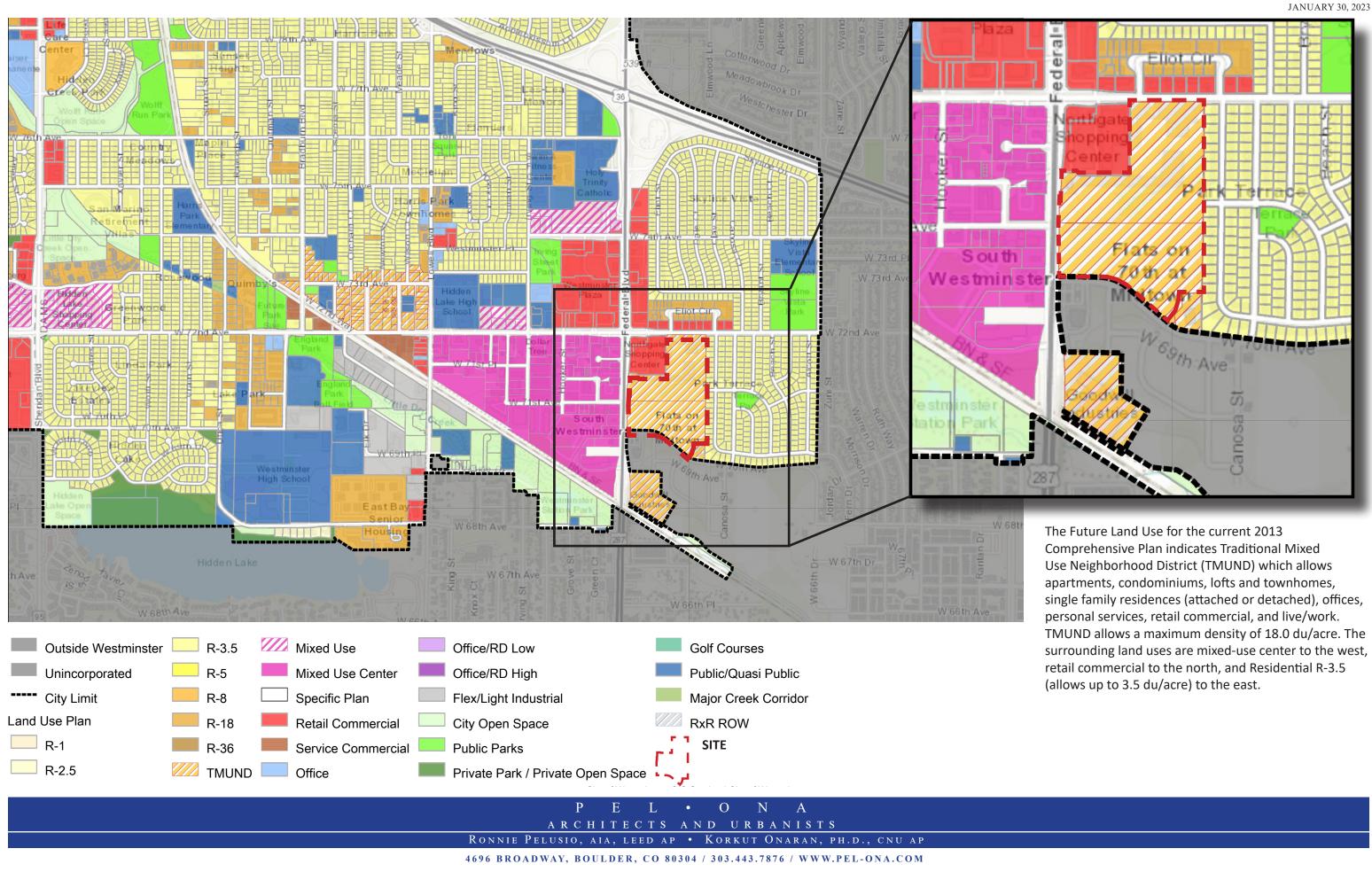


P E L • O N A ARCHITECTS AND URBANISTS Ronnie Pelusio, AIA, LEED AP • Korkut Onaran, ph.d., cnu Ap

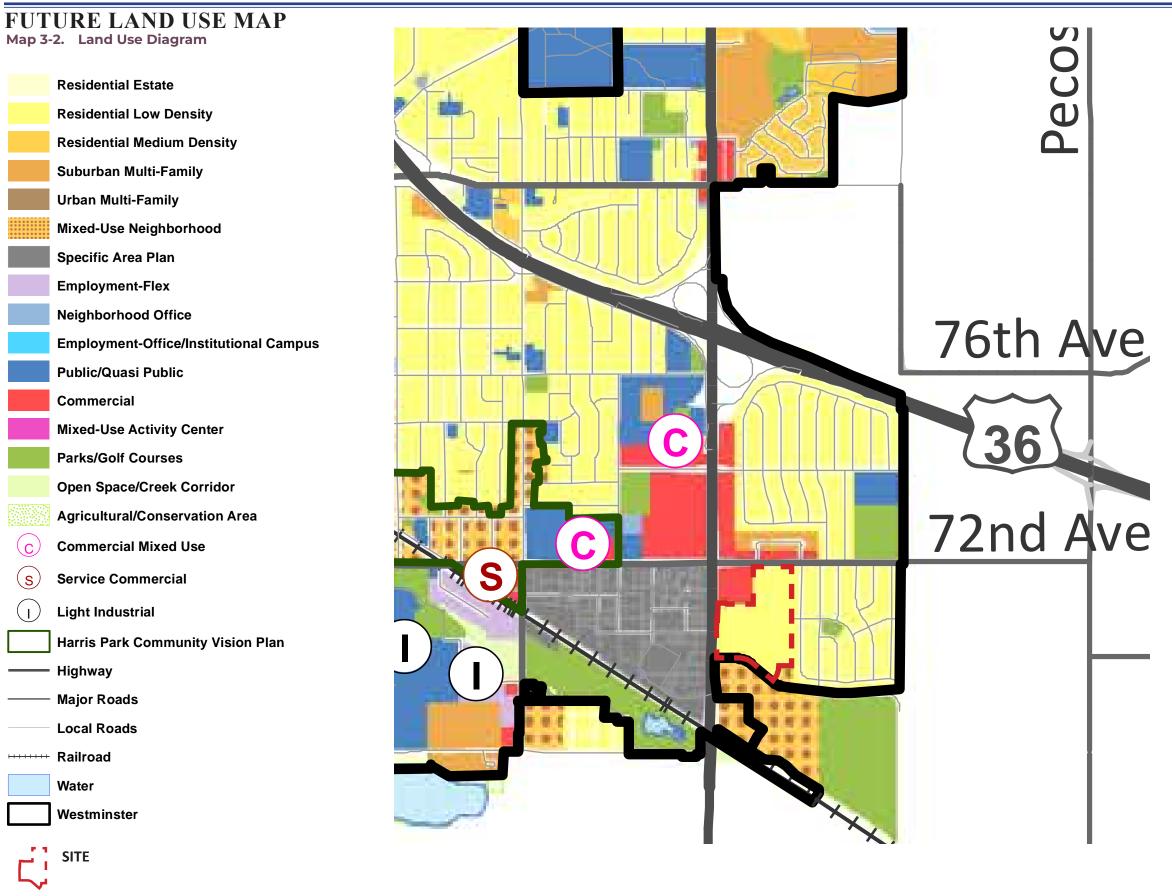
4696 BROADWAY, BOULDER, CO 80304 / 303.443.7876 / WWW.PEL-ONA.COM

#### 7120 FEDERAL BLVD, WESTMINSTER, CO 80030

# **ADOPTED 2013 COMPREHENSIVE PLAN**



# **DRAFT 2040 COMPREHENSIVE PLAN**

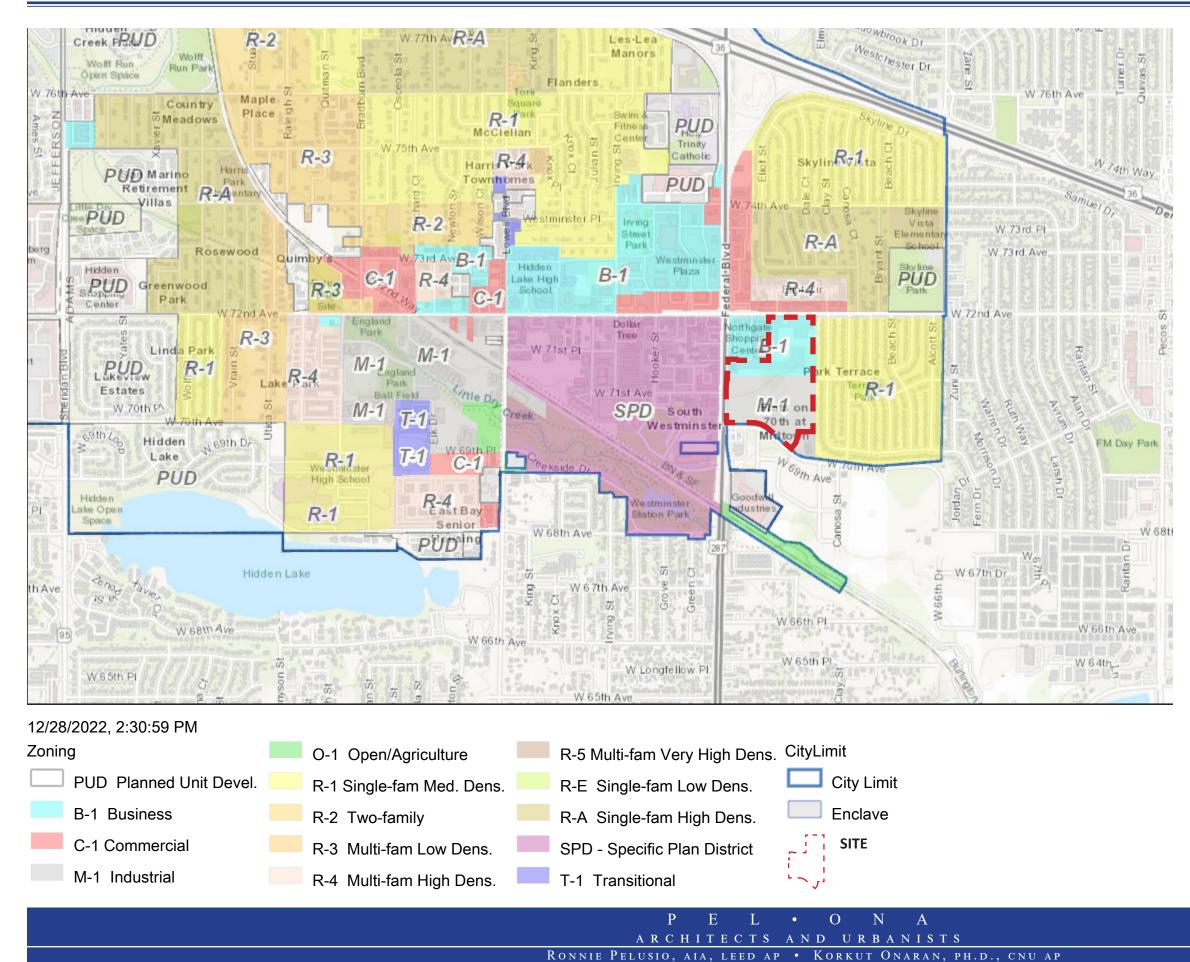


P E L • O N A ARCHITECTS AND URBANISTS Ronnie Pelusio, AIA, LEED AP • Korkut Onaran, ph.d., cnu Ap JANUARY 30, 2023

Source: Map 3-1 Existing Land Use Map from the November 2022 Draft of the 2022

The draft 2040 Comprehensive Plan shows Residential Low Density for the site which only allows single family detached residences and paired homes as primary uses and maximum 3.5 du/acre.

# **ZONE MAP**



JANUARY 30, 2023

The vacant site comprises two parcels zoned B-1 Business and M-1 Industrial. The proposed plan would require a rezoning to PUD due to its proposed use and size being greater than 10 acres.