

#### AGENDA PLANNING COMMISSION PRE-MEETING

Tuesday, July 25, 2023

A light dinner for Commissioners and staff will be served from
5:45-6:10 p.m. in Conference Room C
Community Development, City Hall

Pre-Meeting Begins at 6:30 p.m. Council Chambers Board Room Main Level, City Hall

#### ITEM NO. 1: <u>Items for Planning Commission Discussion</u>

Update on Concept Plan Review for Shoenberg Farms Commercial Lots 14A and 14D presented to City Council at the July 17th Study Session

#### ITEM NO. 2: <u>Upcoming Planning Commission Meeting Agenda Items</u>

August 8, 2023 Public Hearing and Recommendation of the Preliminary Development Plan for Semper Gardens

#### ITEM NO. 3: Items on This Evening's Agenda

3a) Public Hearing and Recommendation of an Official Development Plan for Uplands Filing 2, Block 1 *prepared by Jacob Kasza, Senior Planner* 



Tuesday, July 25, 2023, at 7:00 p.m.

#### PLANNING COMMISSION MEETING AGENDA

- 1. ROLL CALL
- 2. CONSIDERATION OF PREVIOUS MEETING MINUTES Meeting Minutes of June 13, 2023
- 3. CONSIDERATION OF NEW BUSINESS
  - a. Public Hearing and Recommendation of an Official Development Plan for Uplands Filing 2, Block 1

Prepared by: Jacob Kasza, Senior Planner

- 4. OLD BUSINESS
- 5. MISCELLANEOUS BUSINESS
- 6. ADJOURNMENT

#### **PLEASE NOTE**

The following are the procedures used by the Planning Commission for in-person meetings.

For participation guidelines please visit www.cityofwestminster.us/pc

- 1. Staff will present agenda items. The Developer may present after Staff.
- 2. Those in attendance who favor the proposed development may address the Commission, followed by those who do not favor the proposed development. The Chair may impose time limits on speakers. **PLEASE SIGN THE SHEET IN THE FRONT OF THE COUNCIL CHAMBERS WHEN YOU SPEAK.**
- 3. All questions shall be addressed to the Chair of the Planning Commission. The Chair will call on Staff to address questions at the end of the hearing. Planning Commission reserves the right to question anyone at any time during the Public Hearing.
- 4. The Commission is charged with the review of Comprehensive Plan Amendments, Rezonings, Preliminary Development Plans, Amended Preliminary Development Plans, Official Development Plans, Amended Official Development Plans, Preliminary Plats and Amended Preliminary Plats that are not approved administratively by the City Manager.
- 5. There are two different procedures involved in the review of applications for development plan approval and the procedure depends on the type of plan under consideration:
  - a. After review and a public hearing, the Planning Commission may recommend approval of an application, approval subject to specified conditions, or denial of an application. The Planning Commission is **not** the final authority on these applications. The City Council is the final decision maker.
  - b. On applications for Official Development Plans and Amended Official Development Plans, the Planning Commission **does** make the final decision, unless the decision of the Planning Commission is appealed to the City Council within 10 days of the Planning Commission decision by a "party-in-interest," as described in Section 11-5-13(B.1) of the Westminster Municipal Code. If a decision of the Planning Commission is properly appealed to the City Council, the City Council will schedule the item for consideration at one of their upcoming meetings and, after holding a public hearing, make a final decision on the application.

If you need further information regarding this process, or any other matter related to the City's development review process, please contact the City Planning Division at 303-658-2092.

**NOTE:** Persons needing an accommodation, such as an interpreter for another language, or who have an impairment that requires accommodation, must notify the Planning Aide no later than noon on the Thursday prior to the scheduled Planning Commission hearing to allow adequate time to discuss arrangements. Please

call 303-658-2092/TTY711 accommodation request.	or	State	Relay	or	email	jbaden@cityofwest	minster.us	to	make	а	reasonable
accommodation request.											



#### CITY OF WESTMINSTER

PLANNING COMMISSION Meeting Minutes June 13, 2023

#### 1. ROLL CALL

The meeting was called to order at 7:00 pm by Vice-Chairperson Joe McConnell. Present were Commissioners Lawrence Dunn, David Carpenter, and Rick Mayo. Excused from attendance were Chairperson Jim Boschert and Commissioners Chennou Xiong, David Tomecek, Elisa Torrez, and Tracy Colling. Also present: Staff members Interim Planning Manager John McConnell, Senior Planner Stephanie Ashmann, Transportation Engineer Heath Klein, Deputy City Attorney Greg Graham, and City Clerk Abby Fitch. With the roll called, Vice-Chairperson McConnell stated that a quorum was present.

#### **CONSIDERATION OF MINUTES**

Meeting Minutes from May 23, 2023.

Commissioner Dunn made a motion to accept the minutes from the May 23, 2023, Planning Commission meeting. Commissioner Carpenter seconded the motion. The minutes were unanimously accepted (4-0).

#### 2. CONSIDERATION OF NEW BUSINESS AND PUBLIC HEARINGS

3a) Public Hearing and Approval of an Amendment to the Preliminary Development Plan Bradburn Subdivision, Filing 1, 10th Replat Block 17, Lot 25 and Lot 26

Stephanie Ashmann, Senior Planner, entered into the record the agenda memorandum, attachments, PowerPoint presentation, <u>certification of mailed notice</u>, <u>certification of posted notice</u>, and public notice affidavit of publication from the *Westminster Window* on June 1, 2023. Ms. Ashmann narrated a PowerPoint presentation for the proposal to:

- a. Hold a public hearing.
- b. Recommend approval of the Second Amended Preliminary Development Plan to the Bradburn Subdivision, Filing 1, 10th Replat, Block 17, Lot 25 and Lot 26.

The applicant team, represented by Dan O'Brien of Presence Design Group narrated a PowerPoint presentation. Jonathan Nassar of Steelgenix was also present.

Commissioner Carpenter asked staff about the change of units. Would the nine units have any effect on the Comprehensive Plan or are we using what is technically allowable in the TMUND? Ms. Ashmann confirmed that the Bradburn TMUND category that was in the 2013 Comprehensive Plan has a density of 18 dwelling units per acre, when the water calculations were done, the density allocated that which also carried over with the 2040 Comprehensive Plan. Commissioner Carpenter asked staff to confirm that it was based on maximum density that the vacant lot could use, not the lesser density that is proposed. Mr. McConnell stated that it is important to note that in the presentation, the overall dwelling units in the PDP is seven dwelling units per acre which leaves room for additional dwelling units over and above the nine that they are requesting. Staff feels that the overall request of nine dwelling units is reasonable.

Commissioner Carpenter asked if someone could speak to the potential of coming back to discuss a parking reduction as stated in the agenda memo. Mr. O'Brien responded that his understanding is the parking reduction would be part of the ODP process submittal. The initial concept that has been developed wouldn't require a parking reduction for the overall sites. If

there is an increase in the residential units, this may be a consideration, but it is not a certainty at this point. Commissioner Carpenter asked for clarification if parking would be provided for the units. Mr. O'Brien confirmed that the standard Westminster requirements are being used and applied those ratios. Mr. Nassar added that they have conducted a parking study and traffic analysis. Lot 25 will have 56 spots and Lot 26 will have 53 spots for a total of 109 parking spots.

Commissioner Mayo asked for clarification if there is a restaurant on the ground floor and one on the roof. Mr. Nassar confirmed that is the current vision. Discussions around hours of operation to accommodate quiet times as well as types of restaurants are currently being worked out.

Vice-Chairperson McConnell asked what is the difference in elevation from the third floor adding the addition of the fourth floor and the restaurant on the roof. Mr. O'Brien stated that the height would be 13-14 feet on the fourth floor and the concept of the fifth floor is set back from the perimeter of the building so the building reads like a four-story building. All three views in the presentation are looking south/southeast.

Vice-Chairperson McConnell opened the public hearing at 7:25 pm.

There were four individuals that signed up to speak, all opposing the current proposal. Multiple concerns were heard about density and the amount of traffic that is already in that area. Bradburn is not a walkable area due to the vehicle traffic and this development is very out of character and not harmonious for the area. Parking, safety, snow removal, and deliveries are a concern. One request was to consider large speed bumps for the area to slow the traffic. Another speaker is concerned about the rooftop restaurant and the difference between having a fine dining restaurant and a bar which would potentially change the amount of traffic and parking in the area.

During public comment, staff was asked to clarify the number of available units. Ms. Ashmann confirmed that in 2002, there was an amendment to the PDP for the Bradburn Subdivision the total unit count for the subdivision would be 793 which includes all residential and the mixed-use buildings north of 118th that would have included residential. What the applicant's proposed, is to increase that number to be 802 which is adding 64 units. What is currently built in Bradburn is 738 units.

Chairperson Boschert closed the public hearing at 7:43 pm.

Commissioner Carpenter made a motion recommending that the Planning Commission recommend City Council approve the amended Preliminary Development Plan as proposed for Block 17, Lots 25 and 26 of the Bradburn Subdivision Planned Unit Development. This recommendation is based on a finding that the amended Preliminary Development Plan is generally supported by the criteria set forth in Sections 11-5-14 of the Westminster Municipal Code.

Commissioner Dunn seconded the motion.

Commissioner Carpenter asked if staff could speak to the traffic concerns. Mr. Klein stated that the additional nine units would add approximately an additional 90 trips per day from what was already anticipated in the area at full build. For the project itself, approximately 500 additional vehicles could be added per day that are not seen today. These empty lots were already planned for development (mixed-use and commercial), and what is being proposed was already anticipated in the original traffic report. The volumes that are being seen are unfortunate largely based on the charter school in the area which causes long backups in both the morning and afternoons. The streets were intentionally built narrow to slow traffic but unfortunately hasn't slowed everyone. Currently the City does not install speed humps decided by City Council as they create noise from trucks, trouble parking, and impacting residents. Staff has been looking at adding speed awareness signs which are installed once the 85th percentile traffic reach 20% higher than posted speed which would be 32 MPH, which currently speeds in

the area are about 28 MPH. Stop signs are also not added to deter speed as they increase the danger if people don't stop at the sign. Commissioner Carpenter stated that it sounds like there is a small speeding problem but is within the margin of error. Are there other traffic calming options? Mr. Klein stated that there are bulb outs at the intersections which make it uncomfortable to speed and the speed is posted but staff can look at it.

Commissioner Carpenter asked staff to confirm the height of the building – 3 story or 4 story with a rooftop deck. Ms. Ashmann stated that within the PDP language, it says limited fifth floor rooftop bar or restaurant. Once the application moves into ODP review, staff will take a closer look at the allowable uses, hours of operation, location on top of building, types of screening, etc. Commissioner Carpenter asked if hours of operation would be controlled through the ODP or if it is a bar, does a special license or permit control those hours. Ms. Ashmann didn't know the answer to that question but confirmed that she would get the answer to that question. The height of the building will also be looked at more closely during the ODP review process.

Mr. Graham stated that the SPLD cannot limit the hours of alcohol sales as that is statutory and they have no authority over that.

Vice-Chairperson McConnell asked staff to clarify the second exception of removal of the remaining 54 main street apartments to be replaced with the 48 main street condominiums was limited to Lot 25. Ms. Ashmann confirmed that the type of main street building that is listed in the PDP best fit what the applicant is proposing other than it said apartments. These are proposed to be for-sale condominium product. The full 54 units will not be going into that building but a portion will be going into the lot behind Lot 26. Lot 26 is listed in the PDP as mixed used which include residential. Vice-Chairperson McConnell asked for clarification on the townhomes to the east as being three story. Ms. Ashmann stated that the townhomes to the east are two story and the ones to the west are three story.

Commissioner Carpenter stated that he appreciates the applicant bringing the renderings and understands that people are concerned about what could be coming to the area. Overall, he is supportive of the change from apartments to condominiums but is concerned about the fifth story rooftop deck.

Commissioner Dunn expressed enthusiasm about this project, hoping it will revitalize the area. There will be an ODP review where specific resident concerns can be addressed.

Vice-Chairperson McConnell agreed with Commissioner Carpenter's concern about building height as well as traffic. Ms. Ashmann stated that after the Planning Commission packet was posted that she received email comments that expressed concerns about traffic, building height, and parking. Staff will include these comments as an addendum to the City Council packet.

The motion passed (3-1).

Vice-Chairperson McConnell clarified that the Planning Commission has recommended that the City Council approve the PDP. This will have to go to City Council for approval and any questions that weren't asked tonight will be able to be asked during the upcoming City Council meeting.

#### 4. ADJOURNMENT

The meeting was adjourned at 8:07 p.m.

THE WESTMINSTER PLANNING COMMISSION

Joe McConnell, Vice-Chairperson

A full recording of the meeting has been posted on The City of Westminster website. <a href="https://www.cityofwestminster.us/pc">www.cityofwestminster.us/pc</a>



Agenda Memorandum Agenda Item

#### Planning Commission Meeting July 25, 2023



Strategic Priority 4: Quality of Life – Ensure that Westminster offers a diverse range of amenities and activities for residents, businesses, and visitors that honor the City's history and supports the arts, parks, recreation, open spaces, and libraries.

**SUBJECT:** Public Hearing and Recommendation of an Official Development Plan for

Uplands Filing 2, Block 1

PREPARED BY: Jacob P. Kasza, Senior Planner

#### RECOMMENDED PLANNING COMMISSION ACTION:

1. Hold a public hearing.

2. Recommend to City Council that it approve the Official Development Plan for Uplands Filing 2, Block 1, subject to the condition set forth in the Summary of Staff Recommendations herein. This recommendation is based on the finding that the Official Development Plan generally complies with the criteria in Westminster Municipal Code, Section 11-5-15.

#### SUMMARY STATEMENT:

- The proposed development consists of one parcel of land totaling 16.5 acres, located south of West 84th Avenue, west of Lowell Boulevard, and north of Bradburn Boulevard, see Attachment 1.
- The applicant is requesting approval of an Official Development Plan (ODP) that would facilitate the subdivision of the property for 82 single family detached and attached homes, see Attachment 2.

#### FISCAL IMPACT:

\$0 in expenditures.

#### SOURCE OF FUNDS:

Not applicable.

#### POLICY ISSUE(S):

Should the Planning Commission recommend that City Council conditionally approve the ODP for the subject property known as Uplands Filing 2, Block 1?

#### **ALTERNATIVE(S):**

- 1. The Planning Commission could choose to recommend denial of the ODP. Staff does not recommend this option because the ODP is generally supported by the criteria set forth in Section 11-5-15 of the Westminster Municipal Code (W.M.C.).
- 2. The Planning Commission could choose to recommend approval of the ODP without the condition recommended by staff. Staff does not recommend this option because the condition of approval outlined in this agenda memo ensures that the ODP meets the Standards for Approval of Official Development Plans as well as requirements for recordation, site development standards, and unaddressed technical corrections.

#### **BACKGROUND INFORMATION:**

#### Overview of Development Review and Entitlement Process

The development review and approval process can vary throughout the City, depending upon the specific property and the proposed development, but typically requires a Preliminary Development Plan (PDP) and ODP pursuant to the land use allowances established by the Comprehensive Plan. The Comprehensive Plan includes specific land use designations that provide a broad range of uses and identify allowed densities and intensities of use. The W.M.C. requires that all development be in compliance with the Comprehensive Plan. If the City Council chooses to approve this ODP, the next steps in the development review process will be to secure the approval of civil construction and building construction documents prior to allowing construction on the site.

#### History of Subject Property

The subject property was annexed in 1966. The property is currently zoned PUD with the PDP having been approved in December 2021. The property is vacant land and has been used for agricultural uses for approximately 100 years.

#### Nature of Request

The applicant is seeking approval of an ODP for Uplands Filing 2, Block 1. The proposed ODP allows for the construction of a total of 82 residential dwelling units. 38 of the units are single-family detached units and 44 of the units are single family attached. The proposal also includes a one and

one-half-acre park that will be publicly accessible in accordance with the conditions of approval for the PDP.

Applicant/ Developer/ Property Owner
Westminster Neighborhood Mixed Use, LLC
Matt Childers
14701 Philips Highway, Ste. 300
Jacksonville, FL 32256
matt.childers@dreamfindershomes.com

#### **Location**

Uplands Filing 2, Block 1 is a 16.5-acre property located south of West 84th Avenue, west of Lowell Boulevard, and north of Bradburn Boulevard, see Attachment 1.

#### Surrounding Land Uses and Designations

Direction	Development Name	Zoning	Comp Plan Designation	Current Use
North	Shaw Heights and Mountain Terrace Apartments	R-3, R-A	Residential Low Density and Suburban Multi- Family	Single Family Detached Residential and Multi-Family
East	Belleview Christian School, College, and Seminary, and Single-Family Residences	A-2 (Adams County)	Public/Quasi- Public (Adams County)	Private School and Single Family Detached Residential
South	Uplands	PUD	Residential Low Density	Vacant
West	Shaw Heights	R-A	Residential Low Density, Neighborhood Office	Single Family Detached Residential

#### Public Notification

Section 11-5-13(A), W.M.C. requires the following three public notification procedures:

- Published Notice: Notice of public hearings scheduled before the Planning Commission or City Council shall be published and posted at least ten days prior to such hearing. Notice was published in the Westminster Window by the required deadline.
- Property Posting: Notice of the public hearing shall be posted on the property by the applicant with a minimum of one sign per every 660 linear feet of street frontage in a location reasonably

visible to vehicular and pedestrian traffic passing adjacent to the site. Sign(s) were posted on the subject property by the required deadline. The applicant has provided the City's Interim Planning Manager with a certification that the sign(s) were posted and properly maintained throughout the posting period.

Written Notice: At least ten days prior to the date of the public hearing, the applicant shall mail
individual notices by first-class mail to all addresses within 1,000 feet of the subject property.
The mailing list to be used shall be provided to the applicant by City staff. The applicant has
provided the City's Interim Planning Manager with a certification that the required notices were
mailed by the required deadline.

#### Westminster Municipal Code Analysis

11-5-15. - Standards for Approval of Official Development Plans and Amendments to Official Development Plans.

- (A) In reviewing an application for the approval of an Official Development Plan or amended Official Development Plan, the following criteria shall be considered:
  - 1. The plan is in conformance with all City Codes, ordinances, and policies.
    - The ODP generally meets all City Codes, ordinances, and policies. The applicant identifies several exceptions to codes and policies that are requested for approval.
  - 2. The plan is in conformance with an approved Preliminary Development Plan or the provisions of the applicable zoning district, if other than Planned Unit Development (PUD).
    - The ODP is in conformance with the Uplands PDP.
  - 3. The plan exhibits the application of sound, creative, innovative, or efficient planning and design principles.
    - The ODP provides for tuck-under garages to minimize the impact of the existing grade on the site plan. This housing type was recommended by Staff to help reduce the amount of retaining walls and maximize the useful shared common space. The applicant has proposed to increase the total landscaped area and park space to mitigate the reduction in private yard area.
  - 4. For plans in PUD zones, any exceptions from standard code requirements or limitations are warranted by virtue of design or special amenities incorporated in the development proposal and are clearly identified on the Official Development Plan.
    - The applicant is requesting eleven exceptions with the ODP. The exceptions and justifications for the exceptions are provided on sheets 5 and 6 of Attachment 2. The exceptions either require City Council review and consideration or are being referred to the City Council for their review and consideration. The applicant has provided an additional narrative and justification in Attachment 3.

- 5. The plan is compatible and harmonious with existing public and private development in the surrounding area.
  - Staff finds that the plan is generally compatible with existing public and private development. The plan limits new vehicular access to Bradburn Boulevard but increases the walkability of the neighborhood with new sidewalks and connections. The home types and scale are limited to two stories. Setbacks are provided along the perimeter of the development giving a large amount of buffer space.
- 6. The plan provides for the protection of the development from potentially adverse surrounding influences and for the protection of the surrounding areas from potentially adverse influence from within the development.
  - The ODP provides significant setbacks, landscaping, and screening from surrounding development. Staff finds that the proposed plan provides protection from adverse influences from the surrounding area and from within the development.
- 7. The plan has no significant adverse impacts on future land uses and future development of the immediate area.
  - The proposed ODP has no significant adverse impacts on future land uses and future development. Setbacks are provided around the perimeter of the development and all access points are designed to City Standards.
- 8. The plan provides for the safe, convenient, and harmonious grouping of structures, uses, and facilities and for the appropriate relation of space to intended use and structural features.
  - The ODP proposes a new public street with two large alleys with homes gaining vehicular access from the alleys. The uses are consistent with neighboring uses and the addition of a publicly accessible park will be of great benefit to the community.
- 9. Building height, bulk, setbacks, lot size, and lot coverages are in accordance with sound design principles and practice.
  - The proposed residential lots are between 2,300 to 2,800 square feet. Setbacks are shown on sheet 9 of Attachment 2. The applicant is requesting exceptions to the design standards for setbacks, off street parking, and lot size as shown on sheets 5 and 6 of Attachment 2.
- 10. The architectural design of all structures is internally and externally compatible, in terms of shape, color, texture, forms, and materials.
  - The proposed design of the houses is shown on sheets 52 through 83 of Attachment 2. The applicant is requesting exceptions to the design standards for architecture as shown on sheets 5 and 6 of Attachment 2.
- 11. Fences, walls, and vegetative screening are provided where needed and as appropriate to screen undesirable views, lighting, noise, or other environmental effects attributable to the development.
  - The ODP proposes some use of fencing to provide screening for the development. Additional screening is provided by new landscaping. Due to the grade of the site and the proposed design, berms cannot be included with this layout. The applicant is requesting exceptions to the design standards for landscaping berms as shown on sheets 5 and 6 of Attachment 2.

- 12. Landscaping is in conformance with City Code requirements and City policies and is adequate and appropriate.
  - The proposed landscaping is in conformance with the City's Landscaping Regulations. Staff finds that if all recommended conditions are met the landscaping is adequate and appropriate.
- 13. Existing and proposed streets are suitable and adequate to carry the traffic within the development and its surrounding vicinity.
  - Staff have reviewed a traffic study for the development and find that the streets are adequate for the proposed development.
- 14. Streets, parking areas, driveways, access points, and turning movements are designed in a manner that promotes safe, convenient, and free traffic flow on streets without interruptions, and in a manner that creates minimum hazards for vehicles and pedestrian traffic.
  - The proposed streets and access points have been designed to meet the City's Engineering Standards and Specifications. The proposed access point on Bradburn Boulevard will reduce the impacts on neighbors to the north and west.
- 15. Pedestrian movement is designed in a manner that forms a logical, safe, and convenient system between all structures and off-site destinations likely to attract substantial pedestrian traffic.
  - The proposed development includes new sidewalks and pedestrian connections. Each home will be accessible by a private walk. The site plan accommodates multiple pedestrian connections to limit the distance a pedestrian would need to walk.
- 16. Existing and proposed utility systems and storm drainage facilities are adequate to serve the development and are in conformance with the Preliminary Development Plans and utility master plans.
  - The Public Works and Utilities Department and the Storm Drainage Division of the Community Development Department have reviewed the plans, Phase II Drainage Study, and Utility Study and found they can conform with the PDP and utility master plans if the recommended condition is met, see Attachment 4.
- 17. The applicant is not in default or does not have any outstanding obligations to the City.
  - The applicant is actively working to fulfill the obligations of the conditions of approval for the Preliminary Development Plan.
- (B) Failure to meet any of the above-listed standards may be grounds for denial of an Official Development Plan or an amendment to an Official Development Plan.

#### Neighborhood Meeting(s) and Public Comments

A neighborhood meeting was held virtually on April 5, 2023. The neighborhood meeting was recorded and is viewable on the City's YouTube page, where it has been viewed 101 times.

In advance of the neighborhood meeting, the applicant mailed notice of the meeting to property owners, occupants, and homeowners associations registered with the City within 1,000 feet of the

Subject Property on March 22, 2023. The meeting was also advertised on the City's website. 15 persons attended the project meeting. The applicant started the meeting with a presentation about the proposed development and staff gave an overview of the development review process.

Staff received several public comments on the proposed development and those are included in Attachment 5.

#### Summary of Staff Recommendation

Staff recommends that the Planning Commission recommend approval of the ODP, subject to the Additional Condition.

"The Additional Condition" shall mean:

Prior to recordation of the ODP and issuance of a building permit, the applicant shall submit for staff review and approval the technical corrections outlined in Attachment 4.

Any commitment made by the applicant during the required City Council public hearing shall be identified and included as an Additional Condition.

#### STRATEGIC PLAN PRIORITIES:

The City's Strategic Plan priority of ensure that Westminster offers a diverse range of amenities and activities for residents, businesses and visitors that honor the City's history and support the arts, parks, recreation, open spaces, and libraries is met by facilitating new development and providing new publicly accessible park space.

Respectfully Submitted,

John McConnell, AICP

Interim Planning Manager

#### **ATTACHMENTS:**

Attachment 1: Vicinity Map

Attachment 2: Proposed Official Development Plan

- me com

Attachment 3: Applicants Narrative

Attachment 4: Outstanding Technical Corrections

Attachment 5: Public Comment





# Uplands Parcel B-1 Vacant Land near W 84th Ave and Lowell Blvd



WESTMINSTER

0 500 1,000 2,000 Feet

City of WestminsterEngineering (GIS)/ Planning - JDS - 04-25-201

## LEGAL DESCRIPTION A REPLAT OF THE BLOCK 1 & OUTLOT A OF UPLANDS FILING NO. 2. REC NO. SURVEYOR'S CERTIFICATE , A LAND SURVEYOR REGISTERED IN THE STATE OF COLORADO. HEREBY CERTIFY THAT THE ABOVE LEGAL DESCRIPTION HAS BEEN PREPARED OR REVIEWED BY ME TO BE AN ACCURATE DESCRIPTION OF THE PROPERTY BOUNDARY. DATE REGISTERED

LAND SURVEYOR & NO.

#### PROJECT TEAM

PROPERTY OWNER / APPLICANT **CIVIL ENGINEER** WESTMINSTER NEIGHBORHOOD CAGE CIVIL ENGINEERING MIXED USE, LLC **ERIC PEARSON** MATT CHILDERS 405 URBAN ST., STE. 404 14701 PHILIPS HIGHWAY, STE. 300 LAKEWOOD, CO 80228 JACKSONVILLE, FL 32256 EPEARSON@CAGECIVIL.COM MATT.CHILDERS@DREAMFINDERSHOMES.COM

PLANNER/LANDSCAPE ARCHITECT NORRIS DESIGN **BONNIE NIZIOLEK** 1101 BANNOCK ST. **DENVER, CO 80204** 

BNIZIOLEK@NORRIS-DESIGN.COM

ARCHITECT GODDEN SUDIK ARCHITECTS PAUL BRADY 5975 SOUTH QUEBEC ST., STE. 250 CENTENNIAL, CO 80111 PBRADY@GODDENSUDIK.COM

HOME BUILDER DREAM FINDERS HOMES MATT CHILDERS 2000 N CLAY ST **DENVER, CO 80211** 

MATT.CHILDERS@DREAMFINDERSHOMES.COM

#### DEVELOPMENT TIMING & PHASING

IN THE EVENT THE DATE OF APPROVAL OF A PROPERTY'S ODP OR LATEST ODP AMENDMENT IS MORE THAN THREE (3) YEARS OLD AND NO BUILDING PERMIT HAS BEEN ISSUED, THE ODP OR AMENDED ODP SHALL BE REQUIRED TO BE SUBMITTED FOR REVIEW AND RECONSIDERATION IN ACCORDANCE WITH CITY CODE.

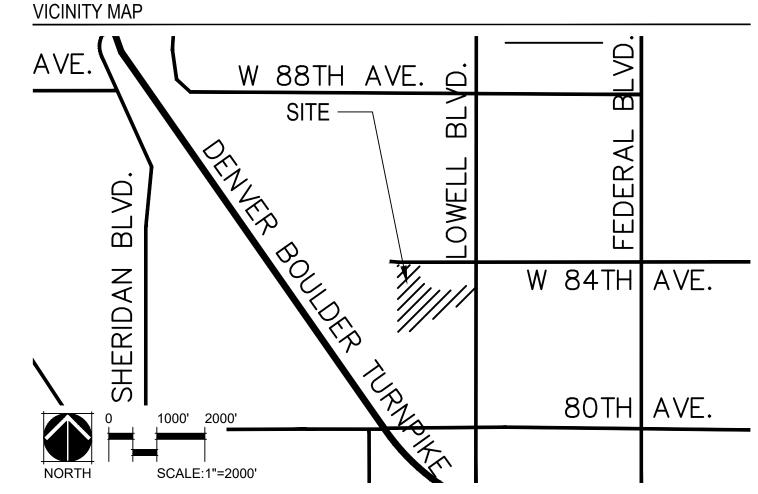
THE PROPOSED DEVELOPMENT TIMING AND PHASING FOR THIS PROJECT IS AS FOLLOWS:

• THE PROJECT WILL BE CONSTRUCTED IN A SINGLE PHASE, WITH COMPLETION OF HOMES ANTICIPATED WITHIN 5 YEARS, SUBJECT TO MARKET CONDITIONS.

#### OFFICIAL DEVELOPMENT PLAN

#### UPLANDS - FILING NO. 2 - BLOCK 1 A PLANNED UNIT DEVELOPMENT

IN THE CITY OF WESTMINSTER COUNTY OF ADAMS. STATE OF COLORADO SHEET 1 OF 87



ADJACENT ZONING, LAND USE & COMP. PLAN [	DESIGNATIONS
------------------------------------------	--------------

	ZONING	LAND USE	COMP. PLAN
PA-B(1):	PUD	VACANT	RESIDENTIAL LOW DENSITY
NORTH:	R-3, R-A	SINGLE-FAMILY RESIDENCES AND MOUNTAIN TERRACE APARTMENTS	RESIDENTIAL LOW DENSITY, SUBURBAN MULTI-FAMILY
SOUTH:	R-3	VACANT	RESIDENTIAL LOW DENSITY
EAST:	A-2 (ADAMS COUNTY)	BELLEVIEW CHRISTIAN SCHOOL, COLLEGE & SEMINARY, SINGLE FAMILY RESIDENCES	PUBLIC/QUASI PUBLIC (ADAMS COUNTY)
WEST:	R-A	SINGLE FAMILY RESIDENCES	RESIDENTIAL LOW DENSITY, NEIGHBORHOOD OFFICE

#### SHEET INDEX

1	COVER	43-47	LANDSCAPE DETAILS
2-3	SITE DATA	48	ATTACHED STANDARDS TABLE
4	NOTES	49	DETACHED STANDARDS TABLE
5-6	EXCEPTIONS	50	STREETSCAPE
7	SFA ELECTIVES	51	MAIL KIOSK/ BIKE RACK STRUCTURE
8	SFD ELECTIVES	52	PLAN 1 & 2 LOT TYPICALS
9-10	LOT TYPICALS	53-55	PLAN 1 & 2 ELEV.
11	EXISTING CONDITIONS PLAN	56	PLAN 2 & 3 LOT TYPICALS
12-13	TYPICAL SECTIONS	57-59	PLAN 2 & 3 ELEV.
14	OVERALL PLAN	60	PLAN 1 & 3 LOT TYPICALS
15	OVERALL SITE PLAN	61-63	PLAN 1 & 3 ELEV.
16-19	SITE PLAN	64-65	PLAN 1 LOT TYPICALS
20	OVERALL GRADING PLAN	66-68	PLAN 1 ELEV.
21-24	GRADING PLAN	69-70	PLAN 2 LOT TYPICALS
25	OVERALL UTILITY PLAN	71-73	PLAN 2 ELEV.
26-29	UTILITY PLAN	74-75	PLAN 3 LOT TYPICALS
30	LANDSCAPE NOTES	76-78	PLAN 3 ELEV.
31-33	LANDSCAPE SCHEDULES	79-80	PLAN 4 LOT TYPICALS
34	OVERALL LANDSCAPE PLAN	81-83	PLAN 4 ELEVATIONS
35	HYDROZONE PLAN	84-86	PHOTOMETRIC
36-41	LANDSCAPE PLAN	87	LIGHTING
42	FENCING PLAN		

**CHAIRMAN** 

CITY CLERK ATTEST: ACCEPTED BY THE CITY COUNCIL OF THE CITY OF WESTMINSTER DAY OF \_

MAYOR

ATTEST: CITY CLERK

CLERK AND RECORDER'S CERTIFICATE

RECEPTION NO.

ACCEPTED FOR FILING IN THE OFFICE OF THE COUNTY CLERK AND RECORDER OF ADAMS COUNTY AT BRIGHTON, COLORADO ON THIS , 20\_\_\_, AT \_\_\_:\_\_ O'CLOCK \_\_.M.

ADAMS COUNTY CLERK AND RECORDER

BY: DEPUTY CLERK

#### PERMITTED / PROHIBITED USES

#### PERMITTED USES:

- SINGLE-FAMILY ATTACHED (PAIRED HOME) RESIDENCES
- SINGLE-FAMILY DETACHED RESIDENCES
- PRIVATE NON-COMMERCIAL RECREATIONAL FACILITIES, PARKS AND OPEN SPACE
- TEMPORARY SALES OFFICE AND PARKING LOT
- TEMPORARY CONSTRUCTION OFFICE AND MATERIALS STORAGE

#### PROHIBITED USES:

- ACCESSORY STRUCTURES. NO ACCESSORY STRUCTURES WILL BE ALLOWED ON PRIVATE LOTS.
- ALL ACCESSORY STRUCTURES IN THE COMMON AREA SHALL BE REVIEWED AND APPROVED VIA AN ODP AMENDMENT

REFER TO THE UPLANDS PRELIMINARY DEVELOPMENT PLAN (RECEPTION #2022000055313) FOR OVERALL PERMITTED/PROHIBITED USES BY PLANNING AREA THAT ARE NOT PROPOSED WITH THIS ODP.

CASE #: PLN23-0014

**NORRIS DESIGN** 

P 303.892.1166

NORRIS-DESIGN.COM

5

2023

.70.90

DATE:

OCK A B 2 Ž ILING ILING Q

COLORAD

**WESTMINSTER**,

PLAN PMENT 2023 0 DEVELOF :D: 01.26.2 S | 23 | S V 1. 13.2 07.2 — 66 106 OFFICIAL [ PREPARE R I 1-02: C 7-03: SUB-SUB-

AND

OF 87 **COVER** 

# UPLANDS - FILING NO. 2 - BLOCK 1 A PLANNED UNIT DEVELOPMENT

IN THE CITY OF WESTMINSTER
COUNTY OF ADAMS, STATE OF COLORADO
SHEET 2 OF 87

#### LOTS & COVERAGE

SURFACE TYPE WITHIN UPLANDS PA-B(1)	AREA (SF)	% OF SITE
BUILDING AREA	148,063.1	21%
PAVING (ALLEYS / WALKS / ROADS / DRIVEWAYS)	155,667.1	22%
COMMON OPEN SPACE	312,103.0	43%
PLD AREA	103,493.5	14%
TOTAL AREA	719,326.7	100%

#### PROJECT / SITE DATA

TOTAL ODP BOUNDARY AREA:	719,326.7 SF / 16.513 AC
RESIDENTIAL UNITS PROPOSED:	82
GROSS DU PER ACRE:	4.97
MAXIMUM BUILDING HEIGHT(S) (FT):	+/- 32'-2" (PER IRC)
MINIMUM LOT SIZE:	2,300 SF / 0.05 AC

#### OVERALL UPLANDS RESIDENTIAL PRODUCT TRACKING TABLE

	TOTAL UNITS IN ODP	DETACHED UNITS IN ODP	ATTACHED UNITS IN ODP	TOTAL UNITS IN PDP	TOTAL DETACHED UNITS IN PDP (# / %)	TOTAL ATTACHED UNITS IN PDP (# / %)
PA-B(1)	82	38	44	2350	38/1.62%	44/1.87%
TOTAL:	82	38	44	2350	38/1.62%	44/1.87%

#### PARCEL B(1) - PERIMETER SITE SETBACKS

- / 11 (0 - 1 - 1 )					
	BUILDIN	IG (1)(6)	PARKING		
	REQUIRED (6)	PROVIDED	REQUIRED	PROVIDED	
FROM RIGHT-OF-WAY (FT):					
84TH AVENUE	30'	179'	25'	N/A	
LOWELL BLVD.	32'	479'	30'	N/A	
BRADBURN BLVD.	32'	44'	30'	N/A	
FROM INTERNAL PROPERTY LINES (FT):					
NORTH PROPERTY LINE (ADJACENT TO MF)	35'	61'	35'	39'	
WEST PROPERTY LINE (ADJACENT TO SFD)	50'	57'	45'	57'	
BETWEEN BUILDINGS (FT):	15'	15'	N/A	N/A	
FROM PUBLIC LAND DEDICATION (FT):	20'	32'	20'	N/A	

#### NOTES

- (1) SETBACKS ARE MEASURED FROM PERIMETER PROPERTY LINE, ROW, OR PLD (WHICHEVER IS APPLICABLE) TO PRIMARY BUILDING.
- (2) PER THE SFA DESIGN STANDARDS, THE MINIMUM SETBACK ADJACENT TO SINGLE-FAMILY DETACHED SHALL BE THE GREATER OF 40 FT. OR 1.5 X BUILDING HEIGHT AS DEFINED BY THE IRC.
- (3) PUBLIC LAND DEDICATION SETBACK (PUBLIC PARKS OR OPEN SPACE) IS MEASURED FROM TRACT OR OUTLOT TO PRIMARY BUILDING.
- (4) ENCROACHMENTS INCLUDING FENCES, WALLS, PEDESTRIAN-ORIENTED PORTIONS OF ROW (SUCH AS TREE LAWN AND WALK), AND ALLEYS ARE PERMITTED WITHIN ALL SETBACKS AS NOTED IN THE CHART ABOVE.
- (5) PORCHES MAY ENCROACH INTO PERIMETER SETBACKS, BUT MUST COMPLY WITH LOT SETBACKS DEFINED ON SHEET 7.
- (6) WHERE SFD AND SFA REQUIREMENTS DIFFER, THE HIGHER MINIMUM SETBACK HAS BEEN LISTED.

#### PARKING REQUIREMENTS

\_\_\_\_ EA-S5D1

	TYPE	UNIT COUNT	REQUIRED (OFF-STREET)	PROVIDED (OFF-STREET)*/	PROVIDED (ON-STREET)*
QEA.	OFF-STREET (2/UNIT)	4.4	88	88	0
SFA	GUEST (1/3)*	44	15	42	48
CED	DRIVEWAY (2/UNIT)*	20	76	43	
SFD	ENCLOSED (2/UNIT)	38	76	76	0
TOTAL		82	255	207	48
			TOTAL PROVIDED	25	5

\*SEE GUEST PARKING BELOW AND ENCLOSED PARKING STUDY FOR EXCEPTION REQUEST AND FURTHER JUSTIFICATION.

\*\*THE ACCESSIBLE STALL COUNT IS INCLUSIVE OF THE VAN ACCESSIBLE STALL COUNT. AS SUCH, VAN ACCESSIBLE STALLS HAVE NOT BEEN INCLUDED IN THE TOTAL. 
\*\*\*ADDITIONAL SFD SPACES MAY BE AVAILABLE VIA OPTIONAL 3-CAR GARAGES.

#### **GUEST PARKING BREAKDOWN**

	TYPE	REQUIRED	PROVIDED
ROW	OSCEOLA STREET	0	48
	STANDARD	0	41
SURFACE	ACCESSIBLE	2	2
	VAN ACCESSIBLE**	1	2
TOTAL		15 SFA / 76 SFD = 91	91
ADDITIONAL ROW PARKING	BRADBURN STREET	0	49

#### EV AND BIKE PARKING

	REQUIRED	PROVIDED
EV CHARGING	82	82
BICYCLE PARKING	21	22

NORRIS DESIGN PEOPLE - PLACEMAKING 1101 BANNOCK STREET DENVER, CO 80204 P 303.892.1166

**C** 

NORRIS-DESIGN.COM

06.07.2023

DATE:

**)** 

\_

# UPLANDS FILING NO. 2 BLOCK OFFICIAL DEVELOPMENT PLAN WESTMINSTER, COLORADO

OFFICIAL DEVELOPMENT PLAN PREPARED: 01.26.2023 *R E V I S I O N S SUB-02: 04.13.23 SUB-03: 06.07.23* 

2 OF 87 SITE DATA

#### UPLANDS - FILING NO. 2 - BLOCK 1

A PLANNED UNIT DEVELOPMENT IN THE CITY OF WESTMINSTER COUNTY OF ADAMS, STATE OF COLORADO SHEET 3 OF 87

#### PROJECT NOTES

#### PARK DEVELOPMENT FEES

THE CITY CODE (§11-6-8(C)) REQUIRES A PARK DEVELOPMENT FEE PRIOR TO ISSUANCE OF A CERTIFICATE OF OCCUPANCY FOR THE FIRST UNIT IN ANY BUILDING. A FEE OF \$1,934.00 PER SINGLE-FAMILY ATTACHED, AND \$2,378.00 PER SINGLE-FAMILY DETACHED (2023) PER DWELLING UNIT IS DUE TO THE CITY. FOR 44 PAIRED DWELLINGS AND 38 SINGLE FAMILY DWELLINGS THE TOTAL FEE IS \$175,460.00. THIS FEE AMOUNT MAY CHANGE PRIOR TO COMPLETION OF THIS PROJECT AS THE PARK FEE IS ADJUSTED ANNUALLY IN ACCORDANCE WITH THE CONSUMER PRICE INDEX (CPI) AS ESTABLISHED FOR THE DENVER METROPOLITAN AREA.

#### **SCHOOL LAND DEDICATION**

THE CITY CODE (§11-6-8(F)) REQUIRES A DEDICATION OF SCHOOL LAND OR CASH-IN-LIEU OF LAND. FOR THIS SITE, THE CITY HAS DETERMINED THAT A LAND DEDICATION WOULD NOT SERVE THE PUBLIC INTEREST. THEREFORE, A FEE IN LIEU OF THE LAND DEDICATION IS REQUIRED. THE CASH-IN-LIEU FEE IS A FIXED AMOUNT BASED ON THE TYPE OF UNIT AND IS DUE AT THE TIME OF FINAL PLAT OR AT THE TIME OF ISSUANCE OF THE BUILDING PERMIT IF A PLAT IS NOT REQUIRED. FOR SINGLE-FAMILY ATTACHED (INCLUDING FRONT LOADED, ALLEY LOADED, PAIRED HOMES, AND ADUS), A FEE OF \$468.00 PER DWELLING UNIT, AND FOR SINGLE-FAMILY DETACHED (INCLUDING FRONT LOADED, ALLEY LOADED, AND ADUS), A FEE OF \$876.00 (2023) PER DWELLING UNIT IS DUE TO THE CITY. FOR 44 PAIRED DWELLINGS AND 38 SINGLE FAMILY DWELLINGS THE TOTAL FEE IS \$53,880.00. THIS FEE AMOUNT MAY CHANGE PRIOR TO COMPLETION OF THIS PROJECT AS THE SCHOOL FEE IS ADJUSTED ANNUALLY TO KEEP PACE WITH THE REAL ESTATE MARKET AND LAND VALUES.

#### **PUBLIC ART**

NOT APPLICABLE

#### **RECOVERY COSTS**

ANY SUBSEQUENTLY OCCURRING RECOVERY COSTS SHALL BE EFFECTIVE AGAINST THE DEVELOPMENT. A RECOVERY COST IS STILL VALID AGAINST A DEVELOPMENT EVEN IF IT IS UNDISCOVERED AND/OR INADVERTENTLY OMITTED FROM THE PRELIMINARY OR OFFICIAL DEVELOPMENT PLAN.

#### **SERVICE COMMITMENTS**

MAXIMUM DENSITY OF A COMPREHENSIVE PLAN DESIGNATION, PRELIMINARY DEVELOPMENT PLAN USE, OR PREVIOUS ODP MAY NOT BE ACHIEVABLE FOR EVERY SITE DUE TO CONSTRAINTS WHICH MAY INCLUDE SERVICE RESOURCES OR INFRASTRUCTURE. THE MAXIMUM FEASIBLE DENSITY MUST BE DETERMINED BY REVIEWING COMPLETE PROJECT DATA WHEN SUBMITTED WITH EACH ODP PROPOSAL AGAINST THE CURRENT CONDITION OF KNOWN CONSTRAINTS ON THE SITE. SERVICE COMMITMENTS ARE ISSUED AT THE TIME OF BUILDING PERMIT ISSUANCE PER CITY CODE (§11-3-4(C)). SERVICE COMMITMENTS PREVIOUSLY AND EXPLICITLY PROVIDED IN DOCUMENTATION BUT NOT CONSTRUCTED NOR CONNECTED WITHIN A REASONABLE PERIOD REMAIN SUBJECT TO RESCISSION OR REDUCTION AS NECESSARY IN THE PUBLIC INTEREST.

#### PUBLIC LAND DEDICATION

PUBLIC LAND DEDICATION IS REQUIRED FOR RESIDENTIAL DEVELOPMENTS IN THE CITY. THE PUBLIC LAND DEDICATION FOR UPLANDS HAS BEEN COMPREHENSIVELY PLANNED ACROSS THE FULL 233.92 ACRE COMMUNITY.

PER THE CITY OF WESTMINSTER CODE SECTION 11-6-8-B, A MINIMUM OF 12.0 AC OF LAND PER 1,000 PEOPLE SHALL BE DEDICATED TO THE CITY AS PUBLIC LAND DEDICATION. OF THIS, A MINIMUM OF 5.0 AC OF LAND PER 1,000 PEOPLE SHALL BE DEDICATED AS PHYSICAL LAND DEDICATION ACROSS THE OVERALL PDP, WITH THE REMAINING DEDICATION TO BE PROVIDED AS CASH-IN-LIEU AT FAIR MARKET VALUE AT THE TIME OF EACH ODP.

34 ACRES OF PHYSICAL LAND DEDICATION ARE REQUIRED WITHIN UPLANDS AS DESCRIBED IN THE PDP. THIS INCLUDES A REQUIREMENT FOR 2.30 ACRES OF PHYSICAL LAND DEDICATION ON THE EASTERN SIDE OF PA-B(1):

PROJECTED POPULATION FOR THIS DEVELOPMENT IS 2.5 PERSONS PER SFA UNIT AND 3.0 PERSONS PER SFD UNIT. FOR 82 UNITS THE POPULATION IS 224 PERSONS. FOR 224 PERSONS THE PUBLIC LAND DEDICATION REQUIRED IS 2.69 ACRES. AS SHOWN IN THIS ODP, 2.376 ACRES OF PHYSICAL LAND DEDICATION IS PROVIDED WITH THIS NEIGHBORHOOD WHICH DOES NOT MEET THE REQUIREMENT FOR THE 2.69 ACRES OF PHYSICAL LAND DEDICATION FOR PA-B(1). A CASH-IN-LIEU PAYMENT FOR 0.46 ACRES OF LAND WILL BE PROVIDED WITH THE UPLANDS OVERALL INFRASTRUCTURE FINAL PLAT AND ASSOCIATED AGREEMENT(S).

#### **UPLANDS PUBLIC LAND DEDICATION TRACKING CHART:**

PARCELS	PHYSICAL PLD ACRES REQUIRED	PLD ACRES DEDICATED ODP XXX00-0000	PLD ACRES REMAINING	VIEW CORRIDOR ACRES REQUIRED	VIEW CORRIDOR ACRES DEDICATED ODP XXX00-0000	VIEW CORRIDOR ACRES REMAINING
PARCEL A	21.00 AC	0	21.00 AC	-	-	-
PARCEL B	6.06 AC	2.376	3.69 AC	3.28 AC	0	3.28 AC
PARCEL C	3.00 AC	0	3.00 AC	-	-	-
PARCEL D	4.24 AC	0	4.24 AC	3.07 AC	0	3.07 AC
PARCEL E	-	0	-	-	-	-
TOTAL	34.30 AC	2.376	31.93 AC	6.35 AC	0	6.35 AC

NOTE: PLD FOR EACH PLANNING AREA IS
BASED UPON THE PERCENTAGE OF
POPULATION FOR THE OVERALL
DEVELOPMENT AND AS DEPICTED IN THE
APPROVED UPLANDS PRELIMINARY
DEVELOPMENT PLAN. THE BELOW CHART
SHALL BE UPDATED WITH FINAL UNIT COUNTS
AT EACH SITE-SPECIFIC ODP.

#### PROJECTED POPULATION AND CASH-IN-LIEU REQUIREMENT:

PLANNING		GROSS	% OF	GROSS DENSITY	MAX.#		UNIT	S BY T	YPE		PR	OJEC <sup>-</sup>	TED POF	PULAT	ION	% OF	TOTAL PLD	PLD CASH-IN-
AREA		AND USE AREA SI		RANGE MINMAX. (DU/AC)	OF UNITS	SFD	OR	SFA	OR	MF	SFD 3.0 / UNIT	OR	SFA 2.5 / UNIT	OR	MF 2.0 / UNIT	POPULATION	ACRES REQUIRED	LIEU ACRES
PA-A(1)	RESIDENTIAL	22.24	9.51%	4.0-5.6	124	49		33		0	147		82.5		1	1.58%	2.75	0.35
PA-A(2)	RESIDENTIAL	13.98	5.98%	6.0-10.3	143	25		110		0	75		275		-	1.44%	4.20	0.32
PA-A(3)	RESIDENTIAL	20.21	8.65%	5.5-7.0	141	40		89		0	120		222.5		_	2.30%	4.11	0.51
PA-A(4)	RESIDENTIAL	13.67	5.84%	7.0-9.5	129	36		91		0	108		227.5		_	2.07%	4.03	0.45
PA-A(5)	RESIDENTIAL	18.20	7.78%	8.0-9.5	172	94		65		0	282		162.5		_	5.40%	5.33	1.19
PA-A(6)	RESIDENTIAL	23.83	10.19%	5.2-5.9	140	25		35		80	75		87.5		160	1.44%	3.87	0.32
PA-A(7)	RESIDENTIAL	18.62	7.96%	8.0-10.3	191	180		0		0	540		0		_	10.35%	6.48	2.27
PA-A(8)	RESIDENTIAL / MIXED-USE / COMMERCIAL	19.54	8.35%	20.0-25.2	491	0		49		369	0		122.5		738	13.83%	10.33	3.04
PA-B(1)	RESIDENTIAL	16.29	6.96%	4.15-5.0	82	38		44		0	114		110		_	2.11%	2.69	0.46
PA-B(2)	RESIDENTIAL	13.32	5.69%	1.0-2.0	26	26		0		0	78		_		_	1.49%	0.94	0.33
PA-C(1)	MIXED-USE / COMMERCIAL	16.32	6.98%	15.0-22.7	370	0		0		370	0		-		740	14.18%	8.88	3.12
PA-C(2)	RESIDENTIAL	13.77	5.89%	8.0-18.0	247	0				247	0		1		494	9.46%	5.93	2.08
PA-D(1)	RESIDENTIAL	19.60	8.38%	4.0-4.8	94	47		47		0	141		117.5		_	2.70%	3.10	0.59
PA-D(2)	OFFICE	3.10	1.33%	_	_	0		0		0	0		_		_	_	0.00	0.00
PA-E	PRIVATE OPEN SPACE	1.23	0.53%	_	_	0		0		0	0		_		-	-	0.00	0.00
		233.92	100.0%		2350	560		563		1066	1680		1407.5		2132	100.00%	62.63	21.98

POTENTIAL POPULATION | 5219.5

2189

NORRIS DESIGN PEOPLE - PLACEMAKING

NORRIS-DESIGN.COM

ANDS 06.07.2023

P 303.892.1166

JPLAN

DATE

COLORAD

STMINSTE

LANDS FILING NO. 2 BLOCK OFFICIAL DEVELOPMENT PLAN

OFFICIAL DEVELOPMENT PLAN
PREPARED: 01.26.2023 *R E V I S I O N S SUB-02: 04.13.23 SUB-03: 06.07.23* 

3 OF 87 SITE DATA

#### UPLANDS - FILING NO. 2 - BLOCK 1 A PLANNED UNIT DEVELOPMENT

IN THE CITY OF WESTMINSTER COUNTY OF ADAMS, STATE OF COLORADO SHEET 4 OF 87

#### OFFICIAL DEVELOPMENT PLAN (ODP) GENERAL INTENT

THE GENERAL INTENT OF THIS ODP IS TO:

MEET THE WESTMINSTER MUNICIPAL CODE REQUIREMENTS AS DESCRIBED IN SECTIONS 11-5-5: OFFICIAL DEVELOPMENT PLAN REQUIREMENTS, AND 11-5-15: STANDARDS FOR APPROVAL OF OFFICIAL DEVELOPMENT PLANS AND AMENDMENTS TO ODPS.

#### PROJECT SCOPE:

THE ODP AREA CONTAINS 16.51 ACRES BOUNDED BY BRADBURN DRIVE TO THE SOUTH, EXISTING SINGLE-FAMILY DETACHED RESIDENTIAL TO THE WEST, W. 84TH AVENUE AND AN EXISTING MULTI-FAMILY RESIDENTIAL COMMUNITY TO THE NORTH, AND LOWELL BLVD. TO THE EAST.

THE ODP PROPOSES A TOTAL OF 44 SINGLE-FAMILY ATTACHED (PAIRED) HOMES AND 38 SINGLE-FAMILY DETACHED HOMES, FOR A TOTAL OF 82 UNITS BETWEEN 60 TOTAL BUILDINGS. THIS RESULTS IN A GROSS DENSITY OF 4.97 DU/AC ON PA-B(1), CONSISTENT WITH THE COMPREHENSIVE PLAN LAND USE DESIGNATION OF R-5.

GIVEN THE STEEP TOPOGRAPHY ON THE SITE, CAREFUL CONSIDERATION HAD TO BE MADE TO ENSURE A COHESIVE AND CONNECTED LAYOUT THAT MAXIMIZED THE USABLE, FUNCTIONAL COMMON AND PARK SPACE. TO ABSORB THE EXISTING GRADE, THE NEIGHBORHOOD UTILIZES A MIX OF PATIO AND TUCK-UNDER HOMES. THE PATIO HOMES ARE TWO-STORIES, WHILE THE TUCK-UNDERS INCLUDE A TWO-STORY FRONT ELEVATION AND THREE-STORY REAR ELEVATIONS. THIS HOME TYPE ALLOWS THE GRADE TO BE ABSORBED ALONG THE SIDES OF THE HOME, MINIMIZING THE IMPACT OF GRADE CHANGE. THE TUCK-UNDER HOMES ABSORB THE GRADE ALONG THE SIDES OF THE HOMES, REDUCING THE AMOUNT OF RETAINING WALLS AND STAIRS ACROSS THE NEIGHBORHOOD, WHILE ENHANCING THE PEDESTRIAN EXPERIENCE ALONG STREETS.

ALL THE HOMES ARE ALLEY-LOADED AND TYPICALLY FRONT PUBLIC STREETS, PUBLICLY-ACCESSIBLE PRIVATE PARKS, PERIMETER OPEN AREAS, OR PUBLIC LAND DEDICATION. EACH HOME IS EQUIPPED WITH A TWO-CAR ATTACHED GARAGE; ADDITIONAL PARKING IS PROVIDED ON THE PROPOSED LOCAL STREET, BRADBURN DRIVE AND IN DESIGNATED OFF-STREET PARKING AREAS.

THE PROPOSED NEIGHBORHOOD INCLUDES A 2.37 ACRE SITE FOR PUBLIC LAND DEDICATION AT THE NORTHWEST CORNER OF LOWELL BOULEVARD AND BRADBURN BOULEVARD, CONSISTENT WITH THE UPLANDS PDP. THERE IS ALSO A 1.3 ACRE PRIVATE PARK CENTRAL TO THE NEIGHBORHOOD.

#### STANDARD STATEMENTS

- A. THE PROJECT OWNER/DEVELOPER AND ASSIGNS ARE RESPONSIBLE FOR ENSURING THAT ALL CONSTRUCTION DRAWINGS AND DOCUMENTS COMPLY WITH ALL REQUIREMENTS OF THE ODP. THE PROJECT OWNER/DEVELOPER SHALL BE HELD RESPONSIBLE FOR ANY CONSTRUCTION AND GRADING COMPLETED THAT DOES NOT COMPLY WITH THE APPROVED ODP AND SHALL BE REQUIRED TO MAKE ALL MODIFICATIONS NECESSARY TO BRING THE PROJECT IN COMPLIANCE WITH THE ODP.
- B. THE FINAL PLAT FOR THIS PROJECT MUST BE SUBMITTED FOR CITY APPROVAL WITHIN TWELVE (12) MONTHS OF THE APPROVAL DATE OF THIS OFFICIAL DEVELOPMENT PLAN.
- C. CITY USE TAX FOR PUBLIC IMPROVEMENTS WILL BE REQUIRED TO BE PAID PRIOR TO THE ISSUANCE OF THE NOTICE TO PROCEED FOR THE PUBLIC IMPROVEMENTS, AND CITY USE TAX FOR PRIVATE IMPROVEMENTS WILL BE REQUIRED TO BE PAID PRIOR TO THE ISSUANCE OF THE BUILDING PERMIT.
- THE DESIGN OF PROPOSED CITY UTILITY LINES AND THE WIDTH OF THEIR RESPECTIVE EASEMENTS ARE PRELIMINARY AND MAY CHANGE DURING THE CONSTRUCTION DRAWING PHASE.

#### STANDARD STATEMENTS, CONT.

- E. ALL PUBLIC WATER, STORM SEWER AND SANITARY SEWER MAINS AND APPURTENANCES LOCATED IN PUBLIC ROW OR UTILITY EASEMENTS SHALL BE MAINTAINED BY THE CITY OF WESTMINSTER PUBLIC WORKS DEPARTMENT. THE CITY IS NOT RESPONSIBLE FOR REPAIR OR REPLACEMENT OF PAVEMENT. CURB AND GUTTER, LANDSCAPING OR ANY OTHER PRIVATE IMPROVEMENTS WITHIN UTILITY EASEMENTS DAMAGED DURING UTILITY REPAIR OR MAINTENANCE.
- F. UTILITY BOXES ARE TO BE INSTALLED IN THE LOCATION(S) SHOWN ON THIS ODP. ANY PROPOSED REVISIONS TO THE LOCATION(S) SHOWN ON THIS ODP SHALL REQUIRE AN ODP AMENDMENT PRIOR TO THE INSTALLATION OF THE BOXES, AND THE CITY'S APPROVAL OF SUCH AN AMENDMENT MAY BE CONDITIONAL UPON THE PROVISION OF ADDITIONAL SCREENING (E.G. MASONRY WALL AND/OR LANDSCAPING).
- G. THE INSTALLATION AND/OR MAINTENANCE OF ANY AND ALL DRAINAGE IMPROVEMENTS NEEDED TO SERVE THIS SITE, INCLUDING BUT NOT LIMITED TO OFFSITE STORM DRAINAGE DETENTION FACILITIES IS AND REMAINS FOREVER THE RESPONSIBILITY OF THE OWNER, ITS HEIRS, SUCCESSORS AND ASSIGNS AND WILL NOT BECOME THE PROPERTY OR MAINTENANCE RESPONSIBILITY OF THE CITY OF WESTMINSTER WITH THE EXCEPTION OF DESIGNATED REGIONAL STORMWATER OR WATER QUALITY FACILITIES.
- H. THE PROPERTY OWNER WILL CONVEY TO THE CITY ALL RIGHTS TO NON-TRIBUTARY WATER UNDERLYING THIS PROJECT OWNED BY SAID OWNER, AS WELL AS EASEMENTS FOR ACQUISITION OF SUCH WATER AS PART OF THE FINAL PLAT.
- STORM DRAINAGE SHALL ONLY BE DISCHARGED ONTO OR ACROSS PUBLIC LAND AS DESCRIBED IN THE APPROVED DRAINAGE STUDY.
- J. ANY NEW FACILITY OR MODIFICATIONS TO AN EXISTING DEVELOPMENT THAT RESULT IN ADDITIONAL WATER USE INCLUDING BUILDING FIXTURES, LANDSCAPE, IRRIGATION OR OTHER WATER USE CATEGORY WILL REQUIRE A REVIEW OF EXISTING AND PROPOSED WATER USE PROJECTIONS. THIS REVIEW MAY RESULT IN AN INCREASE IN TAP FEES.
- K. CITY WILL INSTALL, AT DEVELOPER'S EXPENSE, ALL TRAFFIC CONTROL DEVICES REQUIRED. INCLUDING STREET NAME SIGNS.
- L. PUBLIC STREET LIGHTS WILL BE INSTALLED, AS DESIGNED BY XCEL ENERGY, IN ACCORDANCE WITH THE CURRENT DESIGN STANDARDS, EMPLOYED BY XCEL ENERGY AND APPROVED BY THE CITY OF WESTMINSTER. AT THE DEVELOPER'S EXPENSE.
- M. ALL LIGHTING WILL BE DIRECTED DOWNWARD, FULL CUTOFF AND SHIELDED. THE PHOTOMETRIC PLAN WILL SHOW NO LIGHT TRESPASS TO RESIDENTIAL PROPERTIES, AND MINIMAL OFF SITE FOR OTHER PROPERTY.
- N. ALL ROOFTOP EQUIPMENT ON THE BUILDING WILL BE SCREENED TO ITS FULL HEIGHT AND DESIGNED AS AN INTEGRAL PART OF THE BUILDING ARCHITECTURE.
- O. ALL WATER FEATURES MUST BE FUNCTIONAL AND OPERATE ANNUALLY AT LEAST FROM MAY 1 THROUGH SEPTEMBER 30.
- P. ALL SIGNAGE PROPOSED / INSTALLED WILL COMPLY WITH THE WESTMINSTER MUNICIPAL CODE SIGNAGE REGULATIONS AND THIS ODP AND MUST BE SEPARATELY REVIEWED AND PERMITTED WITH A VALID SIGN PERMIT. SIGNAGE LOCATIONS SHOWN ON BUILDING ELEVATIONS ARE FOR ILLUSTRATIVE PURPOSES ONLY WITH THE INTENT OF PROVIDING ACCEPTABLE LOCATIONS WHERE SIGNAGE CAN BE BEST INTEGRATED INTO THE ARCHITECTURE OF THE BUILDING. THESE LOCATIONS ARE INTENDED TO

#### STANDARD STATEMENTS, CONT.

PROVIDE OPTIONS FOR THE BUILDING'S END-USER TO CONSIDER WHEN APPLYING FOR WALL SIGN PERMITS WITH THE UNDERSTANDING THAT THE CITY'S SIGN CODE MAY FURTHER RESTRICT THE MAXIMUM AREA. LOCATION. AND NUMBER OF PROPOSED SIGNS.

- Q. NO TEMPORARY OR PERMANENT ACCESS WILL BE ALLOWED ON, ADJACENT TO, FROM, OR ACROSS PUBLIC OPEN SPACE AND PUBLIC PARKS, EITHER EXISTING OR LAND TO BE DEDICATED. AS PART OF THE DEVELOPMENT PROJECT.
- R. FENCING SHALL BE INSTALLED ON THE PRIVATE SIDE OF THE PROPERTY LINE ADJACENT TO PUBLIC LANDS, EITHER EXISTING OR LAND TO BE DEDICATED AS PART OF THE DEVELOPMENT PROJECT, PRIOR TO ANY CONSTRUCTION AND GRADING ACTIVITY. TEMPORARY FENCING IS TO BE MAINTAINED AND SHALL BE REMOVED UPON COMPLETION OF CONSTRUCTION. PUBLIC LAND SHALL NOT BE DISTURBED.
- S. DURING THE CONSTRUCTION PROCESS, THE DEVELOPER AND/OR BUILDER WILL PROVIDE EMERGENCY ACCESS ROADWAYS TO WITHIN 150' OF ALL BUILDINGS AND STRUCTURES, PRIOR TO WALL CONSTRUCTION OR BY SUCH TIME THAT COMBUSTIBLES ARE BROUGHT ON SITE. ANY TEMPORARY ACCESS WILL BE CONSTRUCTED USING A MINIMUM OF 8" OF BASE COURSE AND A SUFFICIENT AMOUNT OF "ALL-WEATHER" SURFACE MATERIAL THAT WILL SUPPORT THE LOAD OF FIRE APPARATUS.
- DEVELOPER AND BUILDER SHALL PATROL ON A WEEKLY BASIS THE PUBLIC AND OTHER LANDS ADJACENT TO THE DEVELOPMENT DURING THE CONSTRUCTION PROCESS, AND REMOVE CONSTRUCTION DEBRIS TO KEEP THE ADJACENT LANDS CLEAN AND SAFE.
- U. ADDITIONAL PROJECT NOTES MAY BE FOUND THROUGHOUT THE ODP, INCLUDING STANDARD NOTES FOR LANDSCAPING AND IRRIGATION.
- TRASH PICK-UP WILL BE PROVIDED BY A PRIVATE REFUSE COLLECTION COMPANY HIRED BY THE FUTURE HOA. TRASH BINS WILL BE STORED IN THE GARAGE AND THE BINS WILL BE PLACED ON THE DRIVEWAY PAD AT THE ALLEY ON COLLECTION DAY.

#### **NORRIS** DESIGN P 303.892.1166

NORRIS-DESIGN.COM

5 K

2023

07.

.90

DATE:

Y ₹ V O  $\mathcal{Q}$  $\mathbf{m}$ 2 Z O C Ž Q 3 O AND

COLORAD

STMINSTER,

WE

DEVELOPMENT F ED: 01.26.2023 0 S | 23 V 1 13.2 07.2 . 1 06. OFFICIAL [ PREPAREL 

 $\Box$ 

OF 87 **NOTES** 

SUB-

#### UPLANDS - FILING NO. 2 - BLOCK 1

A PLANNED UNIT DEVELOPMENT
IN THE CITY OF WESTMINSTER
COUNTY OF ADAMS, STATE OF COLORADO
SHEET 5 OF 87

#### **DESIGN EXCEPTIONS**

THE FOLLOWING TEXT LISTS THE EXCEPTIONS REQUESTED IN UPLANDS FILING NO. 2 - BLOCK 1. THESE EXCEPTIONS TO THE WESTMINSTER MUNICIPAL CODE AND DESIGN STANDARDS ARE SUPPORTED BY THE INTENTIONAL FLEXIBILITY DESCRIBED IN THE PUD ZONE DISTRICT THAT GIVES THE CITY THE ABILITY TO UPDATE THESE CODES AND STANDARDS. THESE EXCEPTIONS ARE NECESSARY TO COMPLY WITH THE VISION FOR UPLANDS AND PROVIDE MUCH NEEDED HOUSING DIVERSITY WITHIN THE CITY OF WESTMINSTER; THEY ARE CONSISTENT WITH BEST PRACTICES IN NEIGHBORHOOD DESIGN IN MUNICIPALITIES ACROSS THE FRONT RANGE. SUPPORTING DOCUMENTS INCLUDE:

- 2013 COMPREHENSIVE PLAN THE LAND USE DESIGNATION FOR THIS PLANNING AREA WAS AMENDED TO ALLOW FOR A LARGER VARIETY OF HOUSING TYPES
- 2017 HOUSING NEEDS ASSESSMENT THIS STUDY INCLUDES RECOMMENDATIONS TO ACCOMMODATE A VARIETY OF HOUSING CHOICES AND PRICE POINTS; BUILDING SMALLER HOMES ON SMALLER LOTS TO CREATE AN INCREASE IN SUPPLY WHILE REDUCING THE AMOUNT OF LAND EACH HOMEOWNER NEEDS TO PURCHASE THEREBY LOWERING THE OVERALL COST; AND ENABLING GREATER DIVERSITY OFFERED BY NEW CONSTRUCTION.
- WESTMINSTER MUNICIPAL CODE (WMC) THE SITE IS ZONED PUD; PER CODE, THIS ZONE DISTRICT IS INTENDED TO REFLECT MAXIMUM DESIGN FREEDOM TO FULLY UTILIZE THE PHYSICAL CHARACTERISTICS OF THE SITE, TO PROVIDE FOR DIVERSIFICATION AND FLEXIBILITY IN HOUSING TYPES, HOUSING PRICES AND OVERALL DESIGN AND TO ENCOURAGE HIGHER QUALITY DEVELOPMENT THAN POSSIBLE UNDER TRADITIONAL STANDARD ZONING REGULATIONS.
- PRELIMINARY DEVELOPMENT PLAN (PDP) THE APPROVED PDP INCLUDES
   PLANNING PRINCIPLES THAT ENCOURAGE COMPACT, WALKABLE DEVELOPMENT
   ALONG WITH DIVERSE HOUSING TYPES AND SIZES

#### **OFF-STREET PARKING:**

**STANDARD: -**SFA (WMC 11-7-4-B-2-II): OFF-STREET GUEST PARKING REQUIREMENT OF 1 SPACE/3 UNIT (15 SPACES)

-SFD (WMC 11-7-4-B-2-I AND DS-5C): DRIVEWAY GUEST PARKING REQUIREMENT OF 2 SPACES/UNIT (76 SPACES)

**REQUEST:** UPLANDS REQUESTS THE EQUIVALENT NUMBER OF SPACES BE PROVIDED THROUGH A COMBINATION OF OFF-STREET SURFACE SPACES AND ON-STREET (INTERNAL LOCAL ROADS) PARALLEL SPACES. UPLANDS PROVIDES 50 PARALLEL SPACES ALONG OSCEOLA STREET AND 42 OFF-STREET SURFACE SPACES.

JUSTIFICATION: THIS EXCEPTION DOES NOT REDUCE THE QUANTITY OF PARKING SPACES PROVIDED, BUT SIMPLY ALLOWS FOR THESE SPACES TO BE PROVIDED THROUGH A COMBINATION OF OFF-STREET SURFACE SPACES AND ON-STREET SPACES (LOCATED ON INTERNAL LOCAL ROADS).

COMP PLAN: THIS EXCEPTION REQUEST ALIGNS WITH THE 2013 COMP PLAN TO INCREASE HOUSING DIVERSITY; THE PROPOSED NEIGHBORHOOD INCLUDES COMPACT ALLEY-LOADED HOMES THAT IMPROVE UPON THE OUTDATED SUBURBAN GARAGE AND VEHICLE-DOMINATED HOME TYPE THAT REQUIRES FULL LENGTH DRIVEWAYS.

WMC: THIS EXCEPTION REQUEST ALIGNS WITH THE WMC BY ENCOURAGING 'ADEQUATE PARKING FOR LAND USES IN WESTMINSTER WITHOUT CREATING EXCESS VACANT PARKING' AND PROVIDES FOR 'DIVERSIFICATION AND FLEXIBILITY IN HOUSING TYPES, HOUSING PRICES, AND OVERALL DESIGN' THROUGH THE USE OF ALLEY-LOADED HOMES (DIVERSITY AND FLEXIBILITY IN HOUSING TYPES) ON SMALLER LOTS (DIVERSITY AND FLEXIBILITY IN HOUSING PRICES). THE PROPOSED ALLEY-LOADED DESIGN IS MORE CONSISTENT WITH A NEO-TRADITIONAL NEIGHBORHOOD WHERE GARAGES ARE ONLY ACCESSIBLE FROM THE ALLEY THAN A STANDARD SUBURBAN NEIGHBORHOOD. FINALLY, THE INCLUSION OF ON-STREET PARKING ADDS NATURAL FRICTION TO THE STREET THAT HELPS SLOW TRAFFIC AND ENCOURAGE MORE PEDESTRIAN MOVEMENTS (DIVERSITY AND FLEXIBILITY IN OVERALL DESIGN).

OTHER: THIS EXCEPTION REQUEST IS FURTHER SUPPORTED IN THE PARKING STUDY, INCLUDED WITH THIS SUBMITTAL.

#### PROXIMITY TO ADJACENT USES (SETBACKS):

**STANDARD:** -SFA (DS-1C): WITHIN THE REQUIRED SETBACK AREAS FROM THE PROPERTY LINES, A PERMANENT 35-FOOT LANDSCAPE AREAS SHALL BE PROVIDED ALONG EACH PROPERTY LINE. NO DETENTION AREAS ARE PERMITTED IN THIS AREA. **REQUEST:** UPLANDS REQUESTS THE DETENTION POND BE LOCATED WITHIN THE 35' SETBACK.

JUSTIFICATION: THIS EXCEPTION ONLY APPLIES TO THE DETENTION POND; ALL PERIMETER BUILDING AND PARKING SETBACKS ARE MET FOR THE NEIGHBORHOOD. STORMWATER DETENTION REQUIRES THE LOWEST POINT OF ELEVATION TO BE FULLY FUNCTIONAL. DUE TO THE EXISTING TOPOGRAPHY OF THE SITE (STEEPLY SLOPING DOWN TO 84<sup>TH</sup>), THE POND COULD NOT BE RELOCATED WITHIN THE NEIGHBORHOOD AND EFFECTIVELY CAPTURE ON-SITE RUNOFF. LANDSCAPING IS PROVIDED IN BOTH THE DETENTION POND AND LANDSCAPE BUFFER SOUTH OF 84<sup>TH</sup>, MEETING THE INTENT OF PROVIDING COMPATIBLE LAND USES AND MAINTAINING AESTHETIC QUALITY.

WMC: THIS EXCEPTION REQUEST ALIGNS WITH THE WMC BY PERMITTING 'THE DEVELOPER AN OPPORTUNITY TO MORE FULLY UTILIZE THE PHYSICAL CHARACTERISTICS OF THE SITE THROUGH...THE ABSENCE OF SETBACK AND BULK RESTRICTIONS'. IN THE CONTEXT OF THIS SITE'S TOPOGRAPHY, LOCATING THE DETENTION POND AT THE NORTH END OF THE SITE MAKES THE BEST USE OF THE LAND. IT ALLOWS THE NATURAL DRAINAGE TO FUNCTION FOR THIS NEIGHBORHOOD WHILE ALSO IMPROVING THE DRAINAGE CONDITIONS FOR THE EXISTING HOMES TO THE WEST.

#### PROXIMITY TO ADJACENT USES (SCREENING):

**STANDARD:** -SFA (DS-1D): EARTH BERMING (3'-6" MIN. HEIGHT) WITH A MAXIMUM SLOPE OF 4:1 WITH EVERGREEN AND DECIDUOUS TREES AND SHRUBS SHALL BE REQUIRED IN THE SETBACK AREAS ALONG PUBLIC STREETS AND BETWEEN DIFFERENT LAND USES INCLUDING OTHER TYPES OF RESIDENTIAL USE.

**REQUEST:** ALONG PUBLIC STREETS, UPLANDS REQUESTS NO BERMS TO PROMOTE A PEDESTRIAN FRIENDLY AND ACTIVATED STREETSCAPE. ALONG ADJACENT RESIDENTIAL LAND USES, UPLANDS REQUESTS THE EXISTING AND PROPOSED FENCING, TOPOGRAPHY AND LANDSCAPING BE USED TO PROVIDE TRANSITIONS.

JUSTIFICATION: THIS EXCEPTION REMOVES BERMS THAT WOULD OTHERWISE BLOCK THE PROPOSED HOMES FROM THE ADJACENT STREETS. THE PROPOSED ALLEY-LOADED HOME TYPE WITH FRONT DOORS AND PATIOS FRONTING THE STREET ENCOURAGES PEDESTRIAN ACTIVATION ALONG THE PERIMETER STREETS.

THE PROPOSED EXCEPTION PROMOTES ALTERNATIVE SOLUTIONS FOR TRANSITIONS TO ADJACENT EXISTING RESIDENTIAL LAND USES:

- SFD TO WEST: THE EXISTING NEIGHBORHOOD HAS A 6' SCREEN FENCE ALONG THE UPLANDS WEST PROPERTY LINE, PROVIDING SCREENING BETWEEN THE EXISTING AND PROPOSED HOMES. A SWALE IS PROPOSED ALONG THE WESTERN PROPERTY LINE, CAPTURING THE DRAINAGE FROM THE PROPOSED HOMES AND DIVERTING IT TO THE DETENTION POND, INSTEAD OF TO THE ADJACENT HOMES' YARDS. ADDING A BERM IN THIS LOCATION WOULD NEGATE THIS DRAINAGE IMPROVEMENT. LANDSCAPING IS PROPOSED ALONG THE WESTERN PROPERTY LINE TO PROVIDE ADDITIONAL SCREENING.
- MF TO NORTHEAST: A BERM EXISTS ALONG THE SHARED PROPERTY LINE BETWEEN THE EXISTING AND PROPOSED NEIGHBORHOODS. THIS TRANSITION IS ENHANCED THROUGH A 6' FENCE ALONG THE SHARED PROPERTY LINE ALONG WITH ENHANCED LANDSCAPE MATERIAL BETWEEN EXISTING AND PROPOSED HOMES.

WMC: THIS EXCEPTION REQUEST ALIGNS WITH THE WMC BY PROVIDING FOR 'DIVERSIFICATION AND FLEXIBILITY IN HOUSING TYPES...AND OVERALL DESIGN' AND 'ENCOURAGE HIGHER QUALITY DEVELOPMENT' BY ACTIVATING THE ADJACENT STREETS THROUGH ALLEY-LOADED PEDESTRIAN FRIENDLY HOMES INSTEAD OF THE OUTDATED SUBURBAN GARAGE AND VEHICLE-DOMINATED HOME TYPE THAT NEEDS TO BE SCREENED FROM ADJACENT STREETS. ADDITIONALLY, IT 'PERMITS THE DEVELOPER AN OPPORTUNITY TO MORE FULLY UTILIZE THE PHYSICAL CHARACTERISTICS OF THE SITE THROUGH...THE ABSENCE OF SETBACK AND BULK RESTRICTIONS' BY ALLOWING THE EXISTING PHYSICAL CONDITIONS ALONG WITH IMPROVED DRAINAGE AND LANDSCAPE SOLUTIONS TO CREATE THESE TRANSITIONS.

#### LOT SIZE:

**STANDARD:** -SFA (DS-11C): FRONT AND SIDE (WHEN ABUTTING STREET) SETBACK - 25'; REAR SETBACK - 25'

-SFD (DS-10):FRONT AND SIDE (WHEN ABUTTING STREET) SETBACK FOR LIVING SPACE - 25; FRONT PORCH SETBACK (NO LIVING SPACE PERMITTED ABOVE PORCH) - 14'; SIDE INTERNAL SETBACK - 10'; REAR GARAGE SETBACK - 20'; REAR SETBACK - 25 **REQUEST:** UPLANDS REQUESTS THE FOLLOWING SETBACKS:

-SFA: FRONT SETBACK TO LIVING AREA - 12'; FRONT SETBACK TO PORCH - 8'; SIDE CORNER SETBACK - 12.5'; REAR SETBACK - 7'

-SFD: FRONT SETBACK TO LIVING AREA - 12'; FRONT SETBACK TO PORCH (NO LIVING SPACE PERMITTED ABOVE PORCH) - 8'; SIDE INTERNAL SETBACK - 7.5'; REAR SETBACK - 7'

**JUSTIFICATION:** THIS EXCEPTION APPLIES TO THE NOTED INTERNAL ON-LOT BUILDING SETBACKS; ALL PERIMETER BUILDING SETBACKS ARE MET FOR THE NEIGHBORHOOD.

COMP PLAN: THIS EXCEPTION REQUEST ALIGNS WITH THE 2013 COMP PLAN TO INCREASE HOUSING DIVERSITY, PROVIDE A DENSITY TRANSITION FROM EXISTING HOMES AND CLUSTER HOUSING WHILE PROVIDING PUBLIC LAND DEDICATION AND PRESERVING VIEW CORRIDORS. THE PROPOSED NEIGHBORHOOD INCLUDES MORE COMPACT ALLEY-LOADED HOMES THAT IMPROVE UPON THE OUTDATED SUBURBAN GARAGE AND VEHICLE-DOMINATED HOME TYPE THAT REQUIRES FULL LENGTH DRIVEWAYS. THE PROPOSED LAYOUT CREATES A DENSITY TRANSITION BY MEETING ALL REQUIRED PERIMETER BUILDING SETBACKS AND ONLY REQUESTING SETBACK REDUCTIONS INTERNAL TO THE NEIGHBORHOOD. FINALLY, THE PROPOSED NEIGHBORHOOD CLUSTERS THE HOMES INTERNAL TO THE SITE, ALLOWING FOR PUBLIC LAND DEDICATION AND PRESERVING OF THE VIEW CORRIDOR LOCATION SOUTH OF BRADBURN. THESE REDUCED SETBACKS MINIMIZE THE AMOUNT OF LAND REQUIRED TO BUILD THE PROPOSED HOMES AND ALLOW FOR LARGER PUBLICLY ACCESSIBLE PRIVATE PARK SPACES (9% PROVIDED - 4% IS REQUIRED AND ELECTIVE POINTS ARE GIVEN ONLY UP TO 6%). ADDITIONALLY, THE PROPOSED NEIGHBORHOOD PLAN STILL MEETS AND EXCEEDS LANDSCAPE AND PLAY REQUIREMENTS:

- LANDSCAPE AREA (40% REQUIRED, 48% PROVIDED)
- PRIVATE PARK AREA (4% REQUIRED; MORE THAN 9% PROVIDED)
- OPEN PLAY AREA (1% OF PRIVATE PARK REQUIRED, 3.3% OF PRIVATE PARK AREA PROVIDED)
- PLAYGROUND AREA (0.5% OF SITE REQUIRED, 1.1% OF PROVIDED)

WMC: THIS EXCEPTION REQUEST ALIGNS WITH THE WMC BY PROVIDING FOR 'DIVERSIFICATION AND FLEXIBILITY IN HOUSING TYPES, HOUSING PRICES, AND OVERALL DESIGN' THROUGH THE USE OF MORE COMPACT, ALLEY-LOADED HOMES (DIVERSITY AND FLEXIBILITY IN HOUSING TYPES) ON SMALLER LOTS (DIVERSITY AND FLEXIBILITY IN HOUSING PRICES). THE REDUCED SETBACKS 'ENCOURAGE HIGHER QUALITY DEVELOPMENT' BY ACTIVATING THE ADJACENT STREETS THROUGH ALLEY-LOADED PEDESTRIAN FRIENDLY HOMES THAT ENGAGE THE STREETS AND ADJACENT PUBLIC SPACES AND PROMOTE COMMUNITY INTERACTION.

2017 HOUSING NEEDS ASSESSMENT AND OTHER: THE REDUCED SETBACKS ALSO ALIGN WITH CITY-WIDE GOALS AND POLICIES RELATED TO WATER AND HOUSING. THE REDUCED LOT SIZES REDUCE THE POTENTIAL IRRIGATED AREA OF EACH LOT, PROMOTING RESPONSIBLE WATER USE AND LOWERING THE COMMUNITY'S OVERALL WATER FOOTPRINT. THE 2017 HOUSING NEEDS ASSESSMENT IDENTIFIED A DROP IN THE ABILITY FOR RESIDENTS TO BECOME HOMEOWNERS IN WESTMINSTER. THESE MORE COMPACT HOMES ON SMALLER LOTS PROVIDE NEW 'MISSING MIDDLE' HOUSING OPTIONS FOR WESTMINSTER RESIDENTS AT A LOWER RELATIVE COST THAN NEW SFD HOMES ON LARGER LOTS THAT MAKE UP MUCH OF THE CITY'S FOR-SALE HOUSING INVENTORY OR WOULD BE REQUIRED TO COMPLY WITH THIS STANDARD. THE NEEDS ASSESSMENT PROVIDES A RECOMMENDATION TO 'INCREASE THE DIVERSITY OF HOUSING AVAILABLE FOR PURCHASE' AND SUGGESTS BOTH CONSTRUCTION OF INFILL HOUSING AND GREATER DIVERSITY OF NEW CONSTRUCTION TO SERVE WESTMINSTER RESIDENTS.

#### NORRIS DESIGN PEOPLE - PLACEMAKING 1101 BANNOCK STREET DENVER, CO 80204

NORRIS-DESIGN.COM

ANDS.

DATE:

JPLANDS FILING NO. 2 BLOCK
OFFICIAL DEVELOPMENT PLAN

COLORAD

OFFICIAL DEVELOPMENT PLAN
PREPARED: 01.26.2023 *R E V I S I O N S SUB-02: 04.13.23 SUB-03: 06.07.23* 

5 OF 87 EXCEPTIONS

#### UPLANDS - FILING NO. 2 - BLOCK 1

A PLANNED UNIT DEVELOPMENT IN THE CITY OF WESTMINSTER COUNTY OF ADAMS, STATE OF COLORADO SHEET 6 OF 87

#### **DESIGN EXCEPTIONS**

#### **OFF-STREET PARKING SETBACKS:**

STANDARD: -SFA (DS-11E): PARKING LOT SETBACK FROM INTERIOR PROPERTY LINES - 15'

**REQUEST:** UPLANDS REQUESTS A MINIMUM SETBACK BETWEEN SFA PROPERTY LINES AND PARKING LOTS OF 4'.

JUSTIFICATION: THIS EXCEPTION APPLIES TO THE SMALL-GROUPED OFF-STREET GUEST PARKING SPACES SPRINKLED THROUGHOUT THE NEIGHBORHOOD. THE DESIGN STANDARD IS INTENDED TO PROVIDE LANDSCAPE BUFFERS FROM LARGER PARKING LOTS. THE PROPOSED PARKING SPACES ARE PURPOSEFULLY LOCATED NEAR THE PROPOSED HOMES TO BE EASILY ACCESSIBLE BY GUESTS. A TOTAL OF 18 OF THE PROPOSED SURFACE PARKING SPACES ARE LESS THAN 15' FROM THE PROPOSED SFA LOT LINES. 14 OF THESE 18 SPACES ARE ORIENTED AS PULL-IN SPACES DIRECTLY ADJACENT AND PARALLEL TO PROPOSED GARAGES (PARKING USE NEXT TO PARKING USE), NEGATING THE NEED TO BUFFER ONE USE FROM THE OTHER. ADDITIONALLY, THIS REQUEST IS MINIMIZED BY PROVIDING ADDITIONAL GUEST PARKING ALONG THE INTERNAL LOCAL STREETS.

WMC: THIS EXCEPTION REQUEST ALIGNS WITH THE WMC BY PROVIDING FOR 'DIVERSIFICATION AND FLEXIBILITY...OVERALL DESIGN' THROUGH THE USE OF MORE COMPACT, ALLEY-LOADED HOMES. THE REDUCED SETBACKS 'ENCOURAGE HIGHER QUALITY DEVELOPMENT' BY PLACING PARKING OPTIONS OFF ALLEYS AND NEAR HOMES WHILE ACTIVATING THE ADJACENT STREETS THROUGH PEDESTRIAN FRIENDLY HOMES THAT ENGAGE THE STREETS AND ADJACENT PUBLIC SPACES AND PROMOTE COMMUNITY INTERACTION

#### **ROOF DESIGN:**

STANDARD: -SFA (DS-1E): A ROOF PITCH OF 5 IN 12 OR GREATER SHALL BE PROVIDED ON ALL BUILDINGS.

REQUEST: UPLANDS REQUESTS A MINIMUM ROOF PITCH OF 4 IN 12 FOR THE MINOR ROOFS ON ALL SFA HOMES. 5 IN 12 MINIMUM PITCH WILL BE PROVIDED ON ALL MAIN ROOFS.

JUSTIFICATION: THIS EXCEPTION APPLIES TO THE COVERED PORCH ROOF AND SHED ROOFS ON ALL SFA PAIRED HOMES. ALL COVERED PORCH ROOF PITCHES HAVE A 4 IN 12 PITCH ACCOMMODATE EGRESS WINDOW REQUIREMENTS ABOVE THE PORCH ROOF. THE SHED ROOFS (ONLY APPLY TO THE MID-CENTURY STYLE) ARE A LOWER PITCH TO FIT WITH THE MID-CENTURY ARCHITECTURAL STYLE. ALL MAJOR ROOFS ON THE UPPER FLOOR WILL BE 5 IN 12 MINIMUM.

WMC: THIS EXCEPTION REQUEST ALIGNS WITH THE WMC BY PROVIDING FOR 'DIVERSIFICATION AND FLEXIBILITY...OVERALL DESIGN' THROUGH THE USE OF MINOR MODIFICATIONS TO THE ROOF PITCH TO PROVIDE BEDROOMS WITH SAFE EGRESS AND, IN SOME CASES, MATCH THE MID-CENTURY STYLE OF ONE ELEVATION TYPE.

#### **GARAGE SIZE:**

STANDARD: -SFA (DS-2A) MINIMUM GARAGE DEPTH - 22'. EXCLUDING ALL POSSIBLE AREAS OF STAIR LOCATIONS

-SFD (DS-3B) MINIMUM GARAGE DEPTH - 22', EXCLUDING ALL POSSIBLE AREAS OF STAIR LOCATIONS

REQUEST: UPLANDS REQUESTS A MINIMUM GARAGE DEPTH OF 22' TO INCLUDE ALL POSSIBLE AREAS OF STAIR LOCATIONS AND TRASH/RECYCLING BINS AND OTHER STORAGE FOR SFA AND SFD HOMES.

JUSTIFICATION: THIS EXCEPTION APPLIES TO HOW THE MINIMUM GARAGE DEPTH IS MEASURED FOR SFA AND SFD HOMES. WHILE PROPOSED GARAGE DEPTHS MEET THE 22' REQUIREMENT. 3' OF THE PROVIDED 22' OF DEPTH IS UTILIZED FOR STAIR ACCESS, FOR TRASH TO BE ENCLOSED WITHIN THE GARAGE AND FOR OTHER STORAGE. THIS LEAVES 19' OF CLEAR DEPTH FOR VEHICLES.

2017 HOUSING NEEDS ASSESSMENT: THE THOUGHTFULLY SIZED GARAGES ALIGN WITH CITY-WIDE GOALS AND POLICIES RELATED TO HOUSING. THE 2017 HOUSING NEEDS ASSESSMENT IDENTIFIED A DROP IN THE ABILITY FOR RESIDENTS TO BECOME HOMEOWNERS IN WESTMINSTER. THESE MORE COMPACT HOMES ON SMALLER LOTS PROVIDE NEW 'MISSING MIDDLE' HOUSING OPTIONS FOR WESTMINSTER RESIDENTS AT A LOWER RELATIVE COST THAN NEW SFD HOMES ON LARGER LOTS THAT MAKE UP MUCH OF THE CITY'S FOR-SALE HOUSING INVENTORY OR WOULD BE REQUIRED TO COMPLY WITH THIS STANDARD. THE NEEDS ASSESSMENT PROVIDES A RECOMMENDATION TO 'INCREASE THE

DIVERSITY OF HOUSING AVAILABLE FOR PURCHASE' AND SUGGESTS BOTH CONSTRUCTION OF INFILL HOUSING AND GREATER DIVERSITY OF NEW CONSTRUCTION TO SERVE WESTMINSTER RESIDENTS.

#### LOT SIZE:

STANDARD: -SFD (DS-2C): OUTDOOR LIVING AREAS: USABLE FRONT PORCHES AND SIDE OR REAR YARD PATIOS SHALL BE REQUIRED ON A MINIMUM OF 50% OF THE APPROVED MODELS AND RESIDENCES BUILT.

**REQUEST: UPLANDS PROVIDES USABLE FRONT PORCHES AND REQUESTS A** COMBINATION OF FRONT PORCHES, OWNER'S DECKS AND SIDE DECKS BE USED TO MEET THE SIDE AND REAR PATIO REQUIREMENTS ON 100% OF SFD TUCKUNDER HOMES. A MINIMUM OF 400 CUMULATIVE SQUARE FEET OF USABLE AREA IS PROVIDED ON EACH LOT, UTILIZING THIS COMBINATION OF SPACES

JUSTIFICATION: THIS EXCEPTION IS REQUESTED ON ALL PROPOSED SFD TUCKUNDER HOME TYPES; IT DOES NOT APPLY TO ANY OTHER HOME TYPE. THE TUCKUNDER HOMES ABSORB GRADE AND LIMIT THE AMOUNT OF RETAINING WALLS REQUIRED THROUGHOUT THE NEIGHBORHOOD. THE NATURE OF THIS HOME TYPE CREATES SIDE YARDS WITH LIMITED USABILITY. MULTIPLE LEVELS OF PORCHES AND DECKS TOTALING MORE THAN 400 SQUARE FEET ARE PLACED ON THE FRONT ELEVATION. WHICH PROVIDE ADDITIONAL PROJECTIONS AND RECESSES TO THE HOME AS WELL AS VIEWS TOWARD OPEN SPACE. IN ADDITION, UPLANDS IS PROVIDING THIS ALTERNATIVE ON 100% OF TUCKUNDER HOMES, INSTEAD OF THE 50% REQUIRED.

WMC: THIS EXCEPTION REQUEST ALIGNS WITH THE WMC BY PERMITTING 'THE DEVELOPER AN OPPORTUNITY TO MORE FULLY UTILIZE THE PHYSICAL CHARACTERISTICS OF THE SITE THROUGH...THE ABSENCE OF SETBACK AND BULK RESTRICTIONS'. THE EXISTING TOPOGRAPHY ON THE SITE CREATES GRADING CHALLENGES THAT ARE BEST SOLVED USING TUCKUNDER HOMES THAT CAN ABSORB GRADES. THE INTENT OF THE STANDARD - PROVIDING PRIVATE OUTDOOR SPACE FOR HOMES - IS MET BY PROVIDING ALTERNATIVE OUTDOOR SPACES, WHILE BEST WORKING WITH THE EXISTING GRADES.

#### **EXTERIOR DESIGN ELEMENTS:**

STANDARD: -SFD (DS-2D): WINDOWS OF A MINIMUM WIDTH OF 5' THAT PROJECT A MINIMUM OF 16 INCHES FROM THE FRONT FAÇADE SHALL BE REQUIRED ON 50% OR MORE OF ALL UNITS WITHIN A STREETSCAPE.

**REQUEST:** UPLANDS REQUESTS NO BAY OR BOX WINDOWS BE REQUIRED. INSTEAD, MULTIPLE PLANE BREAKS AND GABLE END TREATMENTS ARE PROVIDED.

JUSTIFICATION: IN KEEPING WITH CURRENT DESIGN TRENDS, A VARIETY OF ROOF AND WALL PLANE BREAKS AND MULTIPLE MATERIALS ARE INCLUDED ON ALL FRONT ELEVATIONS. IN ADDITION TO THE WALL PLANE BREAKS, FRONT PORCHES AND DECKS CONTRIBUTE TO ADDITIONAL PLANE RELIEF ON THE FRONT ELEVATIONS. EACH HOME INCLUDES EXTERIOR MATERIALS SUCH AS SIDING, TEXTURED PANEL BOARD, TRIM, AND MASONRY. GABLE END TREATMENTS OF TEXTURED PANEL BOARD, BRACKETS, CORBELS AND NARROW LAP SIDING ARE PROVIDED AT ALL GABLES. THESE DESIGN TRENDS CREATE MORE DYNAMIC ARCHITECTURE AND STREETSCAPE SOLUTIONS THAN WHAT A BAY OR BOX WINDOW WOULD ACHIEVE. ADDITIONALLY, VARYING THE OVERALL MASSING OF EACH HOME CREATES A MORE INTRIGUING STREETSCAPE THAN A MONOTONOUS BAY OR BOX WINDOW. ADDITIONALLY, UPLANDS EXCEEDS THE MAXIMUM POINT THRESHOLD FOR ALLEY-LOADED GARAGES. POINTS ARE AWARDED FOR PROVIDING ALLEY-LOADED. GARAGES ON 75% OF HOMES: UPLANDS IS PROVIDING ALLEY-LOADED GARAGES ON 100% OF HOMES.

WMC: THIS EXCEPTION REQUEST ALIGNS WITH THE WMC BY PROVIDING FOR 'DIVERSIFICATION AND FLEXIBILITY...OVERALL DESIGN' BY USING DIFFERENT DESIGN TECHNIQUES (VARIATION IN ROOF AND WALL PLANE BREAKS, MULTIPLE MATERIALS, PORCHES, DECKS AND GABLE END TREATMENTS) TO MEET THE INTENT OF THE DESIGN STANDARD (CREATE DIVERSITY ALONG THE STREETSCAPE).

#### **EXTERIOR BUILDING MATERIALS:**

STANDARD: -SFD (DS-4B): ALL SECOND-STORY (OR FIRST-STORY WALKOUT) DECKS SHALL INCLUDE BRICK OR STONE WRAPPED COLUMNS WHEN ABUTTING STREETS, OPEN SPACE. TRAILS AND PARKS.

**REQUEST:** UPLANDS REQUESTS A VARIETY OF DECK COLUMNS APPROPRIATE TO THE DESIGN OF EACH FRONT ELEVATION BE DESIGNED ON ALL TUCKUNDER SFD HOMES.

JUSTIFICATION: THIS EXCEPTION IS REQUESTED ON ALL SFD TUCKUNDER HOMES TO ENSURE THAT DECK COLUMNS ARE DESIGNED TO REFLECT THE ARCHITECTURAL STYLE OF THE HOMES. DUE TO THE ALLEY-LOADED CONFIGURATION OF THE LOTS AND LIMITED USABILITY OF THE SIDE YARDS (DUE TO GRADING), MOST OUTDOOR LIVING WILL BE PLACED ON THE FRONT ELEVATION WITH COLUMNS SIZED APPROPRIATELY PER ELEVATION STYLE. COLUMN SIZES WILL BE KEPT TO A MINIMUM TO MAXIMIZE THE SIZE OF OUTDOOR LIVING AREAS COLUMNS WILL RANGE IN SIZE FROM 8" TO 24" WIDE AND WILL CONSIST OF MULTIPLE MATERIALS, INCLUDING WRAPPED PANEL SIZING, TRIM, CORBELS AND MASONRY. DIFFERING COLUMN DESIGNS WILL HELP ACHIEVE A VARIETY OF DISTINCT ENTRY TREATMENTS TO THE ELEVATIONS.

WMC: THIS EXCEPTION REQUEST ALIGNS WITH THE WMC BY PROVIDING FOR 'DIVERSIFICATION AND FLEXIBILITY...OVERALL DESIGN' BY USING A VARIETY OF MATERIALS AND COLUMN SIZES TO REFLECT THE ARCHITECTURAL STYLE OF THE HOMES. THIS MEETS THE INTENT OF THE DESIGN STANDARD WHILE PROVIDING ADDITIONAL ARCHITECTURAL DIVERSITY ALONG THE STREETSCAPE.

#### **EXTERIOR BUILDING MATERIALS AND COLORS:**

STANDARD: -SFA (DS-5A): THIRTY PERCENT (30%) OR MORE OF ALL NON-WINDOW/DOOR SURFACES ON ALL SIDES OF ALL PRIMARY AND ACCESSORY BUILDINGS SHALL BE FINISHED WITH MASONRY (BRICK OR STONE)

**REQUEST:** REQUIRE AN AVERAGE OF 30% MINIMUM MASONRY MEASURED ACROSS ALL SFA ELEVATIONS (OF ALL NON-WINDOW/DOOR SURFACES), IN LIEU OF A 30% PER ELEVATION MEASUREMENT.

JUSTIFICATION: THIS EXCEPTION ALLOWS UPLANDS TO APPLY MASONRY WHERE IT IS THE MOST IMPACTFUL, ESPECIALLY THE FRONT OF THE HOME. ALL SFA FRONT ELEVATIONS HAVE AT LEAST 49% MASONRY ON THE NON-DOOR AND WINDOW SURFACES. THE FRONT ELEVATIONS FACE HIGHLY VISIBLE CORRIDORS INCLUDING OPEN SPACE, PARKS AND PUBLIC ROADS. WHILE STILL PROVIDING THE SAME MASONRY PERCENTAGE OVERALL, THIS EXCEPTION ENHANCES STREETSCAPE FACADES WITH NO INCREASE TO OVERALL HOME COST.

WMC: THIS EXCEPTION REQUEST ALIGNS WITH THE WMC BY PROVIDING FOR 'DIVERSIFICATION AND FLEXIBILITY IN HOUSING TYPES, HOUSING PRICES, AND OVERALL DESIGN' BY USING HIGH-QUALITY MATERIALS IN A MANNER THAT EMPHASIZES THE HIGHLY VISIBLE FACADES. THIS MEETS THE INTENT OF THE DESIGN STANDARD WHILE PROVIDING ADDITIONAL ARCHITECTURAL DIVERSITY AND HIGHER QUALITY MATERIALS ALONG THE STREETSCAPE.

DATE

COLORAD

STE

STMINS

0

Q

 $\preceq$ 

C

Y A S 0  $\boldsymbol{\mathcal{Q}}$  $\mathbf{\Omega}$ 2

Z

9

Ž

S

1

 $\Box$ 

0

S | 23

V 1 13.2 07.2

**EXCEPTIONS** 

SUB-

OF 87

OFFICIAL DEVELOPMENT PREPARED: 01.26.2023

# UPLANDS - FILING NO. 2 - BLOCK 1 A PLANNED UNIT DEVELOPMENT

IN THE CITY OF WESTMINSTER COUNTY OF ADAMS, STATE OF COLORADO SHEET 7 OF 87

Sheet 52, 56,

60

200

OF THE WESTMINSTER SFA/SFD DESIGN GUIDELINES. CODE REFERENCE CALLOUTS ARE PROVIDED ON THE ODP PAGE NUMBERS LISTED.

CODE REFERENCES HAVE BEEN DERIVED FROM THE STRUCTURE

	SITE DESIGN - SINGLE FAMILY ATTACHED DESIGN ELECTIVES		
CODE REFERENCE	INCENTIVE	SCORE	ODP PAGE NUMBER
	SITE DESIGN - SINGLE FAMILY ATTACHED		
	5. Access Circulation, and Parking		
EA-S5A2	(2) Provide concrete bicycle and pedestrian connections between neighborhoods and subdivisions. Path(s) must meet minimum sidewalk widths per City Standards and Specifications for Public Improvements at the time of ODP approval. 50 points for each connection; maximum 200 points.	150	Sheet 16-19
	(B) Right-of-Way		
EA-S5B	Additional arterial or collector street right-of-way (beyond amt. req.) will be provided for berming and additional landscape area (this may be proposed for one side of the street or split equally on each side): 100 points per additional three feet added to right-of-way section along the entire street frontage (500 max. points)	100	Sheet 14
	C) Pedestrian / Bicycle Paths		
EA-S5C1	(1) Internal site sidewalks will be detached by a minimum width of 5 feet: 100 points	100	Sheet 14
EA-S5C4	(4) Benches will be provided along pedestrian pathways throughout the project: 25 points	25	Sheet 16-19, 36-41
EA-S5C5	(5) Bicycle repair stations will be provided as an amenity on residential development: 50 points	50	Sheet 16-19, 36, 37
	(D) Parking		
EA-S5D1	(1) At least 50% of the required parking (other than guest parking) shall be within attached garages: 350 points	350	Sheet 2
	8. Site Amenities		
	(A) Entrance Features		
EA-S8A	Evergreen trees will be planted behind the entry monument sign: 75 points	75	Sheet 38
	(C) Recreation		•
EA-S8C4	(4) Sand volleyball courts (30' X 60' min.) or similar recreational amenity of generally equivalent area will be provided: 50 points per court (100 points maximum)	100	Sheet 17
EA-S8C5	(5) Active play area covered by a shade structure with play and/or children's climbing equipment, etc. (0.5% minimum of site area) will be provided. (This cannot be located in any detention area). Play equipment must encompass at least 625 S.F. (25' x 25') for each of these areas: 150 points for each area provided	300	Sheet 39
	10. Private Open Space and Private Parks		
EA-S10C	(C) Greater than 6%: 400 points	400	Sheet 37, 39
	ARCHITECTURAL DESIGN - SINGLE FAMILY ATTACHED		
	1. Exterior Design Elements		
EA-A1A4	(4) A covered and lighted structure will be provided over external mailbox units for the project or internal mailbox units will be provided. If an external structure is provided, the materials, colors, and style will match the primary buildings: 150 points	150	Sheet 51

(5) Buildings will include no more than six (6) adjacent units: 200 points

DESIGN ELECTIVES

EA-A1A5

	(B) Building Height		
	2. Garages		
EA-A2A	(A) Private patios (120 S.F. minimum usable, functional area) and balconies (80 S.F. minimum usable, functional area with six-foot minimum depth) will be provided on 100% of all units: 150 points	150	Sheet 52, 56, 60
EA-A2B3	(B) Usable front porches (unobstructed 80 S.F. minimum with six-foot minimum depth) will be provided on: (Choose only one from below if applicable):	250	Sheet 52, 56,
	(3) 100% of all units: 250 points		60
	LANDSCAPE DESIGN - SINGLE FAMILY ATTACHED		•
	1. Private Landscaping		
	(A) Common Areas		
EA-LA1	Private landscaped area will be increased above the minimum 40% requirement (choose only one from below if applicable):	200	Sheet 31
	(1) Greater than 40% to 45%: 200 points		
EA 1.0	(C) Landscaped Islands / Medians		<u>'</u>
EA-LC	Perennials and/or annual beds will be incorporated into the entry feature: 50 points	50	Sheet 38
	ENVIRONMENTAL DESIGN - SINGLE FAMILY ATTACHED		
	1. Landscaping and Water Conservation		
	(C) Water Conservation		
EA-E1C2	(2) High water turf area (such as Kentucky Bluegrass and Tall Fescue) will be reduced to less than 20% of landscaped area to reduce water consumption: 125 points	125	Sheet 31
	(D) Site Design and Stormwater Quality		
EA-E1D2	(2) Vegetative swale or bio-retention area of 20% of total detention square feet: 150 points	150	Sheet 21-24
	2. Building Construction		
	(A) Pro-active Solar Construction		
EA-E2A2	(2) Electric vehicle charging stations installed for a minimum 10% of the housing units, plus pre-wiring in all garages and parking structures to allow for additional future stations installed: 250 points	250	Refer to PDP
	(D) Community Facilities		•
EA-E2D1	(1) Install solar photovoltaic systems (minimum 3 kw system) on the clubhouse, meeting, and recreational facility buildings: 300 points	300	Refer to PDP
EA-E2D3	(3) Mail will incorporate a minimum of 2000 square feet of private park space and two dedicated temporary parking spaces: 100 points	100	Sheet 36-37
	(Minimum 3,358 SFA Points Required)	3575	

2

06.07.2023

DATE:

 $\overline{\phantom{a}}$ BLOCK OPMENT PL, COLORADO 2 9 FILING

WESTMINSTER,

OFFICIAL DEVELOPMENT PLAN PREPARED: 01.26.2023 R E V I S I O N S SUB-02: 04.13.23 SUB-03: 06.07.23

OF 87 SFA ELECTIVES

# UPLANDS - FILING NO. 2 - BLOCK 1 A PLANNED UNIT DEVELOPMENT

IN THE CITY OF WESTMINSTER COUNTY OF ADAMS, STATE OF COLORADO SHEET 8 OF 87

#### DESIGN ELECTIVES

	SITE DESIGN - SINGLE FAMILY DETACHED DESIGN ELECTIVES		
CODE REFERENCE	INCENTIVE	SCORE	ODP PAGE NUMBER
	SITE DESIGN - SINGLE FAMILY DETACHED		
	5. Access Circulation, and Parking		
ED-S5B1	(1)Internal site sidewalks will be detached by a minimum width of 6 feet; or when adjacent to parking spaces, they shall be a minimum width of 8 feet: 50 points	50	Sheet 14
ED-S5B2	(2) Benches will be provided along pedestrian and multi-use pathways throughout the project: 25 points	25	Sheet 16-19, 36-40
ED-S5B3	(3) Bicycle repair stations may be provided as an amenity on residential development: 25 points each; maximum 50 points.	50	Sheet 16-19, 36, 37
	7. Right-of-Way Dedication		
ED-S7A	(A) Additional arterial or collector street right-of-way (beyond amount required) will be provided for berming and additional landscape area along entire length of street: 50 points per additional 3' strip added to right-of-way section (200 max. points)	50	Sheet 14
	13. Private Open Space and Private Parks		
ED-S13E	(E) Greater than 6%: 400 points	400	Sheet 37, 39
	14. Recreation Facilities		
ED-S14D	(D) A clubhouse with year round open restrooms and hot tub will be provided for developments of less than 200 units (alternative to 1st two electives [A & B] above): 200 points	200	Refer to PDP
ED-S14G	(G) Play equipment areas with swings, slide, or climbing equipment, etc. or outdoor gathering areas with seating (0.5% minimum of site area) will be provided. Areas must be covered by shade structure(s) and must encompass at least 625 s.f. (25' x 25') for each of these areas: 150 points for each area provided (300 max. points)	300	Sheet 39
ED-S14H	(H) Weather protected (covered) bicycle parking racks: 50 points per rack, up to 150 total points.	150	Sheet 16-19, 36, 37
	ARCHITECTURAL DESIGN - SINGLE FAMILY DETACHED		•
	2. Exterior Design Elements		
	(B) Roof Breaks		
ED-A2B	Roof breaks will occur on all approved models: 50 points	50	Sheet 66-68, 71-73, 76-78, 81-83
	3. Garages		
	(C) Garage door – minimum dimensions:		
ED-A3B	(B) Garage door windows will be incorporated in the design of 50% of the models and residences built, and the window design will complement the style of the house windows: 75 points	75	Sheet 66-68, 71-73, 76-78, 81-83
ED-A3C3	(3) Side- or rear-loaded garages will occur on at least 75% of the models and residences built: 500 points	500	Sheet 66-68, 71-73, 76-78, 81-83

	LANDSCAPE DESIGN - SINGLE FAMILY DETACHED		
	1. Right-of-Way Landscaping		
ED-L1A	(A) A minimum of one (1) shade tree per 500 square feet of landscaped area is provided within the right-of-way: 100 points	100	Sheet 36-38, 40-41
ED-L1B	(B) Street trees (deciduous, shade trees with 40-foot max. spacing) will be planted in the landscape area between the curb and the sidewalk along a min. of 75% of the local street lengths on both sides of the local streets: 350 points	350	Sheet 36-38, 40-41
	ENVIRONMENTAL DESIGN - SINGLE FAMILY DETACHED		
	1. Landscaping and Water Conservation		
	(C) Water Conservation		
ED-E1C2	(2) High water turf area (such as Kentucky Bluegrass and Tall Fescue) will be reduced to less than 20% of landscaped area to reduce water consumption: 125 points	125	Sheet 32
	(D) Site Design and Stormwater Quality		
ED-E1D2	(2) Vegetative swale or bio-retention area of 20% of total detention square feet: 150 points	150	Sheet 21-24
	2. Building Construction		
	(B) Dwelling Unit Energy Efficiency		
ED-E2B2	(2) Electric vehicle charging stations installed for a minimum 10% of the housing units, plus pre-wiring in all garages and parking structures to allow for additional future stations installed: 250 points	250	Refer to PDP
	(D) Community Facilities		
ED-E2D1	(1) Install solar photovoltaic systems (minimum 3 kw system) on the clubhouse, meeting, and recreational facility buildings: 300 points	300	Refer to PDP
ED-E2D3	(3) Mail will incorporate a minimum of 2000 square feet of private park space and two dedicated temporary parking spaces: 100 points	100	Sheet 36-37
	(Minimum 3,218 SFD Points Required)	3225	

NUMBERS LISTED.

CODE REFERENCES HAVE BEEN DERIVED FROM THE STRUCTURE

OF THE WESTMINSTER SFA/SFD DESIGN GUIDELINES. CODE REFERENCE CALLOUTS ARE PROVIDED ON THE ODP PAGE

06.07.2023

DATE:

 $\overline{\phantom{a}}$ 

# BLOCK AN OPMENT PL, 2 FILING WESTMINSTER, DEVEL ANDS

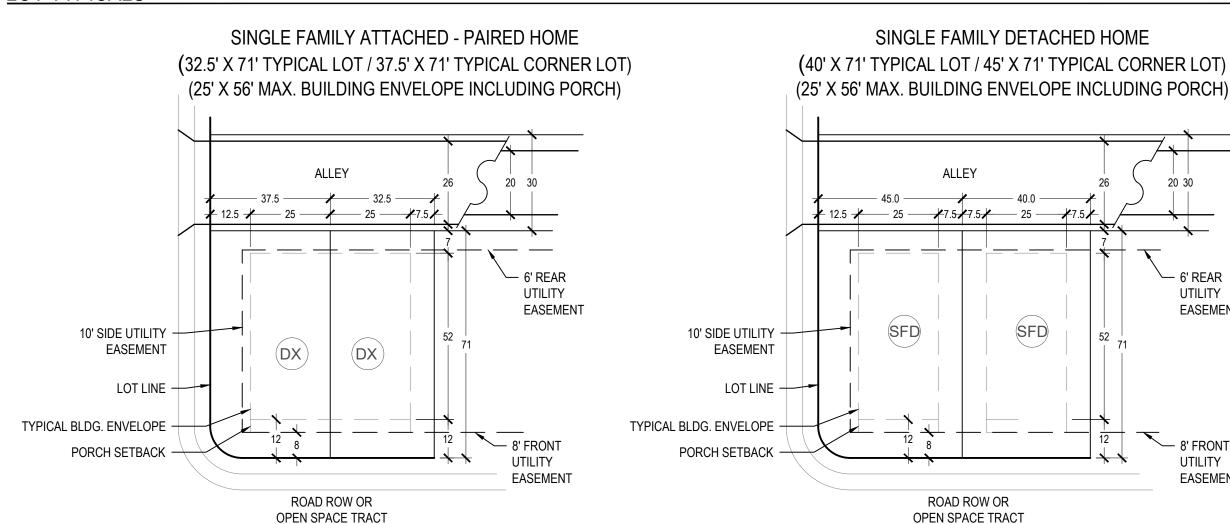
OFFICIAL DEVELOPMENT PLAN PREPARED: 01.26.2023 R E V I S I O N S SUB-02: 04.13.23 SUB-03: 06.07.23

SFD ELECTIVES

#### UPLANDS - FILING NO. 2 - BLOCK 1

A PLANNED UNIT DEVELOPMENT IN THE CITY OF WESTMINSTER COUNTY OF ADAMS, STATE OF COLORADO SHEET 9 OF 87

#### LOT TYPICALS



REFER TO ARCHITECTURE LOT TYPICALS FOR DETAILED BUILDING FOOTPRINTS.

REFER TO LANDSCAPE LOT TYPICALS FOR FENCE & WATER METER LOCATIONS.

#### LOT SETBACKS

	SFA (PAIRED) DESIGN STANDARDS REQUIRED MINIMUM SETBACKS	PROPOSED SETBACKS (1)(2)
FRONT TO LIVING AREA:	25'	12'
FRONT TO PORCH:	25	8'
SIDE (INTERNAL)	7.5'	7.5'
SIDE (CORNER)	0.51	40.51
SIDE (ABUTTING LOCAL STREET)	25'	12.5'
REAR:	25'	7'

	SFD DESIGN STANDARDS REQUIRED MINIMUM SETBACKS	PROPOSED SETBACKS (1)(2)
FRONT TO LIVING AREA:	25'	12'
FRONT TO PORCH:	14'	8'
SIDE (INTERNAL)		7.5'
SIDE (CORNER)	10'	10.51
SIDE (ABUTTING LOCAL STREET)		12.5'
REAR:	25'	7'

#### **NOTES**

- REFER TO SHEETS 5-6 FOR PROPOSED DESIGN STANDARD EXCEPTION JUSTIFICATIONS.
- SETBACKS SHALL BE MEASURED FROM LOT LINE TO BUILDING FOUNDATION UNLESS OTHERWISE NOTED.
- CORNICES, EAVES, CHIMNEYS, FIREPLACES, FENCES, PATIOS, AWNINGS, CANOPIES, WINDOW WELLS, OVERHANGS, OR SIMILAR ARCHITECTURE FEATURES MAY ENCROACH INTO A SETBACK A MAXIMUM OF 2 FT.

#### MAINTENANCE

FENCED AREA

A FUTURE HOMEOWNERS ASSOCIATION WILL BE CREATED. MAINTENANCE WILL BE DIVIDED BETWEEN THE HOA AND HOMEOWNERS AS FOLLOWS:

#### **HOMEOWNER MAINTENANCE:**

6' REAR

UTILITY

- 8' FRONT

UTILITY

EASEMENT

EASEMENT

DRIVEWAYS PORCHES, PATIOS & STEPS (INCLUDING SNOW REMOVAL) ON-LOT LEADER WALK TO COMMON SIDEWALK (INCLUDING SNOW REMOVAL) ON-LOT FENCES (SFD ONLY) ON-LOT LANDSCAPE AND IRRIGATION (SFD ONLY) SIDE YARDS INSIDE PRIVATE

#### **HOA MAINTENANCE:**

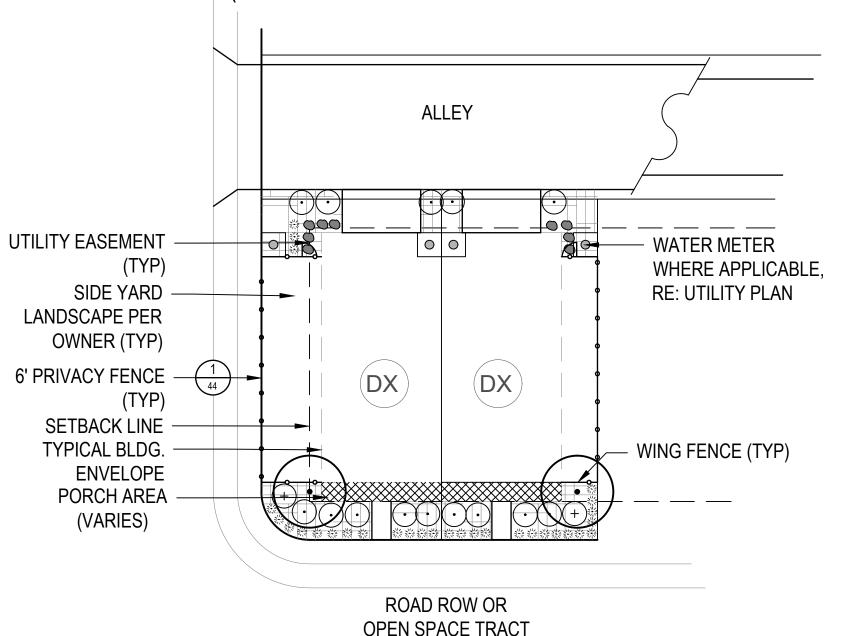
ALLEYS (INCLUDING SNOW REMOVAL) COMMON SIDEWALKS (INCLUDING ALONG PUBLIC STREETS) (INCLUDING SNOW REMOVAL) ALLEY LANDSCAPE OUTSIDE PRIVATE FENCED AREA HOA-OWNED LANDSCAPE TRACTS/OUTLOTS **DETENTION POND** FENCING (INCLUDING ON-LOT FOR SFA ONLY) ON-LOT LANDSCAPE & IRRIGATION (SFA ONLY) TREE LAWNS TRASH PICK-UP

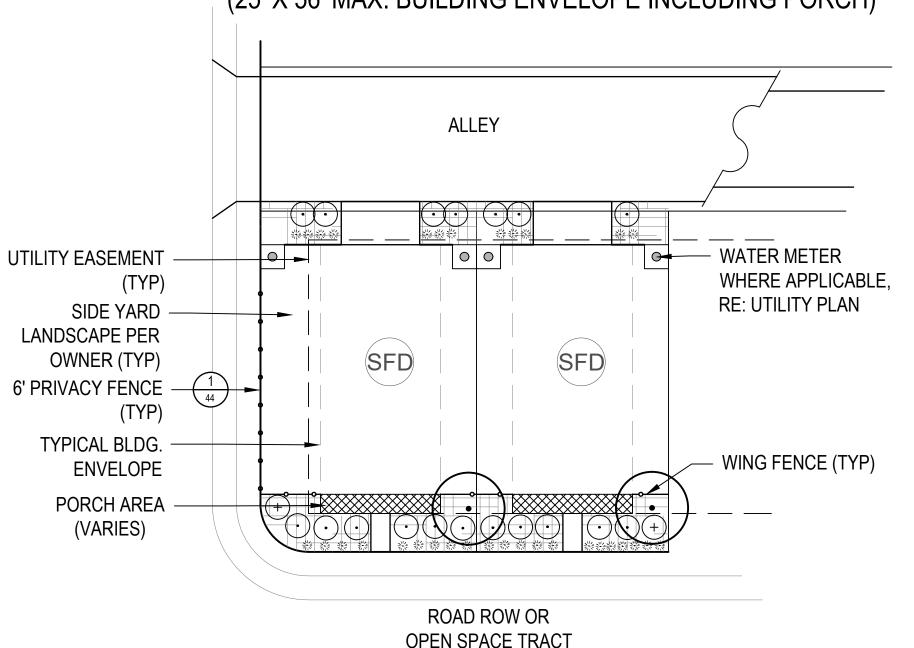
\_

OCK AN BL COLORAD 2 Ž ILING **STMINSTER**, D S 

OFFICIAL DEVELOPMENT PREPARED: 01.26.2023 0 , SI( 3.23 7.23 REVI 13. 07.

OF 87 LOT TYPICALS





REFER TO ARCHITECTURE LOT TYPICALS FOR DETAILED BUILDING FOOTPRINTS.

# ORNAMENTAL TREE **EVERGREEN TREE DECIDUOUS SHRUB EVERGREEN SHRUB** ₩ \* ORNAMENTAL GRASS LANDSCAPE BED UTILITY EASEMENT

**FENCE** 

**LEGEND** 

#### MAINTENANCE

A FUTURE HOMEOWNERS ASSOCIATION WILL BE CREATED. MAINTENANCE WILL BE DIVIDED BETWEEN THE HOA AND HOMEOWNERS AS FOLLOWS:

#### **HOMEOWNER MAINTENANCE:**

DRIVEWAYS PORCHES, PATIOS & STEPS (INCLUDING SNOW REMOVAL) ON-LOT LEADER WALK TO COMMON SIDEWALK (INCLUDING SNOW REMOVAL) ON-LOT FENCES (SFD ONLY) ON-LOT LANDSCAPE AND IRRIGATION (SFD ONLY) SIDE YARDS INSIDE PRIVATE FENCED AREA

#### **HOA MAINTENANCE:**

ALLEYS (INCLUDING SNOW REMOVAL) COMMON SIDEWALKS (INCLUDING ALONG PUBLIC STREETS) (INCLUDING SNOW REMOVAL) ALLEY LANDSCAPE OUTSIDE PRIVATE FENCED AREA HOA-OWNED LANDSCAPE TRACTS/OUTLOTS **DETENTION POND** FENCING (INCLUDING ON-LOT FOR SFA ONLY) ON-LOT LANDSCAPE & IRRIGATION (SFA ONLY) TREE LAWNS TRASH PICK-UP

NOTE: FENCE TO BE LOCATED 5' MIN. FROM WATER METER, TYP. ALL LOCATIONS.

# **NORRIS DESIGN**

IORRIS-DESIGN.COM

2

\_

 $\overline{\phantom{a}}$ 

06.07.2023

DATE:

COLORADO

WESTMINSTER,

OCK. A BL 2 9 FILING D ANDS

OFFICIAL DEVELOPMENT PREPARED: 01.26.2023 0 S10 5.23 7.23 V / 13.2 回 06. 2 SUB-

 $\Box$ 

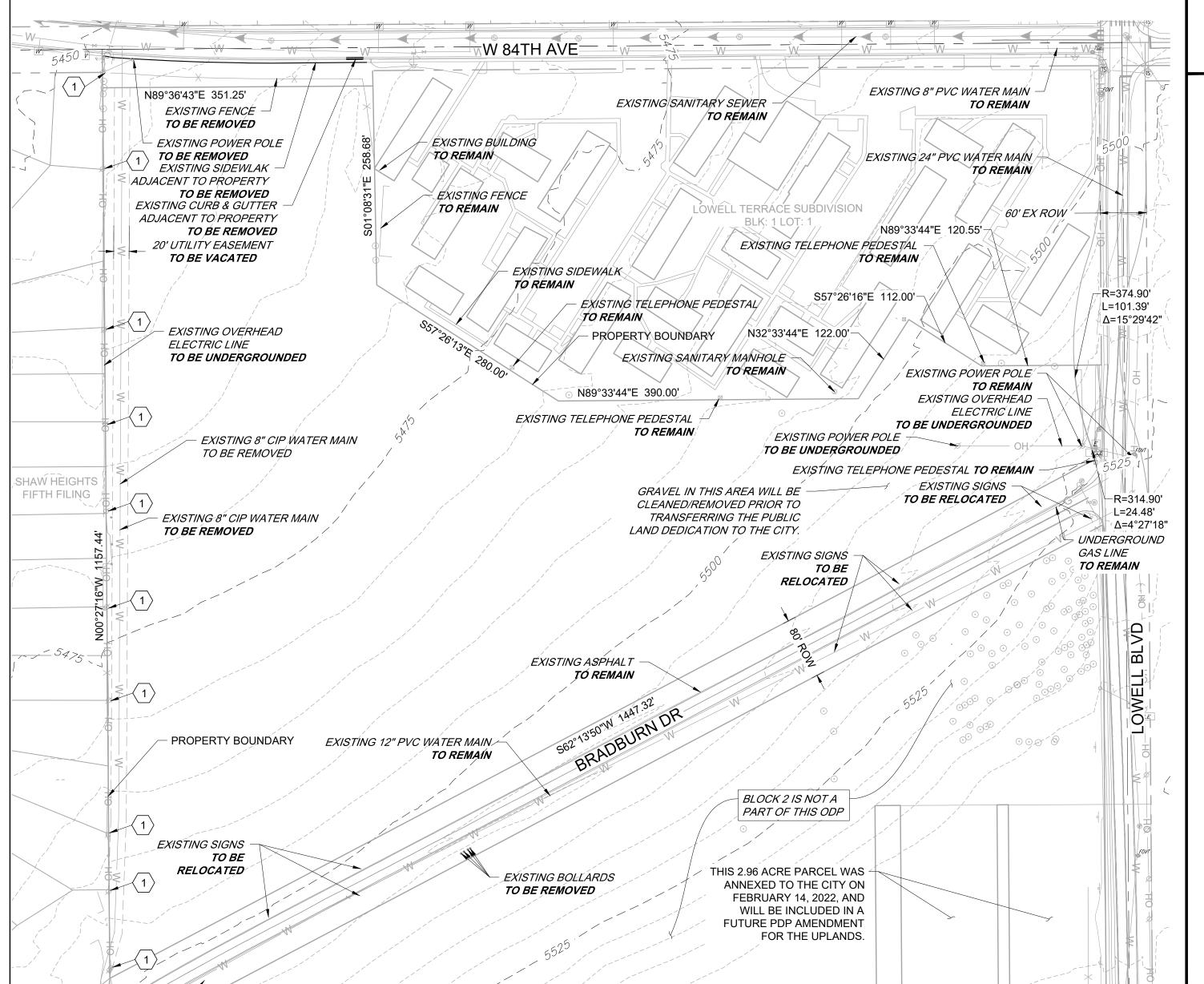
OF 87 OT TYPICALS

CAGE

#### OFFICIAL DEVELOPMENT PLAN

# UPLANDS - FILING NO. 2 - BLOCK 1 A PLANNED UNIT DEVELOPMENT

IN THE CITY OF WESTMINSTER
COUNTY OF ADAMS, STATE OF COLORADO
SHEET 11 OF 87



EXISTING UNDERGROUND

20' UTILITY EASEMENT

ELECTRIC LINE

TO REMAIN

EXISTING SANITARY SEWER

EXISTING SANITARY MANHOLE

TO REMAIN

TO REMAIN

EXISTING SIGNS

RELOCATED

TO BE

82<sup>ND</sup> AVENUE



#### **LEGEND**

/ 100 / E

EXISTING MAJOR CONTOUR
EXISTING MINOR CONTOUR

1 EXISTING POWER POLE
TO BE REMOVED AND REPLACED
WITH A SHORTER POLE.
CONTRACTOR TO MAINTAIN EXISTING
SERVICES FOR THE SHAW HEIGHTS
NEIGHBORS.

# 2

 $\overline{\phantom{a}}$ 

PLAN

DATE:

COLORADO

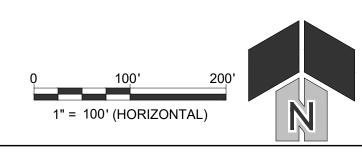
**WESTMINSTER**,

06.07.2023

IPLANDS FILING NO. 2 BLOCK

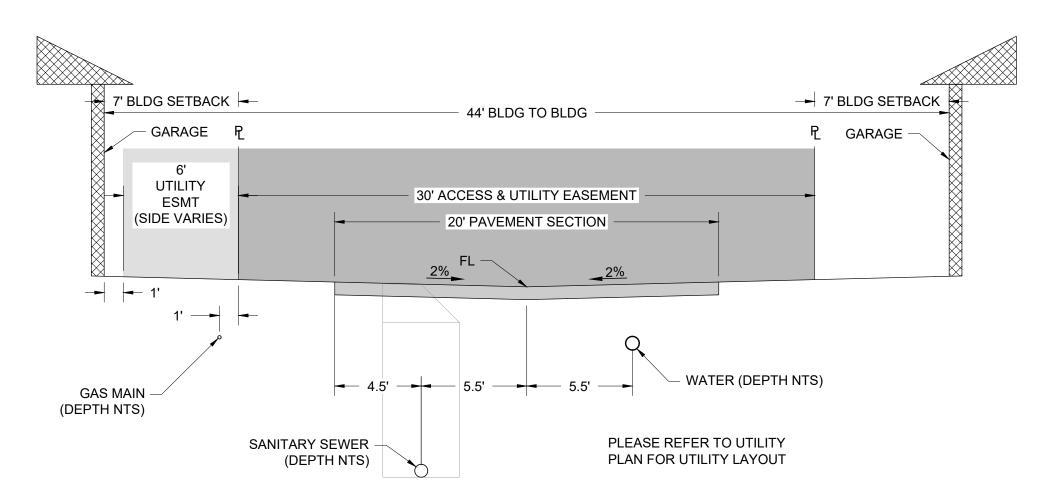
OFFICIAL DEVELOPMENT PLAN
PREPARED: 01.26.2023 *R E V I S I O N S SUB-02*: 04.13.23 *SUB-03*: 06.07.23

11 OF 87
EXISTING CONDITIONS
PLAN

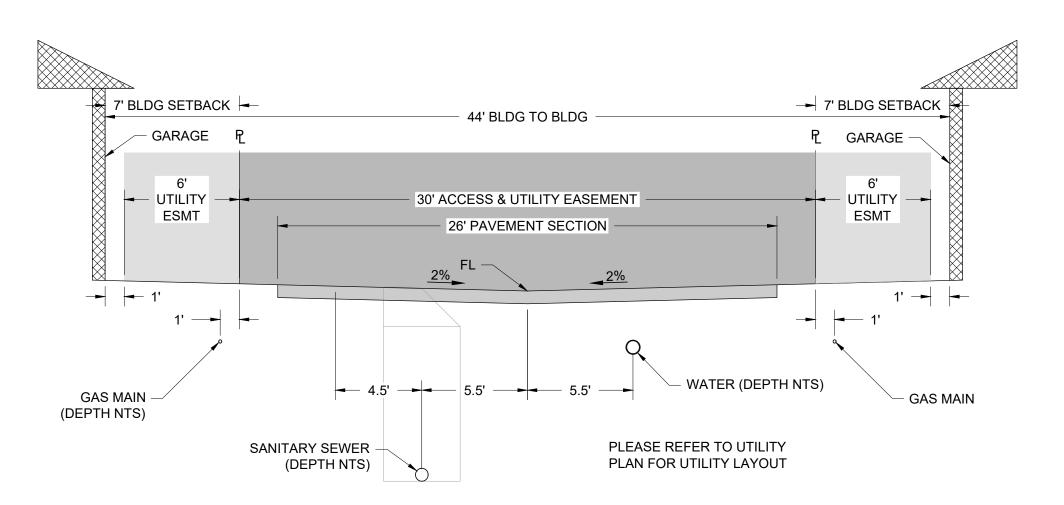


# UPLANDS - FILING NO. 2 - BLOCK 1 A PLANNED UNIT DEVELOPMENT

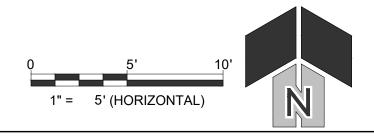
IN THE CITY OF WESTMINSTER
COUNTY OF ADAMS, STATE OF COLORADO
SHEET 12 OF 87



20' ALLEY SECTION (PRIVATE)
(NO PARKING)
(WATER & GAS - DUAL LOADED)



26' ALLEY SECTION (PRIVATE)
(NO PARKING)
(WATER & GAS - SINGLE LOADED)





06.07.2023

TE:

DATE:

UPLANDS FILING NO. 2 BLOCK
OFFICIAL DEVELOPMENT PLAN

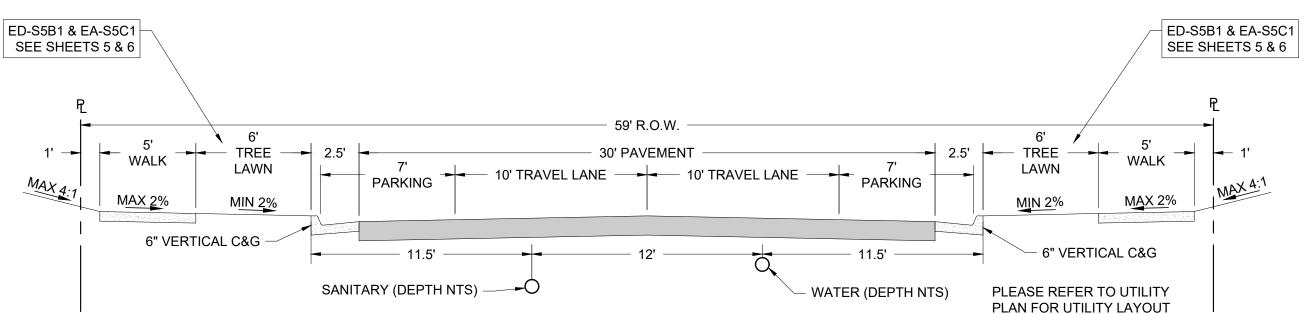
 $\overline{\phantom{a}}$ 

OFFICIAL DEVELOPMENT PLAN
PREPARED: 01.26.2023 *R E V I S I O N S SUB-02: 04.13.23 SUB-03: 06.07.23* 

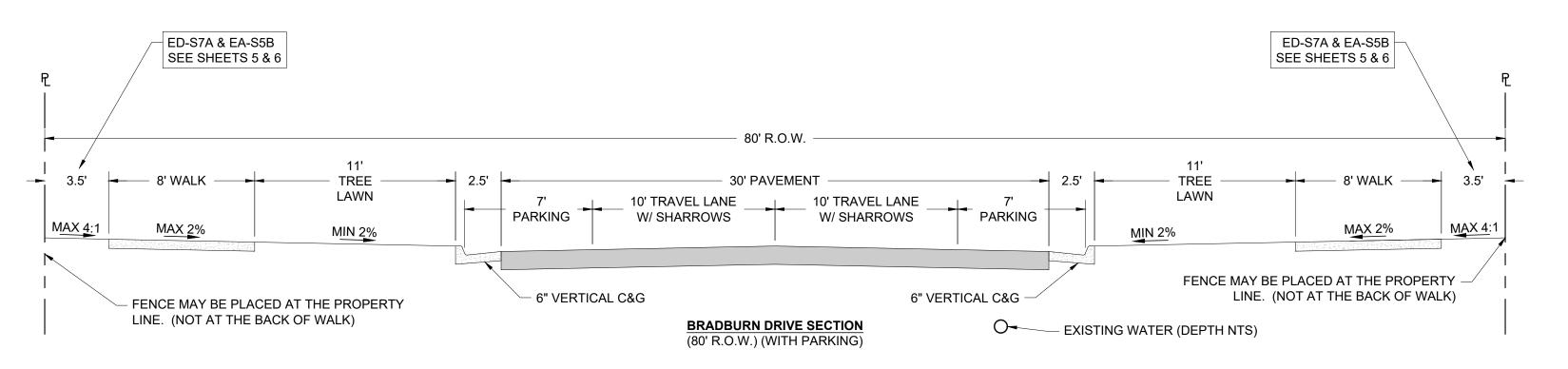
12 OF 87
TYPICAL SECTIONS
(ALLEYS)

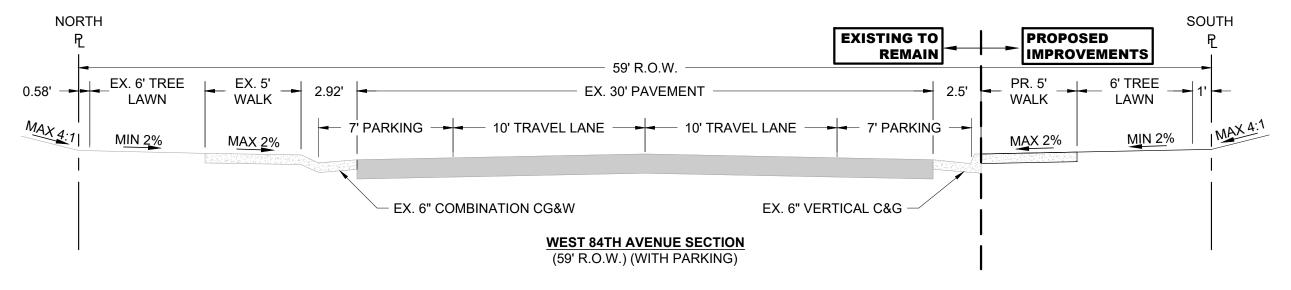
# UPLANDS - FILING NO. 2 - BLOCK 1 A PLANNED UNIT DEVELOPMENT

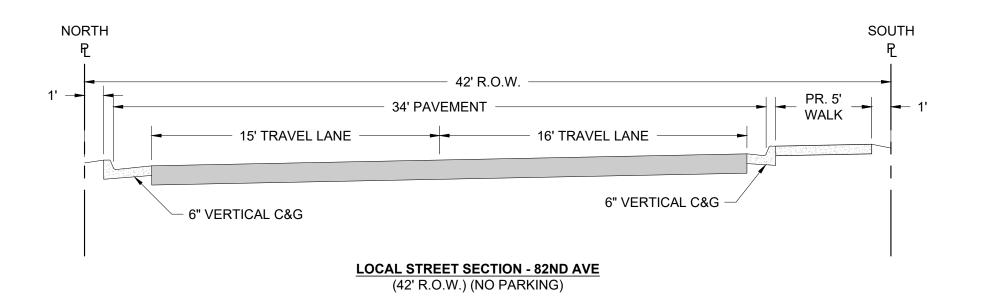
IN THE CITY OF WESTMINSTER COUNTY OF ADAMS, STATE OF COLORADO SHEET 13 OF 87



#### **LOCAL STREET SECTION - OSCEOLA STREET** (59' R.O.W.) (WITH PARKING)







1" = 5' (HORIZONTAL)



06.07.2023

DATE:

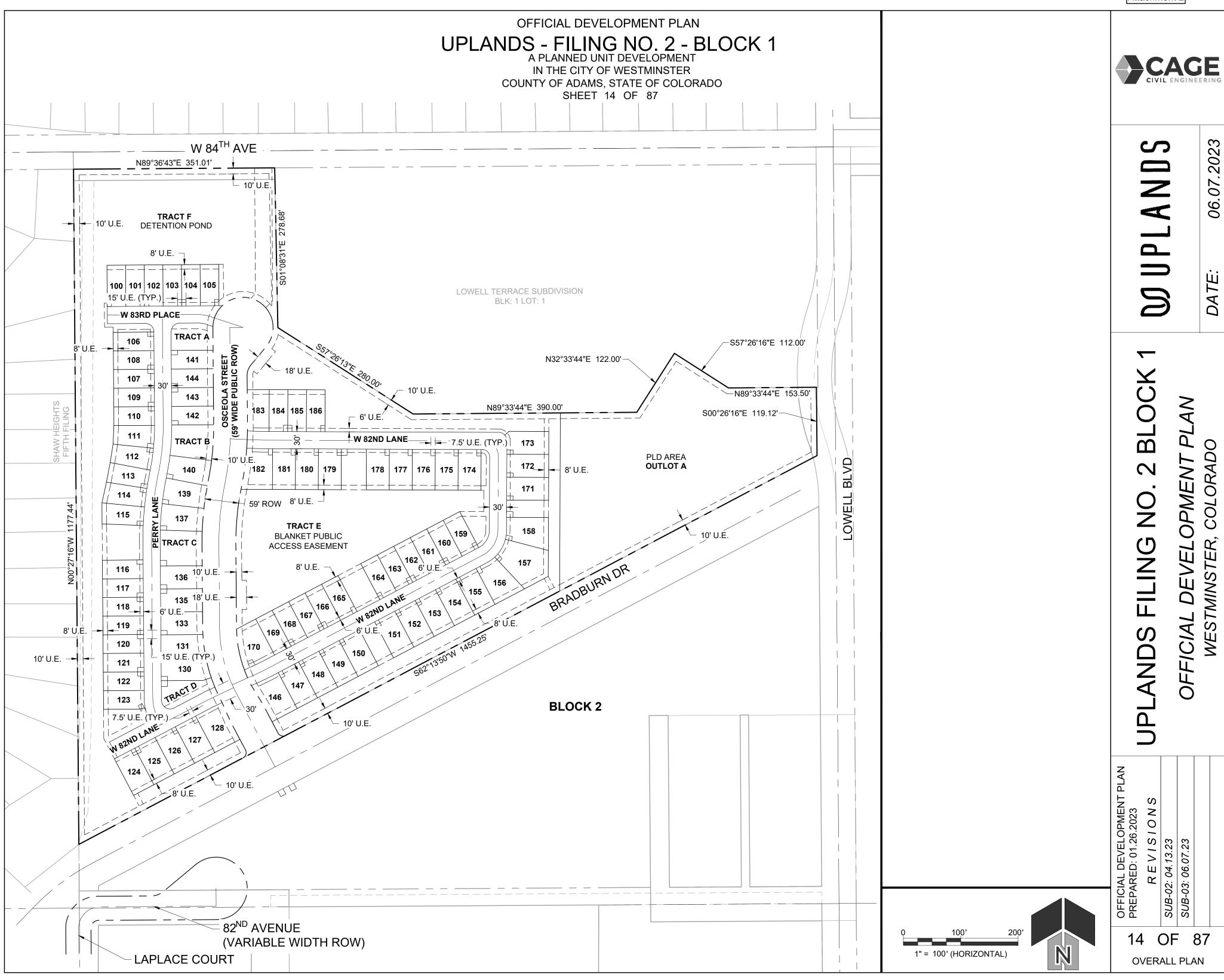
COLORADO

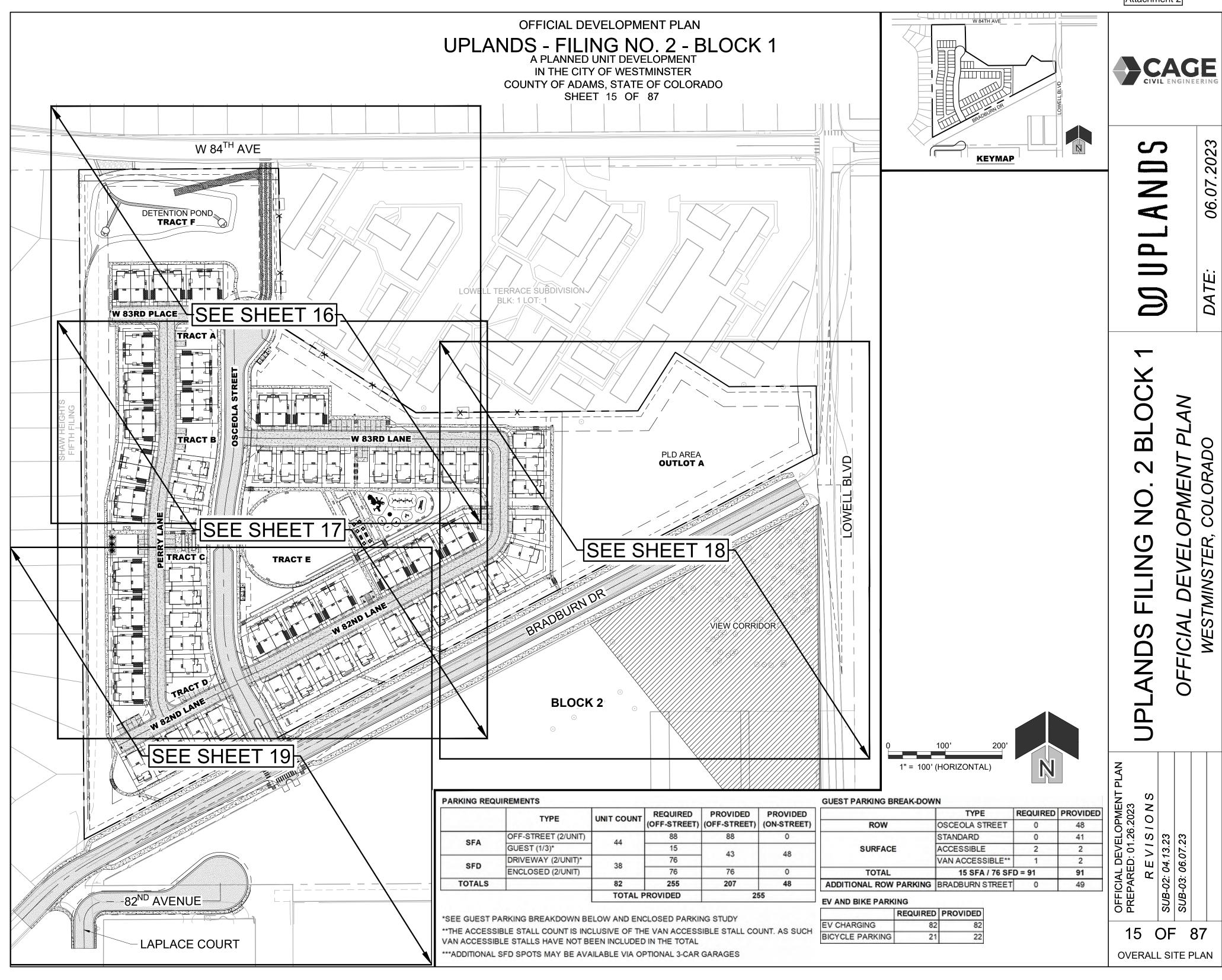
WESTMINSTER,

 $\overline{\phantom{a}}$ BLOCK AN 2 9 FILING O ANDS

OFFICIAL DEVELOPMENT PLAN PREPARED: 01.26.2023 R E V I S I O N S SUB-02: 04.13.23 SUB-03: 06.07.23

OF 87 **TYPICAL SECTIONS** (STREETS)





CAGE

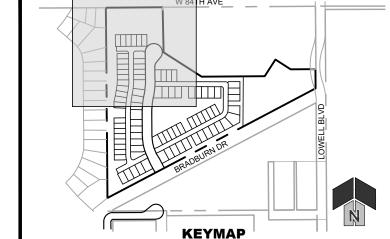
DEVELOPER TO USE BUILDER'S CALL LINE THROUGH XCEL TO BEGIN DESIGN AND INSTALLATION PROCESS. ALL FIXTURES TO BE LED.

PROVIDED SETBACK

TO BLDG

# UPLANDS - FILING NO. 2 - BLOCK 1 A PLANNED UNIT DEVELOPMENT

IN THE CITY OF WESTMINSTER COUNTY OF ADAMS, STATE OF COLORADO SHEET 16 OF 87



1) 5' SIDEWALK

(4) MSE WALL

(5) STOP SIGN

(11) MAILBOX

(2) 20' TRAIL (PRIVATE)

(3) 6" VERTICAL C&G

(6) SIDEWALK RAMPS

(7) TURNDOWN CURB

(8)(1) BIKE STATION

(12) SIDEWALK CHASE

(13) MULTI-USE COURT

9 PLAYGROUND AREA

(14)(2) BENCH

(17) BIKE RACK

(21) FOREBAY

(24) PARK SHADE

(10) MONUMENT SIGNAGE (23) 6" MOUNTABLE CURB

ACCESSIBLE" PLAQUE (R7-8P) ON SIGN. SIGN

POST IS 12 GAUGE GALVANIZED SQUARE TUBE

INSIDE A 4" DIAMETER CONCRETE BOLLARD

(18) WHEEL STOP

(15) PICNIC TABLES

(16) DOG WASTE STATION

(19) MAINTENANCE PATH

(20) OUTLET STRUCTURE

(22) TRICKLE CHANNEL

STRUCTURE

(25) ENHANCED PAVERS

DATE:

06.07.2023

A

COLORADO

**WESTMINSTER**,

OCK 图 2 <u>Q</u>

FILING

 $\overline{\phantom{a}}$ 

ARE FOR ILLUSTRATIVE PURPOSES ONLY. FINAL BUILDING CONFIGURATION (PATIOS, WALKS, RETAINING WALLS, ETC.) WILL BE DETERMINED BY THE FUTURE HOME BUYER.

#### **ELECTIVES KEYNOTES:**

**ENCASED IN PAINTED STEEL** 

STRIPING AT 2' O.C.)

- (1) ED-S5B3, EA-S5C5, ED-S14H
- $\langle$  2  $\rangle$  ED-S5B2, EA-S5C4

#### SITE PLAN LEGEND:

(B) SFA LOT A SFD LOT

SIGHT DISTANCE TRIANGLE **CONCRETE SIDEWALK** 

STANDARD DUTY CONCRETE PAVING ASPHALT PAVEMENT **CRUSHER FINES** 

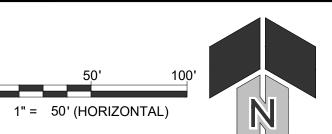
LIGHT POLES  $\bigcirc\bigcirc\bigcirc\bigcirc\bigcirc$ **ENHANCED ELEVATIONS** 

LOT COVERAGE		
SURFACE TYPE WITHIN UPLANDS PA-B(1)	AREA (SF)	%
BUILDING AREA	148,063.1	21%
PAVING (ALLEYS/WALKS/ROADS/DRIVEWAYS)	155,667.1	22%
COMMON OPEN SPACE	312,103.0	43%
PLD AREA	103,493.5	14%
TOTAL AREA	719,326.7	100%

LOT COVERAGE NOTE:

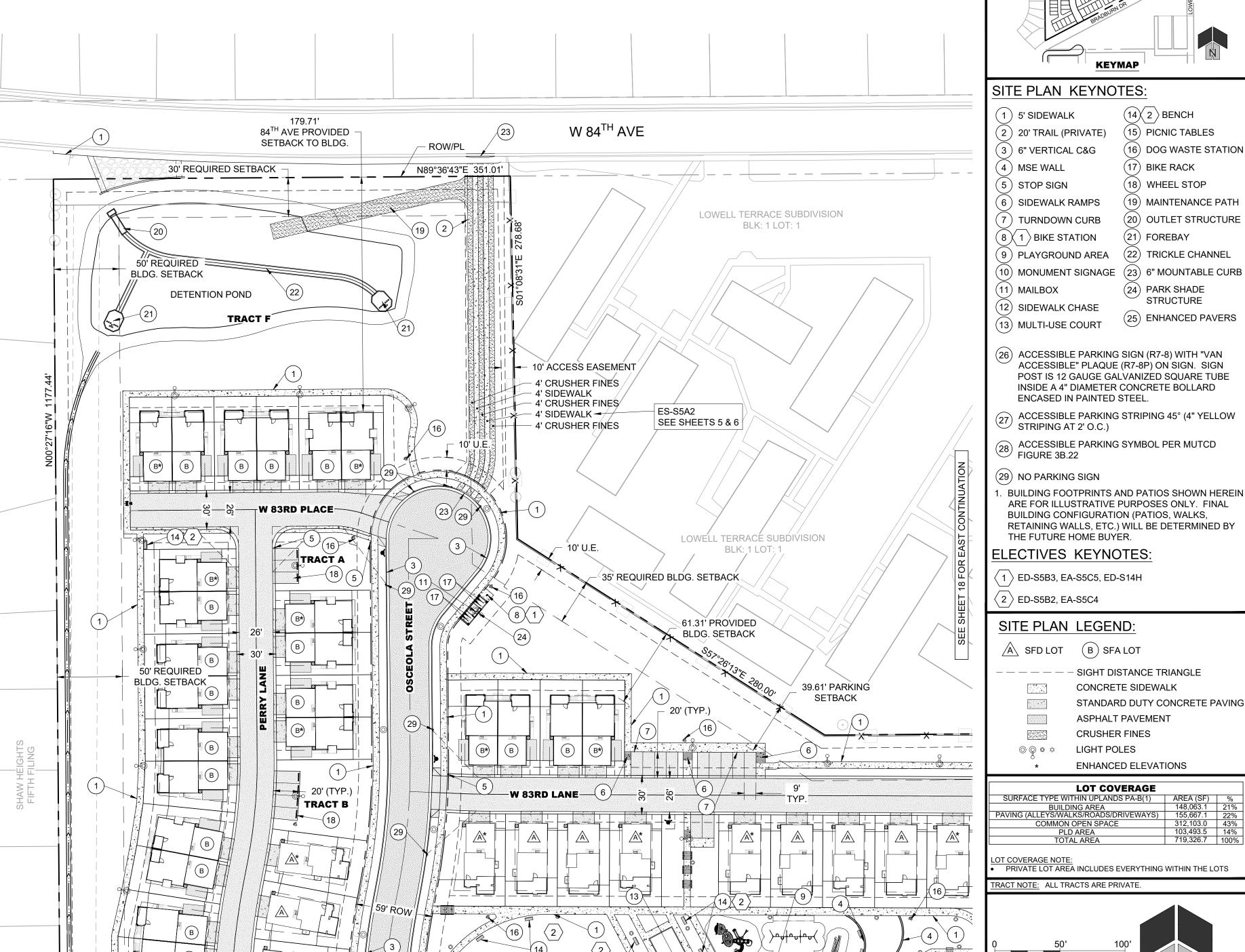
PRIVATE LOT AREA INCLUDES EVERYTHING WITHIN THE LOTS

RACT NOTE: ALL TRACTS ARE PRIVATE.



PLAN OFFICIAL DEVELOPMENT PREPARED: 01.26.2023 R E V I S I O N S SUB-02: 04.13.23 SUB-03: 06.07.23

OF 87 SITE PLAN



SEE SHEET 17 FOR

SOUTH CONTINUATION

06.07.2023

DATE:

COLORAD

**WESTMINSTER**,

 $\overline{\phantom{a}}$ 

Y

OC

B

2

FILING

## W 84TH AVE OFFICIAL DEVELOPMENT PLAN UPLANDS - FILING NO. 2 - BLOCK 1 A PLANNED UNIT DEVELOPMENT IN THE CITY OF WESTMINSTER SHEET 17 OF 87 SEE SHEET 16 FOR NORTH CONTINUATION **KEYMAP**

# CAGE CIVIL ENGINEERING

#### SITE PLAN KEYNOTES:

- (14)(2) BENCH 1) 5' SIDEWALK
- (15) PICNIC TABLES ( 2 ) 20' TRAIL (PRIVATE)
- (3) 6" VERTICAL C&G (16) DOG WASTE STATION (4) MSE WALL (17) BIKE RACK
- (5) STOP SIGN (18) WHEEL STOP (6) SIDEWALK RAMPS (19) MAINTENANCE PATH
- (20) OUTLET STRUCTURE (7) TURNDOWN CURB
- 9 PLAYGROUND AREA (22) TRICKLE CHANNEL
- (10) MONUMENT SIGNAGE (23) 6" MOUNTABLE CURB (24) PARK SHADE (11) MAILBOX
- (12) SIDEWALK CHASE

(8)(1) BIKE STATION

- (13) MULTI-USE COURT
- (25) ENHANCED PAVERS

STRUCTURE

(21) FOREBAY

- (26) ACCESSIBLE PARKING SIGN (R7-8) WITH "VAN ACCESSIBLE" PLAQUE (R7-8P) ON SIGN. SIGN POST IS 12 GAUGE GALVANIZED SQUARE TUBE INSIDE A 4" DIAMETER CONCRETE BOLLARD **ENCASED IN PAINTED STEEL**
- ACCESSIBLE PARKING STRIPING 45° (4" YELLOW STRIPING AT 2' O.C.)
- 28 ACCESSIBLE PARKING SYMBOL PER MUTCD FIGURE 3B.22
- (29) NO PARKING SIGN
- . BUILDING FOOTPRINTS AND PATIOS SHOWN HEREIN ARE FOR ILLUSTRATIVE PURPOSES ONLY. FINAL BUILDING CONFIGURATION (PATIOS, WALKS, RETAINING WALLS, ETC.) WILL BE DETERMINED BY THE FUTURE HOME BUYER.

#### **ELECTIVES KEYNOTES:**

- ( 1 ) ED-S5B3, EA-S5C5, ED-S14H
- $\langle$  2  $\rangle$  ED-S5B2, EA-S5C4

#### SITE PLAN LEGEND:

A SFD LOT (B) SFA LOT

SIGHT DISTANCE TRIANGLE CONCRETE SIDEWALK

STANDARD DUTY CONCRETE PAVING

ASPHALT PAVEMENT **CRUSHER FINES** 

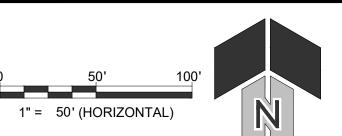
LIGHT POLES  $\bigcirc\bigcirc\bigcirc\bigcirc\bigcirc$ **ENHANCED ELEVATIONS** 

LOT COVERAGE		
SURFACE TYPE WITHIN UPLANDS PA-B(1)	AREA (SF)	%
BUILDING AREA	148,063.1	21%
PAVING (ALLEYS/WALKS/ROADS/DRIVEWAYS)	155,667.1	22%
COMMON OPEN SPACE	312,103.0	43%
PLD AREA	103,493.5	14%
TOTAL AREA	719,326.7	100%

OT COVERAGE NOTE: PRIVATE LOT AREA INCLUDES EVERYTHING WITHIN THE LO

RACT NOTE: ALL TRACTS ARE PRIVATE.

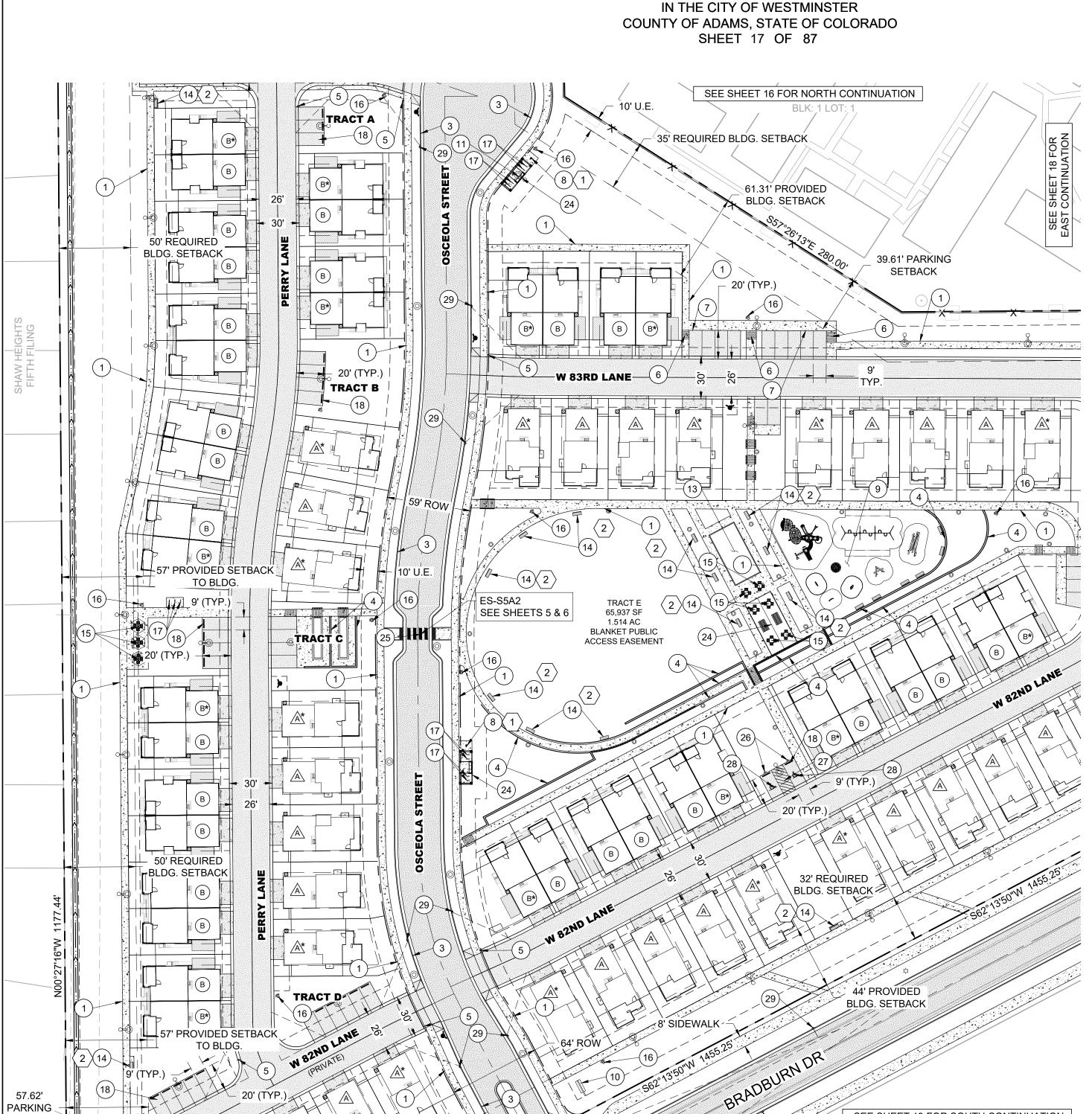
SEE SHEET 19 FOR SOUTH CONTINUATION



% 21% 22% 43% 14% 100%	OFFICIAL DEVELOPMENT P PREPARED: 01.26.2023	RFVISIONS
	OFFICIAL PREPAR	α.
	17	

2 2 2 04.13.2 06.07.2

OF 87 SITE PLAN



**SETBACK** 

CAGE

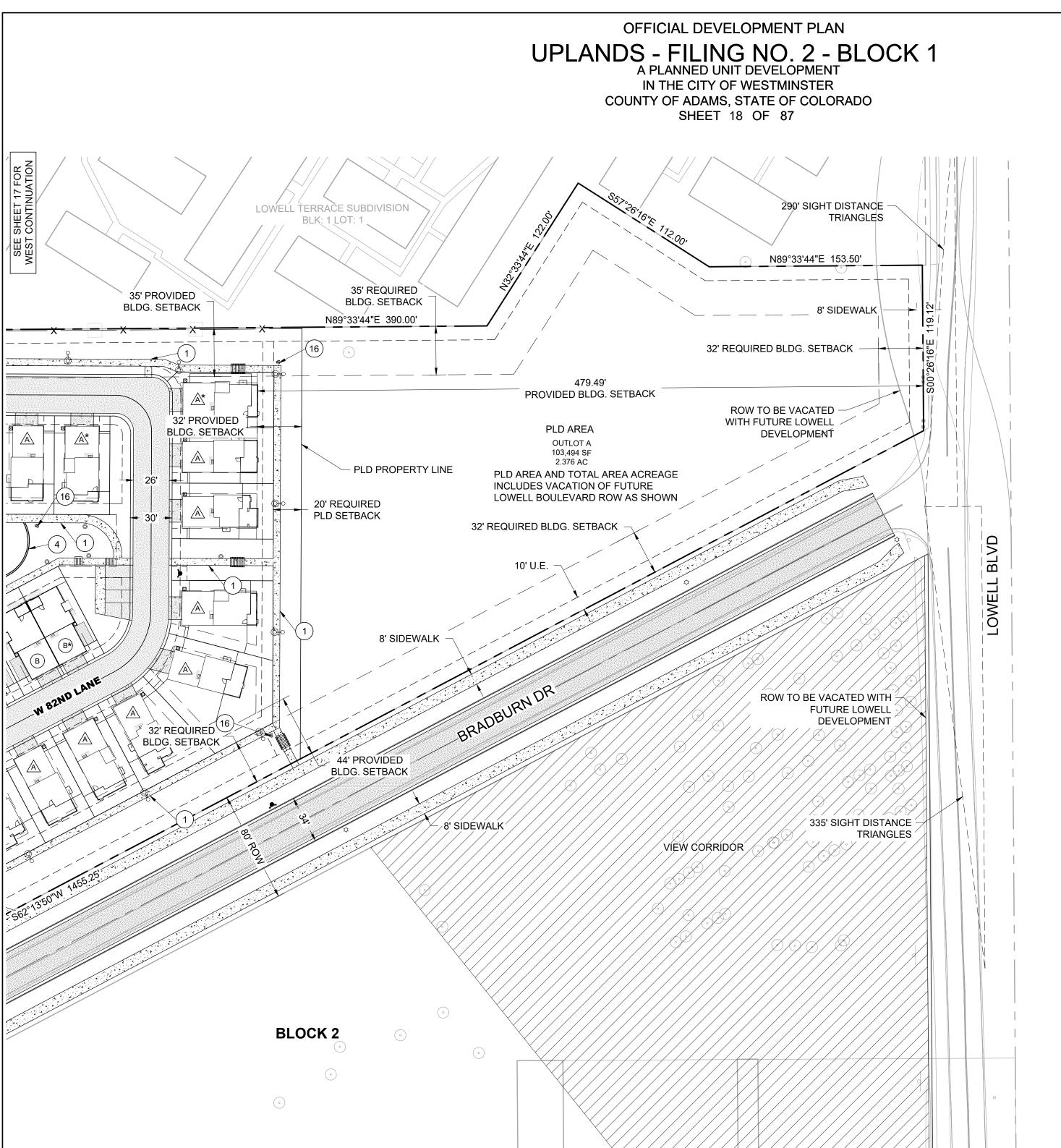
CIVIL ENGINEERING

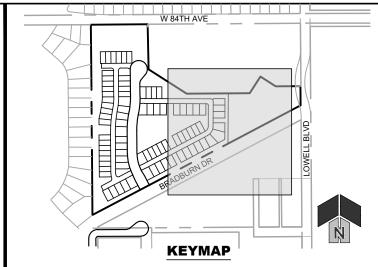
06.07.2023

DATE:

COLORADO

**WESTMINSTER**,





#### SITE PLAN KEYNOTES:

1) 5' SIDEWALK ( 2 ) 20' TRAIL (PRIVATE)

(3) 6" VERTICAL C&G

(4) MSE WALL

14 2 BENCH

(15) PICNIC TABLES (16) DOG WASTE STATION

(17) BIKE RACK

(5) STOP SIGN (18) WHEEL STOP (19) MAINTENANCE PATH (6) SIDEWALK RAMPS

(20) OUTLET STRUCTURE (7) TURNDOWN CURB (8)(1) BIKE STATION

(21) FOREBAY 9 PLAYGROUND AREA (22) TRICKLE CHANNEL

(10) MONUMENT SIGNAGE

(12) SIDEWALK CHASE

(11) MAILBOX

(13) MULTI-USE COURT

(24) PARK SHADE STRUCTURE

(25) ENHANCED PAVERS

(23) 6" MOUNTABLE CURB

(26) ACCESSIBLE PARKING SIGN (R7-8) WITH "VAN ACCESSIBLE" PLAQUE (R7-8P) ON SIGN. SIGN POST IS 12 GAUGE GALVANIZED SQUARE TUBE INSIDE A 4" DIAMETER CONCRETE BOLLARD **ENCASED IN PAINTED STEEL** 

ACCESSIBLE PARKING STRIPING 45° (4" YELLOW STRIPING AT 2' O C \ STRIPING AT 2' O.C.)

28 ACCESSIBLE PARKING SYMBOL PER MUTCD FIGURE 3B.22

(29) NO PARKING SIGN

1. BUILDING FOOTPRINTS AND PATIOS SHOWN HEREIN ARE FOR ILLUSTRATIVE PURPOSES ONLY. FINAL BUILDING CONFIGURATION (PATIOS, WALKS, RETAINING WALLS, ETC.) WILL BE DETERMINED BY THE FUTURE HOME BUYER.

#### **ELECTIVES KEYNOTES:**

(1) ED-S5B3, EA-S5C5, ED-S14H

 $\langle$  2  $\rangle$  ED-S5B2, EA-S5C4

 $\bigcirc\bigcirc\bigcirc\bigcirc\bigcirc$ 

#### SITE PLAN LEGEND:

(B) SFA LOT A SFD LOT

SIGHT DISTANCE TRIANGLE CONCRETE SIDEWALK

STANDARD DUTY CONCRETE PAVING ASPHALT PAVEMENT

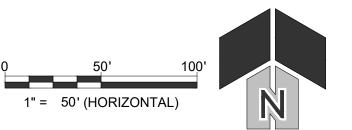
**CRUSHER FINES** LIGHT POLES

**ENHANCED ELEVATIONS** 

LOT COVERAGE		
SURFACE TYPE WITHIN UPLANDS PA-B(1)	AREA (SF)	%
BUILDING AREA	148,063.1	21%
PAVING (ALLEYS/WALKS/ROADS/DRIVEWAYS)	155,667.1	22%
COMMON OPEN SPACE	312,103.0	43%
PLD AREA	103,493.5	14%
TOTAL AREA	719,326.7	100%

LOT COVERAGE NOTE:
• PRIVATE LOT AREA INCLUDES EVERYTHING WITHIN THE LOTS

TRACT NOTE: ALL TRACTS ARE PRIVATE.



PLAN OFFICIAL DEVELOPMENT PREPARED: 01.26.2023

R E V I S I O N S SUB-02: 04.13.23 SUB-03: 06.07.23

OF 87

SITE PLAN

OC A BL 2 **OZ** FILING Q

 $\overline{\phantom{a}}$ 

×

#### OFFICIAL DEVELOPMENT PLAN UPLANDS - FILING NO. 2 - BLOCK 1 A PLANNED UNIT DEVELOPMENT IN THE CITY OF WESTMINSTER COUNTY OF ADAMS, STATE OF COLORADO SHEET 19 OF 87 SEE SHEET 17 FOR NORTH CONTINUATION (2) 20' TRAIL (PRIVATE) (3) 6" VERTICAL C&G (5) STOP SIGN 50' REQUIRED #BLDG. SETBACK 32' REQUIRED BLDG. SETBACK (9)PLAYGROUND AREA (29) 44' PROVIDED TRACT D BLDG. SETBACK «8' SIĎEWALK W 82ND LANE 57' PROVIDED SETBACK TO BLDG. BRADBURNDR 20' (TYP.) 57.62' PARKING SETBACK 8' SIDEWALK 50' REQUIRED SETBACK 240' SIGHT DISTANCE TRIANGLES BLOCK 2 280' SIGHT DISTANCE **TRIANGLES** ES-S5A2 SEE SHEETS 5 & 6 DISTANCE **TRIANGLES** 240' SIGHT DISTANCE TRIANGLES $\bigcirc\bigcirc\bigcirc\bigcirc\bigcirc$ 3.5' SIDEWALK 82<sup>ND</sup> AVENUE CON 3' SIDEWALK PLACE 2' SIDEWALK



#### SITE PLAN KEYNOTES:

- (1) 5' SIDEWALK
- 14 2 BENCH
- (16) DOG WASTE STATION

(15) PICNIC TABLES

- (4) MSE WALL
- (17) BIKE RACK (18) WHEEL STOP
- (6) SIDEWALK RAMPS
- (19) MAINTENANCE PATH (20) OUTLET STRUCTURE
- (7) TURNDOWN CURB (8)1 BIKE STATION
- (21) FOREBAY (22) TRICKLE CHANNEL
- (10) MONUMENT SIGNAGE (23) 6" MOUNTABLE CURB (24) PARK SHADE
- (11) MAILBOX
- (12) SIDEWALK CHASE
- STRUCTURE (25) ENHANCED PAVERS
- (13) MULTI-USE COURT
- (26) ACCESSIBLE PARKING SIGN (R7-8) WITH "VAN ACCESSIBLE" PLAQUE (R7-8P) ON SIGN. SIGN POST IS 12 GAUGE GALVANIZED SQUARE TUBE INSIDE A 4" DIAMETER CONCRETE BOLLARD **ENCASED IN PAINTED STEEL**
- ACCESSIBLE PARKING STRIPING 45° (4" YELLOW STRIPING AT 2' O.C.)
- 28 ACCESSIBLE PARKING SYMBOL PER MUTCD FIGURE 3B.22
- (29) NO PARKING SIGN
- 1. BUILDING FOOTPRINTS AND PATIOS SHOWN HEREIN ARE FOR ILLUSTRATIVE PURPOSES ONLY. FINAL BUILDING CONFIGURATION (PATIOS, WALKS, RETAINING WALLS, ETC.) WILL BE DETERMINED BY THE FUTURE HOME BUYER.

#### ELECTIVES KEYNOTES:

- (1) ED-S5B3, EA-S5C5, ED-S14H
- $\langle$  2  $\rangle$  ED-S5B2, EA-S5C4

#### SITE PLAN LEGEND:

(B) SFA LOT A SFD LOT

SIGHT DISTANCE TRIANGLE CONCRETE SIDEWALK

> STANDARD DUTY CONCRETE PAVING **ASPHALT PAVEMENT**

**CRUSHER FINES** LIGHT POLES

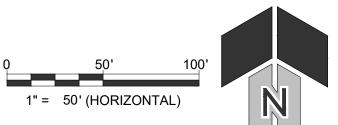
**ENHANCED ELEVATIONS** 

LOT COVERAGE		
SURFACE TYPE WITHIN UPLANDS PA-B(1)	AREA (SF)	%
BUILDING AREA	148,063.1	21%
PAVING (ALLEYS/WALKS/ROADS/DRIVEWAYS)	155,667.1	22%
COMMON OPEN SPACE	312,103.0	43%
PLD AREA	103,493.5	14%
TOTAL AREA	719,326.7	100%

LOT COVERAGE NOTE:

PRIVATE LOT AREA INCLUDES EVERYTHING WITHIN THE LOTS

RACT NOTE: ALL TRACTS ARE PRIVATE.



PLAN OFFICIAL DEVELOPMENT PREPARED: 01.26.2023 R E V I S I O N S SUB-02: 04.13.23 SUB-03: 06.07.23

OF 87

SITE PLAN

CAGE

CIVIL ENGINEERING

 $\overline{\phantom{a}}$ 

Y

OC

 $\mathbf{m}$ 

2

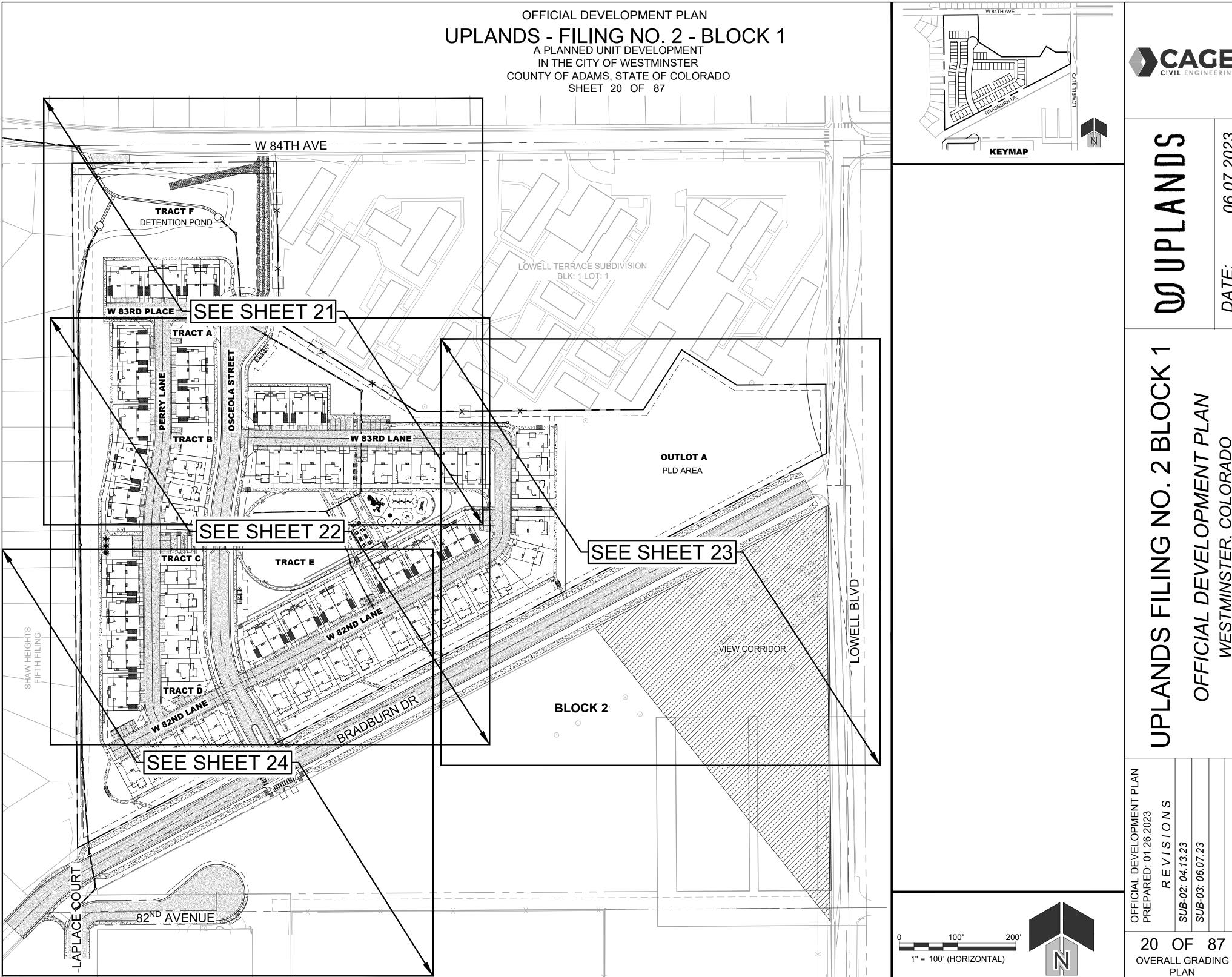
Ž

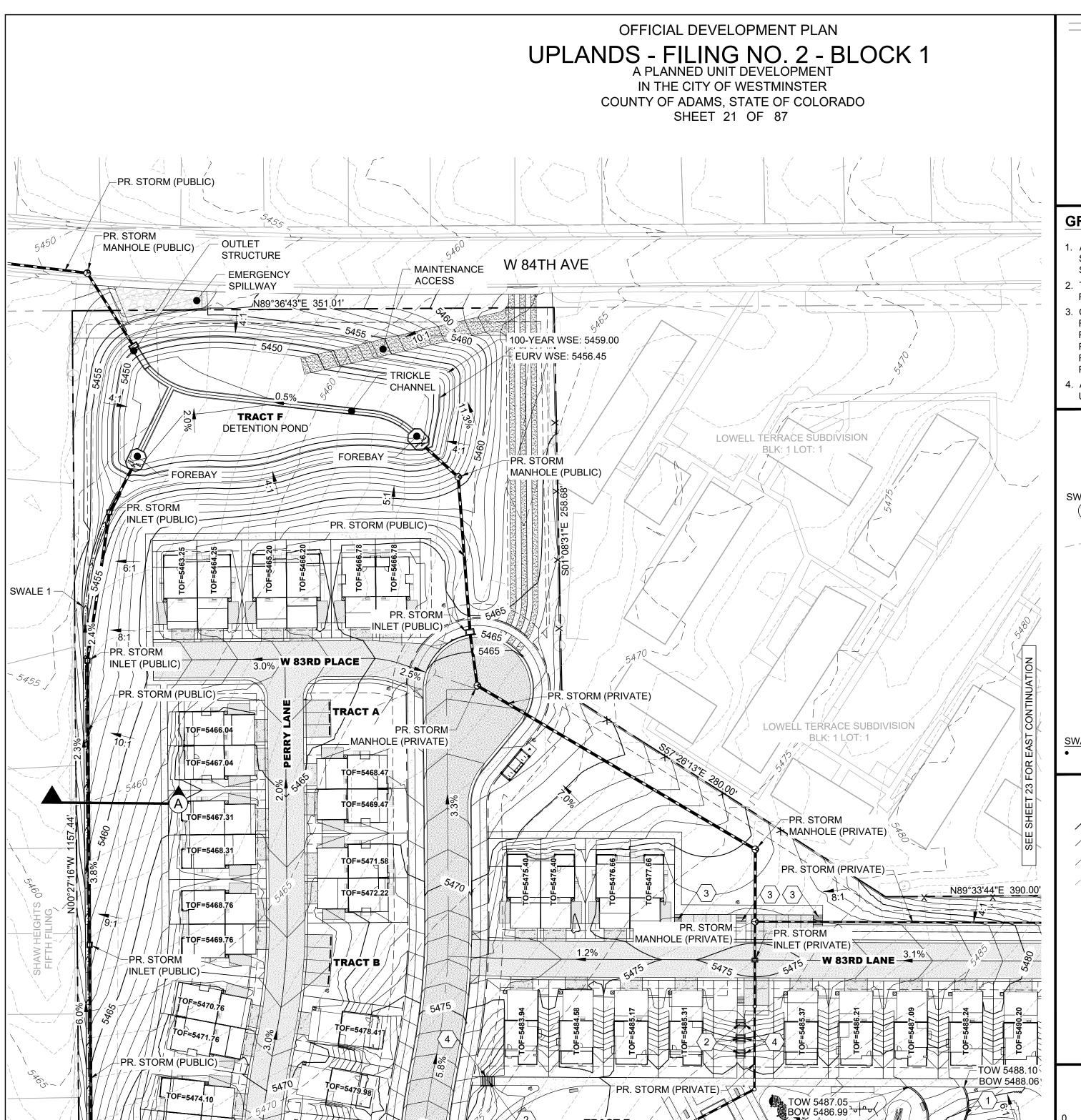
(D) Z

DATE:

06.07.2023

AN COLORAD **WESTMINSTER**,





TRACT E

PR. STORM (PRÍVATE)

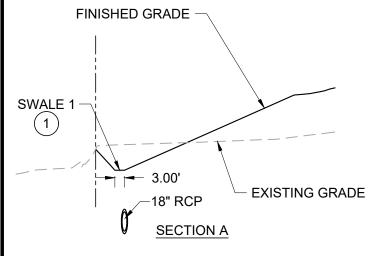
SEE SHEET 22 FOR

SOUTH CONTINUATION




#### **GRADING PLAN NOTES:**

- ALL SIDEWALKS SHALL HAVE A MAXIMUM CROSS SLOPE OF 2% AND A MAXIMUM LONGITUDINAL SLOPE OF 5% (EXCLUDING RAMPS).
- 2. THE MAXIMUM LONGITUDINAL SLOPE OF ANY ADA RAMP SHALL BE 8.33%
- 3. CONTRACTOR TO REFER TO THE GEOTECHNICAL REPORT TO ENSURE ALL SUBGRADE PREPARATION REQUIREMENTS, PAVEMENT RECOMMENDATIONS, MINIMUM SLOPE REQUIREMENTS, AND ALL OTHER APPLICABLE REQUIREMENTS ARE MET.
- 4. ALL STORM SEWER INFRASTRUCTURE IS PRIVATE UNLESS OTHERWISE NOTED



SWALE DESIGN NOTES: SWALE 1 TO DISCHARGE INTO DETENTION POND

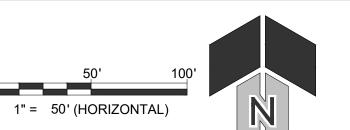
#### **LEGEND**



- $\langle 2 \rangle$  STAIRS
- (3) SIDEWALK RAMPS
- 4 HANDRAIL

#### **ELECTIVES KEYNOTES**

1 ED-E1D2, EA-E1D2



J J OFFICIAL DEVELOPMENT PLAN PREPARED: 01.26.2023 R E V I S I O N S SUB-02: 04.13.23 SUB-03: 06.07.23

OF 87

**GRADING PLAN** 

CAGE

06.07.2023

DATE:

 $\overline{\phantom{a}}$ OCK 图 2 <u>Q</u>

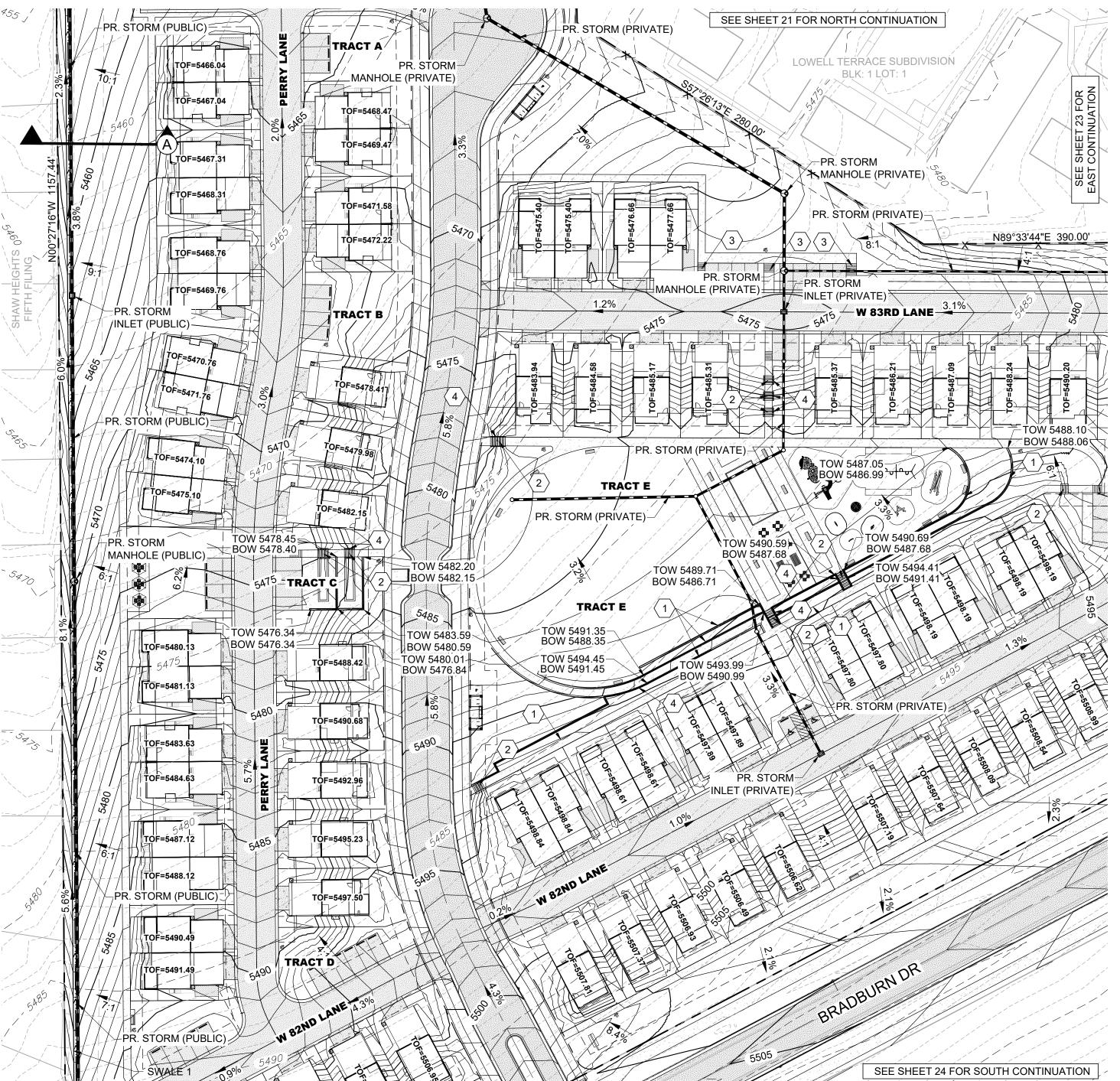
FILING

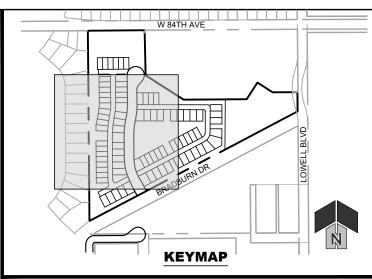
S

D N V

# UPLANDS - FILING NO. 2 - BLOCK 1 A PLANNED UNIT DEVELOPMENT

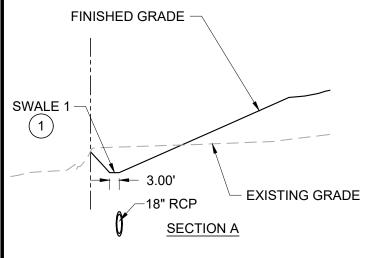
IN THE CITY OF WESTMINSTER COUNTY OF ADAMS, STATE OF COLORADO SHEET 22 OF 87






### **GRADING PLAN NOTES:**

- ALL SIDEWALKS SHALL HAVE A MAXIMUM CROSS SLOPE OF 2% AND A MAXIMUM LONGITUDINAL SLOPE OF 5% (EXCLUDING RAMPS).
- 2. THE MAXIMUM LONGITUDINAL SLOPE OF ANY ADA RAMP SHALL BE 8.33%
- 3. CONTRACTOR TO REFER TO THE GEOTECHNICAL REPORT TO ENSURE ALL SUBGRADE PREPARATION REQUIREMENTS, PAVEMENT RECOMMENDATIONS, MINIMUM SLOPE REQUIREMENTS, AND ALL OTHER APPLICABLE REQUIREMENTS ARE MET.
- 4. ALL STORM SEWER INFRASTRUCTURE IS PRIVATE UNLESS OTHERWISE NOTED.



SWALE DESIGN NOTES: SWALE 1 TO DISCHARGE INTO DETENTION POND

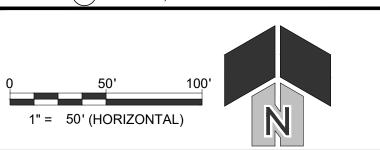
### **LEGEND**



- $\langle 2 \rangle$  STAIRS
- $\langle 3 \rangle$  SIDEWALK RAMPS  $\langle 4 \rangle$  HANDRAIL

### **ELECTIVES KEYNOTES**

(1) ED-E1D2, EA-E1D2





06.07.2023

DATE:

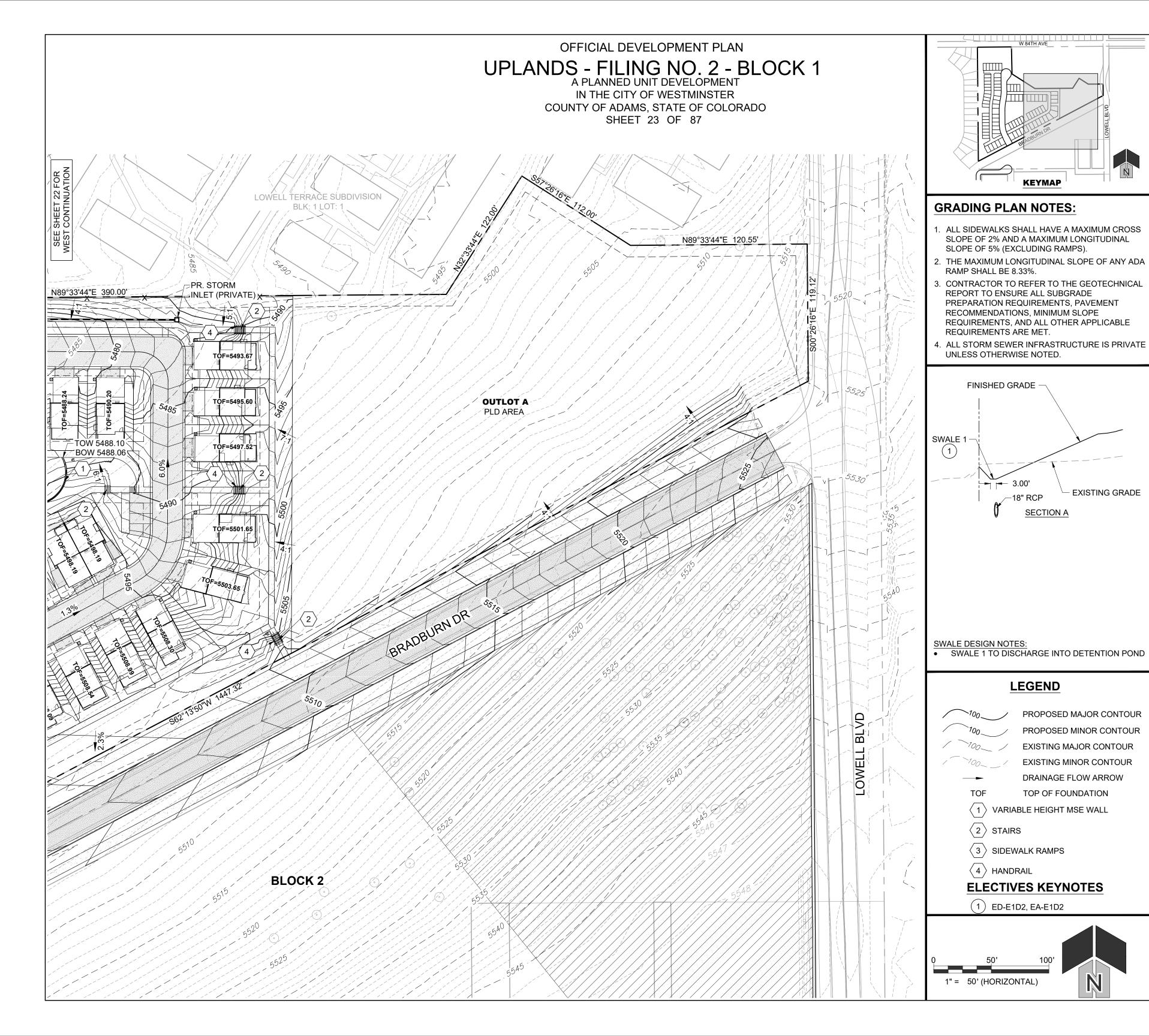
 $\overline{\phantom{a}}$ 

OCK B 2 <u>Q</u> FILING S D N V J J

OFFICIAL DEVELOPMENT PLAN PREPARED: 01.26.2023 R E V I S I O N S 12: 04.13.23 13: 06.07.23 SUB-02: SUB-03:

OF 87

**GRADING PLAN** 





06.07.2023

 $\overline{\phantom{a}}$ 

DATE:

**WESTMINSTER**,

OCK B 2 <u>Q</u> FILING S Q N V

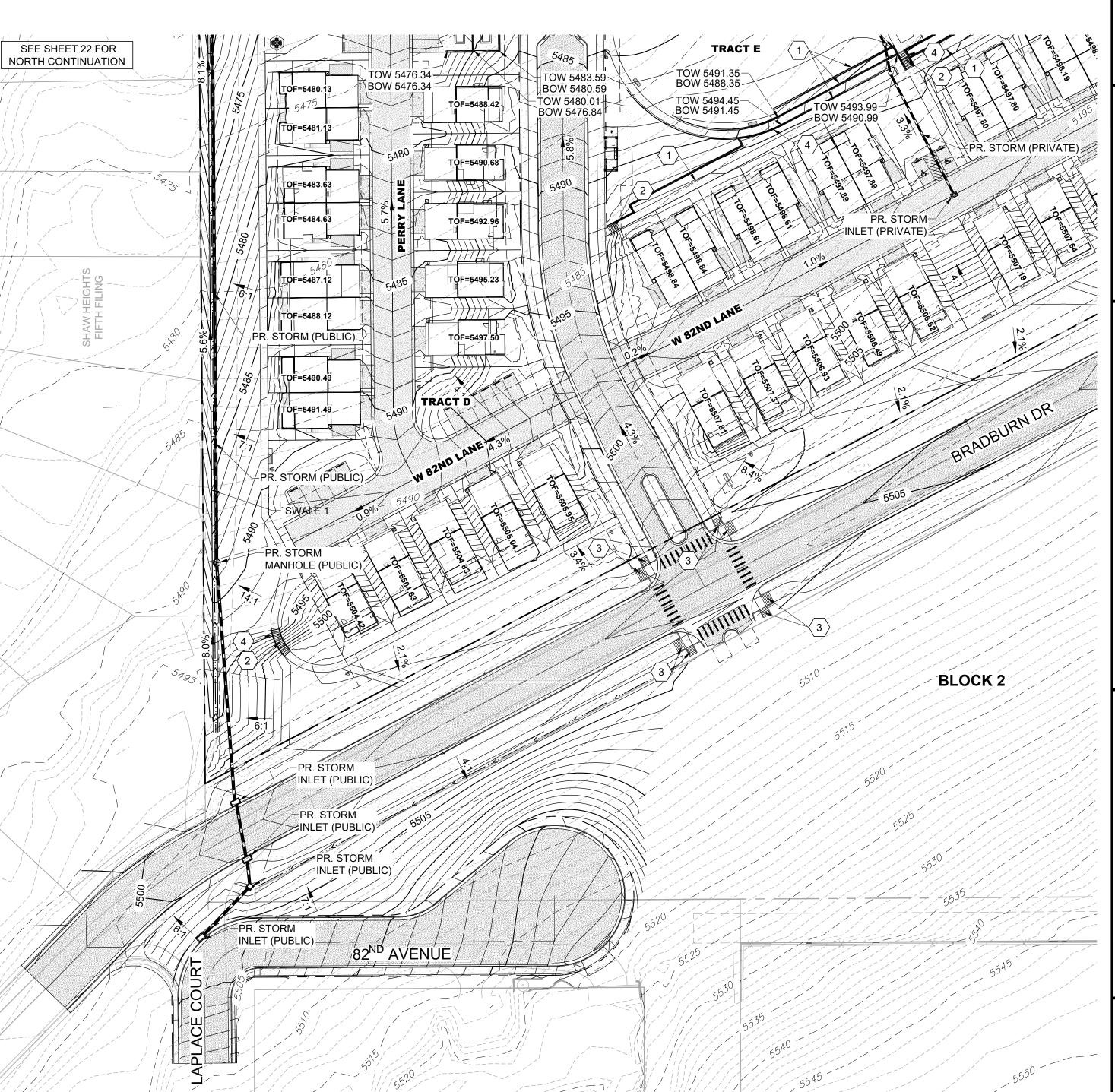
EXISTING GRADE

OFFICIAL DEVELOPMENT PLAN PREPARED: 01.26.2023 R E V I S I O N S SUB-02: 04.13.23 SUB-03: 06.07.23

OF 87 **GRADING PLAN** 

# UPLANDS - FILING NO. 2 - BLOCK 1 A PLANNED UNIT DEVELOPMENT

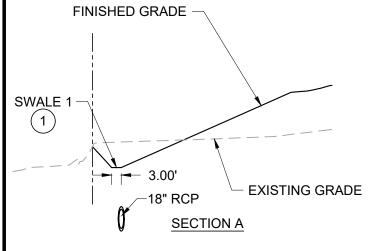
IN THE CITY OF WESTMINSTER COUNTY OF ADAMS, STATE OF COLORADO SHEET 24 OF 87





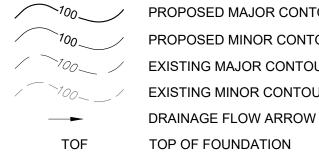
### **GRADING PLAN NOTES:**

- ALL SIDEWALKS SHALL HAVE A MAXIMUM CROSS SLOPE OF 2% AND A MAXIMUM LONGITUDINAL SLOPE OF 5% (EXCLUDING RAMPS).
- 2. THE MAXIMUM LONGITUDINAL SLOPE OF ANY ADA RAMP SHALL BE 8.33%
- 3. CONTRACTOR TO REFER TO THE GEOTECHNICAL REPORT TO ENSURE ALL SUBGRADE PREPARATION REQUIREMENTS, PAVEMENT RECOMMENDATIONS, MINIMUM SLOPE REQUIREMENTS, AND ALL OTHER APPLICABLE REQUIREMENTS ARE MET.
- 4. ALL STORM SEWER INFRASTRUCTURE IS PRIVATE UNLESS OTHERWISE NOTED.



SWALE DESIGN NOTES: SWALE 1 TO DISCHARGE INTO DETENTION POND

### **LEGEND**



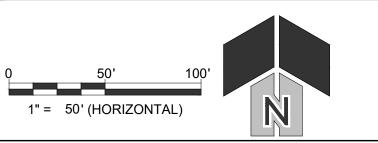
PROPOSED MAJOR CONTOUR PROPOSED MINOR CONTOUR **EXISTING MAJOR CONTOUR EXISTING MINOR CONTOUR** 

TOP OF FOUNDATION

- $\langle$  1  $\rangle$  VARIABLE HEIGHT MSE WALL
- $\langle 2 \rangle$  STAIRS
- (3) SIDEWALK RAMPS
- 4 HANDRAIL

### **ELECTIVES KEYNOTES**

1 ED-E1D2, EA-E1D2



CAGE
CIVIL ENGINEERING

06.07.2023

DATE:

 $\overline{\phantom{a}}$ 

OCK OCK B 2 <u>Q</u> S AND J J

OFFICIAL DEVELOPMENT PLAN PREPARED: 01.26.2023 R E V I S I O N S 12: 04.13.23 13: 06.07.23 SUB-02: SUB-03:

OF 87 **GRADING PLAN** 

1" = 100' (HORIZONTAL)

TRACT F
DETENTION POND

W 83RD PLACE SEE SHEET

TRACT B

TRACT C

SEE SHEET

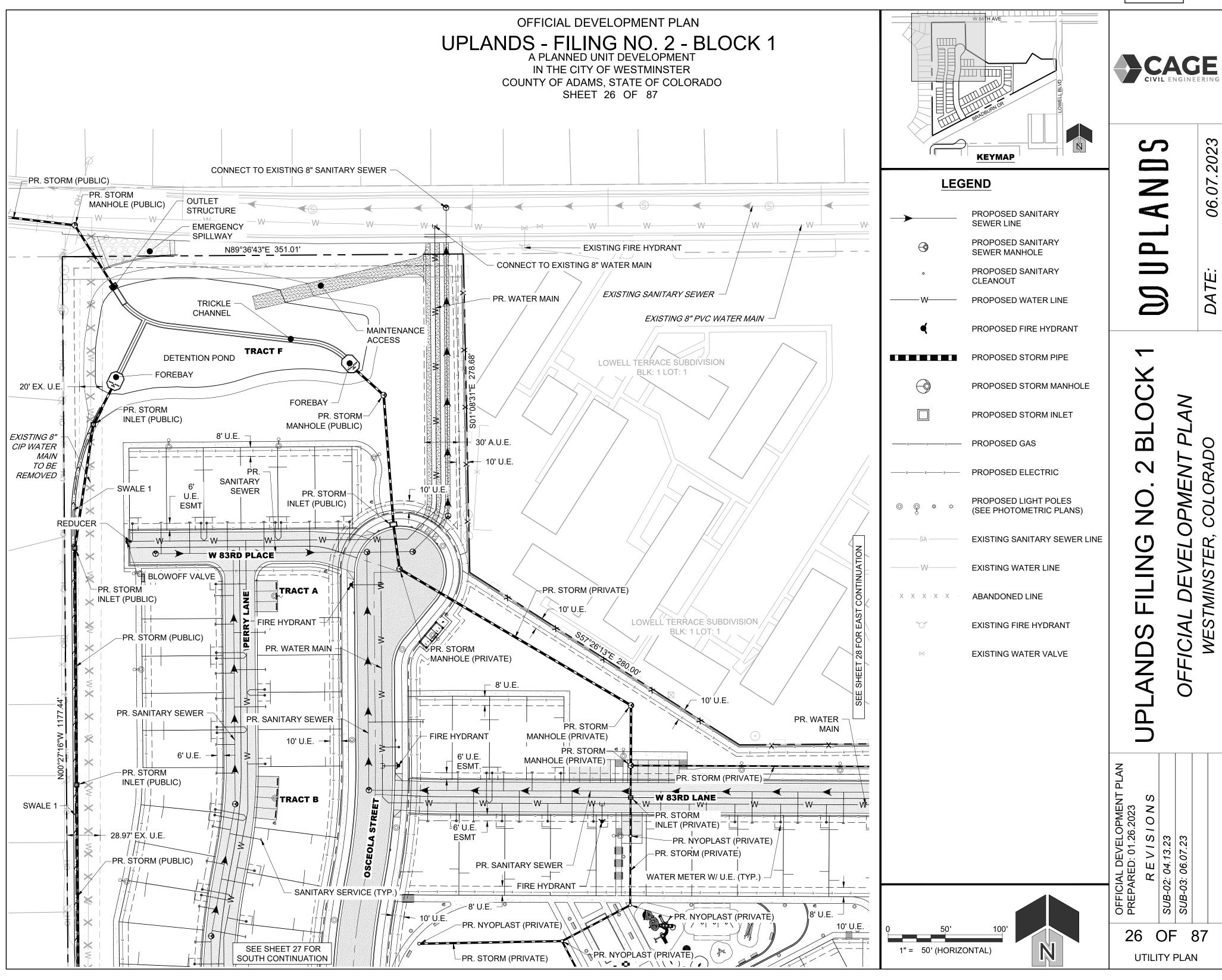
82<sup>ND</sup> AVENUE.

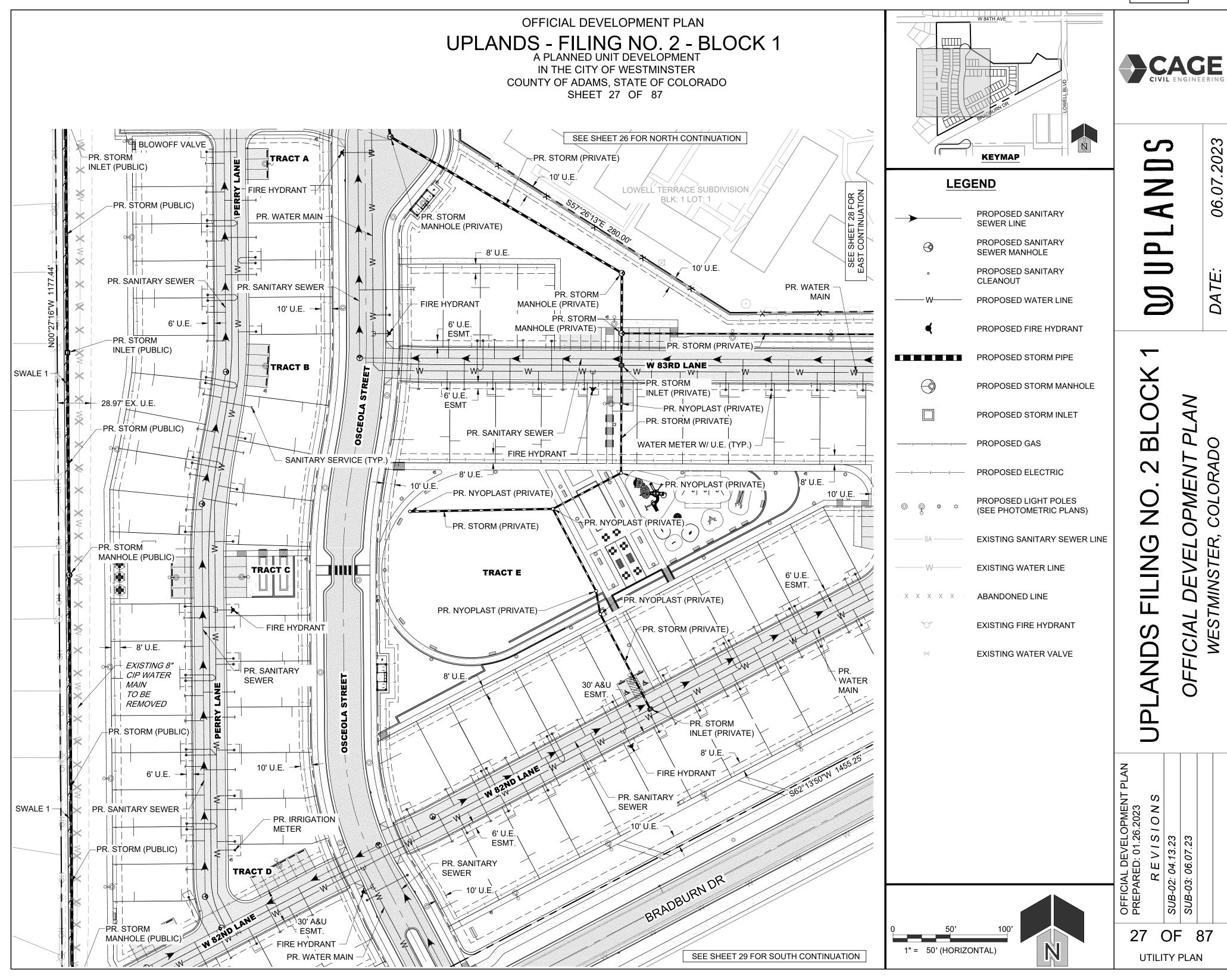
SEE SHEET 27

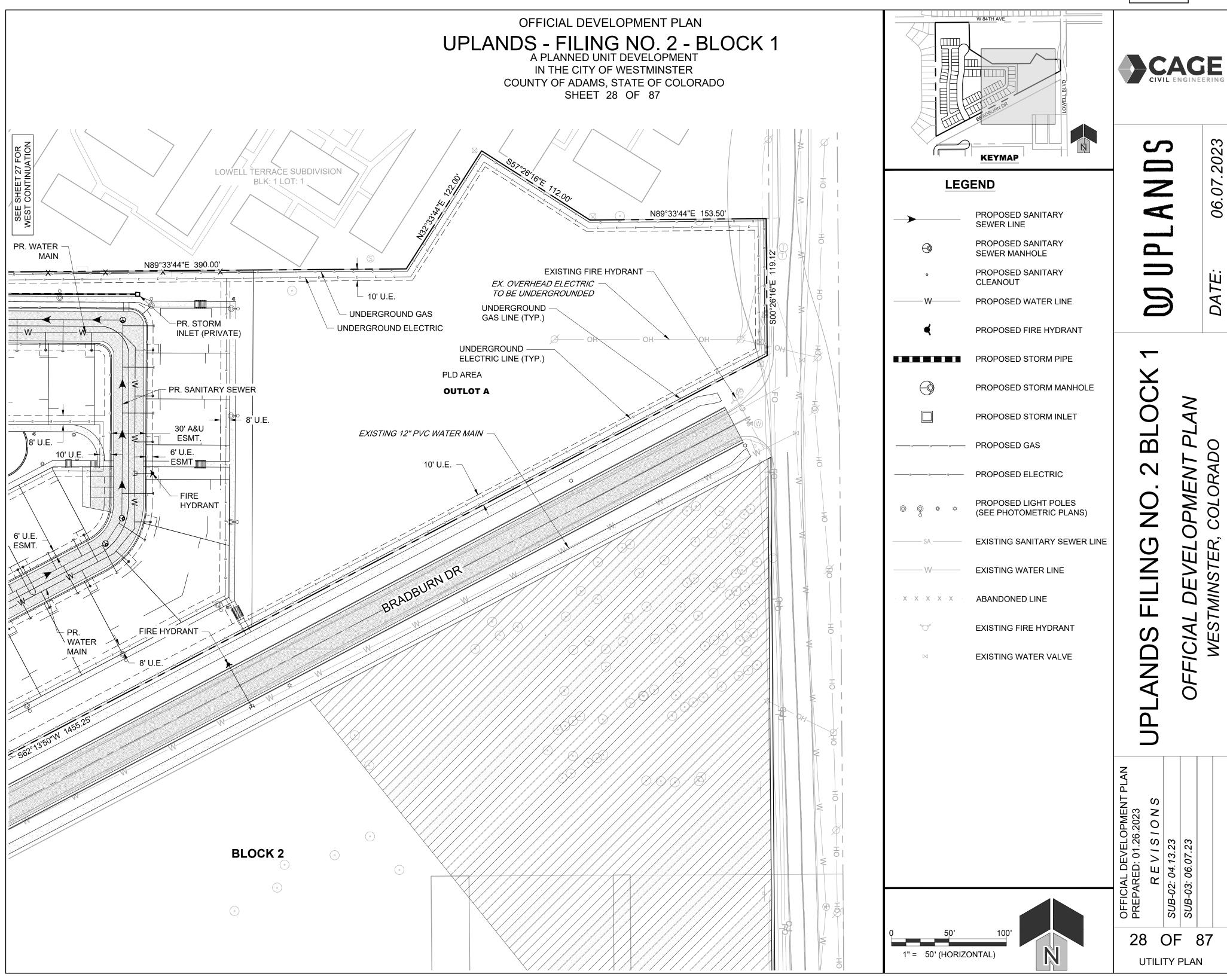
TRACT E

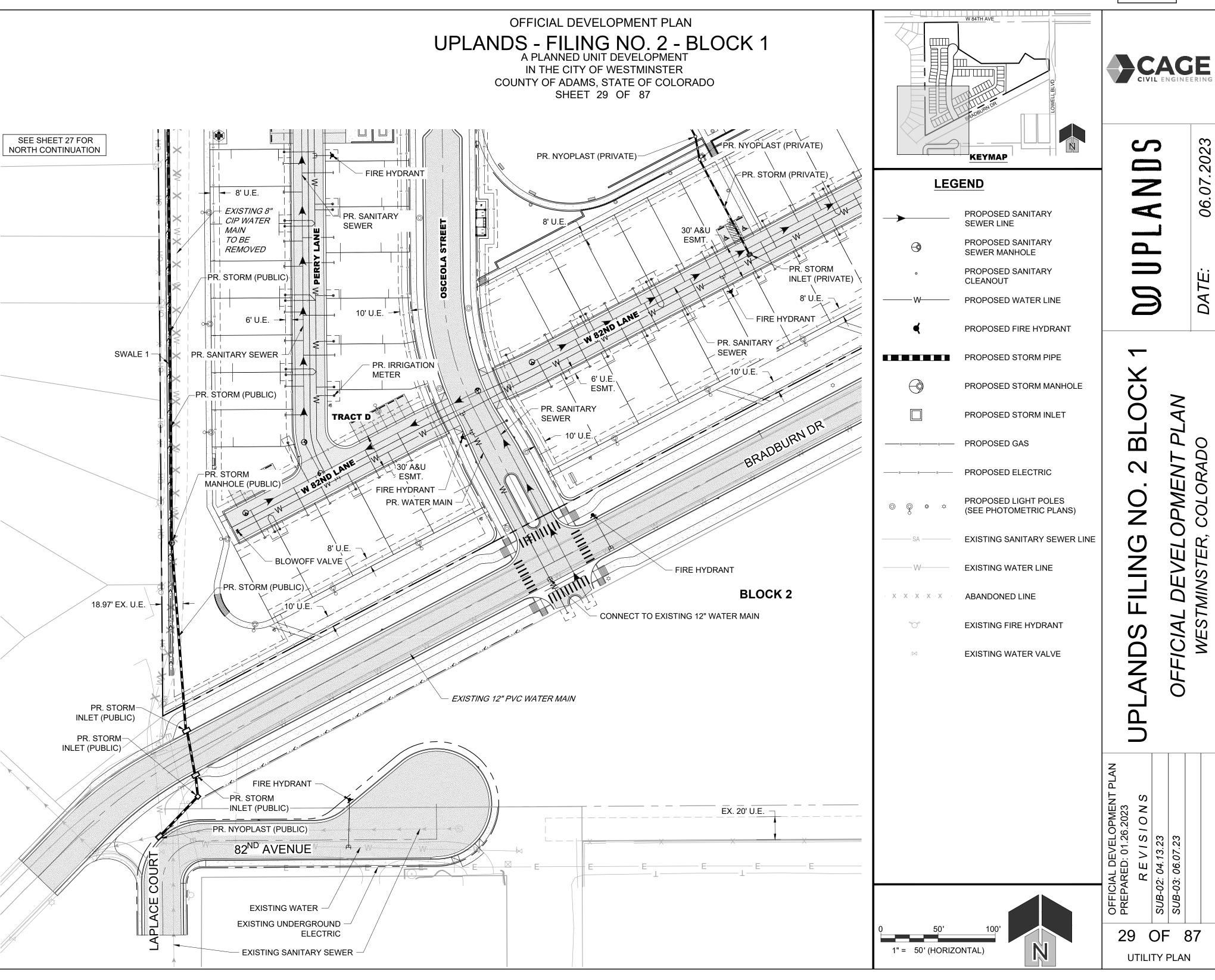
25 OF 87

OVERALL UTILITY PLAN









### UPLANDS - FILING NO. 2 - BLOCK 1

A PLANNED UNIT DEVELOPMENT IN THE CITY OF WESTMINSTER COUNTY OF ADAMS, STATE OF COLORADO SHEET 30 OF 87

### WESTMINSTER STANDARD STATEMENTS

- A. ALL LANDSCAPING SHALL BE IN CONFORMANCE WITH LANDSCAPE REGULATIONS, 2004 EDITION AND ORDINANCE NO. 3133, SERIES OF 2004.
- THE TOTAL WATER BUDGET SHALL NOT EXCEED 15 GALLONS/SQUARE FEET/IRRIGATION SEASON (YEAR), UNLESS APPROVED OTHERWISE BY THE CITY.
- LANDSCAPING SHALL BE PLANTED AND MAINTAINED IN A LIVING CONDITION BY THE OWNER. ALL LANDSCAPE IMPROVEMENTS/MATERIALS MUST HAVE A 100% ONGOING SURVIVAL RATE. ANY DEAD OR DAMAGED PLANT MATERIAL, (AS DETERMINED BY THE CITY), SHALL BE REPLACED WITHIN 6 MONTHS OF NOTIFICATION BY THE CITY. ALL LANDSCAPE IMPROVEMENTS/MATERIALS MUST BE MAINTAINED AS REQUIRED BY THE LANDSCAPE REGULATIONS AND THIS OFFICIAL DEVELOPMENT PLAN.
- D. SOIL PREPARATION FOR ALL NON-HARDSCAPE AREAS SHALL INCLUDE TOPSOIL AND/OR ORGANIC MATTER (COMPOST OR AGED GROUND MANURE) AND SHALL BE ADDED AT A RATE OF FIVE CUBIC YARDS PER ONE THOUSAND SQUARE FEET AND TILLED 8" DEPTH INTO THE SOIL. AN INSPECTION AND AFFIDAVIT REGARDING SOIL PREPARATION WILL BE REQUIRED.
- E. ALL SINGLE FAMILY LOTS ARE REQUIRED TO HAVE SOIL AMENDMENT INSTALLED BY THE DEVELOPER IN ALL YARD AREAS NOT COVERED BY HARDSCAPE.
- F. AN AUTOMATIC UNDERGROUND IRRIGATION SYSTEM IS REQUIRED FOR ALL LANDSCAPE AREAS. AN IRRIGATION AUDIT WILL BE REQUIRED FOR ALL IRRIGATION SYSTEMS, EXCEPTING THOSE INSTALLED BY THE SINGLE FAMILY DETACHED HOMEOWNER.
- G. IRRIGATION SYSTEMS SHALL BE MAINTAINED AND PERIODICALLY ADJUSTED TO ASSURE WATERING EFFICIENCY AND CONSERVATION METHODS. IRRIGATION SHOULD NOT OCCUR BETWEEN THE HOURS OF 10 A.M. AND 6 P.M. IN ORDER TO REDUCE EVAPORATION. EXCESSIVE WATER RUN OFF, AS DETERMINED BY THE CITY, IS NOT PERMITTED.
- H. NO TREE OR SHRUB WILL BE PLANTED WITHIN 5' OF A FIRE HYDRANT.
- ALL SHRUB BED AREAS SHALL BE SEPARATED FROM SOD AREAS BY EDGING MATERIAL. MULCH SHALL BE PLACED OVER A SUITABLE WEED BARRIER FABRIC.
- J. FINAL LANDSCAPING AND IRRIGATION DRAWINGS AND PRIVATE IMPROVEMENTS AGREEMENT SHALL BE SUBMITTED TO THE CITY OF WESTMINSTER FOR REVIEW AND APPROVAL PRIOR TO APPROVAL OF FINAL PLAT.
- K. DEVELOPER SHALL ENSURE THAT THE LANDSCAPE PLAN IS COORDINATED WITH THE PLANS PREPARED BY OTHER CONSULTANTS SO THAT THE PROPOSED GRADING, STORM DRAINAGE, OR OTHER CONSTRUCTION DOES NOT CONFLICT WITH NOR PRECLUDE INSTALLATION AND MAINTENANCE OF LANDSCAPE ELEMENTS AS DESIGNATED ON THIS PLAN



NORRIS-DESIGN.COM

2

2023 07. 06.

DATE:

COLORAD

STMINSTER,

OCK A D  $\mathbf{\Omega}$ 2 9 ILING ILING D 

OFFICIAL DEVELOPMENT PLAN PREPARED: 01.26.2023

R E V I S I O N S SUB-02: 04.13.23 SUB-03: 06.07.23 OF 87 LANDSCAPE NOTES



# UPLANDS - FILING NO. 2 - BLOCK 1 A PLANNED UNIT DEVELOPMENT

IN THE CITY OF WESTMINSTER COUNTY OF ADAMS, STATE OF COLORADO SHEET 31 OF 87

	COMMON SPACE: PRIVATE LANDSCAPE AREA * (312,103 SF = 43%)			RIGHT-OF-WA	AY AREA (35,82	7 SF)	PRIVATE	PARK (60,027 S	F = 8.3%)
	LANDSCAPE RATIO	# REQUIRED	#PROVIDED	LANDSCAPE RATIO	# REQUIRED	#PROVIDED	LANDSCAPE RATIO	# REQUIRED	#PROVIDED
ΞS	1 / 550 SF	568	350**	1 / 500 SF	72	80	1 / 550 SF	109	62***
JBS	3 / 550 SF	1,702	2,600**	3 / 550 SF	195	668	3 / 550 SF	327	499

LANDSCAPE QUANTITIES: HIGH WATER TURF AREA					
TOTAL LANDSCAPE AREA	MAX HIGH WATER TURF AREA (LESS THAN 20%)	PROVIDED HIGH WATER TURF AREA			
312,103	< 62,421 SF	22,116 SF (7.1%)			

SOIL AMENDMENT REQUIRED					
PRIVATE LANDSCAPE AREA *	312,103	X 5 YDS/1000 SF =	1,561	CU. YDS.	
RIGHT-OF-WAY AREA	35,827	X 5 YDS/1000 SF =	179	CU. YDS.	
TOTAL: 347,930 1,740 CU. YDS.					

AREA (SF)

148,063.1 21%

155,667.1 | 22%

312,103.0 43%

103,493.5 | 14%

719,326.7 100%

398,088

1,395,770

451,737

2,245,595

GAL / SF

% OF SITE

EA-E1C2, NOTE ED-E1C2 - \* EXCLUDES PLD

**BUILDING AREA** 

PLD AREA

**TOTAL AREA** 

LANDSCAPE

HYDROZONE

HIGH

LOW

MEDIUM

TOTAL ALL

**HYDROZONES** 

**COMMON OPEN SPACE** 

LANDSCAPE WATER BUDGET

COVERAGE (%)

7.1

48.2

TOTAL GAL / TOTAL LANDSCAPED AREA =

SURFACE TYPE WITHIN UPLANDS PA-B(1)

PAVING (ALLEYS / WALKS / ROADS / DRIVEWAYS)

SHRUE

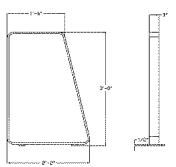
- -10 SHRUBS ARE EQUIVALENT TO 1 TREE
- -3 ORNAMENTAL GRASSES ARE EQUIVALENT TO 1 SHRUB
- \* EXCLUDES PLD, INCLUDES ON LOT HOA MAINTAINED FRONT YARD LANDSCAPE

EA-LA1 —

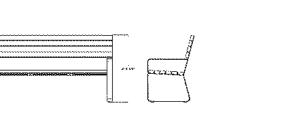
- \*\* INCLUDES REQUIRED 1 TREE AND 10 SHRUBS FOR ALL FRONT YARD LANDSCAPES. FINAL FRONT YARD DESIGNS WILL VARY BASED ON FINAL
- PRODUCT CONFIGURATION. LOT TYPICALS HAVE BEEN PROVIDED FOR REFERENCE.
- \*\*\* DEFICIENCY IN PARK AREA DUE TO ACTIVE PLAY LAWN. LANDSCAPE REQUIREMENTS ARE MADE UP FOR IN ADJACENT LANDSCAPE AREAS.

MATE	RIAL SCHEDULE					
CODE	DESCRIPTION	MANUFACTURER	PRODUCT NAME	COLOR / FINISH	SIZE / DIMENSIONS	NOTES
M-01	WOOD MULCH	PIONEER SAND OR APPROVED EQUAL	GORILLA HAIR CEDAR WOOD MULCH	GORILLA HAIR CEDAR MULCH	3" DEPTH	REFER TO MANUFACTURER'S INSTRUCTIONS FOR INSTALLATION.
M-03	CRUSHER FINES	PIONEER SAND COMPANY OR APPROVED EQUAL	FINES	GRAY OR APPROVED EQUAL	>3/8"	SEE LANDSCAPE NOTES FOR INSTALLATION DEPTH.
M-04	STANDARD CONCRETE	COLORADO HARDSCAPES OR APPROVED EQUAL	STANDARD GRAY CONCRETE	STANDARD GRAY / BROOM FINISHED	SEE PLAN FOR DIMENSIONS, SEE CIVIL FOR DEPTH.]	REFER TO MANUFACTURER'S INSTRUCTIONS FOR INSTALLATION
M-05	PLAY SAFETY SURFACING	RECREATION PLUS, LTD. OR APPROVED EQUAL	ENGINEERED WOOD FIBAR	NATURAL	SEE PLAN FOR DIMENSIONS	REFER TO MANUFACTURER'S INSTRUCTIONS FOR INSTALLATION.
M-06	STEEL EDGING	RYERSON OR APPROVED EQUAL	INTERLOCKING ROLLED TOP EDGER	BLACK	6" X 14" GAUGE	REFER TO MANUFACTURER'S INSTRUCTIONS FOR INSTALLATION.
M-07	RETAINING WALL STONE	ALLAN BLOCK	AB ASHLAR PATTERN WITH CAP	TAN BLEND	8" H X 12" D X 18" L	REFER TO MANUFACTURER'S INSTRUCTIONS FOR INSTALLATION


### SITE AMENITY SCHEDULE



S-01 DESCRIPTION: BIKE RACK MANUFACTURER: SITE PIECES MODEL: MONOLINE DUO BIKE RACK OR APPROVED EQUAL COLOR / FINISH: CAMPFIRE EMBERS POWDER COAT NOTES: SURFACE MOUNT PER MANUFACTURER'S SPECIFICATIONS.



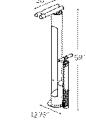
S-05 DESCRIPTION: BENCH MANUFACTURER: SITE PIECES MODEL: MONOLINE BACKED BENCH OR APPROVED EQUAL COLOR / FINISH: DARK CHERRY ALUMINUM SLATS / MIDNIGHT POWDER COAT FINISH NOTES: SURFACE MOUNT PER MANUFACTURER'S SPECIFICATIONS.



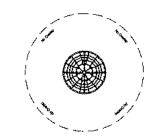
S-11 DESCRIPTION: PLAY STRUCTURE 2 MANUFACTURER: PLAYWORLD MODEL: CHALLENGERS, INFINET #350-1974 COLOR / FINISH: T.B.D. NOTES: REFER TO MANUFACTURER'S INSTRUCTIONS FOR INSTALLATION. AGES



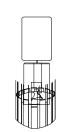
S-02 DESCRIPTION: LITTER RECEPTACLE MANUFACTURER: SITE PIECES MODEL: MONOLINE EDGE LITTER BIN OR APPROVED EQUAL COLOR / FINISH: MIDNIGHT POWDER COAT EXTERIOR, CAMPFIRE EMBERS SYMBOLS NOTES: SURFACE MOUNT PER MANUFACTURER'S SPECIFICATIONS.



S-06 DESCRIPTION: BIKE REPAIR STAND MANUFACTURER: THE PARK CATALOG MODEL: BIKE REPAIR STAND WITH AIR PUMP OR APPROVED EQUAL COLOR / FINISH: POWDERCOATED NOTES: SURFACE MOUNT PER MANUFACTURER'S SPECIFICATIONS.



S-12 DESCRIPTION: PLAY STRUCTURE 3 MANUFACTURER: PLAYWORLD MODEL: CONE SPINNER W/ FLOOR #ZZXX0911 COLOR / FINISH: T.B.D. NOTES: REFER TO MANUFACTURER'S INSTRUCTIONS FOR INSTALLATION. AGES 5-12.

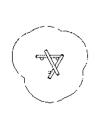


S-03 DESCRIPTION: PET WASTE STATION MANUFACTURER: BARCOPRODUCTS.COM MODEL: HEADER BAG PET WASTE STATION OR APPROVED EQUAL COLOR / FINISH: BROWN OR APPROVED EQUAL

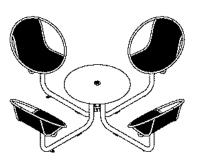
NOTES: SURFACE MOUNT PER MANUFACTURER'S SPECIFICATIONS.



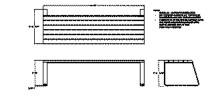
S-07 DESCRIPTION: FARM TABLE MANUFACTURER: SITE PIECES MODEL: MONOLINE COMMUNITY TABLE OR APPROVED EQUAL COLOR / FINISH: DARK CHERRY ALUMINUM SLATS / MIDNIGHT POWDER COAT FINISH NOTES: SURFACE MOUNT PER MANUFACTURER'S SPECIFICATIONS.



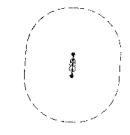
S-13 DESCRIPTION: PLAY STRUCTURES 4 & 5 MANUFACTURER: PLAYWORLD MODEL: EUGENE TIMBER STACK (SMALL) #ZZXX1320 & MACON TIMBER STACK (LARGE) #ZZXX1322 COLOR / FINISH: STANDARD NOTES: REFER TO MANUFACTURER'S INSTRUCTIONS FOR INSTALLATION. AGES 5-12.



S-04 DESCRIPTION: 4 TOP TABLE MANUFACTURER: LANDSCAPE FORMS MODEL: 4 SEATS HOOP OR APPROVED **EQUAL** COLOR / FINISH: WHITE FRAME, STEELHEAD WOOD TABLE TOP, HOOP NOTES: SURFACE MOUNT PER MANUFACTURER'S SPECIFICATIONS.



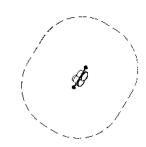
S-08 DESCRIPTION: FARM TABLE BENCHES MANUFACTURER: SITE PIECES MODEL: MONOLINE FLAT BENCH OR APPROVED EQUAL COLOR / FINISH: DARK CHERRY ALUMINUM SLATS / MIDNIGHT POWDER COAT FINISH NOTES: SURFACE MOUNT PER MANUFACTURER'S SPECIFICATIONS.



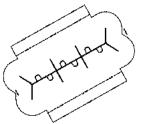
S-15 DESCRIPTION: PLAY STRUCTURE 6 MANUFACTURER: PLAYWORLD MODEL: SENSORY BELL PANEL #350-BELL COLOR / FINISH: COBALT POSTS / YELLOW-SAND PLASTIC NOTES: REFER TO MANUFACTURER'S INSTRUCTIONS FOR INSTALLATION.



S-09 DESCRIPTION: UMBRELLA MANUFACTURER: LANDSCAPE FORMS MODEL: CYGNUS SOLSTICE UMBRELLA OR APPROVED EQUAL COLOR / FINISH: BUTTERCUP POWDER COATED METAL NOTES: SURFACE MOUNT PER MANUFACTURER'S SPECIFICATIONS.



S-16 DESCRIPTION: PLAY STRUCTURE 7 MANUFACTURER: PLAYWORLD MODEL: SENSORY DRUM PANEL #350-DRUM COLOR / FINISH: COBALT POSTS / LIME-SAND PLASTIC NOTES: REFER TO MANUFACTURER'S INSTRUCTIONS FOR INSTALLATION.



TOTAL WATER

USE (GAL)

X 18 GAL =

X 10 GAL =

X 3 GAL =

TOTAL GAL

AREA (SF)

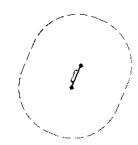
22,116

139,577

150,579

312,272

S-11 DESCRIPTION: PLAY STRUCTURE 1 MANUFACTURER: PLAYWORLD MODEL: CLASSIC STANDARD SWINGS 6-SEATS OR APPROVED EQUAL COLOR / FINISH: COBALT POST / TROPICAL YELLOW SEATS NOTES: REFER TO MANUFACTURER'S INSTRUCTIONS FOR INSTALLATION.



S-17 DESCRIPTION: PLAY STRUCTURE 8 MANUFACTURER: PLAYWORLD MODEL: SENSORY HORN PANEL #350-HORN COLOR / FINISH: COBALT POSTS / BEIGE-FOREST GREEN PLASTIC NOTES: REFER TO MANUFACTURER'S INSTRUCTIONS FOR INSTALLATION.



### **NORRIS** DESIGN P 303.892.1166

### **NORRIS-DESIGN, COM**

.2023

DATE

06.07.

OCK  $\mathbf{m}$ COLORAD 2 Z <u>Ω</u>

OFFICIAL DEVELOPMENT PREPARED: 01.26.2023 V / 13.2 Щ 04 В 31

0

 $\propto$ 

S 23

SUB-SUB-OF 87 LANDSCAPE SCHEDULES

. -02:

NORRIS DESIGN PEOPLE + PLACEMAKING

NORRIS-DESIGN.COM

P 303.892.1166

06.07.2023

DATE:

### OFFICIAL DEVELOPMENT PLAN

# UPLANDS - FILING NO. 2 - BLOCK 1 A PLANNED UNIT DEVELOPMENT

IN THE CITY OF WESTMINSTER COUNTY OF ADAMS, STATE OF COLORADO SHEET 32 OF 87

### PLANT SCHEDULE

DECIDUOUS TREES CA SP CE OC GL HA GL SH GY DI QU MA QU MU UL PR	BOTANICAL NAME CATALPA SPECIOSA CELTIS OCCIDENTALIS GLEDITSIA TRIACANTHOS INERMIS 'HARVE' TM GLEDITSIA TRIACANTHOS INERMIS 'SHADEMASTER' TM GYMNOCLADUS DIOICA 'ESPRESSO' QUERCUS MACROCARPA QUERCUS MUEHLENBERGII ULMUS AMERICANA 'PRINCETON'	COMMON NAME NORTHERN CATALPA COMMON HACKBERRY NORTHERN ACCLAIM THORNLESS HONEY LOCUST SHADEMASTER LOCUST KENTUCKY COFFEETREE BURR OAK CHINKAPIN OAK AMERICAN ELM	ROOT B & B B & B B & B B & B B & B B & B B & B	SIZE 2" CAL. 2"CAL 3" CAL. 2"CAL 2"CAL 2"CAL 2"CAL 3" CAL.	WATER USE LOW LOW LOW LOW LOW LOW LOW MOD	QTY 18 16 18 20 20 16 11 21 TOTAL 140
EVERGREEN TREES JU SP JN ME PI BA PI ED PI NI	BOTANICAL NAME JUNIPERUS CHINENSIS `SPARTAN` JUNIPERUS SCOPULORUM `MEDORA` PICEA PUNGENS GLAUCA `BAKERI` PINUS EDULIS PINUS NIGRA	COMMON NAME SPARTAN JUNIPER MEDORA JUNIPER BAKERI BLUE SPRUCE PINON PINE AUSTRIAN BLACK PINE	ROOT B & B B & B B & B B & B	SIZE 6` HEIGHT 6` HEIGHT 6` HEIGHT 8` HT. 6` HEIGHT	WATER USE LOW VERY LOW MOD VERY LOW LOW	QTY 42 35 27 27 22 TOTAL 153
ORNAMENTAL TREES AC HW AM AB MA SS PR CH PY CA SY RE	BOTANICAL NAME ACER TATARICUM 'HOT WINGS' AMELANCHIER X GRANDIFLORA 'AUTUMN BRILLIANCE' MALUS X 'SPRING SNOW' PRUNUS X VIRGINIANA 'P002' PYRUS CALLERYANA CHANTICLEER SYRINGA RETICULATA	COMMON NAME HOT WINGS TATARIAN MAPLE AUTUMN BRILLIANCE SERVICEBERRY SPRING SNOW CRAB APPLE SUCKER PUNCH CANADA CHOKECHERRY CHANTICLEER PEAR JAPANESE TREE LILAC	ROOT B & B B & B B & B B & B B & B	SIZE 2" CAL. 6` CLUMP 2" CAL. 2" CAL. 2" CAL. 2" CAL.	WATER USE LOW MOD MOD LOW MOD MOD	QTY 24 52 9 9 3 9 TOTAL 106
DECIDUOUS SHRUBS AM AL BE TA CA BM CH NN CH VI CO HA CO IS CO KE CY SP EU CO LI LO PE AT PE LS PY MI PH SE PO DR PO MC PO PB PR RP RH GR RI OD RO DO RO FL SA PU SP LI SY PA SY MI VI MA VI AL	BOTANICAL NAME  AMELANCHIER ALNIFOLIA BERBERIS X 'TARA'  CARYOPTERIS X CLANDONENSIS 'BLUE MIST' CHRYSOTHAMNUS NAUSEOSUS NAUCEOSUS CHRYSOTHAMNUS VISCIDIFLORUS CORNUS ALBA 'BAILHALO' TM CORNUS SERICEA 'ISANTI' CORNUS SERICEA 'KELSEYI' CYTISUS PURGANS 'SPANISH GOLD' EUONYMUS ALATUS 'COMPACTUS' LIGUSTRUM VULGARE 'LODENSE' PEROVSKIA ATRIPLICIFOLIA 'LITTLE SPIRE' TM PHYSOCARPUS OPULIFOLIUS 'MINDIA' TM PHYSOCARPUS OPULIFOLIUS 'SEWARD' TM POTENTILLA FRUTICOSA 'GOLD DROP' POTENTILLA FRUTICOSA 'MCKAY'S WHITE' POTENTILLA FRUTICOSA 'PINK BEAUTY' PRUNUS GLANDULOSA 'ROSEA PLENA' RHUS AROMATICA 'GRO-LOW' RIBES ODORATUM ROSA X 'DOUBLE KNOCKOUT' ROSA X 'FLOWER CARPET CORAL' SALIX PURPUREA 'NANA' SPIRAEA X BUMALDA 'MONHUB' TM SYRINGA MEYERI 'PALIBIN' SYRINGA PATULA 'MISS KIM' VIBURNUM BUREJAETICUM VIBURNUM X RHYTIDOPHYLLOIDES 'ALLEGHANY'	COMMON NAME SERVICEBERRY EMERALD CAROUSEL® BARBERRY BLUE MIST BLUEBEARD BABY BLUE RABBITBRUSH YELLOW RABBITBRUSH IVORY HALO DOGWOOD ISANTI REDOSIER DOGWOOD ISANTI REDOSIER DOGWOOD SPANISH GOLD BROOM COMPACT BURNING BUSH LODENSE PRIVET RUSSIAN SAGE LITTLE SPIRE RUSSIAN SAGE COPPERTINA NINEBARK SUMMER WINE NINEBARK GOLD DROP BUSH CINQUEFOIL MCKAY'S WHITE BUSH CINQUEFOIL PINK BEAUTY POTENTILLA PINK FLOWERING ALMOND GRO-LOW FRAGRANT SUMAC GOLDEN CURRANT DOUBLE KNOCKOUT ROSE CORAL FLOWER CARPET ROSE DWARF ARCTIC WILLOW LIMEMOUND SPIREA DWARF KOREAN LILAC MISS KIM KOREAN LILAC MANCHURIAN VIBURNUM ALLEGHANY VIBURNUM	ROOT CONT.	S ####################################	WATER USE LOW LOW LOW LOW MOD MOD MOD LOW LOW VERY LOW VERY LOW MOD MOD MOD MOD MOD MOD MOD LOW	QTY 6 23 68 27 18 31 14 16 33 58 53 236 30 44 65 49 78 10 9 14 6 55 103 4 30 9 56 3

\* NOTE: 20% MIN SHADE TREES ARE INCREASED TO 3" CAL AND 20% MIN OF EVERGREEN TREES ARE INCREASED TO 8' HEIGHT.

# \_ **BLOCK** OPMENT PL, $\sim$ **FILING**

AN

WESTMINSTER,

DEVEL

OFFICIAL DEVELOPMENT PLAN PREPARED: 01.26.2023	REVISIONS	SUB-02: 04.13.23	SUB-03: 06.07.23	

ANDS



# UPLANDS - FILING NO. 2 - BLOCK 1 A PLANNED UNIT DEVELOPMENT

IN THE CITY OF WESTMINSTER COUNTY OF ADAMS, STATE OF COLORADO SHEET 33 OF 87

### PLANT SCHEDULE CONT.

EVERGREEN SHRUBS AR CH AR PA HE PA JU BR JU CC JU SC	BOTANICAL NAME ARCTOSTAPHYLOS X COLORADOENSIS 'CHIEFTAIN' ARCTOSTAPHYLOS X COLORADOENSIS 'PANCHITO' HESPERALOE PARVIFLORA JUNIPERUS SABINA 'BROADMOOR' JUNIPERUS SABINA 'CALGARY CARPET' TM JUNIPERUS SABINA 'SCANDIA'	COMMON NAME CHIEFTAIN MANZANITA PANCHITO MANZANITA RED YUCCA BROADMOOR JUNIPER CALGARY CARPET JUNIPER SCANDIA JUNIPER	ROOT CONT. CONT. CONT. CONT. CONT.	SIZE #5 #5 #5 #5 #5 #5	WATER USE LOW LOW VERY LOW LOW LOW LOW	QTY 28 16 7 36 55 8 TOTAL 150
GROUNDCOVER PR PB RH AU	BOTANICAL NAME PRUNUS BESSEYI 'PAWNEE BUTTES' RHUS TRILOBATA 'AUTUMN AMBER'	COMMON NAME PAWNEE BUTTES SAND CHERRY AUTUMN AMBER SUMAC	ROOT CONT. CONT.	<u>SIZE</u> #5 #5	WATER USE LOW VERY LOW	QTY 363 43 TOTAL 406
ORNAMENTAL GRASSES BO BA CA KF HE SE MI ML MI VA MU RE PA SH PE HA SC SC SC ST SP HE	BOTANICAL NAME BOUTELOUA GRACILIS 'BLONDE AMBITION' CALAMAGROSTIS X ACUTIFLORA 'KARL FOERSTER' HELICTOTRICHON SEMPERVIRENS MISCANTHUS SINENSIS 'MORNING LIGHT' MISCANTHUS SINENSIS 'VARIEGATUS' MUHLENBERGIA REVERCHONI 'UNDAUNTED' PANICUM VIRGATUM 'SHENANDOAH' PENNISETUM ALOPECUROIDES 'HAMELN' SCHIZACHYRIUM SCOPARIUM 'BLAZE' SCHIZACHYRIUM SCOPARIUM 'STANDING OVATION' SPOROBOLUS HETEROLEPIS	COMMON NAME BLOND AMBITION BLUE GRAMA GRASS KARL FOERSTER FEATHER REED GRASS BLUE OAT GRASS MORNING LIGHT MAIDEN GRASS VARIEGATED MAIDEN GRASS UNDAUNTED MUHLY SWITCH GRASS HAMELN FOUNTAIN GRASS BLAZE LITTLE BLUESTEM STANDING OVATION BLUESTEM GRASS PRAIRIE DROPSEED	ROOT CONT. CONT. CONT. CONT. CONT. CONT. CONT. CONT. CONT. CONT.	SIZE #1 #1 #1 #1 #1 #1 #1 #1	WATER USE VERY LOW LOW LOW MOD MOD LOW LOW LOW LOW LOW LOW LOW LOW LOW	QTY 1,006 898 63 256 98 212 94 42 235 35 95 TOTAL 3,034
PERENNIALS AC MO AA AP CO MO GE RZ HO KR LI LI LY AU NE LI NE WL OE MA RU FU SA MN	BOTANICAL NAME ACHILLEA X 'MOONSHINE' AGASTACHE RUPESTRIS 'APACHE SUNSET' COREOPSIS VERTICILLATA 'MOONBEAM' GERANIUM X 'GERWAT' HOSTA X 'KROSSA REGAL' LIATRIS LIGULISTYLIS LYSIMACHIA NUMMULARIA 'AUREA' NEPETA X 'PSFIKE' TM NEPETA X 'WALKER'S LOW' OENOTHERA MACROCARPA 'INCANA' RUDBECKIA FULGIDA 'GOLDSTRUM' SALVIA X SYLVESTRIS 'MAINACHT'	COMMON NAME MOONSHINE YARROW APACHE SUNSET THREADLEAF HYSSOP MOONBEAM COREOPSIS ROZANNE GERANIUM KROSSA REGAL HOSTA MEADOW BLAZING-STAR GOLDEN CREEPING JENNY LITTLE TRUDY CATMINT WALKER'S LOW CATMINT SILVER BLADE PRIMROSE BLACK-EYED SUSAN MAY NIGHT SALVIA	ROOT CONT. CONT. CONT. CONT. CONT. 15 GAL CONT. CONT. CONT. CONT.	SIZE #1 #1 #1 #1 #1 #1 #1 #1	WATER USE LOW LOW MOD MOD LOW MOD LOW LOW LOW LOW LOW LOW LOW	QTY 18 55 88 118 12 59 45 34 141 31 35 35 TOTAL 671

NATIVE PRAIRIE MIX BY PAWNEE BUTTES SEED, INC	`
NATIVE I MAINLE MIX BY LAWNEE BOTTES SEED, INC	J.

COMMON NAME	% OF MIX	PLS/ACRE	_
WESTERN WHEATGRASS	20%	3.00	
BLUE GRAMA	29%	4.35	
BUFFALOGRASS	25%	3.75	
SAND DROPSEED	1%	0.15	
SIDEOATS GRAMA	20%	3.00	
GREEN NEEDLEGRASS	5%	0.75	
	TOTAL 100%	15.00 PLS/ACRE	

<sup>\*</sup>IF BROADCAST METHOD IS USED, RATES SHALL BE DOUBLED

### SOD: VorTEX TEXAS HYBRID BLEND BY KORBY SOD, LLC

VorTEX TEXAS HYBRID BLUEGRASS BLEND

BSI PRAIRIF V	NETLAND MIX BY	PAWNFF BU	TTES SEED.	INC.

BSI PRAIRIE WETLAND MIX BY PAWNEE BUTTES SEED, INC.					
COMMON NAME	% OF MIX	PLS/ACRE			
ALKALI BULRUSH	8.33%	0.83			
CANADA WILDRYE	8.33%	0.83			
SWITCHGRASS	8.33%	0.83			
INDIANGRASS	8.33%	0.83			
PRAIRIE CORDGRASS	8.33%	0.83			
SOFT STEM RUSH	8.33%	0.83			
THREE SQUARE BULRUSH	8.33%	0.83			
HARDSTEM BULRIUSH	8.33%	0.83			
NEBRASKA SEDGE	8.33%	0.83			
BALTIC RUSH	8.33%	0.83			
CREEPING SPIKERUSH	8.33%	0.83			
WOOLY SEDGE	8.33%	0.83			
	TOTAL 100%	10.00 PLS/ACRE	_		

<sup>\*</sup>IF BROADCAST METHOD IS USED, RATES SHALL BE DOUBLED





NORRIS-DESIGN.COM

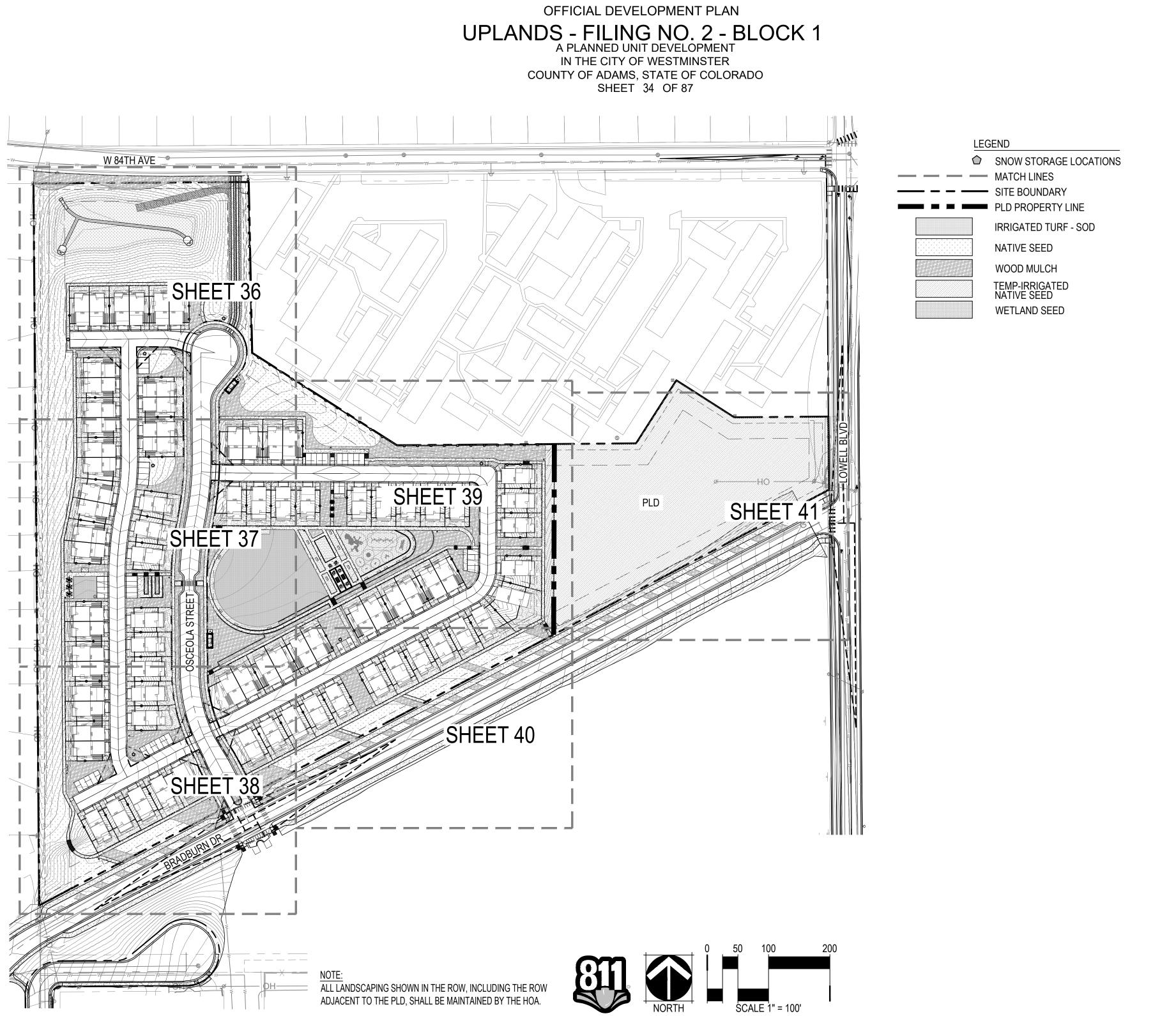
06.07.2023

DATE:

AN

BLOCK OPMENT PL  $\sim$ WESTMINSTER, FILING DEVEL ANDS OFFICIAL DEVELOPMENT PLAN
PREPARED: 01.26.2023 *R E V I S I O N S SUB-02: 04.13.23 SUB-03: 06.07.23* 

OF 87 LANDSCAPE SCHEDULES



NORRIS DESIGN PEOPLE + PLACEMAKING P 303.892.1166

NORRIS-DESIGN.COM

06.07.2023

DATE:

7

OCK BL 2 9 FILING WESTMINSTER, AND

OFFICIAL DEVELOPMENT PLAN PREPARED: 01.26.2023 R E V I S I O N S SUB-02: 04.13.23 SUB-03: 06.07.23

OF 87 OVERALL LANDSCAPE PLAN

NORRIS DESIGN PEOPLE + PLACEMAKING

NORRIS-DESIGN.COM

06.07.2023

DATE:

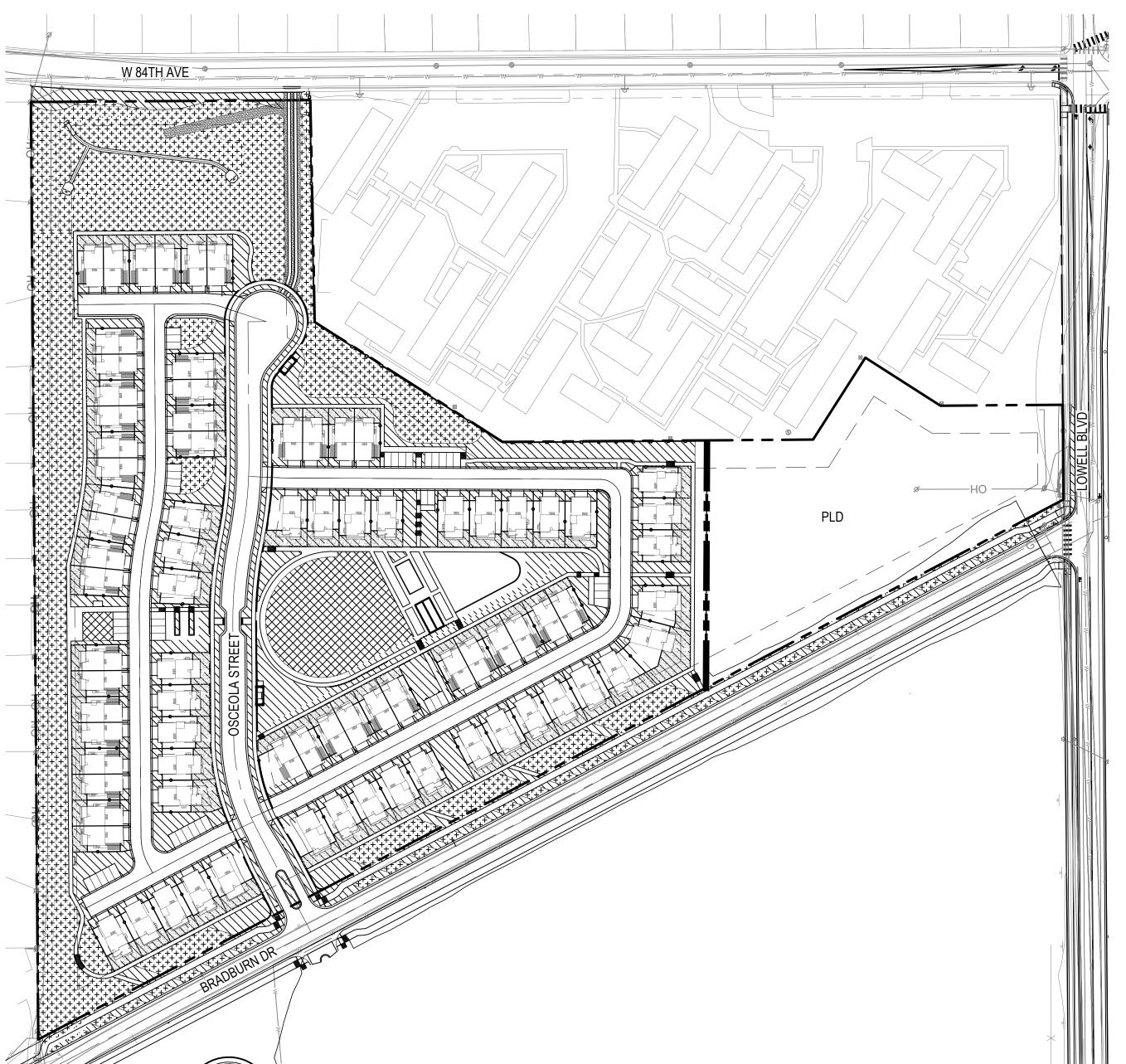
COLORADO

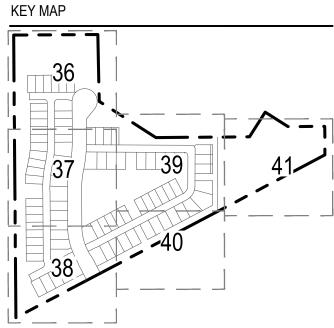
WESTMINSTER,

### OFFICIAL DEVELOPMENT PLAN

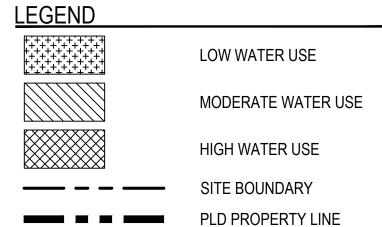
# UPLANDS - FILING NO. 2 - BLOCK 1 A PLANNED UNIT DEVELOPMENT

IN THE CITY OF WESTMINSTER COUNTY OF ADAMS, STATE OF COLORADO SHEET 35 OF 87





- 1. THE AVERAGE GALLONS PER SQUARE FOOT CANNOT EXCEED 15 GALLONS PER SQUARE FOOT.
- 2. TOTAL LANDSCAPE AREA EXCLUDES ROW.
- 3. ALL IRRIGATION USES A POTABLE WATER SOURCE.



LANDSCAPE WATER BUDGET					
LANDSCAPE HYDROZONE	COVERAGE (%)	AREA (SF)	TOTAL WATER USE (GAL)		
HIGH	7.1	22,116	X 18 GAL =	398,088	
MEDIUM	44.7	139,577	X 10 GAL =	1,395,770	
LOW	48.2	150,579	X 3 GAL =	451,737	
TOTAL ALL HYDROZONES:	100	312,272	TOTAL GAL:	2,245,595	
TOTAL GAL / TOTAL LANDSCAPED AREA = 7.2 GAL / SF					

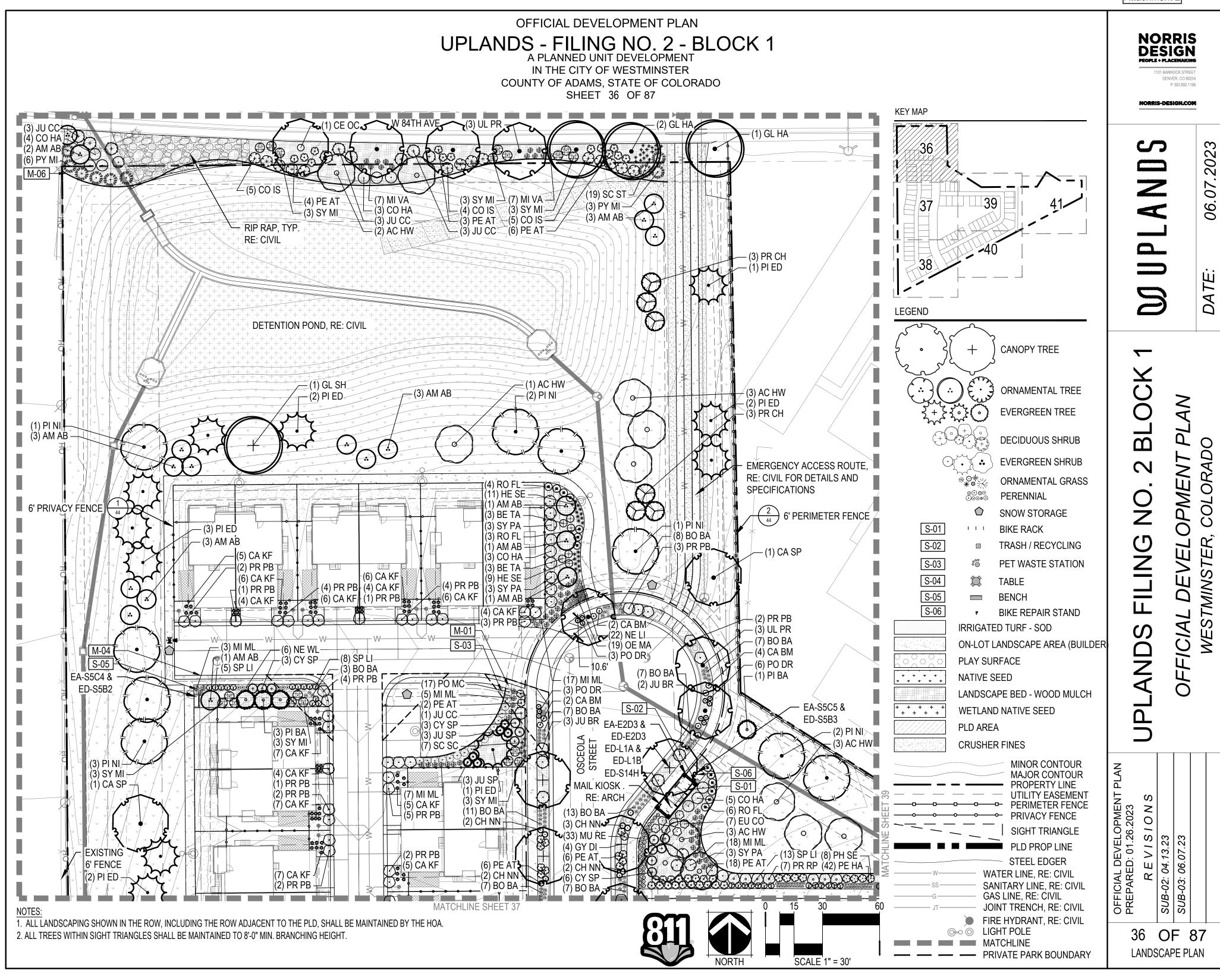


# OCK BL 2 9 FILING ANDS UPL

7

OFFICIAL DEVELOPMENT PLAN PREPARED: 01.26.2023 R E V I S I O N S SUB-02: 04.13.23 SUB-03: 06.07.23

OF 87 HYDROZONE PLAN



### Attachment 2 OFFICIAL DEVELOPMENT PLAN **NORRIS** UPLANDS - FILING NO. 2 - BLOCK 1 **DESIGN** A PLANNED UNIT DEVELOPMENT IN THE CITY OF WESTMINSTER COUNTY OF ADAMS, STATE OF COLORADO P 303.892.1166 SHEET 37 OF 87 NORRIS-DESIGN,COM MATCHLINE SHEET 36 **KEY MAP** (4) CE OC (1) PR PB (6) BO BA (3) PR PB -(7) CA KF 5 2023 └─(2) PR PB (13) BO BA -(3) CA BM (6) PO DR 06.07. (7) CA KF (10) CA KF (1) PR PB (2) PR PB (4) RO FL (5) CA KF M-06 (1) PR PB -(3) CA BM<u>-</u>----1) PR PB - (̇̀5)́ PO DR (1) PR PB (8) CA Kı (4) PR PB | (8) CA KF 1) CA SP. — (3) PR PB OSCEOL 1) PI NI -(3) PR PB -7) MI ML (8) CA KF -(6) PO MC DATE (2) SY RE (13) BO BA -(1) JU BR (1) QU MA (2) JU BR\_ **≟**(2) CA KF \_\_\_\_(6) CA KF -(8) $\overset{\cdot}{\mathsf{CA}}$ KF $_{\perp}$ (6) EU CO<sup>2</sup> **EXISTING** (3) PR PB /\_ (3) PR PB (3) PR PB — (̀3)́ PR PВ ै (25) SC SC LEGEND 6' FENCE S) PY MI (8) CA KF (2) PR PB (2) AM AB 1) PI ED ⊬ — (4) CH NN (2) PI NI% — (̀6)́ РЕ АТ/ **CANOPY TREE** (1) PR PB -- (8) LI LO (7) BO BA [(2) CA KF -(4) RO FL (2) CH NN<sub>Ⅲ</sub> Y (3) LI LO (6) PE AT **O** (14) CA KF :. ORNAMENTAL TREE (2) GL SH (2) PR PB -· (4) RO FL/ A ) BO BA 🔊 (2) CH NN **EA-S5C4 &** 0 (3) PR PB (7) CA KF (5) CA KF **EVERGREEN TREE** ED-S5B2 6' PRIVACY FENCE – (2) PR PB — (3) GL SH (5) BO BA EA-S10C & (3) PR PB $\Box$ M-01 ED-S13E DECIDUOUS SHRUB /≠(13) BO BA + (3) PR PB $^{\prime}$ **EVERGREEN SHRUB** 2 (7) CA KF (4) PR PB (9) CA KF M-04 (2) PR PB 1) BO BA ORNAMENTAL GRASS S-05 (2) JU BR (3) AM AB (4) CA KF STAIRS, M-03 PERENNIAL (3) UL PR (6) CO HA RE: CIVIL (19) CA KF (2) JU BR (1) PI ED Z **SNOW STORAGE** (16) BO BA (4) MI ML (2) CA SP (5) CA KF (8) GL HA (7) CA KF (6) PE AT (6) RO DO S-01 **BIKE RACK** - (5) BO BA (13) CA KF (2) PR PB -(3) JU SP -16) GE RZ (16) CA KF C (6) JN ME -\_\_ (5) CA KF STMINSTER (1) PI BA ₌(9) SA MN S-02 TRASH / RECYCLING 13) MI VA (3) BE TA -(4) CA BM (3) AC HW Ž (3) PR CH (4) CA BM – (̀6)́ SA MN⁻ S-03 $^{\circ\circ}$ PET WASTE STATION (3) JU SP -(8) AR CH (3) JN ME\_ (3) PO DR – (3) PO DR (3) CA KF (28) SP HE S-04 19) GE RZ **TABLE** (6) BO BA (11) SA MN 6000 000 - (8) RO DO (6) BO BA **^**(6) PE AT> S-05 BENCH (3) PR PB S-01 (2) PR PB S-06 (6) PE AT BIKE REPAIR STAND (9) SA MN **RETAINING WALL** ENHANCED PEDESTRIAN CROSSING **IRRIGATED TURF - SOD (**) TYP. RE: CIVIL (4) PO PB RETAINING WALL, TYP. RE: CIVIL (6) BO BA (5) PO DR S-04 (2) CA SP (8) CA KF (60) CA KF ON-LOT LANDSCAPE AREA (BUILDER (26) GE RZ S-09 (5) MI VA -(5) CA BM PLAY SURFACE (1) PI ED -— MAIL KIOSK, RE: ARCH (3) CA SP 10) BO BA (2) CA BM (3) RH AU (5) PO DR (3) CA BM (5) BO BA (2) JU BR NATIVE SEED **EXISTING** ### OOO B # # # # # F OOO ### /\_\_(11) RH AU /— (́2) PR PB / 6' FENCE - (46) SP HE - (16) AR CH - (4) AC HW LANDSCAPE BED - WOOD MULCH (6) CA BM (9) AA AP (27) MI VA (11) CA KF -(17) RO DO -(3) MA SS (23) GE DZ + + + + + - (3) JN ME WETLAND NATIVE SEED UP (3) CO HÃ (4) EU CO PLD AREA ED-L1A & (6) JU SP -(2) JU BR EA-S5C5 & (8) CA KF -ED-L1B CRUSHER FINES (7) CA KF 💳 (13) LI TO — (23) GE RZ ED-S5B3 (1) PR PB └┴ (7) PY MI₌ S-06 MINOR CONTOUR PLAN (2) CO HA -− (̇̀5) CA KF **MAJOR CONTOUR** S-02 -(2) PR PB-PROPERTY LINE S-01 (2) PR PB OFFICIAL DEVELOPMENT PREPARED: 01.26.2023 UTILITY EASEMENT (3) AM AB S (8) GE RZ (6) CA KF EA-E2D3 & ── PERIMETER FENCE 1S10N 23 (2) PI BA 000 (3) PR PB → PRIVACY FENCE (1) PI ED ED-E2D3 (1) PI BA (17) LI LI (8) CA KF ED-S14H SIGHT TRIANGLE (2) JU BR (7) BO BA (6) JU SP (2) GY DI — (3) PR PB — (7) BO BA - (8) CA KF PLD PROP LINE / 13. 07. (14) CA KF (2) GY DI= (15) EU CO (16) BO BA R E \ SUB-02: 04.1 SUB-03: 06.0 STEEL EDGER (4) PR PB -/(3) PR PB < (7) CA KF (16) BO BA WATER LINE, RE: CIVIL (9) BO BA (2) CH NN -SANITARY LINE, RE: CIVIL 15 30 GAS LINE, RE: CIVIL **MATCHLINE SHEET 38** JOINT TRENCH, RE: CIVIL FIRE HYDRANT, RE: CIVIL 1. ALL LANDSCAPING SHOWN IN THE ROW, INCLUDING THE ROW ADJACENT TO THE PLD, SHALL BE MAINTAINED BY THE HOA.

2. ALL TREES WITHIN SIGHT TRIANGLES SHALL BE MAINTAINED TO 8'-0" MIN. BRANCHING HEIGHT.

SCALE 1" = 30'

**MATCHLINE** 

— PRIVATE PARK BOUNDARY

OF 87

LANDSCAPE PLAN

### OFFICIAL DEVELOPMENT PLAN **NORRIS** UPLANDS - FILING NO. 2 - BLOCK 1 A PLANNED UNIT DEVELOPMENT **DESIGN** IN THE CITY OF WESTMINSTER COUNTY OF ADAMS, STATE OF COLORADO P 303.892.1166 **SHEET 38 OF 87** NORRIS-DESIGN,COM **MATCHLINE SHEET 37 KEY MAP** (4) CA KF (4) PR PB (5) PE AT (1) PR PB (12) CA KF -2023 (1) CA SF (5) PE AT \_(3) CH NN (1) PR PB-(2) AM AB (11) BO BÂ (1) PI ED 900 (9) BO BA (2) JU BR (4) PR PB - ED-L1A & \_(3) PI BA (2) JU BR -(17) BO BA 06.07. (22) CA KF ED-L1B (2) CE OC (1) PI NI -(3) PR PB (6) PR PB (1) PR PB (11) CA KF (3) JU CC ¹(8) BO BA (3) PR PB (7) CA KF (6) BE TA (2) PR PB (1) PR PB | | | 37 (4) CA KF -(5) MI ML (2) PR PB= (3) PR PB= (2) PR PB (3) PR PB (3) CA KF (6) CA KF (1) PR PB (3) PR PB – (6) CA KF > DATE (2) PI BA (1) QU MU (0) Li L (8) LI LO -(8) CA KF M-06 (6) JU CC (2) CA BM (4) PR PB S-03 (36) SC SC LEGEND (6) BO BA (12) CA KF (2) PY MI (5) PO DR (4) PR PB PRIMARY 6' PRIVACY FENCE (2) JU CC (2) GL SH\_ 1) PR PB MONUMEN<sup>\*</sup> (15) BO BA (8) BE TA ) CA KF (8) BO BA **CANOPY TREE** SIGN (5) PO MC ) PR PB (5) JN ME (8) CA BM ) CA KF -\(5) BO BA-(14) CA KF Y 11) MI ML EA-S8A M-01 (11) MI ML (1) CA SP (1) PI ED -– (9) PE LŚ (5) PR PB -(3) PY CA (3) JU BR (5) PY MI — C (9) NE WL ORNAMENTAL TREE (6) BO BA (1) MA SS -(6) PO MC **EXISTING** (9) NE WL 0 **EVERGREEN TREE** (4) PR PB 6' FENCE - (̇̀7) BO BA ҈ (52) BO BA (8) ĆA KF (3) PR PB ∕(8) CA KF<sup>-</sup> $\Box$ (2) CA BM DECIDUOUS SHRUB -(4) PŔ PB^ (2) GL SH (11) CA KF¹ (5) PO DR) **EVERGREEN SHRUB** EA-S5C4 & 2 (3) PR PB (13) BO BA ED-S5B2 (14) CA KF (3) JU BR + ORNAMENTAL GRASS (3) PI ED -(7) BO BA PERENNIAL (3) AM AB (42) NE WL (2) PR PB 🕌 ★(3) PO MC<sup>2</sup> (14) PA SH (54) BO BA Ž (1) QU MA 3) JU CC 🧉 **SNOW STORAGE** (1) PI ED -3(6) MI VA (44) CO MO (a) JU CC < S-01 **BIKE RACK** (3) PO MC (19) RO FL (23) MI ML (D) Z (12) PE AT S-02 TRASH / RECYCLING 4) RO FL (3) JU CC (5) PR PB STMINSTE 2) JU CC (3) PI NI (2) MA SS S-03 $^{\circ\circ}$ PET WASTE STATION (14) RO FL (12) BO BA -(2) PR PB -(10) CA KF (13) CA KF (38) SC SC (9) PR PB 🗸 (44) NE WL S-04 (3) PR PB **TABLE** (6) JU CC = (1) CH VI (3) QU MU (4) CA KF -(3) PE LS S-05 **BENCH** (5) SC SC (1) JU CC 🕰 (3) GY DI (44) CO MO (6) RU FU S-06 (9) BO BA 😓 BIKE REPAIR STAND (10) SC SC (3) RO FL (1) AR PA **IRRIGATED TURF - SOD (**) (3) RO FL ON-LOT LANDSCAPE AREA (BUILDER (18) PE AT (3) AM AB PLAY SURFACE **NATIVE SEED** ACCESSIBLE RAMPS, TYP. (2) AC HW LANDSCAPE BED - WOOD MULCH (11) BO BA (2) CH VI (51) BO BA + + + + + WETLAND NATIVE SEED UP (1) PI ED (+ (6) SC SC (6) RŪ FŪ-(1) SY RE (2) PR PB PLD AREA (2) QU MU -(10) PA SH (2) PO MC **CRUSHER FINES** NOT A PART OF THIS ODP MINOR CONTOUR PLAN **MAJOR CONTOUR** PROPERTY LINE UTILITY EASEMENT OFFICIAL DEVELOPMENT PREPARED: 01.26.2023 S PERIMETER FENCE (1) PI NI-1S10N 23 (2) RO FL (10) BO BA → PRIVACY FENCE (6) BO BA . (2) ŔŎ FL SIGHT TRIANGLE (2) QU MA SIGHT DISTANCE TRIANGLE, RE: CIVIL (2) CH VI|-V I 3.2 PLD PROP LINE 1) PO MC STEEL EDGER R E \ SUB-02: 04.1 SUB-03: 06.0 (2) PO MC -(5) SC SC WATER LINE, RE: CIVIL SANITARY LINE, RE: CIVIL 15 GAS LINE, RE: CIVIL JOINT TRENCH, RE: CIVIL FIRE HYDRANT, RE: CIVIL 1. ALL LANDSCAPING SHOWN IN THE ROW, INCLUDING THE ROW ADJACENT TO THE PLD, SHALL BE MAINTAINED BY THE HOA. 38 OF 87 2. ALL TREES WITHIN SIGHT TRIANGLES SHALL BE MAINTAINED TO 8'-0" MIN. BRANCHING HEIGHT. MATCHLINE SCALE 1" = 30' LANDSCAPE PLAN — PRIVATE PARK BOUNDARY

### Attachment 2 OFFICIAL DEVELOPMENT PLAN **NORRIS** UPLANDS - FILING NO. 2 - BLOCK 1 DESIGN A PLANNED UNIT DEVELOPMENT IN THE CITY OF WESTMINSTER COUNTY OF ADAMS, STATE OF COLORADO P 303.892.1166 **SHEET 39 OF 87** NORRIS-DESIGN,COM **KEY MAP** GL SH .2023 4) SP LI NOT A PART OF THIS ODP (3) PH SE 5) MI ML (6) OE MA 06.07. (4) JU BR ,— (1) Pl`NI、 2 6' PERIMETER FENCE — (3) PI BA (6) OE MA M-06 -(6) EU CO - (5) SY MI (3) AC HW (4) SA PU DATE (1) GL HA - (25) BO BA (9) MU RE (3) RI OD – (9) PE AT (4) PY MI (8) PE AT - (4) SY MI \_\_ (18) BO BA (11) PH SE 12) NE LI /-- (5) JN ME - (1) PI ED (3) PR PB - (3) AM AL /— (26) ВО ВА (5) CO HA · (5) AR PA · (29) MI ML - (4) JU BR (5) PH SE - (3) CA SP - (3) SY MI<sub>1</sub> – (1) PI BA - (5) SY MI - (3) AM AL – (3) SY MI<sub>/</sub> (7) MI ML **LEGEND** (7) MI ML ,— (̇̀7) MI ML (5) BO BA **CANOPY TREE** \_(4) CA KF\_ OCK -(1) PR PB\_ 000 (6) CA KF=(16) SC ST (21) MU RE∃ **/**(3) PŌ MC ̇́ (7) NE WL <sup>J</sup> ∠ (9) BO BA ORNAMENTAL TREE (3) PO MC (3) RH GR -(3) PR PB-(9) BO BA— ⁻(19) MU RE:-(21) MU RE-(7) CA KF ⊺(13) MU RE 🛬 \_\_\_(6) CA KF\_(6) CA KF\_ (7) NE WL (3) PR PB--(3) RH GR→ (3) PR PB == (4) PR PB (6) CA KF \_/-(2) PR PB√(3) PR PB ------**EVERGREEN TREE** (3) PR PB-(3) PR PB—— - W—(8) CA KF-<del>∕√</del>√ 6' PRIVACY FENCE (3) PR PB (3) PR PB = (5) MI ML -(2) CA KF (2) CA KF<sup>2</sup> \_(6) CA KF (8) CÀ KF (8) CA KF<u>\_</u>\_î \_(3) PR PB\_\_\_ (6) CA KF= - (3) PH SE (4) PR PB $\Box$ DECIDUOUS SHRUB (2) PY MI (10) EU CO 🔐 (3) JU CC 1) GL SH<sup>-</sup> (3) PE AT **EVERGREEN SHRUB** (3) RH AU (12) BO BA (5) EU CO 2 (6) SY MI (7) PE AT 10) LI LI-ORNAMENTAL GRASS - (3) PI BA (3) CA SP RETAINING WALL, (30) CA KF⊟ (3) PR PB PERENNIAL (11) PH SE (8) CA KF TYP. RE: CIVIL M-01 (3) PE AT (20) GE RZ (3) MA SS Z **SNOW STORAGE** - (3) PH SE. EA-S10C & ED-S13E (4) HE PA –(6) HO KR (21) MI VA (5) PR PB S-01 **BIKE RACK** (1) PR PB (2) SY RE SHADE STRUCTURE (7) RO DO (1) GL SH C (9) AA AP (3) HE PA (6) RU FU (8) RU FU — (4) AR CH STMINSTER -(6) RH AU-(5) CO KE EA-S8C5 & ED-S5B2 S-02 TRASH / RECYCLING (3) PH SE (4) AA AP (26) MI ML √(16) HE SE (5) JN ME - (2) CA KF (5) AC MO= S-03 $^{\circ\circ}$ PET WASTE STATION = (1) PI BA (3) PE AT - (29) SC SC (4) PH SE S-04 **TABLE** (6) PE AT (4) GL HA S-11 (3) PE AT S-05 **BENCH** (21) HE SE / •/ • - (2) RH GR S-06 SEATWALL BIKE REPAIR STAND (2) JU SC S-14 (5) SP HE BOCCE COURT **IRRIGATED TURF - SOD (**) EA-S5C4 (7) GĽŚH – \ STAIRS, TYP. ON-LOT LANDSCAPE AREA (BUILDER S-13 RE: CIVIL S-12 (5) SP HE PLAY SURFACE 12) MI VA - (2) CY SP (1) GL HA (2) JU SC NATIVE SEED (2) JU SC S-04 (1) PY MI — (1) GL HA (5) EU CO — (6) HO KR (3) CY SD (2) PE AT `- (14) SC SC LANDSCAPE BED - WOOD MULCH (3) PH SE ∱(3) PH SE ~ (7) CO KE S-05 (4) PE AT - (4) CA KF (2) SY RE + + + + + (2) PI ED WETLAND NATIVE SEED UP (13) LY AU - (2) PR PB (9) AA AP PLD AREA (3) CY SP (11) CA KF (8) CA KF 6' PRIVACY FENCE

(3) RH GR (2) PR PB (4) CA KF

(3) PR PB

(6) CA KF

- (3) PR PB

-(12) ČA KF

(4) PH SE~

15

- (3) PR PB

(6) CA BM

(6) PE AT\_

(6) MU RE

(5) RO DO (3) JU SP

(12) MU RE-

1. ALL LANDSCAPING SHOWN IN THE ROW, INCLUDING THE ROW ADJACENT TO THE PLD, SHALL BE MAINTAINED BY THE HOA.

(28) MU RE

(6) PE AT 🗞

(5) RO DO

(6) GE RZ

(7) BO BA

- (3) JU SP

(5) RH AU

(3) JU SP

(3) CY SP

- (8) MI ML

(3) JU SP

19) LY AU

(5) PO MC

(3) JU SP

(7) BO BA

(6) PE AT

-(6) CA BM

**∕**(1) PŔ PB

(4) PR PB

(10) CA KF

⋋ (11) CA KF

(11) CA KF

(18) AA AP

(20) MU RE

MATCHLINE SHEET 40

1) PR PB

(3) PR PB

10) CA KF

(4) PR PB

(6) CA BM

2. ALL TREES WITHIN SIGHT TRIANGLES SHALL BE MAINTAINED TO 8'-0" MIN. BRANCHING HEIGHT.

(6) AA AP

(6) CA KF

(6) PE AT

8

PLAN MAJOR CONTOUR OFFICIAL DEVELOPMENT PREPARED: 01.26.2023 UTILITY EASEMENT S PERIMETER FENCE 1S10N 23 / 13. 07.  $\propto$ SUB-02: SUB-03: SANITARY LINE, RE: CIVIL JOINT TRENCH, RE: CIVIL FIRE HYDRANT, RE: CIVIL OF 87

LANDSCAPE PLAN

CRUSHER FINES

MINOR CONTOUR

PROPERTY LINE

SIGHT TRIANGLE

PLD PROP LINE

STEEL EDGER

WATER LINE, RE: CIVIL

GAS LINE, RE: CIVIL

— PRIVATE PARK BOUNDARY

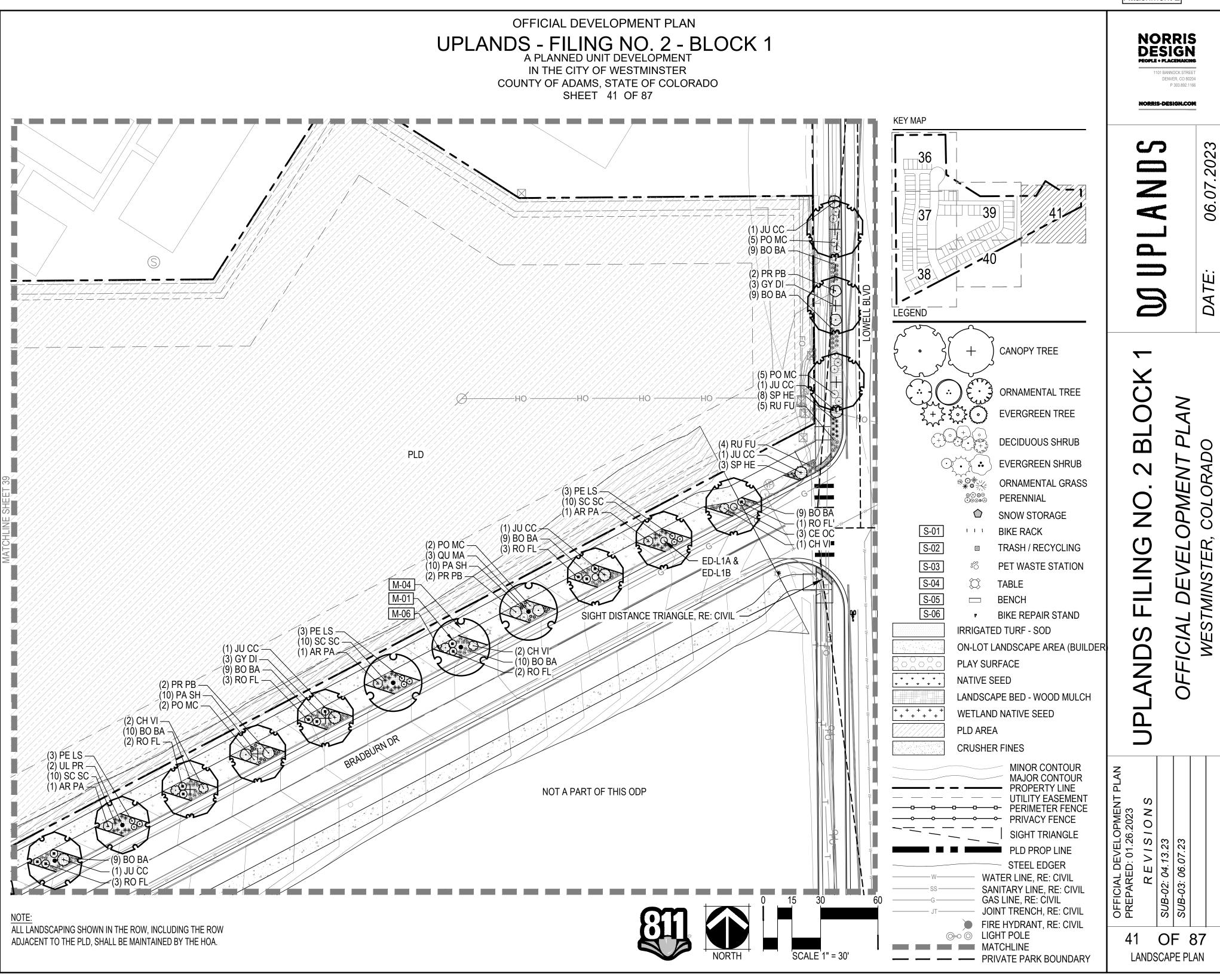
**MATCHLINE** 

→ PRIVACY FENCE

PLD

SCALE 1" = 30'

### OFFICIAL DEVELOPMENT PLAN **NORRIS** UPLANDS - FILING NO. 2 - BLOCK 1 DESIGN A PLANNED UNIT DEVELOPMENT IN THE CITY OF WESTMINSTER 1101 BANNOCK STREET COUNTY OF ADAMS, STATE OF COLORADO P 303.892.1166 SHEET 40 OF 87 NORRIS-DESIGN.COM MATCHLINE SHEET 39 (1) PH SE KEY MAP (3) AM AB 10) PE AT (3) JU SP (36) BO BA 2023 (3) CY SP 5 -(3) PR PB (3) QU MA-(4) RH AU (8) CA KF M-04 - (3) PŔ PB´ 🎖 (7) BO BA M-06 (1) RO FL (8) CA KF 07. (2) CH VI (4) PR PB (13) PE AT 6 PRIVACY FENCE 06. (1) PR PB 44 (3) PR PB - (3) PR PB (3) AM AB (1) UL PR (3) RH ÁU (6) CA KF (36) BO BA — (8) CA KF (10) PA SH ·(2) VI AL 👯 (3) QU MU~ (2) PR PB (3) PE LS (1) FIX. 2 (2) CA KF ED-L1A & (2) PR PB €ED-L1B (36) BO BA (4) CA KF DATE: - (3) CE OC (3) AM AB (10) SC SC -`(13) PE AT (1) AR PA S-05 (10) PA SH. – (̇̀9) BO BA ੀ LEGEND (3) PR PB EA-S5C4 & (2) PR PB - (1) JU CC (6) CA KF-ED-S5B2 <(3) RO FL (2) PO MC (10) MI ML (1) VI AL -**CANOPY TREE** (5) CY SP ) PR PB (5) NE WL (6) CA KF∍ Y (10) BO BA (3) QU MA (3) RH AU (13) PE AT (3) AM AB √(3) QU MA √ **O** ORNAMENTAL TREE - (2) RO FL (36) BO BA A - (2) CH VI 0 (2) QU MU -**EVERGREEN TREE** - (3) PE LS (10) SC SC (1) AR PA $\mathcal{Q}$ $\Box$ (1) JU CC DECIDUOUS SHRUB – (̀9)́ BO BA 🥖 COLORAD - (3) RO FL EVERGREEN SHRUB 2 ORNAMENTAL GRASS – (10) PA SH PERENNIAL ·(2) PR PB Ž \_\_(3) GY DI **SNOW STORAGE** ∠(2) PO MC S-01 **BIKE RACK** (10) BO BA SIGHT DISTANCE TRIANGLE, RE: CIVIL (2) RÓ FĽ S-02 TRASH / RECYCLING STMINSTE (2) CH VI S-03 $^{\circ\circ}$ PET WASTE STATION √(3) PE LS-- (1) JU ĆC. 🖊 S-04 - (10) SĆ SC 🕹 TABLE (2) UL PR₂ <(1) AR PA/ Q S-05 **BENCH** (9) BO BA NOT A PART OF THIS ODP S-06 (3) RO FL BIKE REPAIR STAND (2) PR PB **IRRIGATED TURF - SOD (**) — (10) PA SH ON-LOT LANDSCAPE AREA (BUILDER -(2) PO MC PLAY SURFACE NATIVE SEED LANDSCAPE BED - WOOD MULCH UPL + + + + + WETLAND NATIVE SEED PLD AREA **CRUSHER FINES** MINOR CONTOUR OFFICIAL DEVELOPMENT PLAN PREPARED: 01.26.2023 MAJOR CONTOUR PROPERTY LINE UTILITY EASEMENT S R E V I S I O N S SUB-02: 04.13.23 SUB-03: 06.07.23 → PRIVACY FENCE SIGHT TRIANGLE PLD PROP LINE STEEL EDGER WATER LINE, RE: CIVIL SANITARY LINE, RE: CIVIL GAS LINE, RE: CIVIL JOINT TRENCH, RE: CIVIL FIRE HYDRANT, RE: CIVIL 1. ALL LANDSCAPING SHOWN IN THE ROW, INCLUDING THE ROW ADJACENT TO THE PLD, SHALL BE MAINTAINED BY THE HOA. OF 87 2. ALL TREES WITHIN SIGHT TRIANGLES SHALL BE MAINTAINED TO 8'-0" MIN. BRANCHING HEIGHT. MATCHLINE LANDSCAPE PLAN SCALE 1" = 30' — PRIVATE PARK BOUNDARY



# OFFICIAL DEVELOPMENT PLAN UPLANDS - FILING NO. 2 - BLOCK 1 A PLANNED UNIT DEVELOPMENT IN THE CITY OF WESTMINSTER COUNTY OF ADAMS, STATE OF COLORADO **SHEET 42 OF 87** LEGEND SITE BOUNDARY PLD PROPERTY LINE W 84TH AVE PRIVACY FENCE PERIMETER FENCE NOTES: THE COMMON LOT FENCE WILL BE CONSTRUCTED BY THE HOME BUILDER AND WILL BE MAINTAINED / REPLACED BY THE HOA. 2. PERIMETER FENCE MASONRY COLUMNS TO BE SPACED AT MAXIMUM 65' O.C. LOWELL BLVD $\Diamond$

NORRIS DESIGN PEOPLE - PLACEMAKING P 303.892.1166

NORRIS-DESIGN.COM

5

 $\overline{\phantom{a}}$ 

06.07.2023

DATE:

A

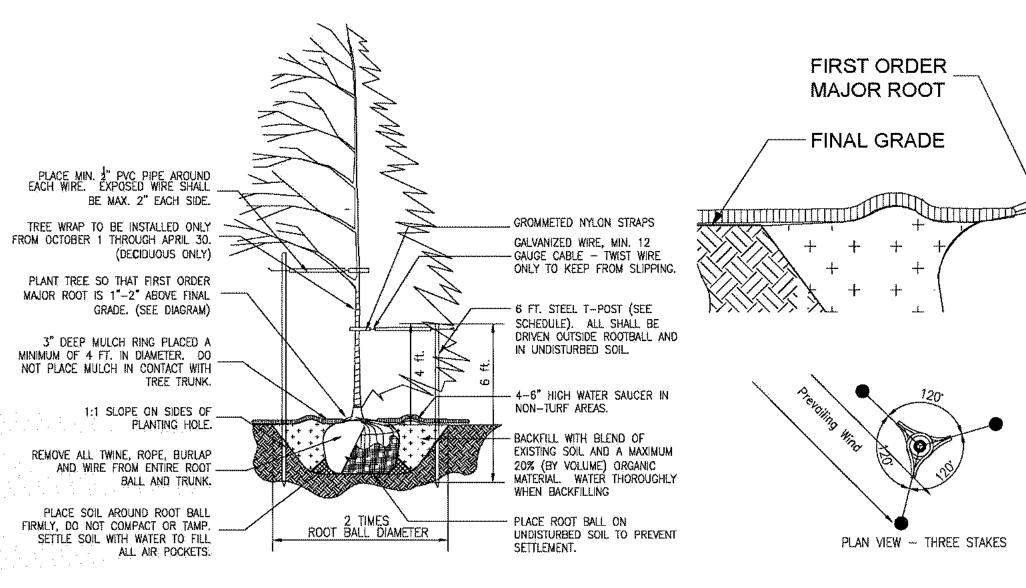
BLOCK COLORADO 2 FILING WESTMINSTER, DEVEL ANDS

OFFICIAL DEVELOPMENT PLAN PREPARED: 01.26.2023 SUB-02: 04.13.23 SUB-03: 06.07.23

> OF 87 FENCING PLAN

### UPLANDS - FILING NO. 2 - BLOCK 1

IN THE CITY OF WESTMINSTER COUNTY OF ADAMS, STATE OF COLORADO SHEET 43 OF 87



### PRUNING NOTES:

ALL PRUNING SHALL COMPLY WITH ANSI A300 STANDARDS.

DO NOT HEAVILY PRUNE THE TREE AT PLANTING. PRUNE ONLY CROSSOVER LIMBS, CO-DOMINANT LEADERS AND BROKEN BRANCHES. SOME INTERIOR TWIGS AND LATERAL BRANCHES MAY BE PRUNED. HOWEVER, DO NOT REMOVE THE TERMINAL BUDS OF BRANCHES THAT EXTEND TO THE EDGE OF THE CROWN.

### STAKING NOTES:

STAKE TREES PER FOLLOWING SCHEDULE, THEN REMOVE AT END OF FIRST GROWING SEASON, FOLLOWS:

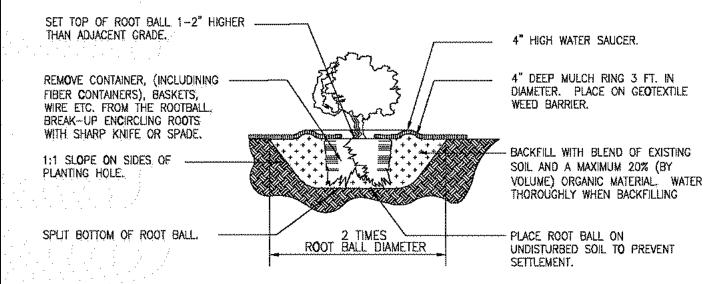
1-1" CALIPER SIZE - MIN. 1 STAKE ON SIDE OF PREVAILING WIND (GENERALLY N.W. SIDE).

 $1-\frac{1}{2}$ " - 3" CALIPER SIZE - MIN, 2 STAKES - ONE ON N.W. SIDE, ONE ON S.W. SIDE: 3" CALIPER SIZE AND LARGER - 3 STAKES PER DIAGRAM

WIRE OR CABLE SHALL BE MIN. 12 GAUGE, TIGHTEN WIRE OR CABLE ONLY ENOUGH TO KEEP FROM SLIPPING. ALLOW FOR SOME TRUNK MOVEMENT. NYLON STRAPS SHALL BE LONG ENOUGH TO ACCOMMODATE 1-1" OF GROWTH AND BUFFER ALL BRANCHES FROM WIRE.

### TREE PLANTING DETAIL NOT TO SCALE





PLACEMENT NOTES:


SET SHRUB PLUMB. SPACE PLANTS, AND PLACE FOR BEST EFFECT.

NOT TO SCALE

SHRUB PLANTING DETAIL

### PRUNING NOTES:

DO NOT HEAVILY PRUNE THE SHRUB AT PLANTING. PRUNE ONLY DEAD OR BROKEN BRANCHES. IF FORM IS COMPROMISED BY PRUNING, REPLACE SHRUB.



### **NORRIS** DESIGN 1101 BANNOCK STREET P 303.892.1166

NORRIS-DESIGN.COM

DATE

2023

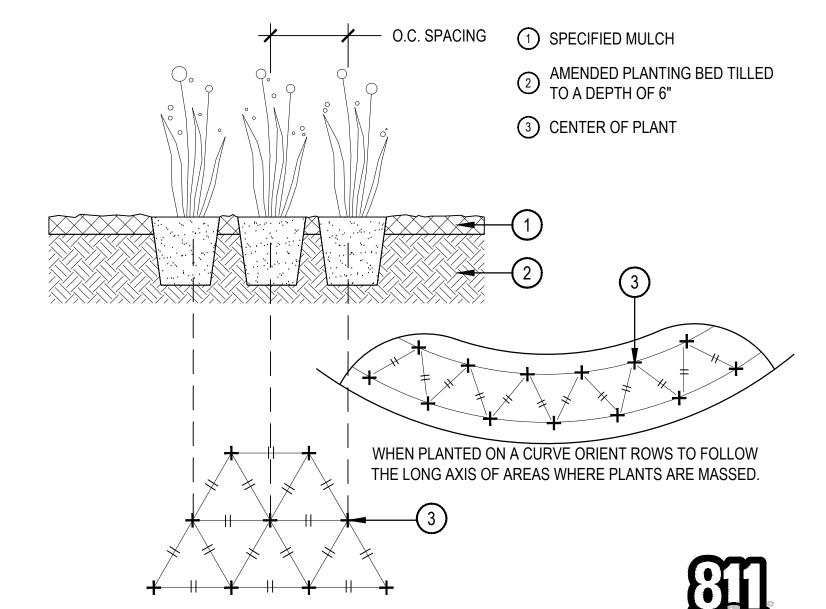
07.

OCK  $\mathcal{Q}$  $\Box$ COLORAD 2 Ž N N STMINSTE 0 **(**) AND DAV 

PLAN OFFICIAL DEVELOPMENT PREPARED: 01.26.2023 S Z 15101 REVIS 3-02: 04.13.2: 3-03: 06.07.2: SUB-SUB-

OF 87 LANDSCAPE DETAILS

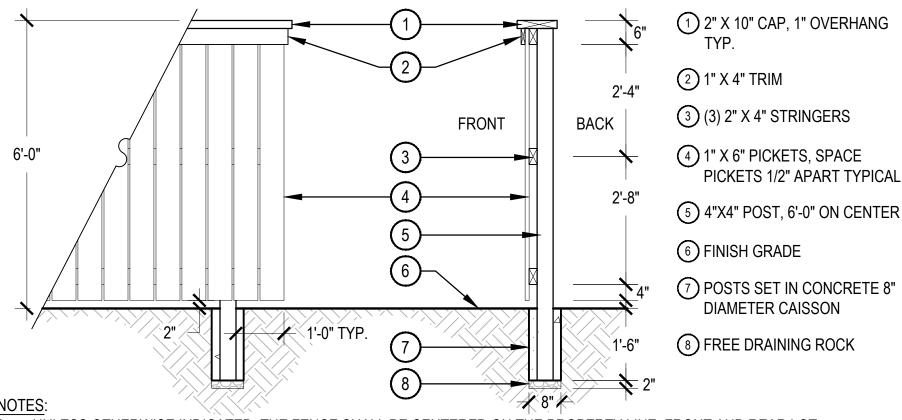
SCALE: 1" = 1'-0"



PERENNIAL PLANT LAYOUT

## UPLANDS - FILING NO. 2 - BLOCK 1 A PLANNED UNIT DEVELOPMENT

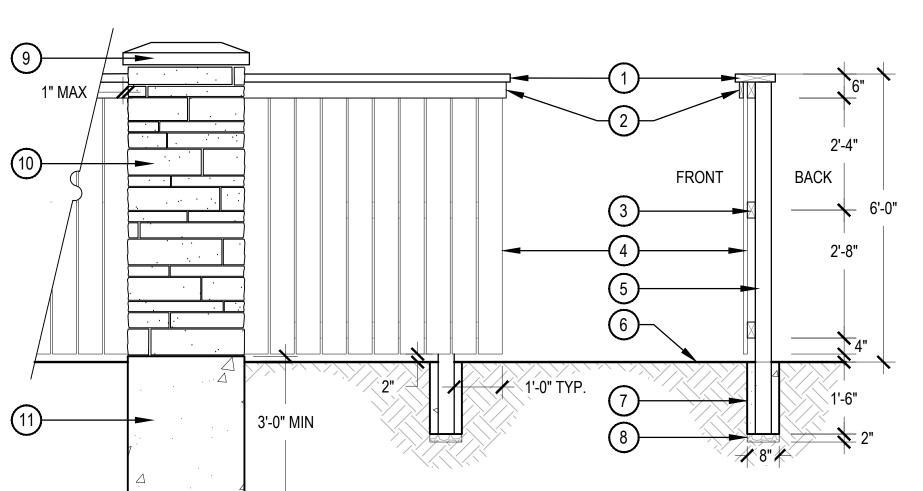
IN THE CITY OF WESTMINSTER
COUNTY OF ADAMS, STATE OF COLORADO
SHEET 44 OF 87



- 1. UNLESS OTHERWISE INDICATED, THE FENCE SHALL BE CENTERED ON THE PROPERTY LINE. FRONT AND REAR LOT WING FENCING SHALL BE SET BACK TO THE FRONT AND BACK FACE OF BUILDING RESPECTIVELY AT A MINIMUM.
- 2. ALL LUMBER SHALL BE ROUGH SAWN CEDAR, AND SHALL BE SOLID, STRAIGHT, FREE FROM KNOTS, SPLITS, SHAKES, AND DISCOLORATION.
- 3. ALL HARDWARE SHALL BE HOT DIPPED GALVANIZED NAILS OR SCREWS, SIZED TO PENETRATE HALF WAY INTO THE SECURING MEMBER.
- 4. ALL FENCE PANELS SHALL BE SET LEVEL WITH STEPS TO FOLLOW GRADE. THE MAXIMUM STEP SHALL BE 6". ADJUST POST SPACING AS NEEDED SO THERE IS NO GREATER THAN A 6" GAP FROM THE BOTTOM RAIL TO FINISHING GRADE.

### 6' PRIVACY FENCE

SCALE: 1/2" = 1'-0"



- 1. UNLESS OTHERWISE INDICATED, THE FENCE SHALL
  BE CENTERED ON THE PROPERTY LINE. FRONT AND
  REAR LOT WING FENCING SHALL BE SET BACK TO THE
  FRONT AND BACK FACE OF BUILDING RESPECTIVELY
  AT A MINIMUM.
- 2. ALL LUMBER SHALL BE ROUGH SAWN CEDAR, AND SHALL BE SOLID, STRAIGHT, FREE FROM KNOTS, SPLITS. SHAKES. AND DISCOLORATION.
- 3. ALL HARDWARE SHALL BE HOT DIPPED GALVANIZED NAILS OR SCREWS, SIZED TO PENETRATE HALF WAY INTO THE SECURING MEMBER.
- 4. ALL FENCE PANELS SHALL BE SET LEVEL WITH STEPS TO FOLLOW GRADE. THE MAXIMUM STEP SHALL BE 6". ADJUST POST SPACING AS NEEDED SO THERE IS NO GREATER THAN A 6" GAP FROM THE BOTTOM RAIL TO FINISHING GRADE.
- 5. PERIMETER FENCE MASONRY COLUMNS TO BE SPACED AT MAXIMUM 65' O.C.

- 1 2" X 10" CAP, 1" OVERHANG TYP.
- 2 1" X 4" TRIM
- (3) (3) 2" X 4" STRINGERS
- 4 1" X 6" PICKETS, SPACE PICKETS 1/2" APART TYPICAL
- 5 4"X4" POST, 6'-0" ON CENTER
- (6) FINISH GRADE
- 7) POSTS SET IN CONCRETE 8" DIAMETER CAISSON
- 8 FREE DRAINING ROCK
- 9 MASONRY COLUMN, PRECAST CONCRETE TAN CAP STONE
- (10) STONE VENEER TO MATCH ARCHITECTURE
- (11) STRUCTURAL FOOTINGS BY CONTRACTOR AND STRUCTURAL ENGINEER, 2% SLOPE MINIMUM ON EXPOSED CONCRETE TO DRAIN AWAY FROM POST



NORRIS DESIGN PEOPLE + PLACEMAKING 1101 BANNOCK STREET DENVER. CO 80204

NORRIS-DESIGN.COM

2

P 303.892.1166

06.07.2023

DATE:

**)** 

JPLANDS FILING NO. 2 BLOCK
OFFICIAL DEVELOPMENT PLAN
WESTMINSTER, COLORADO

OFFICIAL DEVELOPMENT PREPARED: 01.26.2023 R E V I S I O N S SUB-02: 04.13.23 SUB-03: 06.07.23

44 OF 87
LANDSCAPE DETAILS

**NORRIS** 

DESIGN

NORRIS-DESIGN,COM

5

 $\overline{\phantom{a}}$ 

Y

OC

BL

2

92

ILING ILING

S

AND

UPL

OFFICIAL DEVELOPMENT PLAN PREPARED: 01.26.2023

REVISION 8 12: 04.13.23 3: 06.07.23

SUB-02: SUB-03:

A

COLORAD

**WESTMINSTER**,

Q

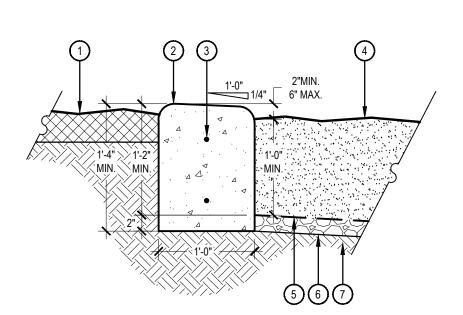
P 303.892.1166

06.07.2023

DATE:

### UPLANDS - FILING NO. 2 - BLOCK 1

A PLANNED UNIT DEVELOPMENT IN THE CITY OF WESTMINSTER COUNTY OF ADAMS, STATE OF COLORADO SHEET 45 OF 87



① ADJACENT LANDSCAPE, REFER TO LANDSCAPE PLANS

② CONCRETE CURB, 2" RADIUS ON ALL EXPOSED EDGES, SLOPE TOP 1/4" PER FOOT TOWARD **PLAYGROUND** 

③ (2) #4 REBAR 24" ON CENTER

**4** ENGINEERED WOOD FIBAR SAFETY SURFACE, REFER TO MATERIAL SCHEDULE, SHEET 14

**5** GEOTEXTILE FILTER / DRAINAGE MAT

**③ 3/4" WASHED GRAVEL** 

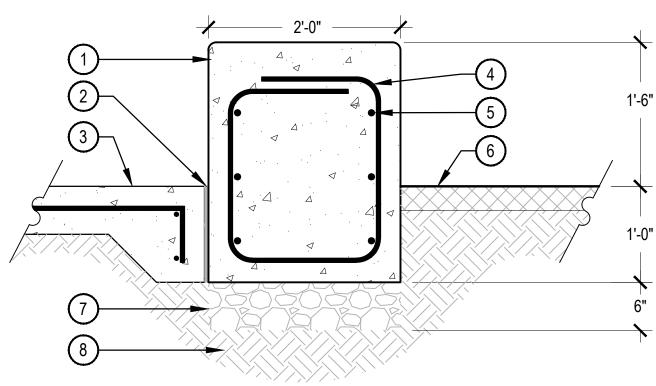
**O SUBGRADE COMPACTED TO 95%** STANDARD PROCTOR DENSITY

- ALL CONCRETE SHALL HAVE A MINIMUM COMPRESSIVE STRENGTH OF 2.500 / 4.500 PSI AT 28
- THE DEPTH OF THE CURB VARIES TO ADJUST FOR STEEP GRADES ADJACENT TO THE PLAYGROUND PITS. IN NO CASE SHALL THE GRADE WITHIN THE PLAYGROUND PITS BE GREATER THAN 2.5%, REFER TO LAYOUT PLAN.
- SCORE JOINTS SHALL BE SPACES 5'-0" ON CENTER AND RUN THROUGH TOP AND SIDES OF

FREE STANDING CONCRETE PLAYGROUND CURB

**DRAINAGE** 

SLOPE BOTTOM OF SAFETY SURFACE 2% MINIMUM TO DRAIN.



- NORRIS DESIGN HAS PROVIDED THIS DETAIL FOR REFERENCE, THIS DETAIL HAS NOT BEEN **ENGINEERED**
- ALL CONCRETE SHALL HAVE A MINIMUM COMPRESSIVE STRENGTH OF 5,000 PSI AT 28 DAYS.
- MINIMUM BURY DEPTH ON ALL REBAR SHALL BE 2-1/2"
- VERTICAL CONTROL JOINTS SHALL BE 10' ON CENTER WITH EXPANSION JOINTS 50' ON CENTER, UNLESS OTHERWISE NOTED
- VERTICAL FACES OF WALL SHALL BE PLUMB, WITH NO INCONSISTENCIES GREATER THAN 1/4" IN 10'-0" MEASURED IN ANY DIRECTION ALONG THE FACE OF THE WALL
- SEATWALL SHALL BE INSTALLED SO HORIZONTAL CURVES ARE SMOOTH AND FREE-FLOWING AS SHOWN ON PLANS.

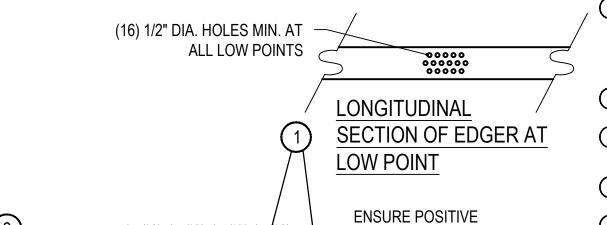
(1) CONCRETE SEATWALL, 1" RADIUS ON ALL EXPOSED CORNER, REFER TO MATERIAL SCHEDULE, SHEET L-XXX, FOR FINISH

(2) EXPANSION JOINT

- (3) SURROUNDING HARDSCAPE, REFER TO DETAIL X, SHEET L-XXX
- (4) #4 REBAR LOOP, 24" ON CENTER DOWN EACH FACE OF
- (5) (3) #6 REBAR EQUALLY SPACED (VERTICALLY) ON EACH SIDE, CONTINUOUS DOWN LENGTH OF WALL, OVERLAP SPLICES
- (6) SURROUNDING LANDSCAPE, REFER TO PLANS
- (7) COMPACTED AGGREGATE BASE
- (8) SUBGRADE COMPACTED TO 95% STANDARD PROCTOR DENSITY

### FREESTANDING CONCRETE SEATWALL

SCALE: 1" = 1'-0"



FINISHED GRADE - TOP OF SOD THATCH LAYER AND TOP OF MULCH SHALL BE FLUSH WITH TOP OF EDGER

(2) TURF THATCH

(3) AMENDED SOIL PER **SPECIFICATIONS** 

SCALE: 1" = 1'-0"

4 SUBGRADE

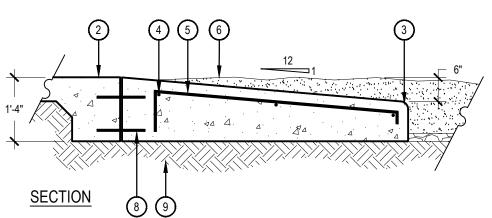
(5) STEEL EDGER - DRILL (16) 1/2" DIA. HOLES 1" O.C. MIN. AT ALL LOW POINTS OR POORLY DRAINING AREAS IN ORDER TO ENSURE ADEQUATE DRAINAGE

(6) EDGER STAKE

### NOTES:

1. THERE SHALL BE NO EXPOSED SHARP / JAGGED EDGES.

2. CONTRACTOR SHALL INSTALL STAKES AS REQUIRED BY THE MANUFACTURER.



NOTES:

ALL CONCRETE SHALL HAVE A MINIMUM COMPRESSIVE

① CONCRETE WALK

**2** MONOLITHIC CONCRETE CURB, REFER TO DETAIL THIS SHEET

3 2" RADIUS ON ALL **EXPOSED EDGES** 

(3) #4 REBAR

⑤ #4 REBAR 18" ON CENTER

**© PLAY SAFETY** SURFACE, REFER TO, SHEET 14

100LED SCORE JOINTS, 6" APART

**®** (2) #4 DOWELS 18" ON CENTER

 SUBGRADE COMPACTED TO 95% STANDARD PROCTOR DENSITY



STRENGTH OF 2,500 / 4,000 PSI AT 28 DAYS.

PLAYGROUND RAMP

OF 87 45 LANDSCAPE DETAILS

SECTION

5

 $\bigcirc$ 

(4)

6

STEEL EDGER

SCALE: 1" = 1'-0"

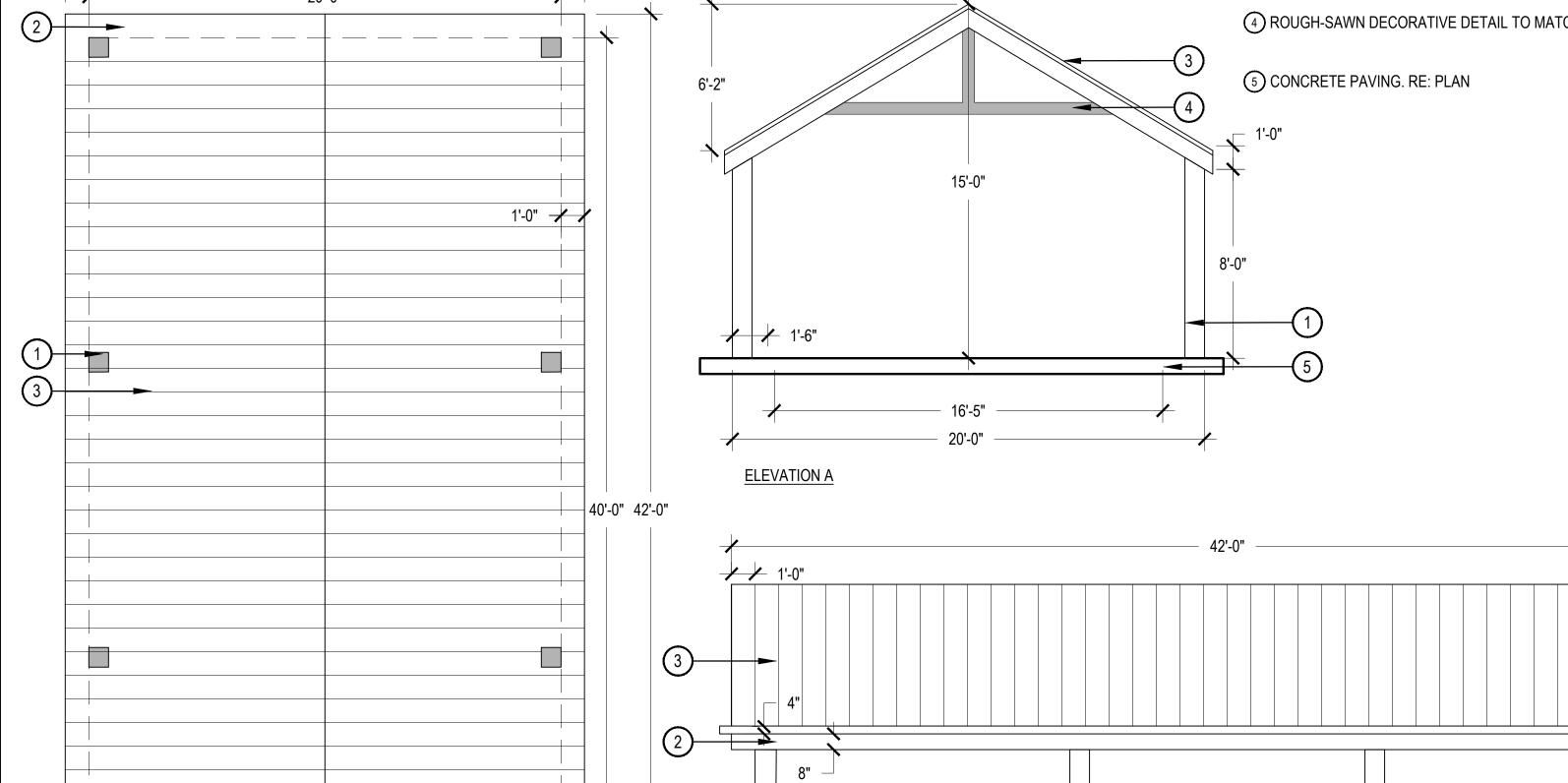
SCALE: NTS

# UPLANDS - FILING NO. 2 - BLOCK 1 A PLANNED UNIT DEVELOPMENT

IN THE CITY OF WESTMINSTER COUNTY OF ADAMS, STATE OF COLORADO SHEET 46 OF 87



- ONLY. SHOP DRAWINGS REQUIRED.
- 2. STRUCTURAL ENGINEER TO PROVIDE FOOTING DETAILS
- 1) 10 x 10" ROUGH SAWN CEDAR COLUMN. BEHR SEMI-TRANSPARENT STAIN COLOR TUGBOAT (OR APPROVED EQUAL).
- (2) 8x8" ROUGH SAWN CEDAR BEAM. BEHR SEMI-TRANSPARENT STAIN COLOR TUGBOAT (OR APPROVED EQUAL).
- 3 7x12" STANDING SEAM METAL ROOF TO MATCH MAIL KIOSK, RE: ARCH.
- (4) ROUGH-SAWN DECORATIVE DETAIL TO MATCH MAIL KIOSK, RE: ARCH



**ELEVATION B** 

13'-9"

12'-6"

40'-0"

PARK SHADE STRUCTURE

PLAN VIEW

22'-0"

**NORRIS DESIGN** P 303.892.1166 NORRIS-DESIGN.COM

06.07.2023

DATE:

7

BLOCK 2 9 ANDS

OFFICIAL DEVELOPMENT PLAN PREPARED: 01.26.2023 R E V I S I O N S SUB-02: 04.13.23 SUB-03: 06.07.23

OF 87 LANDSCAPE DETAILS

13'-9"

**NORRIS** 

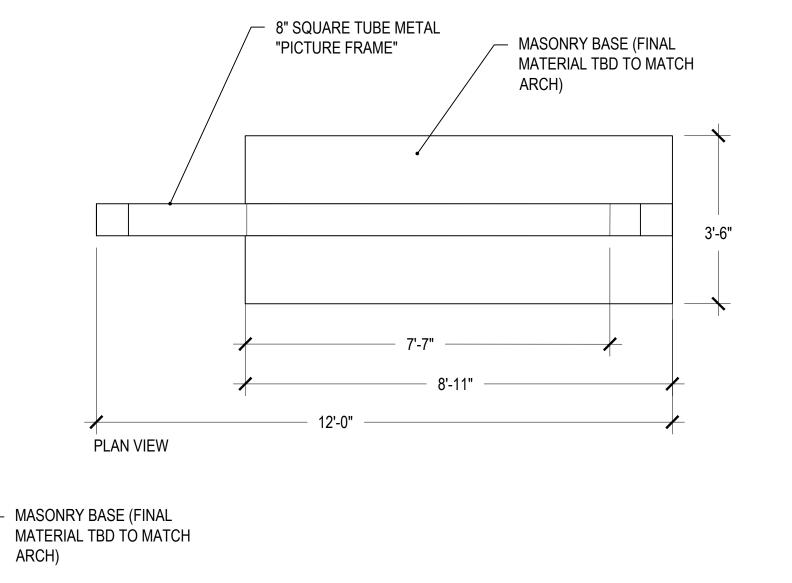
**DESIGN** 

P 303.892.1166

### OFFICIAL DEVELOPMENT PLAN

### UPLANDS - FILING NO. 2 - BLOCK 1 A PLANNED UNIT DEVELOPMENT

IN THE CITY OF WESTMINSTER COUNTY OF ADAMS, STATE OF COLORADO SHEET 47 OF 87

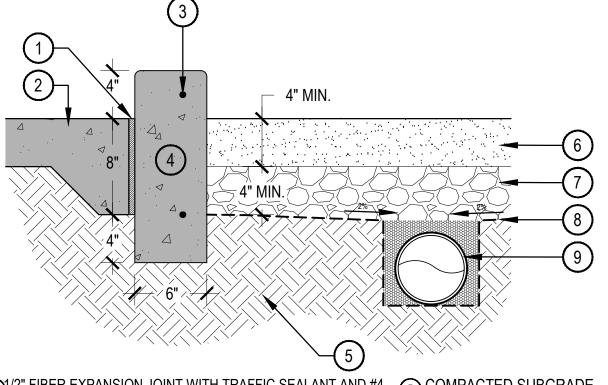


PRIMARY MONUMENT SIGN

2'-0"

2'-0"

SCALE: 1/2" = 1'-0"



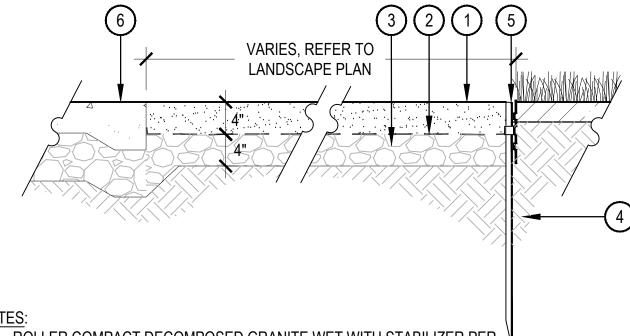
8" RECTANGULAR TUBE METAL "PICTURE FRAME"

(FREESTANDING LETTERS

CONSTRUCTED OF PERMANENT MATERIALS SUCH AS METAL)

SIGN AREA

- 1/2" FIBER EXPANSION JOINT WITH TRAFFIC SEALANT AND #4 5 COMPACTED SUBGRADE EPOXY COATED DOWELS 18" LENGTH PLACED 24" O.C. ALONG EXPANSION JOINT PLASTIC SLEEVE ON THE ONE END
- 2)ADJACENT CONCRETE SLAB WITH THICKENED EDGE
- 3#4 REBAR CONTINUOUS, SHALL BE MIN. 2" FROM EDGE OF CONCRETE
- CAST-IN-PLACE CONCRETE CURB, SMOOTH FINISH, 1/2" RADIUS ON EDGES
- (6) CRUSHER FINES SURFACE, REFER TO MATERIAL SCHEDULE
- 8 WEED CONTROL FABRIC
- 9 6" PERFORATED PVC PIPE WITH FABRIC WRAP, IMBEDDED IN PEA GRAVE, MIN. 1% SLOPE, TIE INTO STORM LINE, RE: CIVIL



NOTES:

- ROLLER COMPACT DECOMPOSED GRANITE WET WITH STABILIZER PER MANUFACTURER SPECIFICATIONS. COMPACT IN 2" LIFTS
- PITCH TO DRAIN SURFACE AT 1-2% PER CIVIL GRADING PLAN.
- TOLERANCES SHALL MEET ADA ACCESSIBILITY REQUIREMENTS.
- REFER TO LANDSCAPE PLAN FOR ABUTTING CONDITIONS.

CRUSHER FINES

SCALE: 1" = 1'-0"

# **NORRIS-DESIGN.COM**

06.07.2023

DATE:

COLORADO

**WESTMINSTER**,

OCK A BL 2 9 FILING AND

OFFICIAL DEVELOPMENT PLAN PREPARED: 01.26.2023 R E V I S I O N S SUB-02: 04.13.23 SUB-03: 06.07.23

> OF 87 LANDSCAPE DETAILS

(1) 6" COMPACTED DECOMPOSED **GRANITE WITH STABILIZER** 

> SOLUTIONS NATURALIZED **DECOMPOSED GRANITE PATH**

② GEOTEXTILE FABRIC -MIRAFI

140 NS OR APPROVED EQUAL

(3) COMPACTED CRUSHED STONE

(4) COMPACTED SUBGRADE

LANDSCAPE, REFER TO

FLATWORK, REFER TO CIVIL

5 EDGER AT ABUTTING

LANDSCAPE PLAN

(6) ABUTTING CONCRETE

PLAN

STABILIZER OR ADA APPROVED

7'-0"

**ELEVATION VIEW** 

**BOCCE BALL COURT SECTION** 

SCALE: 1-1/2" = 1'-0"

# UPLANDS - FILING NO. 2 - BLOCK 1 A PLANNED UNIT DEVELOPMENT

IN THE CITY OF WESTMINSTER
COUNTY OF ADAMS, STATE OF COLORADO
SHEET 48 OF 87

PAIRED HOME - ATTACHED RESIDENTIAL DESIGN STANDARDS TABLE										
MODEL:	DUPLEX PLAN 1 & 2 ELEV. 'A'	DUPLEX PLAN 1 & 2 ELEV. 'B'	DUPLEX PLAN 1 & 2 ELEV. 'C'	DUPLEX PLAN 2 & 3 ELEV. 'A'	DUPLEX PLAN 2 & 3 ELEV. 'B'	DUPLEX PLAN 2 & 3 ELEV. 'C'	DUPLEX PLAN 1 & 3 ELEV. 'A'	DUPLEX PLAN 1 & 3 ELEV. 'B'	DUPLEX PLAN 1 & 3 ELEV. 'C'	
(A-1) 360 DEGREE ARCHITECTURE	Х	Х	Х	Х	Х	Х	Х	Х	Х	
(A-2) VERTICAL AND HORIZONTAL ELEMENTS CONTRAST TO ONE ANOTHER	Х	Х	Х	Х	Х	Х	Х	Х	Х	
(A-3) GREATER MASS AT BASE OF BUILDING	X	Х	X	Х	X	Х	Х	Х	Х	
(A-4) VARIETY IN SITE ORIENTATION AND BUILDINGS AVOID "BARRACKS" APPEARANCE	Х	Х	Х	Х	Х	Х	Х	X	Х	
(A-5) NO MORE THAN 8 UNITS	X	X	X	X	X	X	Х	X	X	
(A-7) 3 DISTINCT MODELS FOR PROJECTS WITH MORE THAN 6 BUILDINGS	X	X	Х	Х	Х	Х	Х	X	Х	
(A-8) FIREPLACE "BOX-OUTS"	N/A									
(B) BUILDING HEIGHT NOT EXCEED 3-STORIES	X	Х	Х	X	Х	Х	Х	X	Х	
(C) COVERED ENTRY AREA	X	Х	X	X	X	Х	Х	X	X	
(E-1) 5 IN 12 MIN. SLOPE & MIN. 18" O.H.	EXC.									
(E-2) QUALITY ROOF MATERIALS	Х	Х	Х	Х	Х	Х	Х	Х	X	
(E-3) MIN. 2 ROOF BREAKS	Х	Х	Х	Х	Х	Х	Х	Х	X	
(2-A) GARAGE INTERIOR MINIMUM	EXC.									
(2-B) GARAGE DOOR MINIMUM	X	X	X	X	X	Х	X	X	X	
(3-A) BALCONIES ARE OPAQUE & WITH WALLS ON TWO SIDES	Х	Х	X	X	X	Х	Х	Х	Х	
(3-B) PRIVATE PATIOS 120 S.F. AND/OR BALCONIES 80 S.F. ON 50% OF UNITS	Х	Х	Х	Х	Х	Х	Х	Х	Х	
(4-A) ACCESSORY BUILDINGS RELATE TO BUILDING ARCHITECTURE	X	X	X	X	X	X	X	X	X	
(4-B) GARAGES NOT EXCEED 6 SIDE BY SIDE PARKING SPACES	Х	Х	Х	Х	Х	Х	Х	Х	Х	
(5-A) 30% MASONRY ON ENTIRE BUILDING	EXC.									
(5-B) SECOND-STORY DECKS HAVE MASONRY WRAPPED COLUMNS	EXC.									
(5-C) CLADDING WILL EXTEND TO GROUND EXCEPT AT STEPPING	Х	Х	Х	Х	Х	Х	Х	Х	Х	
ELECTIVES										
(4) COVERED STRUCTURE PROVIDED OVER EXTERNAL MAILBOX UNITS (150 POINTS)	Х	Х	Х	Х	Х	Х	Х	X	Х	
(5) NO MORE THAN 6 ADJACENT UNITS (200 POINTS)	Х	Х	Х	Х	Х	Х	Х	Х	X	
(3-A) PRIVATE PATIOS 120 S.F. AND BALCONIES 80 S.F. ON 100% OF UNITS (150 POINTS)	Х	Х	Х	Х	Х	Х	Х	Х	Х	
(3-B-2) USABLE FRONT PORCHES 80 S.F. ON 75% OF UNITS (200 POINTS)	X	X	Х	Х	Х	Х	Х	X	Х	

EXC. = EXCEPTIONS, SEE SUPPLEMENTAL DOCUMENT FOR LIST OF EXCEPTIONS & JUSTIFICATIONS

# G

Godden | Sudik

ARCHITECTS

SEE WHAT COULD BE

303.455.4437

www.goddensudik.com
5975 S. Quebec Street

Suite 250

Centennial, CO 80111

06.07.2023

DATE: 06.07

JPLANDS FILING NO. 2 BLOCK 1
OFFICIAL DEVELOPMENT PLAN

OFFICIAL DEVELOPMENT PLAN
PREPARED: 01.26.2023

R E V I S I O N S

SUB-02: 04.13.23

SUB-03: 06.07.23

48 OF 87
ATTACHED
STANDARDS TABLE

# UPLANDS - FILING NO. 2 - BLOCK 1 A PLANNED UNIT DEVELOPMENT

IN THE CITY OF WESTMINSTER COUNTY OF ADAMS, STATE OF COLORADO SHEET 49 OF 87

SINGLE FAMILY TUCKUNDER - DETACHED RESIDENTIAL DESIGN STANDARDS TABLE												
MODEL:	PLAN 1 ELEV. 'A'	PLAN 1 ELEV. 'B'	PLAN 1 ELEV. 'C'	PLAN 2 ELEV. 'A'	PLAN 2 ELEV. 'B'	PLAN 2 ELEV. 'C'	PLAN 3 ELEV. 'A'	PLAN 3 ELEV. 'B'	PLAN 3 ELEV. 'C'	PLAN 4 ELEV. 'A'	PLAN 4 ELEV. 'B'	PLAN 4 ELEV. 'C'
(1-A) DIFFERENT ROOF FORMS	Х	X	Х	X	X	Х	X	X	Х	X	X	X
(1-C) DIFFERENT ENTRY TREATMENTS	Х	Х	Х	Х	X	Х	Х	Х	Х	X	Х	X
(A-1) 3-STORY PLANES HAVE PROJECTIONS AND/OR RECESSES	Х	Х	Х	Х	Х	Х	Х	Х	Х	Х	Х	X
(A-2) HORIZONTAL OFFSET OF 4' OR GREATER ON 50% MODELS	Х	×	Х	X	X	Х						
(B) 5 IN 12 MIN. SLOPE & MIN. 18" O.H.	Х	X	Х	Х	х	Х	Х	Х	Х	X	Х	Х
(B) ROOF BREAKS ON 50% OF MODELS	Х	X	Х	X	X	X	X	X	Х	Х	X	X
(C) FRONT PORCHES 80 S.F. AND SIDE OR REAR PATIO 120 S.F. ON 50% OF MODELS	EXC.											
(D) 5' WIDE WINDOWS PROJECT MIN. 16" FROM FRONT FACADE ON 50% OF MODELS	EXC.											
(3-A) TWO-CAR GARAGE	Х	X	Х	Х	Х	X	Х	Х	Х	Х	Х	Х
(3-B) GARAGE INTERIOR MINIMUM	EXC.											
(3-C) GARAGE DOOR MINIMUM	Х	X	Х	X	X	X	X	Х	Х	Х	Х	Х
(B-1) 30% MASONRY ON FRONT ELEVATIONS	Х	X	Х	X	Х	Х	X	X	Х	X	X	Х
(B-2) MASONRY TO BOTTOM LINE OF LOWEST STORY WINDOWS	Х	×	Х	X	Х	Х	Х	X	Х	X	X	Х
(B-3) SECOND-STORY DECKS HAVE MASONRY WRAPPED COLUMNS	EXC.											
(B-4) CLADDING EXTENDS TO GROUND EXCEPT AT STEPPING	Х	X	Х	Х	Х	Х	Х	Х	Х	Х	Х	Х
ELECTIVES												
ROOF BREAKS (50 POINTS)	X	X	X	X	X	X	X	X	X	X	X	X
SIDE OR REAR-LOADED GARAGES ON 75% OF MODELS (500 POINTS)	Х	X	Х	X	Х	X	X	X	Х	Х	Х	Х
GARAGE DOOR WINDOWS WILL BE ON 50% OF MODELS BUILT (75 POINTS)	Х	Х	Х	Х	Х	Х	Х	Х	Х	Х	Х	Х

EXC. = EXCEPTIONS, SEE SUPPLEMENTAL DOCUMENT FOR LIST OF EXCEPTIONS & JUSTIFICATIONS

6

Godden|Sudik
ARCHITECTS
SEE WHAT COULD BE 303.455.4437 www.goddensudik.com

5975 S. Quebec Street Suite 250 Centennial, CO 80111

> UPLANDS 06.07.2023

DATE:

**BLOCK 1** 2

OFFICIAL DEVELOPMENT PLAN PREPARED: 01.26.2023 R E V I S I O N S SUB-02: 04.13.23 SUB-03: 06.07.23

OF 87 DETACHED STANDARDS TABLE

# UPLANDS - FILING NO. 2 - BLOCK 1 A PLANNED UNIT DEVELOPMENT

MAIL KIOSK / **BIKE RACK** STRUCTURE

MAIL KIOSK - FRONT ELEVATION

### IN THE CITY OF WESTMINSTER COUNTY OF ADAMS, STATE OF COLORADO

## SHEET 50 OF 87

### PAIRED HOME







PLAN 1 & 2 - FRONT ELEVATION - 'A'

PLAN 1 & 2 - FRONT ELEVATION - 'B'

PLAN 1 & 2 - FRONT ELEVATION - 'C'







PLAN 2 & 3 - FRONT ELEVATION - 'A'

PLAN 2 & 3 - FRONT ELEVATION - 'B'

PLAN 2 & 3 - FRONT ELEVATION - 'C'







PLAN 1 & 3 - FRONT ELEVATION - 'A'

PLAN 1 & 3 - FRONT ELEVATION - 'B'

PLAN 1 & 3 - FRONT ELEVATION - 'C'

### SINGLE FAMILY TUCKUNDER





PLAN 3 - FRONT ELEVATION - 'A'

PLAN 1 - FRONT ELEVATION - 'B'

PLAN 1 - FRONT ELEVATION - 'C'



PLAN 2 - FRONT ELEVATION - 'A'

PLAN 2 - FRONT ELEVATION - 'B'

PLAN 2 - FRONT ELEVATION - 'C'



PLAN 3 - FRONT ELEVATION - 'B'

PLAN 3 - FRONT ELEVATION - 'C'



PLAN 4 - FRONT ELEVATION - 'A'

PLAN 4 - FRONT ELEVATION - 'B'



PLAN 4 - FRONT ELEVATION - 'C'

### **ANTI-MONOTONY RULES**

NO SINGLE FAMILY DETACHED DWELLING UNIT OF THE SAME MODEL SHALL BE BUILT ON ADJACENT LOTS, NOR SHALL MORE THAN 30% OF THE SAME MODEL BE BUILT ON ANY SINGLE SIDE OF A BLOCK.

NOTE: ADJACENT LOTS ARE ANY LOTS THAT ADJOIN OR SHARE ANY SIDE LOT LINE OR LOTS WHOSE FRONT ELEVATION FACE EACH OTHER, ALTHOUGH SEPARATED BY A STREET, HAVE THEIR PROPERTY LINES OVERLAP BY MORE THAN 30%.

NOTE: NUMBER OF HOME FRONT **ELEVATIONS ALONG A BLOCK: A BLOCK IS DEFINED AS A NUMBER** OF RESIDENTIAL FACADES ALONG A STREET. FOR PURPOSES OF THESE STANDARDS, THE LENGTH OF A BLOCK SHALL BE NO MORE THAN 20 HOMES PER SIDE OF STREET.

### Godden|Sudik ARCHITECTS SEE WHAT COULD BE 303.455.4437 www.goddensudik.com 5975 S. Quebec Street

# Suite 250 Centennial, CO 80111

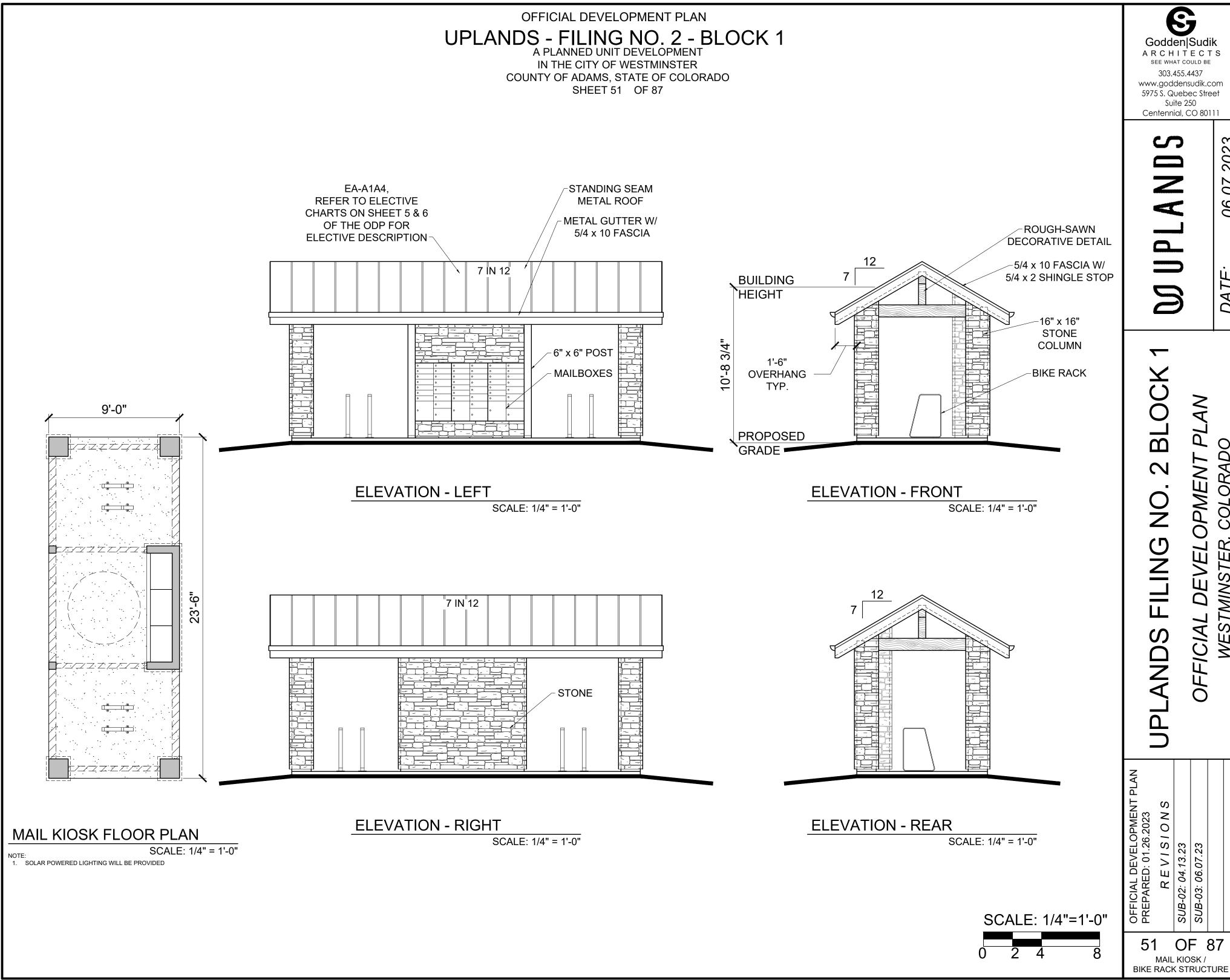
l '
(
١.
١,
1 (
l '
l i
l '
Ι.
1
١ '
l

# DATE:

# OCK BL 2 <u>Q</u> FILING AND

OFFICIAL DEVELOPMENT PREPARED: 01.26.2023 S R E V I S I O N S 3-02: 04.13.23 3-03: 06.07.23 SUB-SUB-

OF 87 STREETSCAPE



ARCHITECTS www.goddensudik.com

06.07.2023

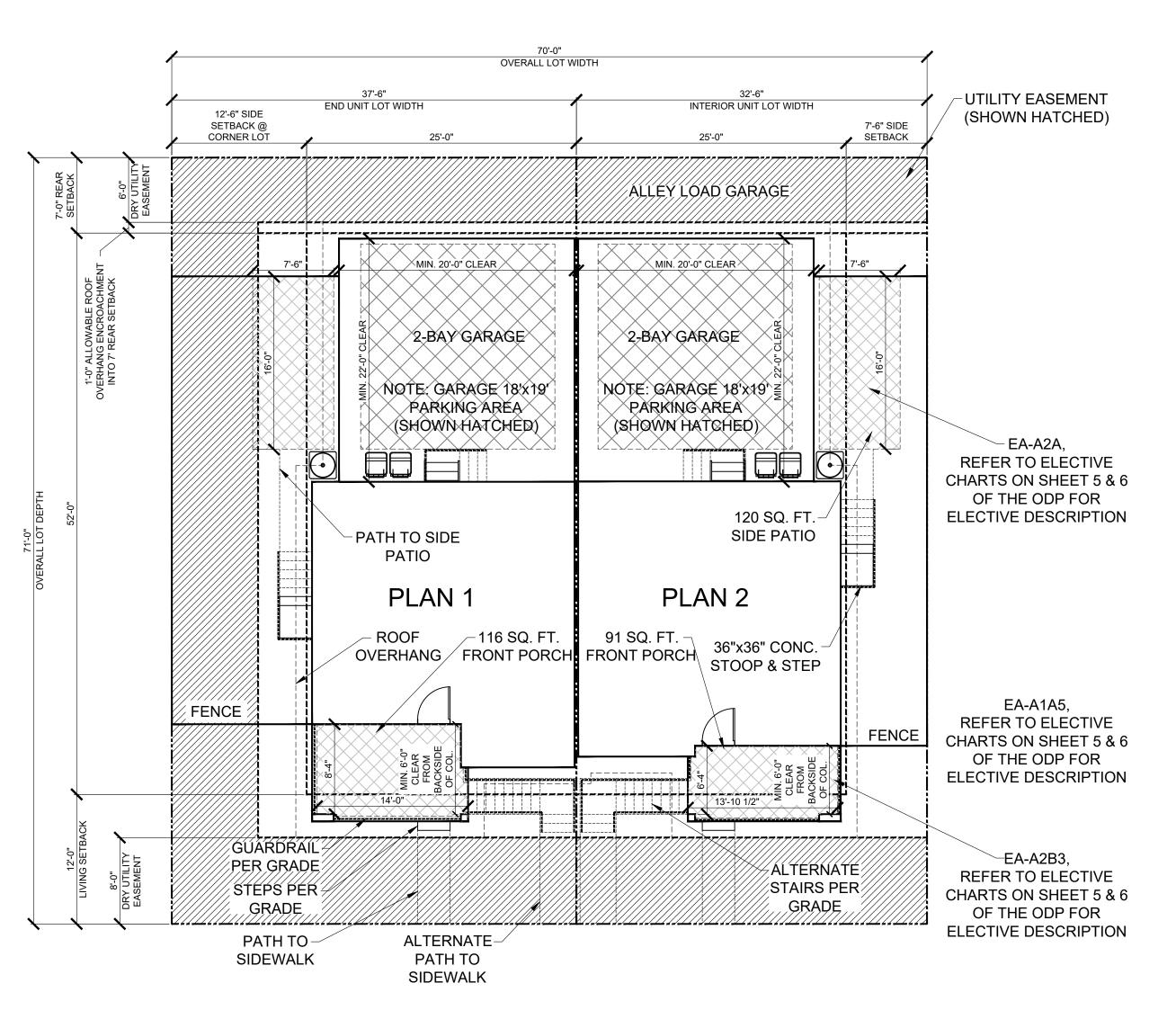
DATE:

COLORADO

OF 87

# UPLANDS - FILING NO. 2 - BLOCK 1 A PLANNED UNIT DEVELOPMENT

IN THE CITY OF WESTMINSTER COUNTY OF ADAMS, STATE OF COLORADO SHEET 52 OF 87



### PAIRED HOME LOT TYPICAL PLAN 1 & 2 - 1ST LEVEL

ELEVATION STYLE 'C' SHOWN, 'A' & 'B' SIMILAR

SCALE: 1/8" = 1'-0"

PLAN 1

PLAN 2

1,535 TOTAL SQ. FT.

1,633 TOTAL SQ. FT.

OUTDOOR LIVING: 236 TOTAL SQ. FT. OUTDOOR LIVING: 211 TOTAL SQ. FT. FRONT PORCH: 116 SQ. FT.

FRONT PORCH: 91 SQ. FT.

SIDE PATIO: 120 SQ. FT.

SIDE PATIO: 120 SQ. FT.

OR WALLS THAT MATCH THE MATERIALS & COLOR OF THE BUILDINGS



### 6 Godden|Sudik ARCHITECTS SEE WHAT COULD BE 303.455.4437 www.goddensudik.com

S

5975 S. Quebec Street Suite 250 Centennial, CO 80111

06.07.2023

DATE:

OCK AN BL COLORADO 2 9 FILING **WESTMINSTER**, AND

OFFICIAL DEVELOPMENT PREPARED: 01.26.2023 0 S1( 5.23 7.23 S E V I S 04.13.2 06.07.2 R E SUB-02: 04 SUB-03: 06

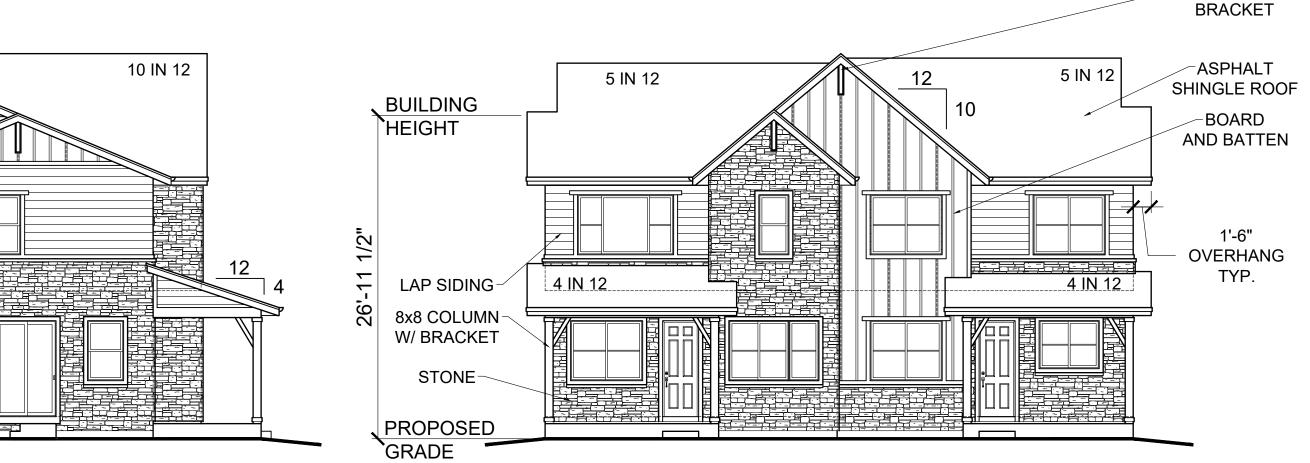
OF 87 PLAN 1 & 2 LOT TYPICALS

<sup>1.</sup> ALL GROUND-LEVEL MECHANICAL & UTILITY EQUIPMENT & LINES SHALL BE SCREENED WITH YEAR-ROUND LANDSCAPING,

TRASH & RECYCLING BINS MUST BE STORED IN THE GARAGE OR WITHIN AN ENCLOSED REAR OR SIDE YARD. 3. NO ACCESSORY STRUCTURES WILL BE ALLOWED ON THE PRIVATE LOTS AND THAT ALL ACCESSORY STRUCTURES IN THE COMMON AREA MUST BE REVIEWED AND PROVIDED VIA AN ODP AMENDMENT 4. ALL SFD & SFA HOMES MUST HAVE A LEVEL 2 EV CAR CHARGING IN THE GARAGE, AND SFD HOMES WILL BE DESIGNED AS

# UPLANDS - FILING NO. 2 - BLOCK 1 A PLANNED UNIT DEVELOPMENT

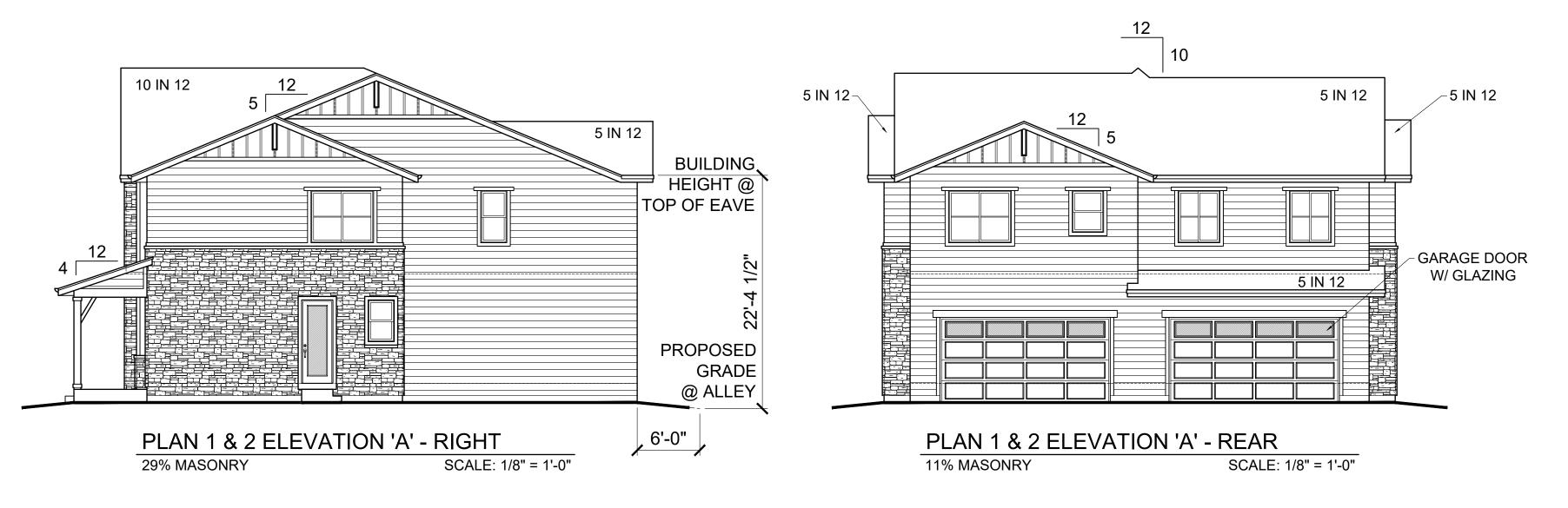
IN THE CITY OF WESTMINSTER COUNTY OF ADAMS, STATE OF COLORADO SHEET 53 OF 87



PLAN 1 & 2 ELEVATION 'A' - LEFT 29% MASONRY SCALE: 1/8" = 1'-0"

5 IN 12

PLAN 1 & 2 ELEVATION 'A' - FRONT SCALE: 1/8" = 1'-0" 51% MASONRY PROVIDED AT FRONT 30% MASONRY AVERAGE TOTAL (30% REQ.)



SCALE: 1/8"=1'-0"

Godden|Sudik ARCHITECTS SEE WHAT COULD BE 303.455.4437 www.goddensudik.com 5975 S. Quebec Street Suite 250

**GABLE END** 

06.07.2023

DATE:

Centennial, CO 80111

 $\overline{\phantom{a}}$ 

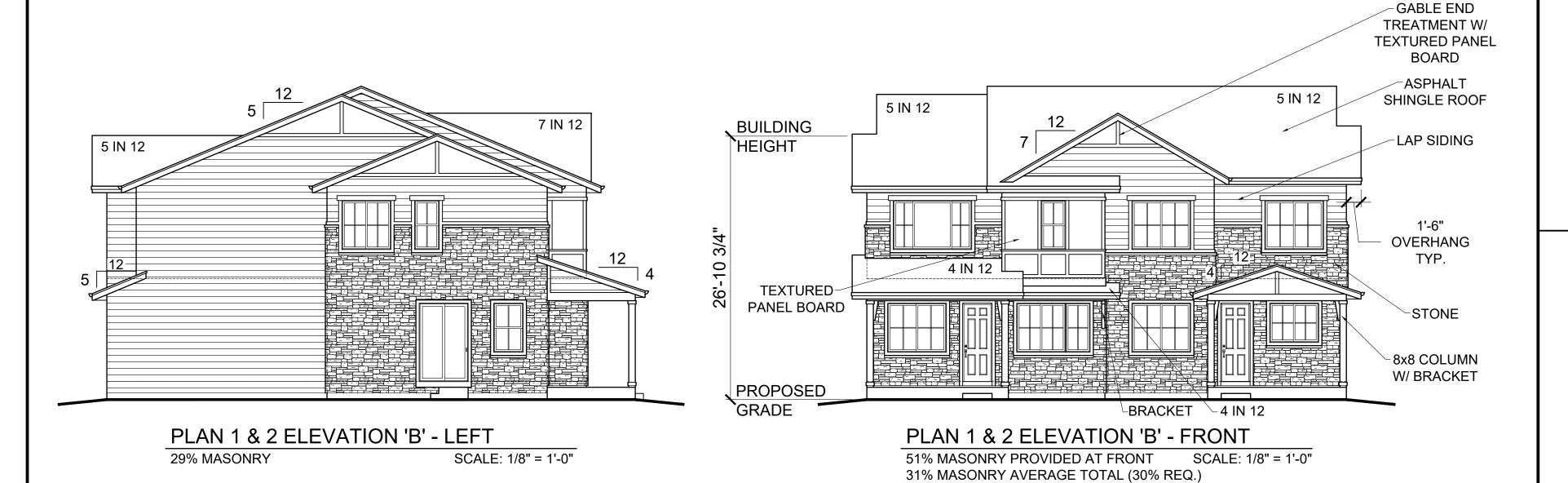
BLOCK COLORADO 2 9 FILING ANDS

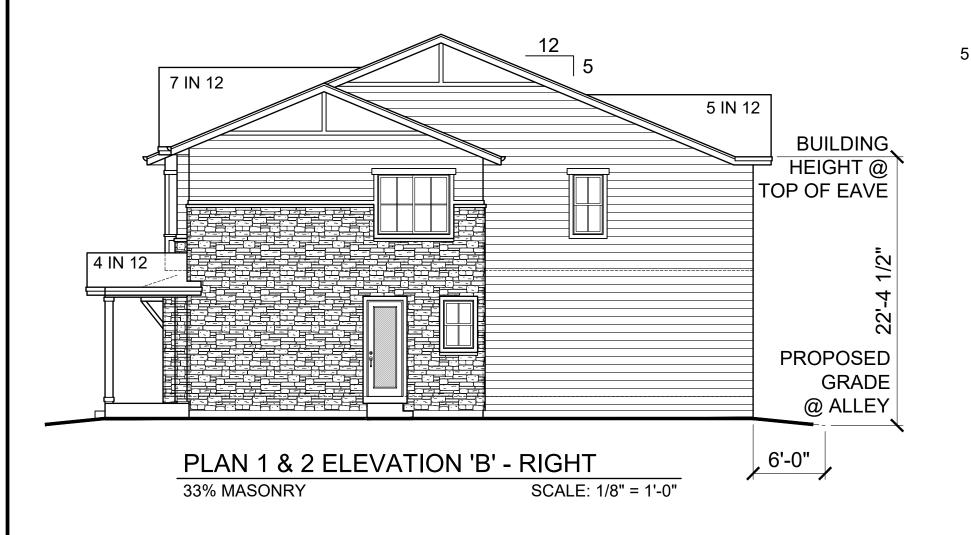
OFFICIAL DEVELOPMENT PLAN PREPARED: 01.26.2023 R E V I S I O N S SUB-02: 04.13.23 SUB-03: 06.07.23

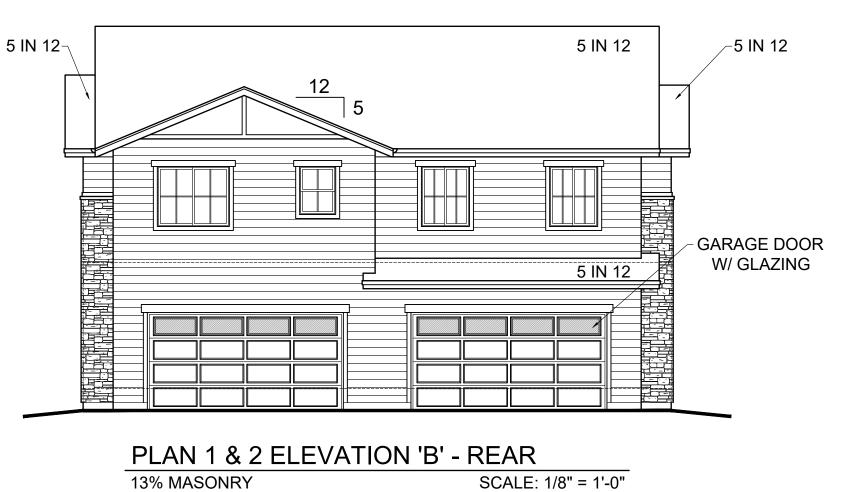
OF 87 PLAN 1 & 2 **ELEVATION 'A'** 

# UPLANDS - FILING NO. 2 - BLOCK 1 A PLANNED UNIT DEVELOPMENT

IN THE CITY OF WESTMINSTER
COUNTY OF ADAMS, STATE OF COLORADO
SHEET 54 OF 87







SCALE: 1/8"=1'-0" 0 4 8 16 Godden|Sudik

ARCHITECTS

SEE WHAT COULD BE

303.455.4437

www.goddensudik.com

5975 S. Quebec Street

Suite 250

Centennial, CO 80111

UPLANDS

 $\overline{\phantom{a}}$ 

DATE: 06.07.2023

UPLANDS FILING NO. 2 BLOCK OFFICIAL DEVELOPMENT PLAN

COLORADO

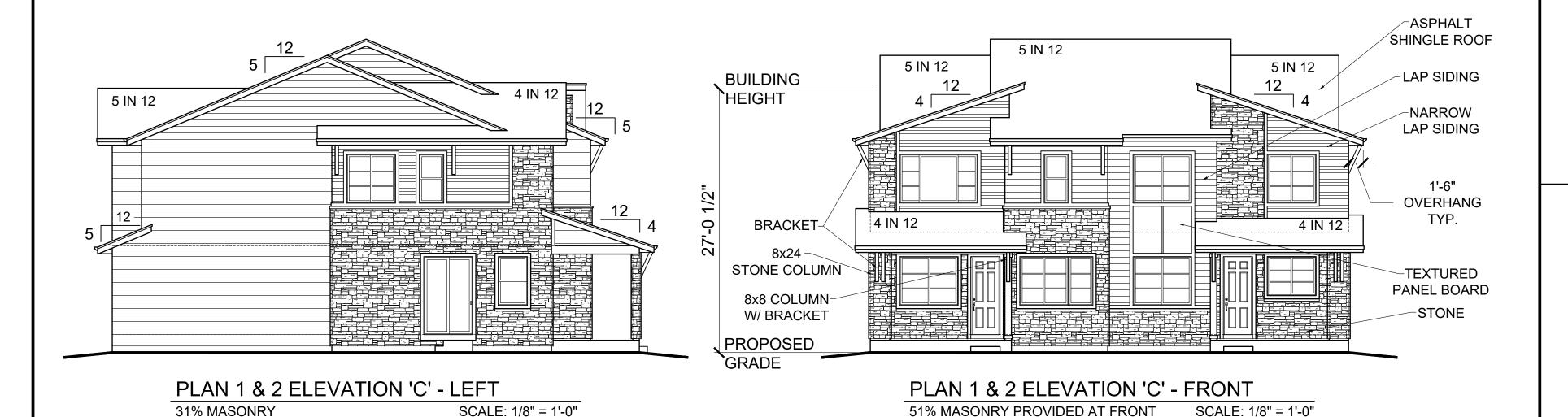
WESTMINSTER,

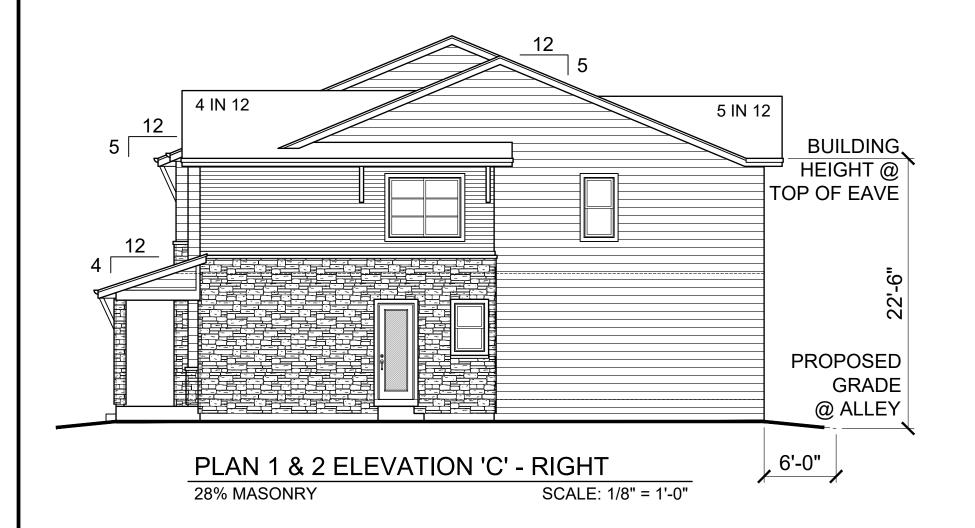
OFFICIAL DEVELOPMENT PLAN
PREPARED: 01.26.2023 *R E V I S I O N S SUB-02: 04.13.23 SUB-03: 06.07.23* 

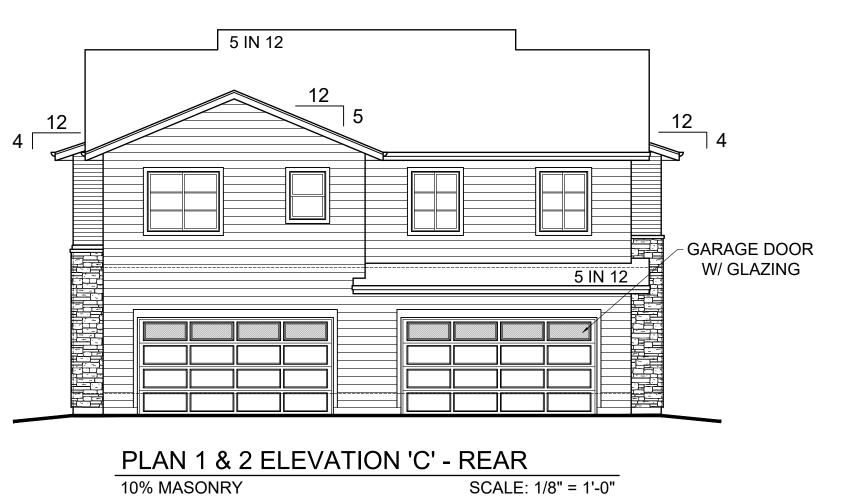
54 OF 87 PLAN 1 & 2 ELEVATION 'B'

# UPLANDS - FILING NO. 2 - BLOCK 1 A PLANNED UNIT DEVELOPMENT

IN THE CITY OF WESTMINSTER COUNTY OF ADAMS, STATE OF COLORADO SHEET 55 OF 87







30% MASONRY AVERAGE TOTAL (30% REQ.)

SCALE: 1/8"=1'-0"

### 6 Godden|Sudik ARCHITECTS SEE WHAT COULD BE 303.455.4437 www.goddensudik.com 5975 S. Quebec Street Suite 250

Centennial, CO 80111 S 06.07.2023

DATE:

COLORADO

**WESTMINSTER**,

OCK BL 2 9 FILING ANDS

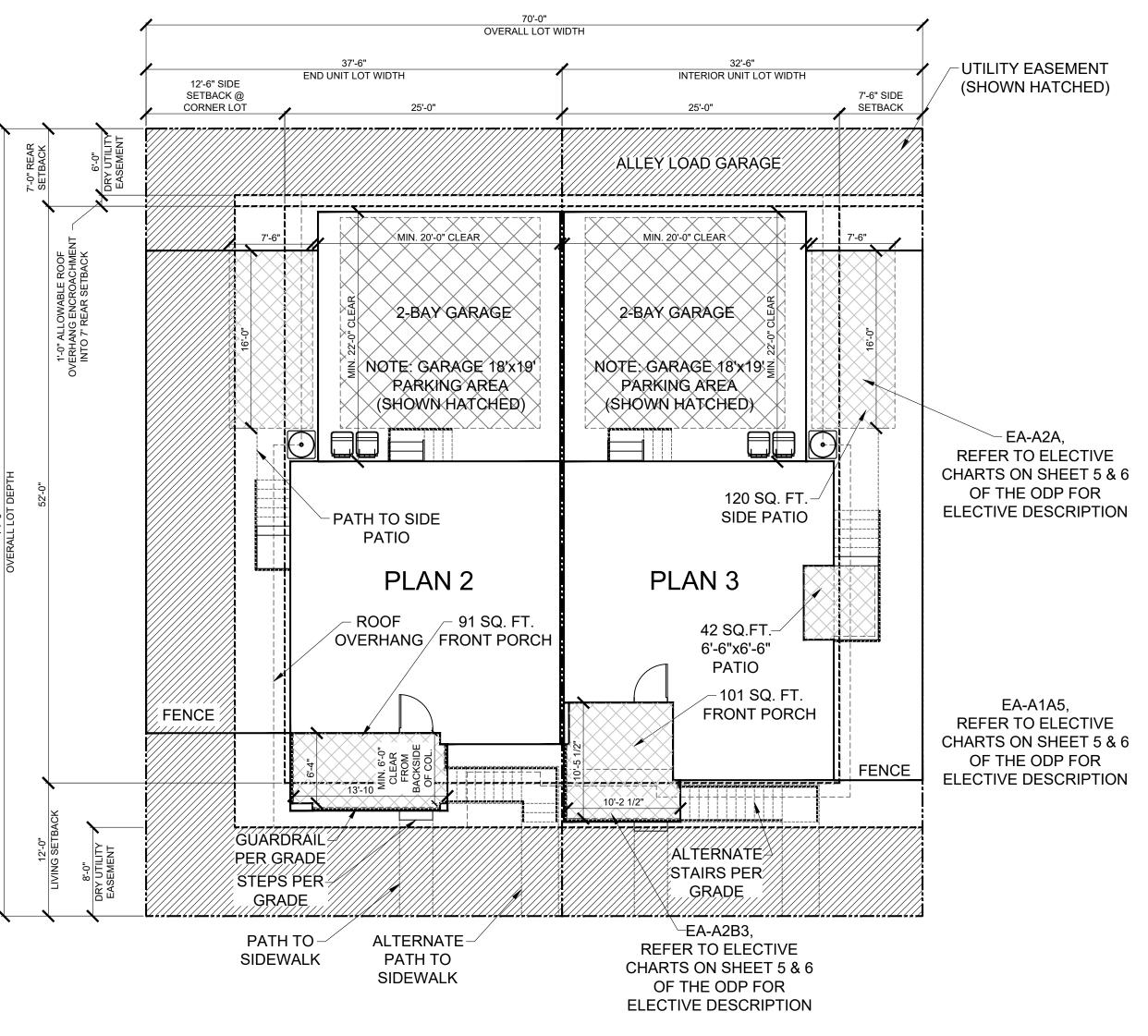
 $\overline{\phantom{a}}$ 

OFFICIAL DEVELOPMENT PLAN PREPARED: 01.26.2023 R E V I S I O N S SUB-02: 04.13.23 SUB-03: 06.07.23

OF 87 55 PLAN 1 & 2 **ELEVATION 'C'** 

# UPLANDS - FILING NO. 2 - BLOCK 1 A PLANNED UNIT DEVELOPMENT

IN THE CITY OF WESTMINSTER COUNTY OF ADAMS, STATE OF COLORADO SHEET 56 OF 87



### PAIRED HOME LOT TYPICAL PLAN 2 & 3 - 1ST LEVEL

ELEVATION STYLE 'C' SHOWN, 'A' & 'B' SIMILAR

PLAN 2

1,633 TOTAL SQ. FT.

PLAN 3 1,720 TOTAL SQ. FT.

FRONT PORCH: 91 SQ. FT. SIDE PATIO: 120 SQ. FT.

OUTDOOR LIVING: 211 TOTAL SQ. FT. OUTDOOR LIVING: 263 TOTAL SQ. FT. FRONT PORCH: 101 SQ. FT.

SIDE PATIO: 120 SQ. FT. 6'-6"x6'-6" PATIO: 42 SQ. FT.

- 1. ALL GROUND-LEVEL MECHANICAL & UTILITY EQUIPMENT & LINES SHALL BE SCREENED WITH YEAR-ROUND LANDSCAPING,
- OR WALLS THAT MATCH THE MATERIALS & COLOR OF THE BUILDINGS
- 2. TRASH & RECYCLING BINS MUST BE STORED IN THE GARAGE OR WITHIN AN ENCLOSED REAR OR SIDE YARD. 3. NO ACCESSORY STRUCTURES WILL BE ALLOWED ON THE PRIVATE LOTS AND THAT ALL ACCESSORY STRUCTURES IN THE COMMON AREA MUST BE REVIEWED AND PROVIDED VIA AN ODP AMENDMENT
- 4. ALL SFD & SFA HOMES MUST HAVE A LEVEL 2 EV CAR CHARGING IN THE GARAGE, AND SFD HOMES WILL BE DESIGNED AS

SCALE: 1/8"=1'-0"

### 6 Godden|Sudik ARCHITECTS SEE WHAT COULD BE 303.455.4437 www.goddensudik.com 5975 S. Quebec Street

S

Suite 250 Centennial, CO 80111

06.07.2023

DATE:

OCK A 图 COLORAD 2 <u>Q</u> FILING A N D N

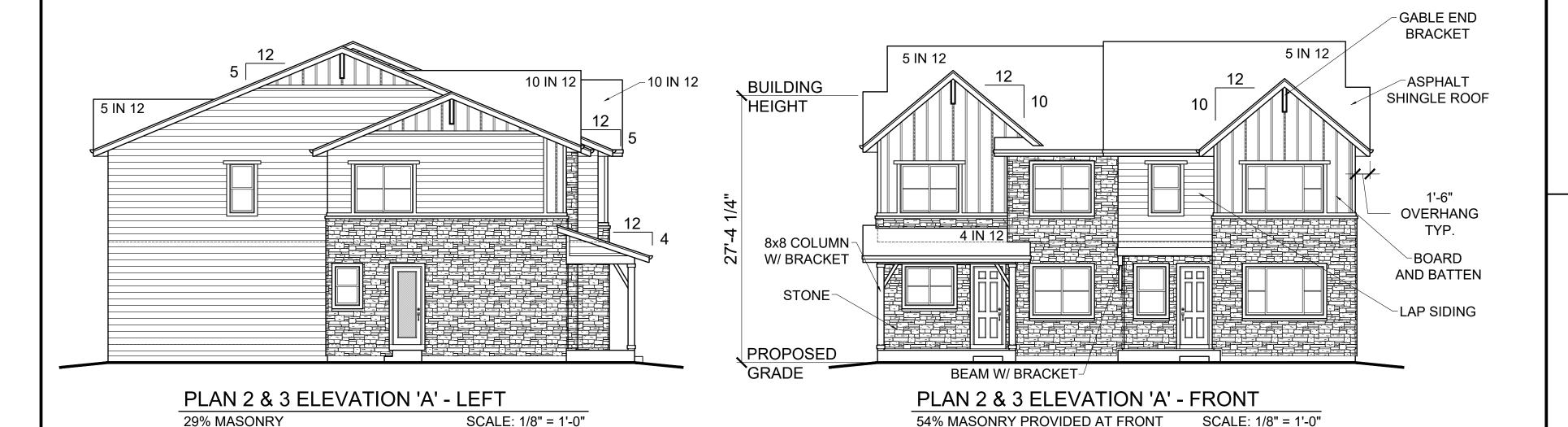
OFFICIAL DEVELOPMENT P PREPARED: 01.26.2023 *R E V I S I O N S SUB-02: 04.13.23 SUB-03: 06.07.23* 

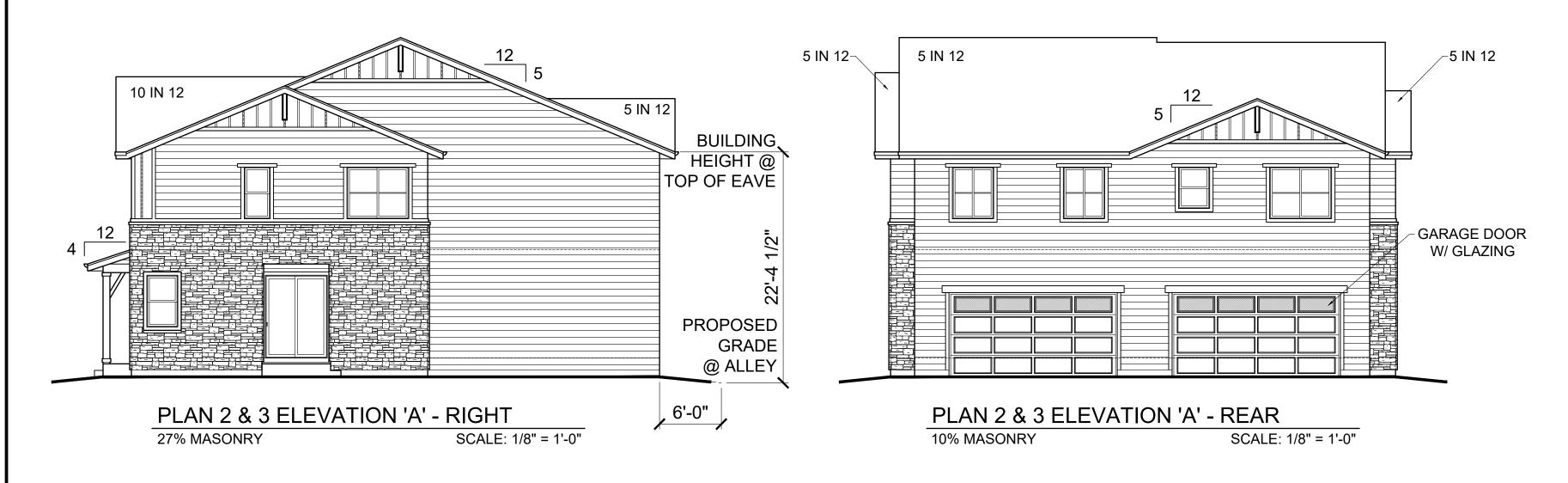
56 OF 87 PLAN 2 & 3 LOT TYPICALS

# UPLANDS - FILING NO. 2 - BLOCK 1 A PLANNED UNIT DEVELOPMENT

IN THE CITY OF WESTMINSTER
COUNTY OF ADAMS, STATE OF COLORADO
SHEET 57 OF 87

30% MASONRY AVERAGE TOTAL (30% REQ.)





SCALE: 1/8"=1'-0" 0 4 8 16 Godden|Sudik
ARCHITECTS
SEE WHAT COULD BE
303.455.4437
www.goddensudik.com
5975 S. Quebec Street
Suite 250

Centennial, CO 80111

S 06.07.2023

UI LAIN

DATE:

COLORADO

ANDS FILING NO. 2 BLOCK 1

OFFICIAL DEVELOPMENT PLAN
PREPARED: 01.26.2023

R E V I S I O N S

SUB-02: 04.13.23

SUB-03: 06.07.23

UPL

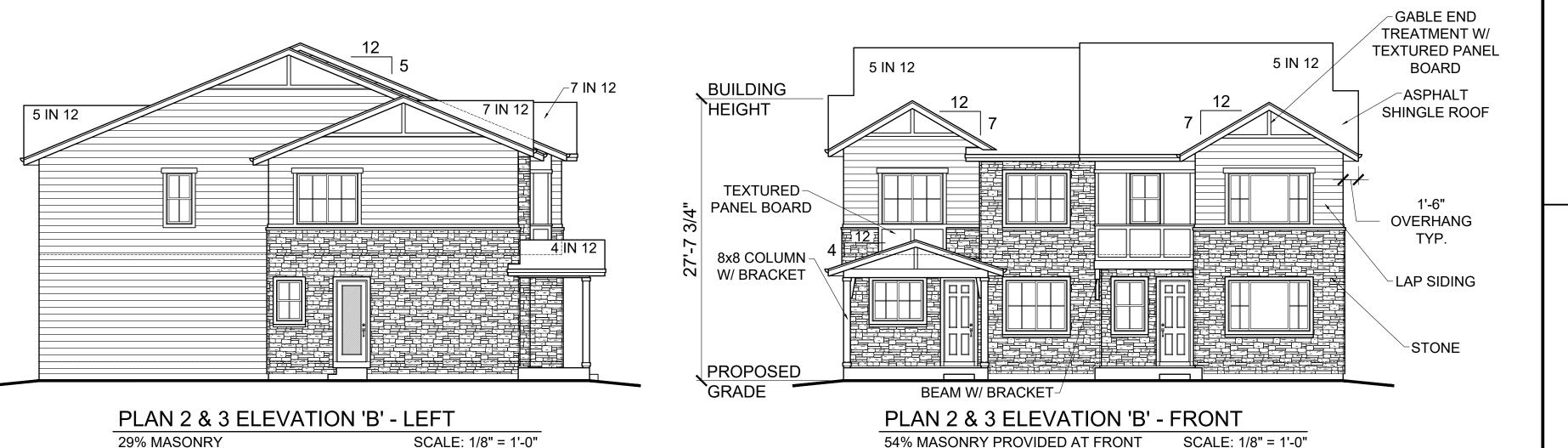
57 OF 87
PLAN 2 & 3
ELEVATION 'A'

6

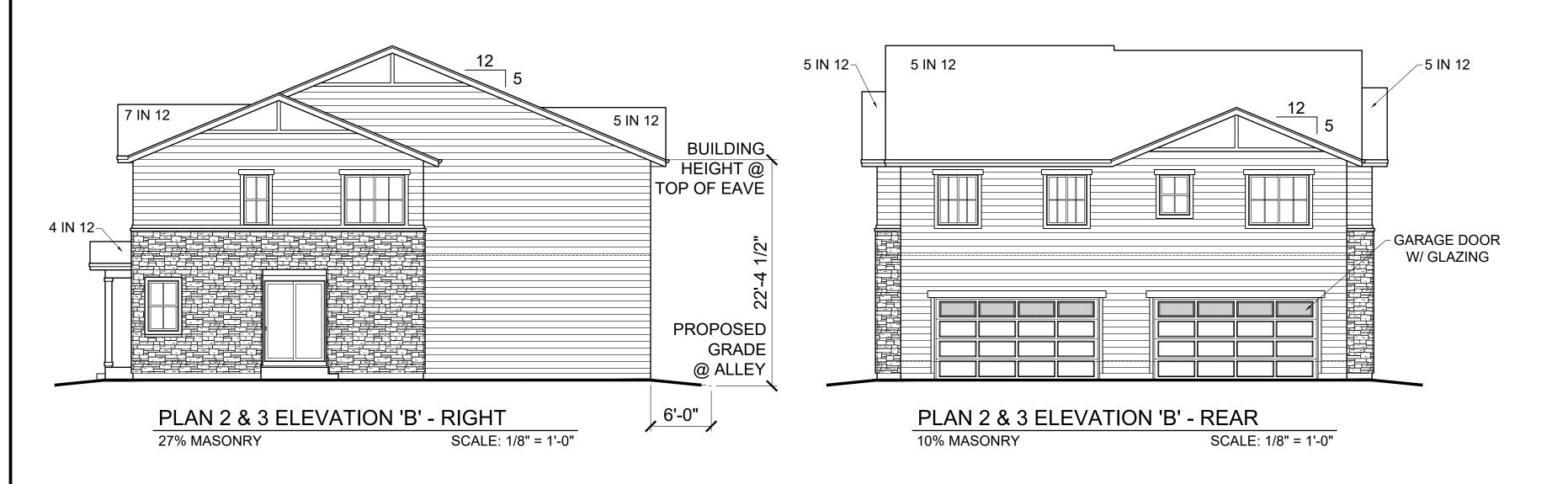
#### OFFICIAL DEVELOPMENT PLAN

# UPLANDS - FILING NO. 2 - BLOCK 1 A PLANNED UNIT DEVELOPMENT

IN THE CITY OF WESTMINSTER
COUNTY OF ADAMS, STATE OF COLORADO
SHEET 58 OF 87



30% MASONRY AVERAGE TOTAL (30% REQ.)



Godden|Sudik
ARCHITECTS
SEE WHAT COULD BE
303.455.4437
www.goddensudik.com
5975 S. Quebec Street
Suite 250
Centennial, CO 80111

W UPLAND

DATE:

COLORADO

ANDS FILING NO. 2 BLOCK 1

OFFICIAL DEVELOPMENT PLAN
PREPARED: 01.26.2023

R E V I S I O N S

SUB-02: 04.13.23

SUB-03: 06.07.23

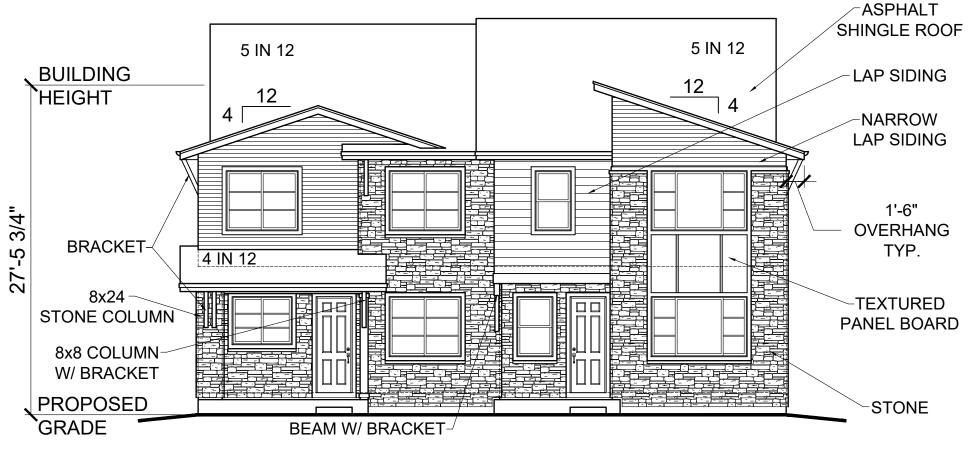
UPL

58 OF 87 PLAN 2 & 3 ELEVATION 'B'

SCALE: 1/8"=1'-0"

# UPLANDS - FILING NO. 2 - BLOCK 1 A PLANNED UNIT DEVELOPMENT

IN THE CITY OF WESTMINSTER COUNTY OF ADAMS, STATE OF COLORADO SHEET 59 OF 87

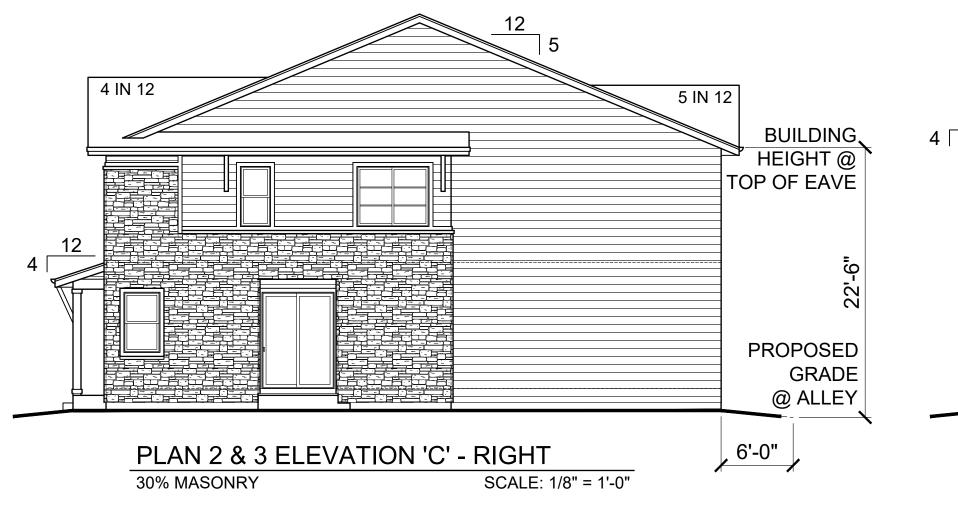


PLAN 2 & 3 ELEVATION 'C' - LEFT 26% MASONRY SCALE: 1/8" = 1'-0"

5 IN 12

PLAN 2 & 3 ELEVATION 'C' - FRONT

54% MASONRY PROVIDED AT FRONT SCALE: 1/8" = 1'-0" 30% MASONRY AVERAGE TOTAL (30% REQ.)





SCALE: 1/8"=1'-0"

Godden|Sudik ARCHITECTS SEE WHAT COULD BE 303.455.4437 www.goddensudik.com 5975 S. Quebec Street Suite 250

Centennial, CO 80111

06.07.2023 DATE:

 $\overline{\phantom{a}}$ 

OCK BL COLORADO 2 9 FILING ANDS UPL

OFFICIAL DEVELOPMENT PLAN PREPARED: 01.26.2023 R E V I S I O N S SUB-02: 04.13.23 SUB-03: 06.07.23 59

OF 87 PLAN 2 & 3 **ELEVATION 'C'** 

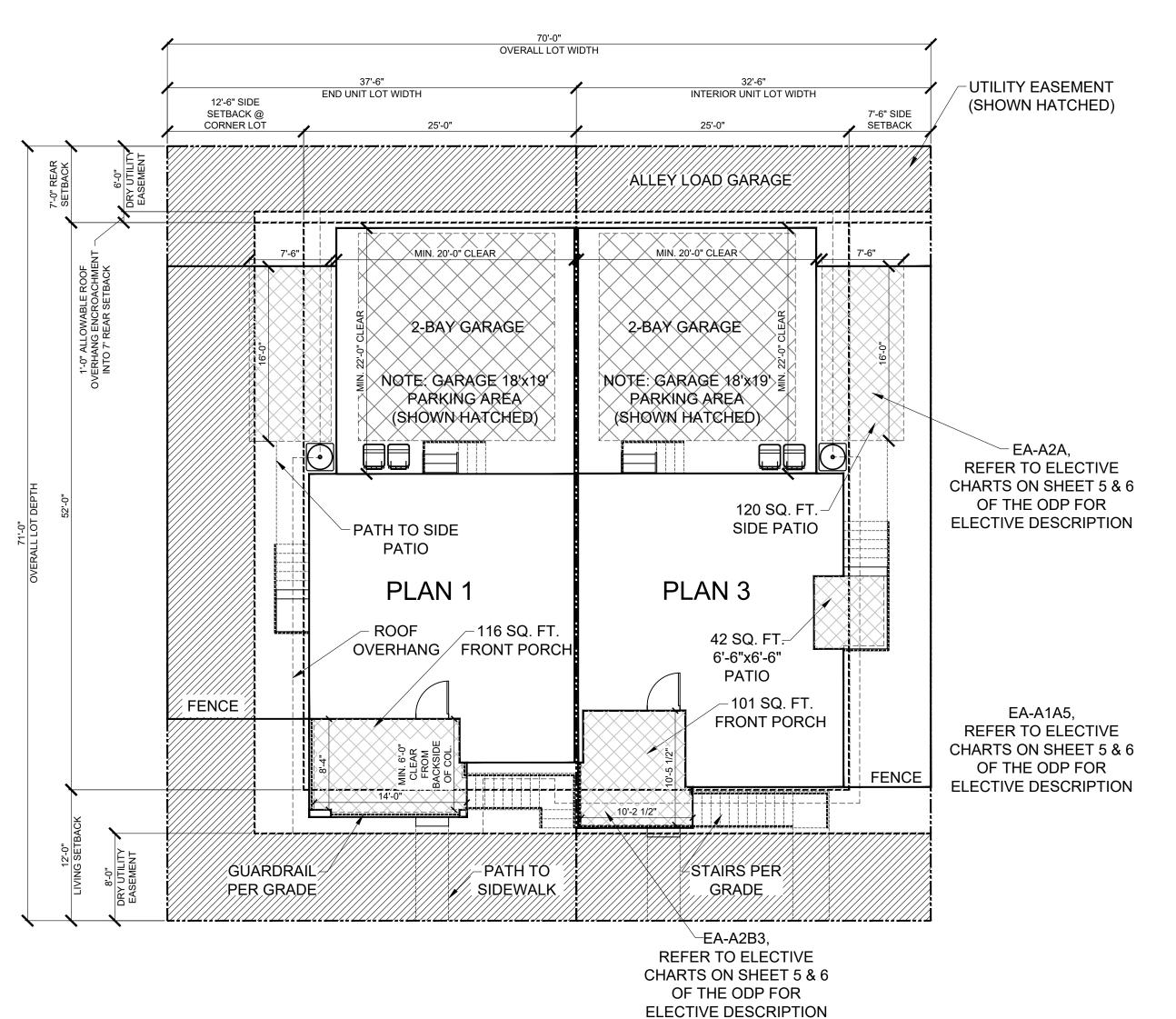
6

Godden|Sudik

#### OFFICIAL DEVELOPMENT PLAN

# UPLANDS - FILING NO. 2 - BLOCK 1 A PLANNED UNIT DEVELOPMENT

IN THE CITY OF WESTMINSTER COUNTY OF ADAMS, STATE OF COLORADO SHEET 60 OF 87



#### PAIRED HOME LOT TYPICAL PLAN 1 & 3 - 1ST LEVEL

ELEVATION STYLE 'C' SHOWN. 'A' & 'B' SIMILAR SCALE: 1/8" = 1'-0"

PLAN 1 PLAN 3

1,535 TOTAL SQ. FT. 1,720 TOTAL SQ. FT.

OUTDOOR LIVING: 236 TOTAL SQ. FT. OUTDOOR LIVING: 263 TOTAL SQ. FT. FRONT PORCH: 116 SQ. FT.

SIDE PATIO: 120 SQ. FT.

FRONT PORCH: 101 SQ. FT. SIDE PATIO: 120 SQ. FT. 6'-6"x6'-6" PATIO: 42 SQ. FT.

4. ALL SFD & SFA HOMES MUST HAVE A LEVEL 2 EV CAR CHARGING IN THE GARAGE, AND SFD HOMES WILL BE DESIGNED AS

SCALE: 1/8"=1'-0"

### ARCHITECTS SEE WHAT COULD BE 303.455.4437 www.goddensudik.com 5975 S. Quebec Street Suite 250 Centennial, CO 80111 S 06.07.2023

DATE:

COLORADO

OCK BL 2 9 FILING ANDS

OFFICIAL DEVELOPMENT PREPARED: 01.26.2023 15101 S E V I S 04.13.2 06.07.2 R E SUB-02: 04 SUB-03: 06

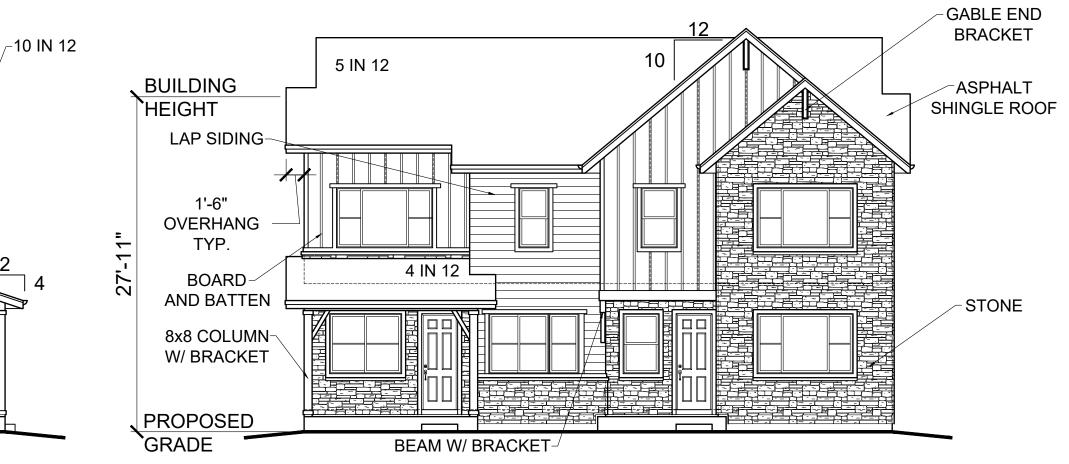
OF 87 PLAN 1 & 3 LOT TYPICALS

<sup>1.</sup> ALL GROUND-LEVEL MECHANICAL & UTILITY EQUIPMENT & LINES SHALL BE SCREENED WITH YEAR-ROUND LANDSCAPING, OR WALLS THAT MATCH THE MATERIALS & COLOR OF THE BUILDINGS

TRASH & RECYCLING BINS MUST BE STORED IN THE GARAGE OR WITHIN AN ENCLOSED REAR OR SIDE YARD. NO ACCESSORY STRUCTURES WILL BE ALLOWED ON THE PRIVATE LOTS AND THAT ALL ACCESSORY STRUCTURES IN THE COMMON AREA MUST BE REVIEWED AND PROVIDED VIA AN ODP AMENDMENT

# UPLANDS - FILING NO. 2 - BLOCK 1 A PLANNED UNIT DEVELOPMENT

IN THE CITY OF WESTMINSTER COUNTY OF ADAMS, STATE OF COLORADO SHEET 61 OF 87



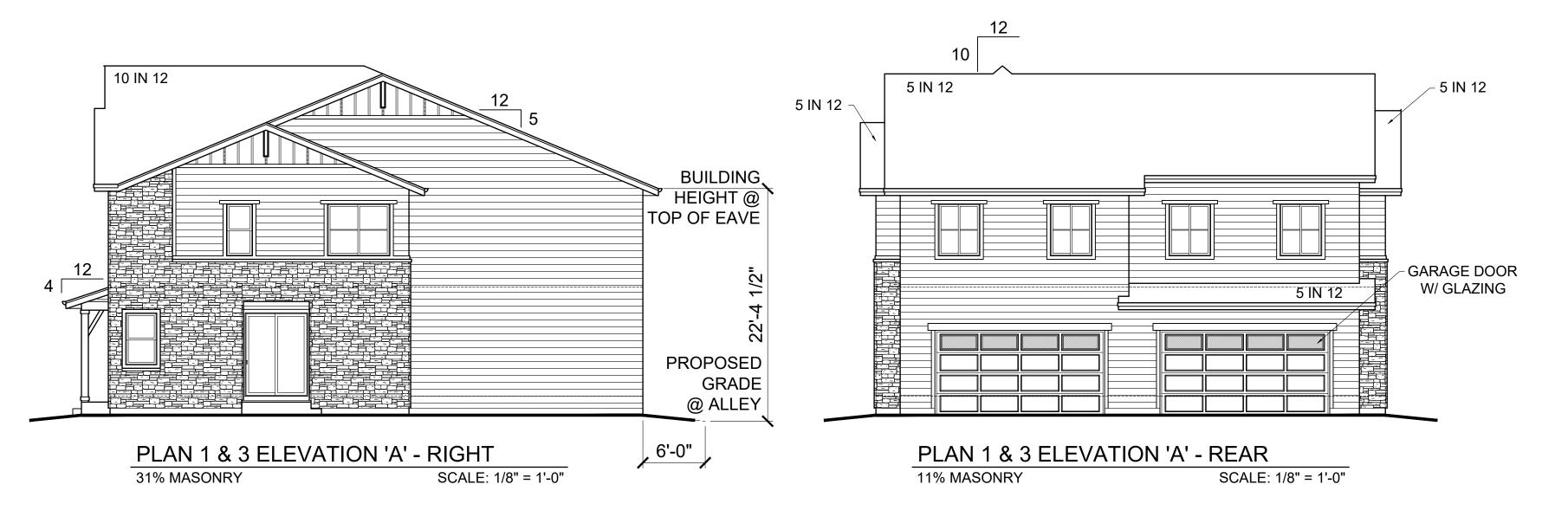
PLAN 1 & 3 ELEVATION 'A' - LEFT 24% MASONRY SCALE: 1/8" = 1'-0"

5

10 IN 12

#### PLAN 1 & 3 ELEVATION 'A' - FRONT

49% MASONRY PROVIDED AT FRONT SCALE: 1/8" = 1'-0" 30% MASONRY AVERAGE TOTAL (30% REQ.)



SCALE: 1/8"=1'-0"

Godden|Sudik ARCHITECTS SEE WHAT COULD BE 303.455.4437 www.goddensudik.com 5975 S. Quebec Street Suite 250 Centennial, CO 80111

06.07.2023

DATE:

 $\overline{\phantom{a}}$ 

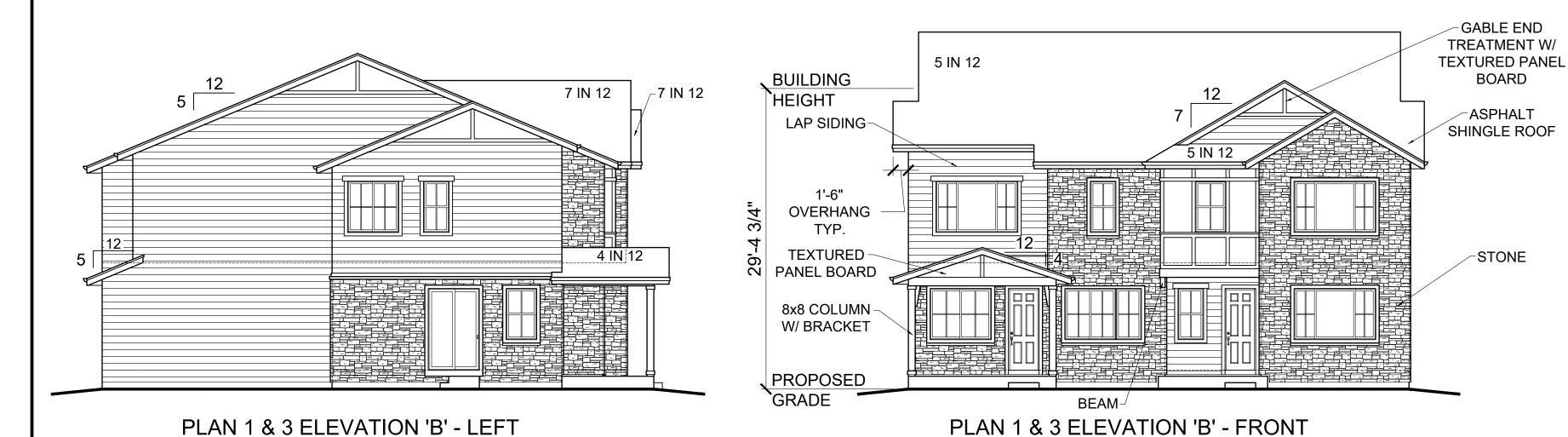
BLOCK 2 9 FILING ANDS UPL

OFFICIAL DEVELOPMENT PLAN PREPARED: 01.26.2023 R E V I S I O N S SUB-02: 04.13.23 SUB-03: 06.07.23

OF 87 61 PLAN 1 & 3 **ELEVATION 'A'** 

# UPLANDS - FILING NO. 2 - BLOCK 1 A PLANNED UNIT DEVELOPMENT

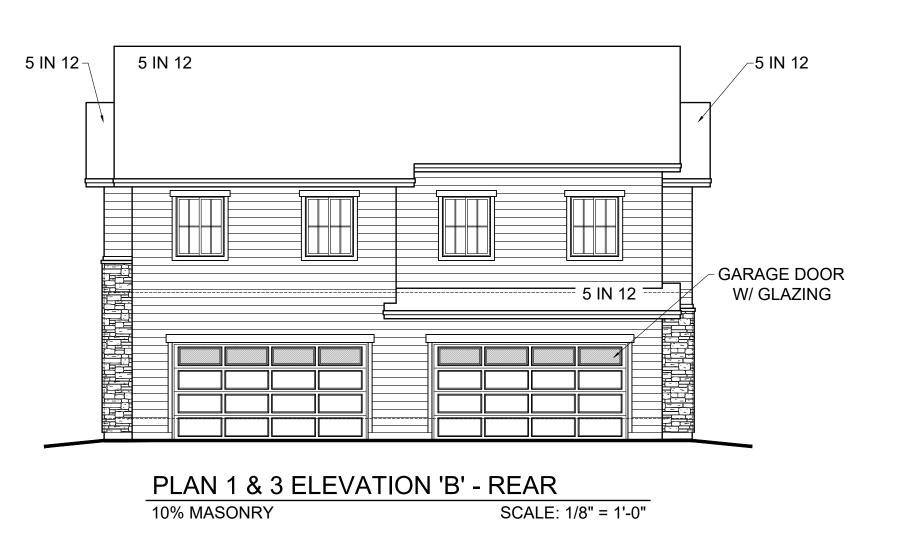
IN THE CITY OF WESTMINSTER COUNTY OF ADAMS, STATE OF COLORADO SHEET 62 OF 87



7 IN 12 HEIGHT @ TOP OF EAVE 4 IN 12¬ **PROPOSED** GRADE @ ALLEY 6'-0" PLAN 1 & 3 ELEVATION 'B' - RIGHT 29% MASONRY SCALE: 1/8" = 1'-0"

SCALE: 1/8" = 1'-0"

22% MASONRY



SCALE: 1/8" = 1'-0"

58% MASONRY PROVIDED AT FRONT

30% MASONRY AVERAGE TOTAL (30% REQ.)

SCALE: 1/8"=1'-0"

#### 6 Godden|Sudik ARCHITECTS SEE WHAT COULD BE 303.455.4437 www.goddensudik.com

5975 S. Quebec Street Suite 250 Centennial, CO 80111

S

06.07.2023

DATE:

 $\overline{\phantom{a}}$ BLOCK

COLORADO 2 9 FILING ANDS UPL

OFFICIAL DEVELOPMENT PLAN PREPARED: 01.26.2023 R E V I S I O N S SUB-02: 04.13.23 SUB-03: 06.07.23

OF 87 PLAN 1 & 3 **ELEVATION 'B'** 

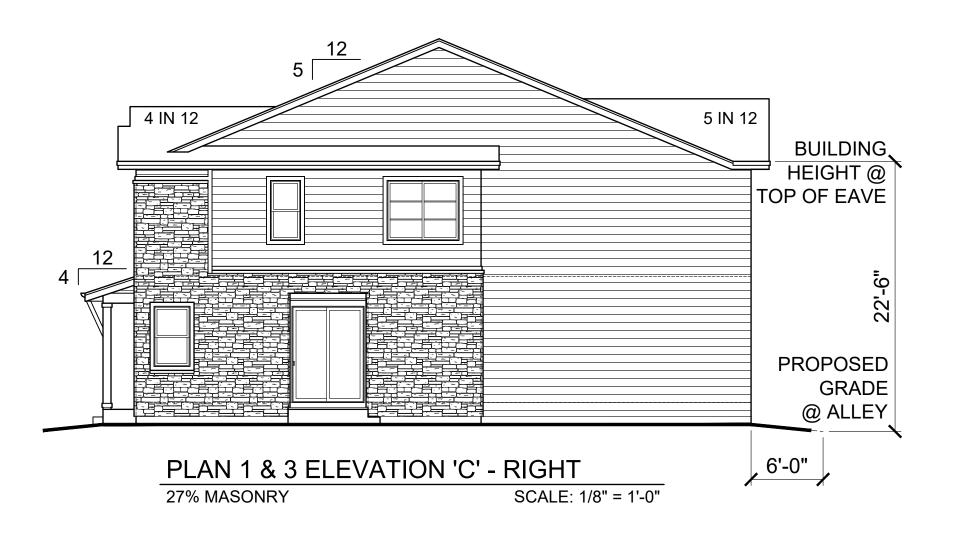
# UPLANDS - FILING NO. 2 - BLOCK 1 A PLANNED UNIT DEVELOPMENT

IN THE CITY OF WESTMINSTER
COUNTY OF ADAMS, STATE OF COLORADO
SHEET 63 OF 87



55% MASONRY PROVIDED AT FRONT

31% MASONRY AVERAGE TOTAL (30% REQ.)



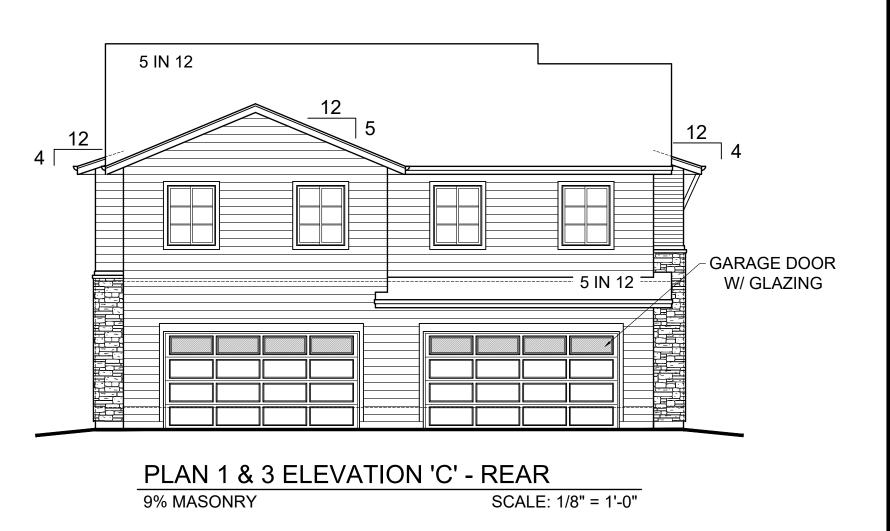
PLAN 1 & 3 ELEVATION 'C' - LEFT

34% MASONRY

4 IN 12

SCALE: 1/8" = 1'-0"

5 IN 12



SCALE: 1/8" = 1'-0"

SCALE: 1/8"=1'-0" 0 4 8 16

# Godden|Sudik ARCHITECTS SEE WHAT COULD BE 303.455.4437 www.goddensudik.com 5975 S. Quebec Street Suite 250

Suite 250
Centennial, CO 80111

. 06.07.2023

DATE:

 $\overline{\phantom{a}}$ 

UPLANDS FILING NO. 2 BLOCK
OFFICIAL DEVELOPMENT PLAN
WESTMINSTER, COLORADO

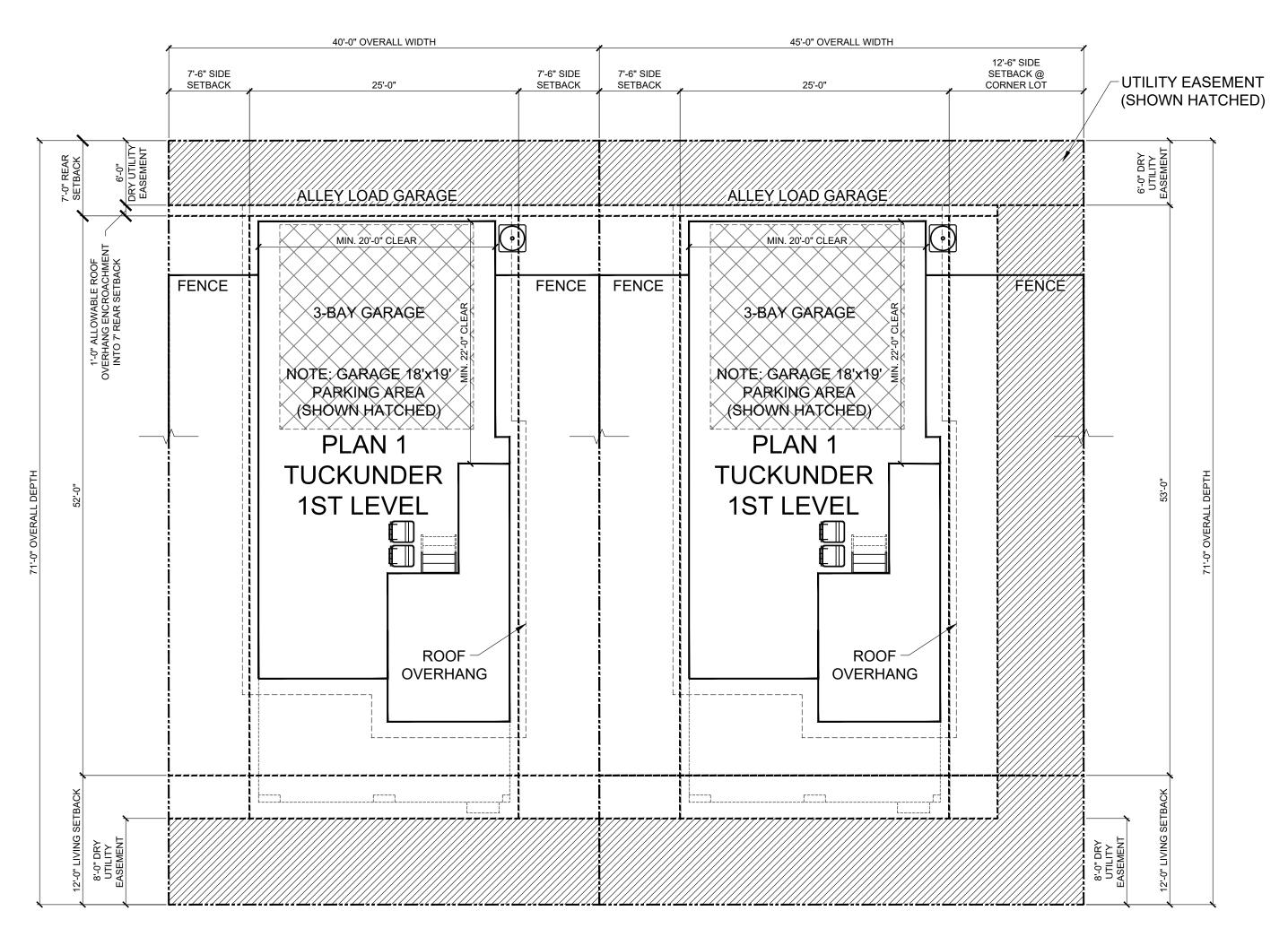
OFFICIAL DEVELOPMENT PLAN
PREPARED: 01.26.2023 *R E V I S I O N S*SUB-02: 04.13.23

SUB-03: 06.07.23

63 OF 87 PLAN 1 & 3 ELEVATION 'C'

# UPLANDS - FILING NO. 2 - BLOCK 1 A PLANNED UNIT DEVELOPMENT

IN THE CITY OF WESTMINSTER COUNTY OF ADAMS, STATE OF COLORADO SHEET 64 OF 87



# SINGLE FAMILY TUCKUNDER LOT TYPICAL PLAN 1 - 1ST LEVEL

ELEVATION STYLE 'A' SHOWN, 'B' & 'C' SIMILAR

SCALE: 1/8" = 1'-0"

OR WALLS THAT MATCH THE MATERIALS & COLOR OF THE BUILDINGS TRASH & RECYCLING BINS MUST BE STORED IN THE GARAGE OR WITHIN AN ENCLOSED REAR OR SIDE YARD.

ALL SFD & SFA HOMES MUST HAVE A LEVEL 2 EV CAR CHARGING IN THE GARAGE, AND SFD HOMES WILL BE DESIGNED AS



#### Godden|Sudik ARCHITECTS SEE WHAT COULD BE 303.455.4437 www.goddensudik.com 5975 S. Quebec Street Suite 250 Centennial, CO 80111

06.07.2023

DATE:

BLOCK 9 FILING

 $\overline{\phantom{a}}$ 

2

OFFICIAL DEVELOPMENT PREPARED: 01.26.2023 R E V I S I O N S SUB-02: 04.13.23 SUB-03: 06.07.23

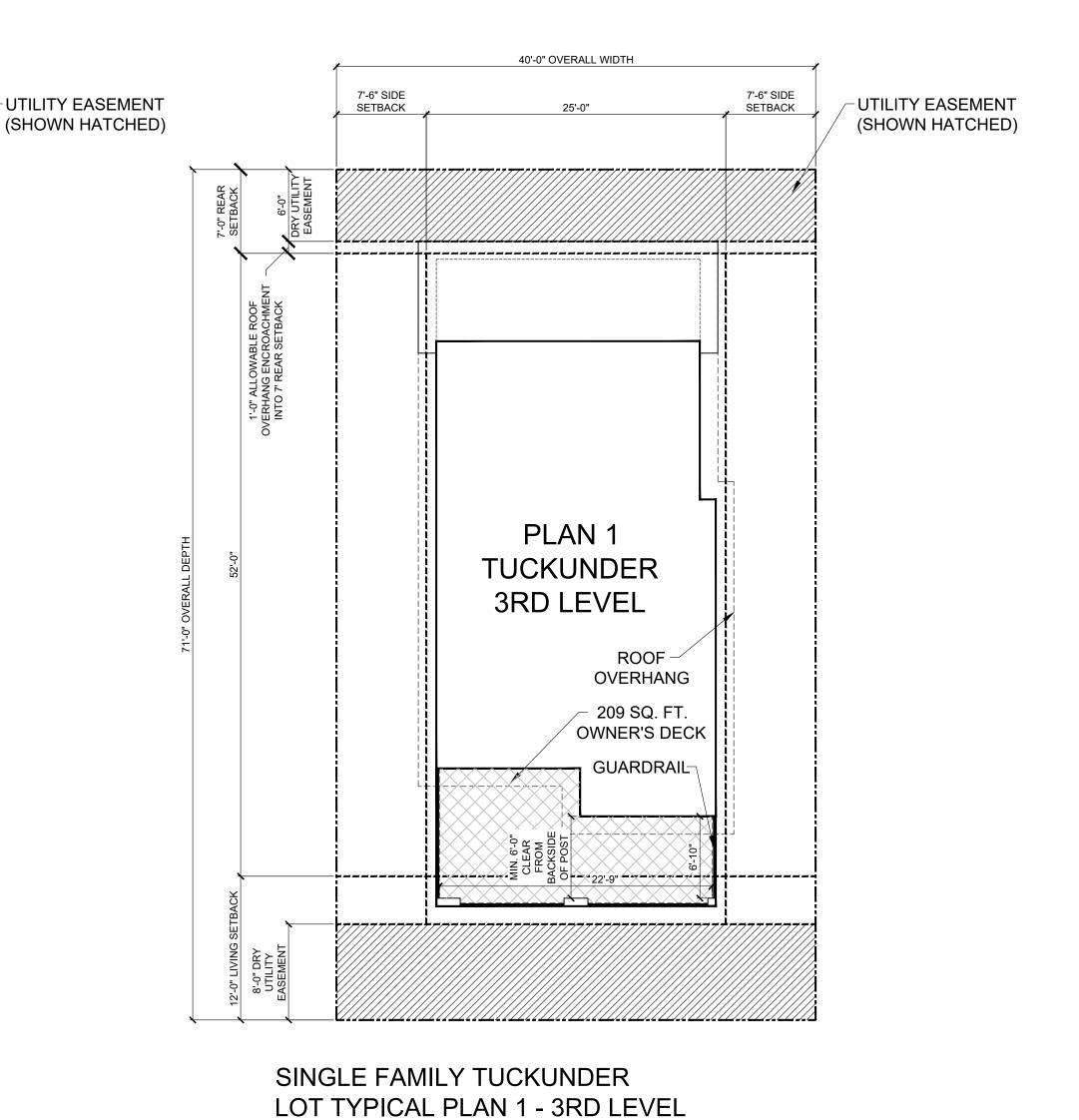
64 OF 87 PLAN 1 LOT TYPICALS

<sup>1.</sup> ALL GROUND-LEVEL MECHANICAL & UTILITY EQUIPMENT & LINES SHALL BE SCREENED WITH YEAR-ROUND LANDSCAPING,

NO ACCESSORY STRUCTURES WILL BE ALLOWED ON THE PRIVATE LOTS AND THAT ALL ACCESSORY STRUCTURES IN THE COMMON AREA MUST BE REVIEWED AND PROVIDED VIA AN ODP AMENDMENT

# UPLANDS - FILING NO. 2 - BLOCK 1 A PLANNED UNIT DEVELOPMENT

IN THE CITY OF WESTMINSTER COUNTY OF ADAMS, STATE OF COLORADO SHEET 65 OF 87



SINGLE FAMILY TUCKUNDER LOT TYPICAL PLAN 1 - 2ND LEVEL 1,848 TOTAL SQ. FT. SCALE: 1/8" = 1'-0"

40'-0" OVERALL WIDTH

PLAN 1

**TUCKUNDER** 

2ND LEVEL

GUARDRAIL / 209 SQ. FT.

PER GRADE/FRONT PORCH

PATH TO -SIDEWALK

ROOF -

**OVERHANG** 

7'-6" SIDE

**FENCE** 

7'-6" SIDE

**FENCE** 

OUTDOOR LIVING: 418 TOTAL SQ. FT. FRONT PORCH: 209 SQ. FT. OWNER'S DECK: 209 SQ. FT.

SCALE: 1/8" = 1'-0"

SCALE: 1/8"=1'-0"

Godden|Sudik ARCHITECTS SEE WHAT COULD BE 303.455.4437 www.goddensudik.com

5975 S. Quebec Street Suite 250 Centennial, CO 80111

06.07.2023

DATE:

BLOCK 2 9 FILING ANDS

 $\overline{\phantom{a}}$ 

OFFICIAL DEVELOPMENT PLAN PREPARED: 01.26.2023 R E V I S I O N S SUB-02: 04.13.23 SUB-03: 06.07.23

65 OF 87 PLAN 1 LOT TYPICALS

Godden|Sudik
ARCHITECTS
SEE WHAT COULD BE

303.455.4437

www.goddensudik.com

5975 S. Quebec Street Suite 250 Centennial, CO 80111

06.07.2023

DATE:

COLORADO

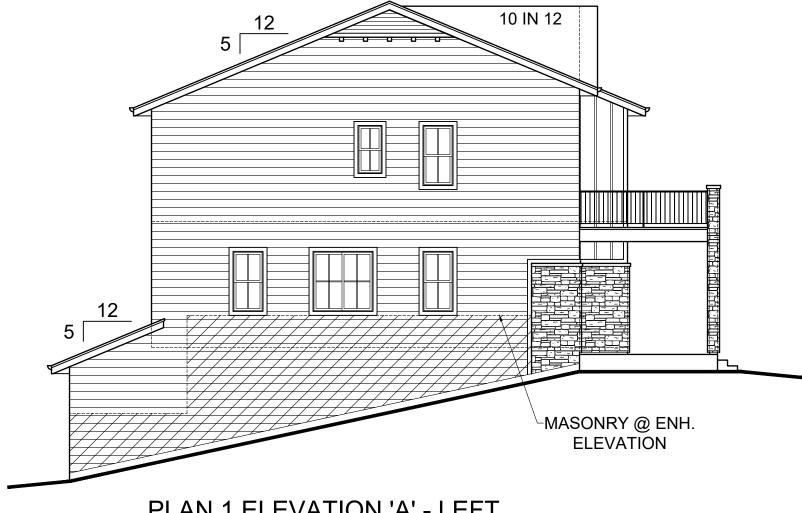
**WESTMINSTER**,

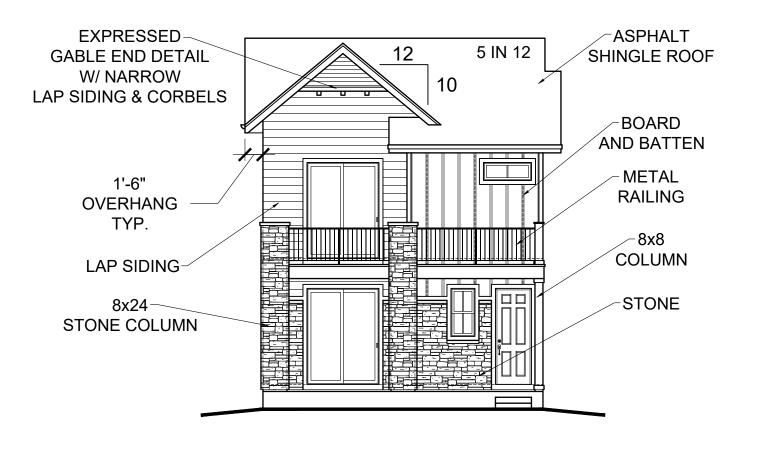
S

#### OFFICIAL DEVELOPMENT PLAN

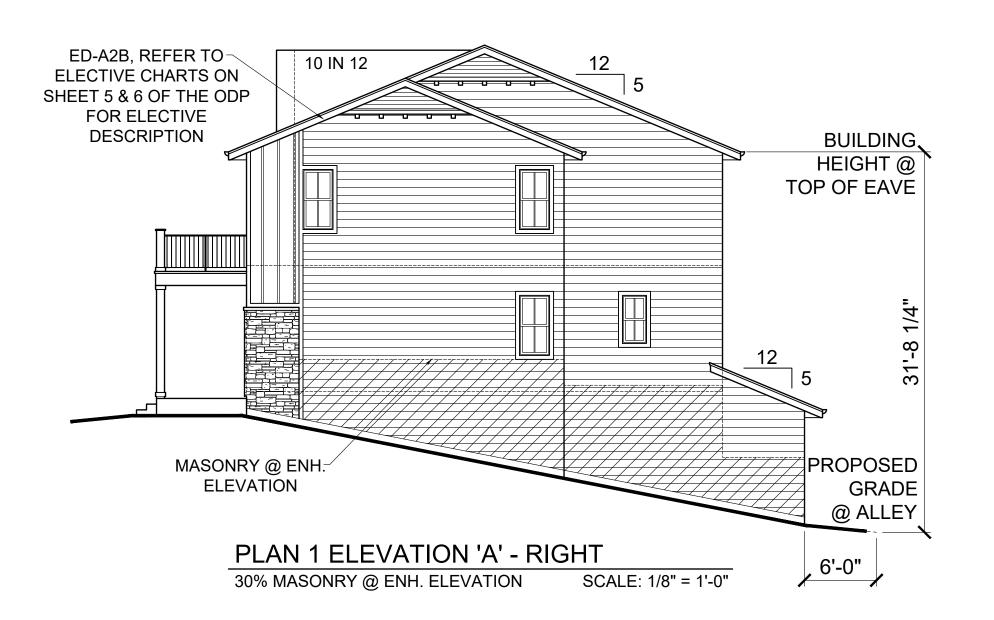
# UPLANDS - FILING NO. 2 - BLOCK 1 A PLANNED UNIT DEVELOPMENT

IN THE CITY OF WESTMINSTER
COUNTY OF ADAMS, STATE OF COLORADO
SHEET 66 OF 87

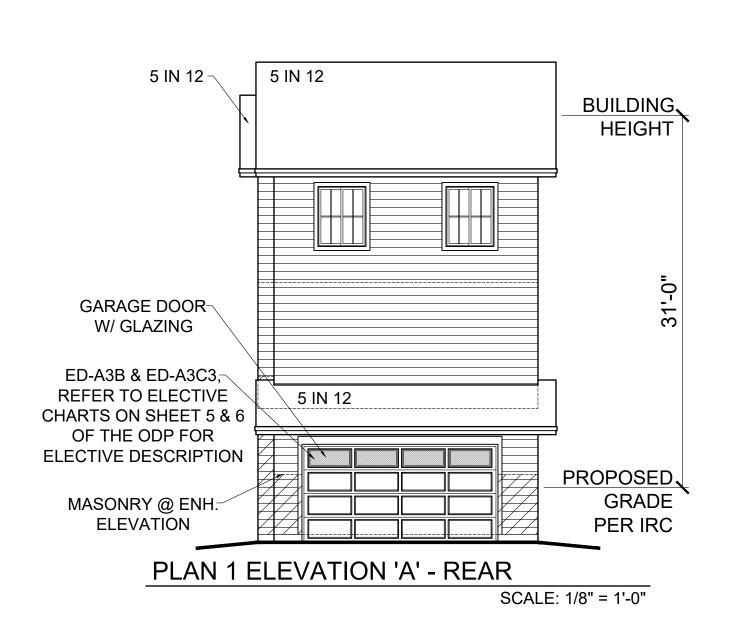




# PLAN 1 ELEVATION 'A' - LEFT 30% MASONRY @ ENH. ELEVATION SCALE: 1/8" = 1'-0"



# PLAN 1 ELEVATION 'A' - FRONT 31% MASONRY PROVIDED AT FRONT SCALE: 1/8" = 1'-0"





# BLOCK 1 W UPLANE

2

9

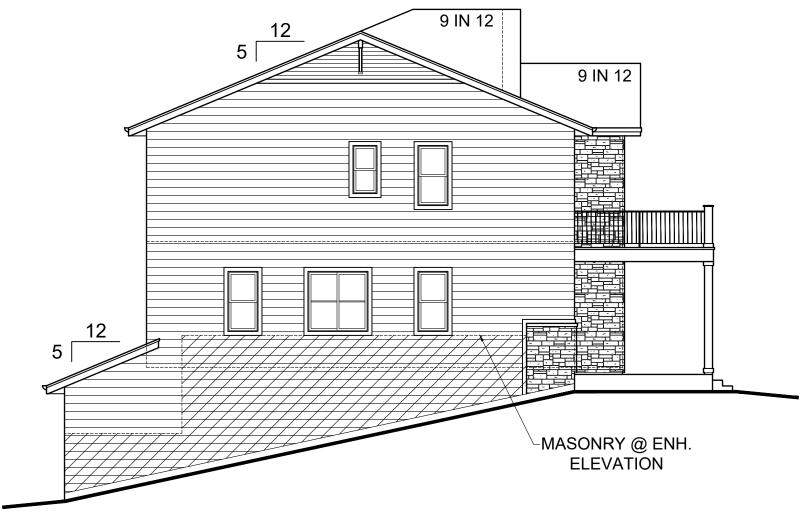
FILING

ANDS

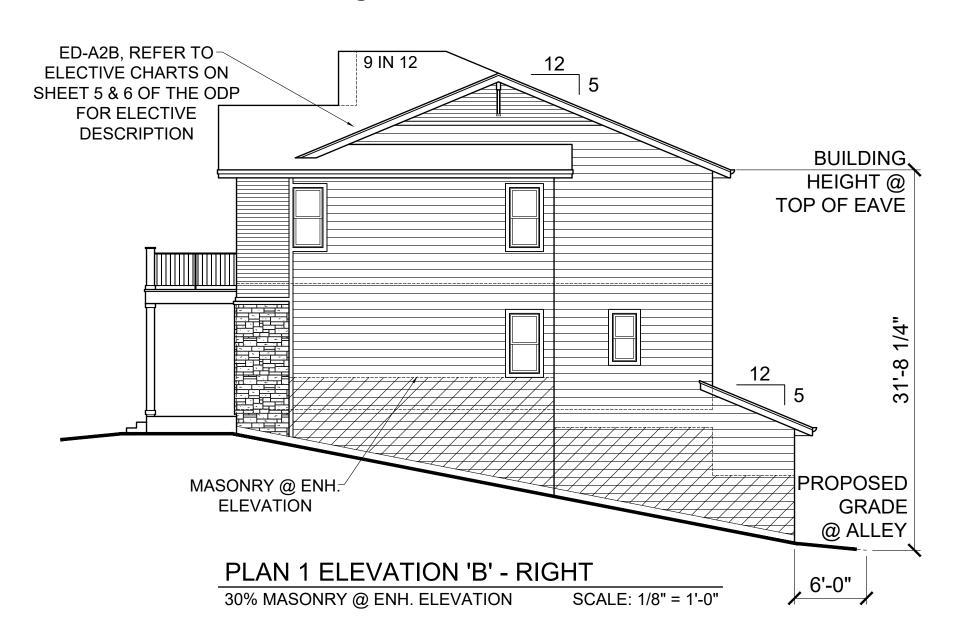
OFFICIAL DEVELOPMENT PLAN PREPARED: 01.26.2023	REVISIONS	SUB-02: 04.13.23	SUB-03: 06.07.23		
66	)	Ol	=	87	1
PLAN 1 ELEVATION 'A'					

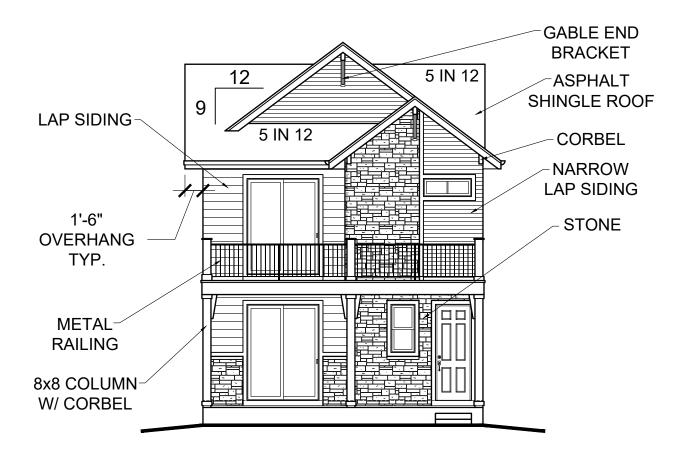
# UPLANDS - FILING NO. 2 - BLOCK 1 A PLANNED UNIT DEVELOPMENT

IN THE CITY OF WESTMINSTER COUNTY OF ADAMS, STATE OF COLORADO SHEET 67 OF 87

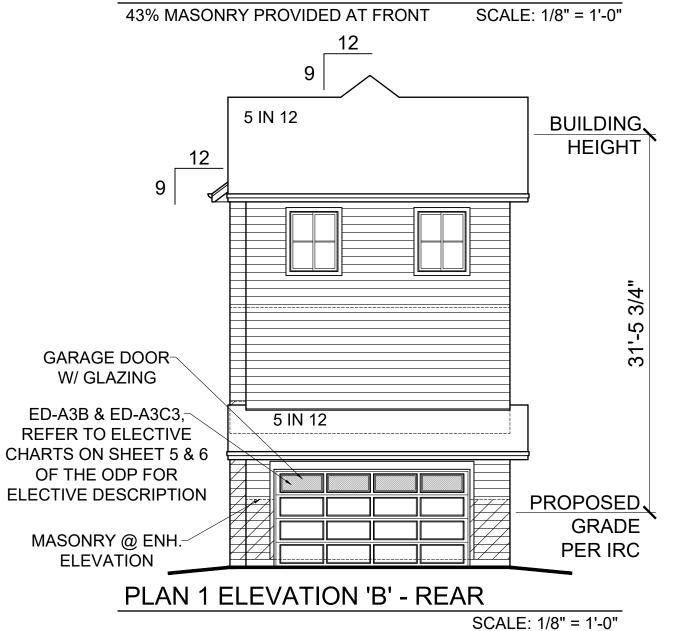








#### PLAN 1 ELEVATION 'B' - FRONT





# Godden|Sudik ARCHITECTS SEE WHAT COULD BE 303.455.4437 www.goddensudik.com 5975 S. Quebec Street Suite 250 Centennial, CO 80111 06.07.2023

S

DATE:

COLORADO

**WESTMINSTER**,

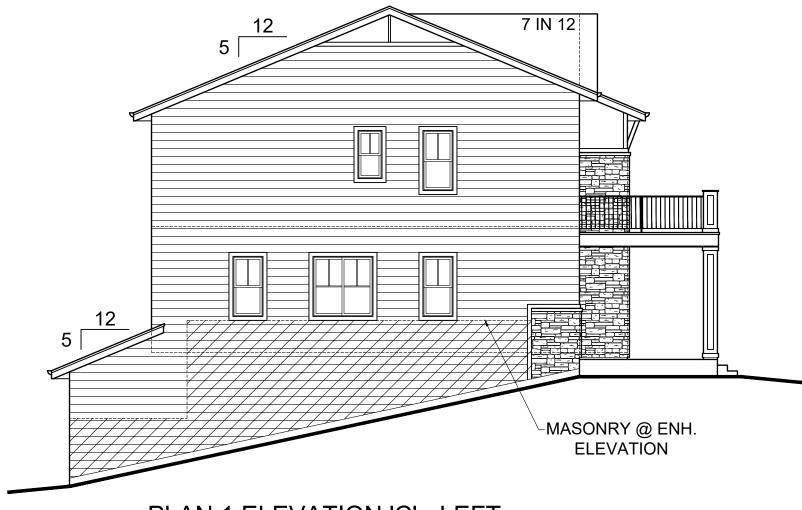
 $\overline{\phantom{a}}$ BLOCK 2  $\frac{\mathsf{O}}{\mathsf{Z}}$ FILING ANDS

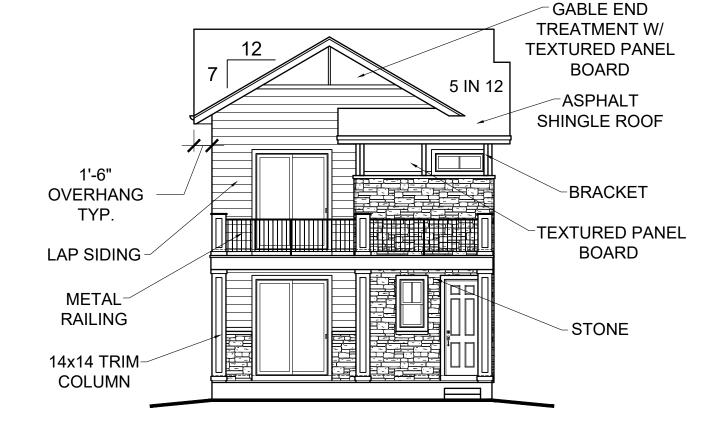
OFFICIAL DEVELOPMENT PLAN PREPARED: 01.26.2023 R E V I S I O N S SUB-02: 04.13.23 SUB-03: 06.07.23

67 OF 87 PLAN 1 ELEVATION 'B'

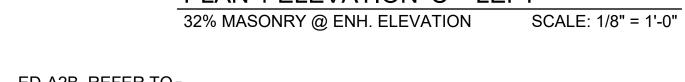
# UPLANDS - FILING NO. 2 - BLOCK 1 A PLANNED UNIT DEVELOPMENT

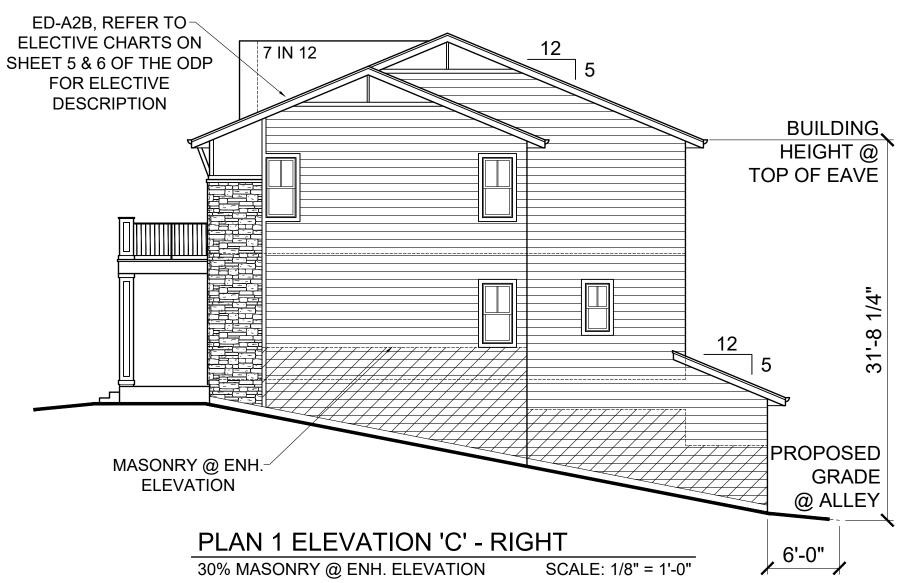
IN THE CITY OF WESTMINSTER COUNTY OF ADAMS, STATE OF COLORADO SHEET 68 OF 87



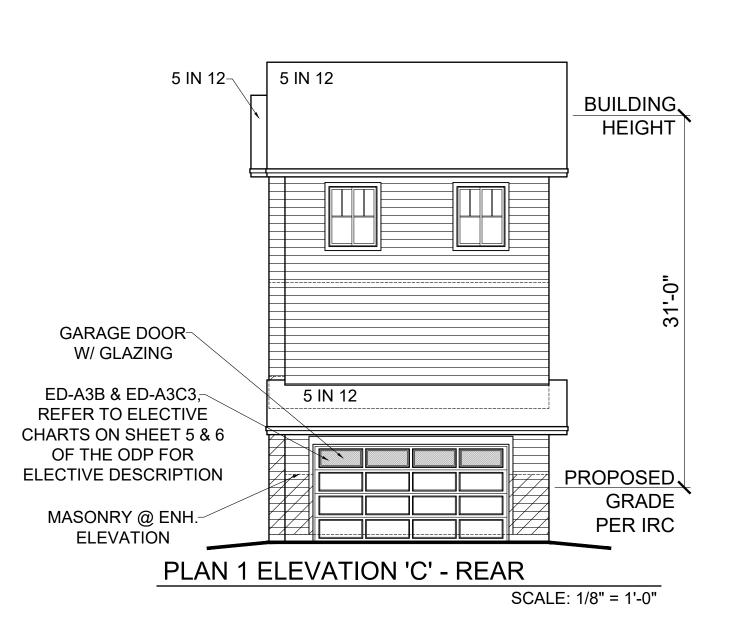


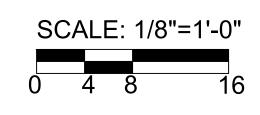
# PLAN 1 ELEVATION 'C' - LEFT





#### PLAN 1 ELEVATION 'C' - FRONT 45% MASONRY PROVIDED AT FRONT SCALE: 1/8" = 1'-0"





#### Godden|Sudik ARCHITECTS SEE WHAT COULD BE 303.455.4437 www.goddensudik.com 5975 S. Quebec Street Suite 250

Centennial, CO 80111

S 06.07.2023

DATE:

 $\overline{\phantom{a}}$ OCK AN BL 2 9 FILING D ANDS

COLORADO

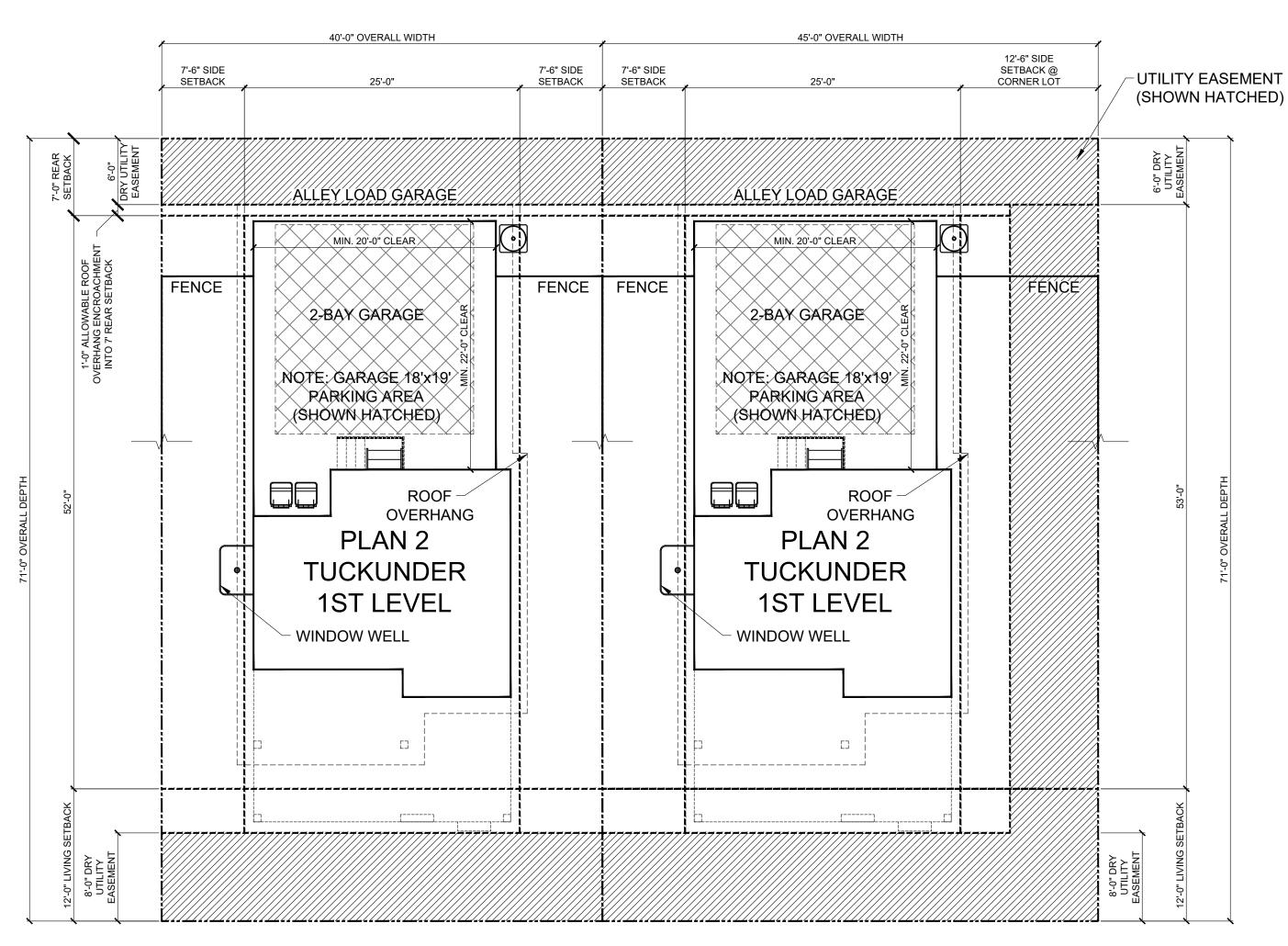
**WESTMINSTER**,

OFFICIAL DEVELOPMENT PLAN PREPARED: 01.26.2023 R E V I S I O N S SUB-02: 04.13.23 SUB-03: 06.07.23

68 OF 87 PLAN 1 ELEVATION 'C'

# UPLANDS - FILING NO. 2 - BLOCK 1 A PLANNED UNIT DEVELOPMENT

IN THE CITY OF WESTMINSTER COUNTY OF ADAMS, STATE OF COLORADO SHEET 69 OF 87



# SINGLE FAMILY TUCKUNDER LOT TYPICAL PLAN 2 - 1ST LEVEL

ELEVATION STYLE 'A' SHOWN, 'B' & 'C' SIMILAR

SCALE: 1/8" = 1'-0"

- ALL GROUND-LEVEL MECHANICAL & UTILITY EQUIPMENT & LINES SHALL BE SCREENED WITH YEAR-ROUND LANDSCAPING,
  OR WALLS THAT MATCH THE MATERIALS & COLOR OF THE BUILDINGS
- TRASH & RECYCLING BINS MUST BE STORED IN THE GARAGE OR WITHIN AN ENCLOSED REAR OR SIDE YARD. NO ACCESSORY STRUCTURES WILL BE ALLOWED ON THE PRIVATE LOTS AND THAT ALL ACCESSORY STRUCTURES IN THE COMMON AREA MUST BE REVIEWED AND PROVIDED VIA AN ODP AMENDMENT
- 4. ALL SFD & SFA HOMES MUST HAVE A LEVEL 2 EV CAR CHARGING IN THE GARAGE, AND SFD HOMES WILL BE DESIGNED AS

SCALE: 1/8"=1'-0"

6 Godden|Sudik ARCHITECTS SEE WHAT COULD BE 303.455.4437 www.goddensudik.com 5975 S. Quebec Street Suite 250 Centennial, CO 80111

06.07.2023

DATE:

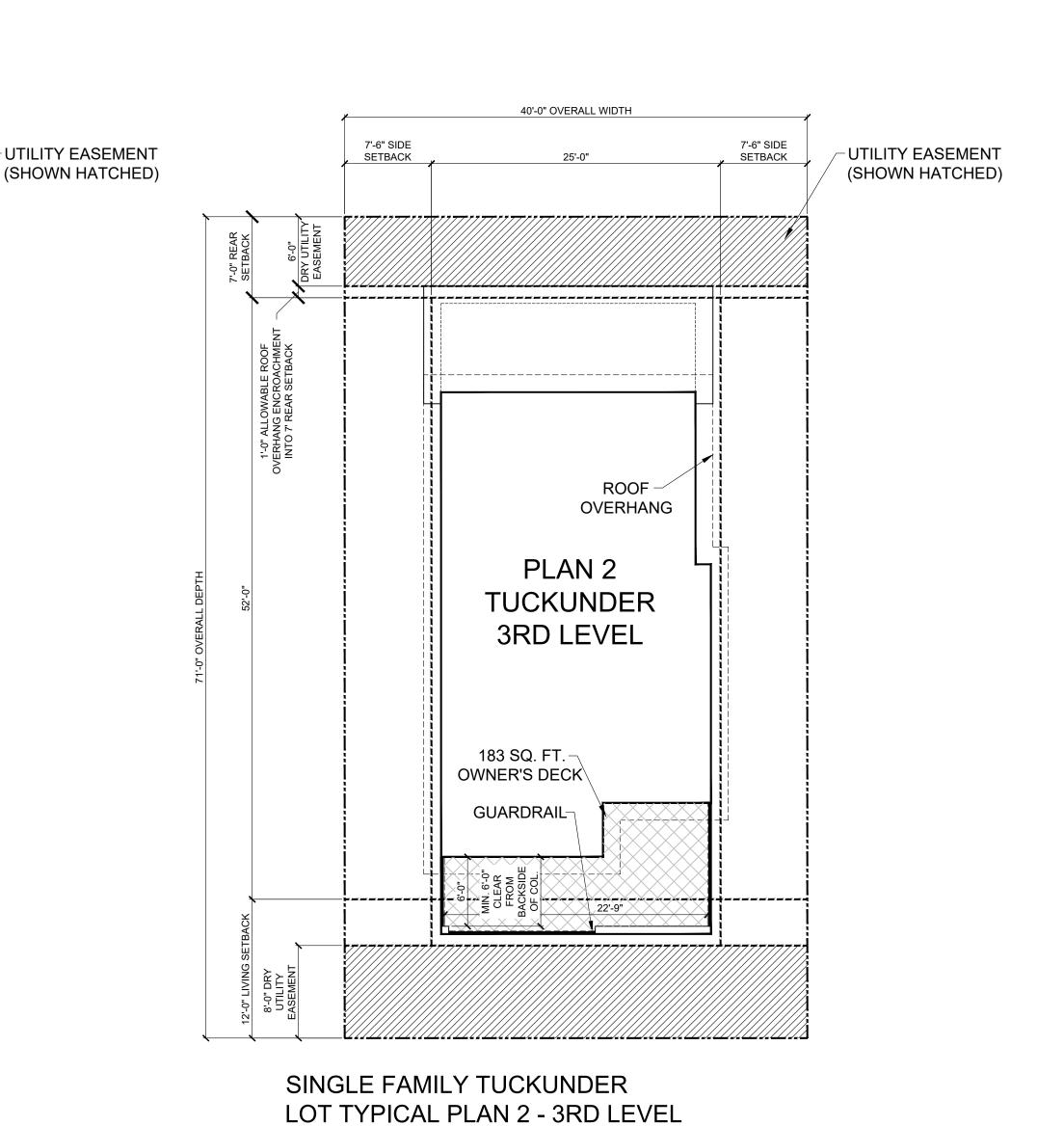
 $\overline{\phantom{a}}$ OCK BL COLORADO 2 FILING ANDS

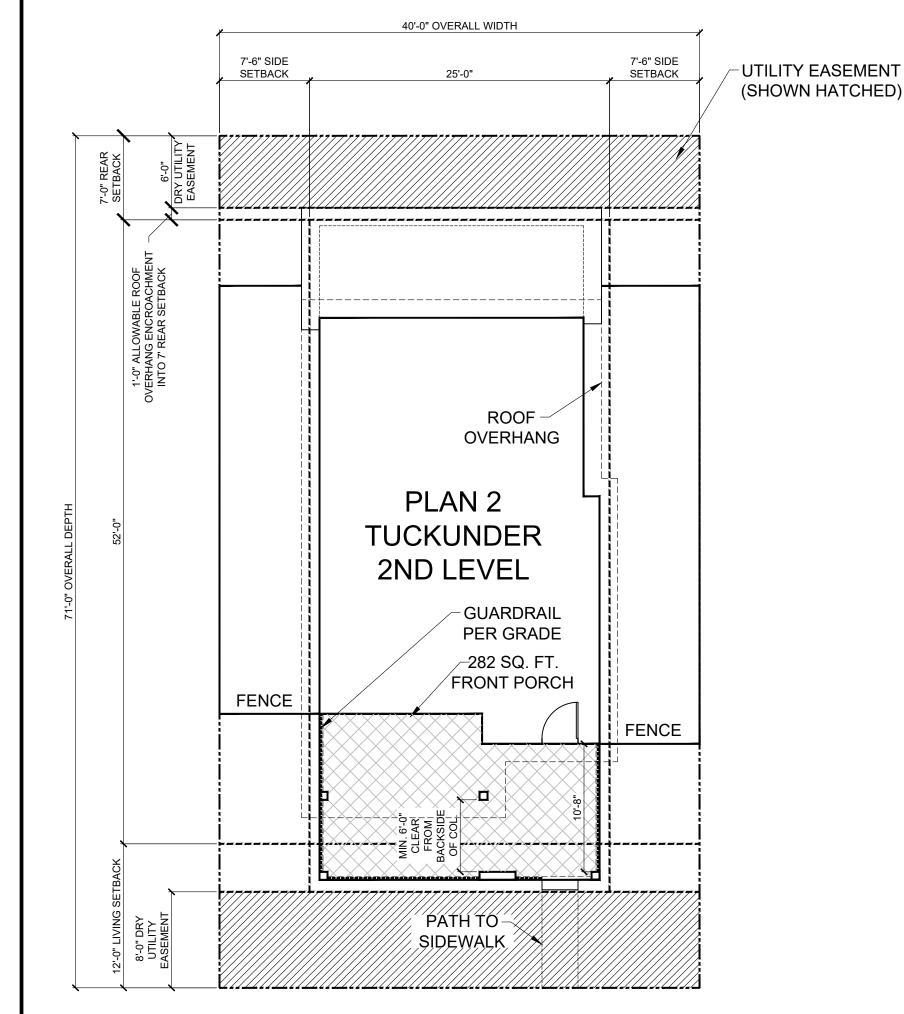
OFFICIAL DEVELOPMENT PREPARED: 01.26.2023 R E V I S I O N S SUB-02: 04.13.23 SUB-03: 06.07.23 OF 87

PLAN 2 LOT TYPICALS

# UPLANDS - FILING NO. 2 - BLOCK 1 A PLANNED UNIT DEVELOPMENT

IN THE CITY OF WESTMINSTER COUNTY OF ADAMS, STATE OF COLORADO SHEET 70 OF 87





SINGLE FAMILY TUCKUNDER LOT TYPICAL PLAN 2 - 2ND LEVEL

1,956 TOTAL SQ. FT. SCALE: 1/8" = 1'-0"

OUTDOOR LIVING: 465 TOTAL SQ. FT. FRONT PORCH: 282 SQ. FT. OWNER'S DECK: 183 SQ. FT.

SCALE: 1/8"=1'-0"

SCALE: 1/8" = 1'-0"

Godden|Sudik ARCHITECTS SEE WHAT COULD BE 303.455.4437 www.goddensudik.com

5975 S. Quebec Street Suite 250 Centennial, CO 80111

06.07.2023

DATE:

BLOCK 2 9 FILING

 $\overline{\phantom{a}}$ 

OFFICIAL DEVELOPMENT PLAN PREPARED: 01.26.2023 R E V I S I O N S SUB-02: 04.13.23 SUB-03: 06.07.23

ANDS

70 OF 87

PLAN 2 LOT TYPICALS

Godden|Sudik
ARCHITECTS
SEE WHAT COULD BE

303.455.4437

www.goddensudik.com

5975 S. Quebec Street Suite 250 Centennial, CO 80111

06.07.2023

DATE:

COLORADO

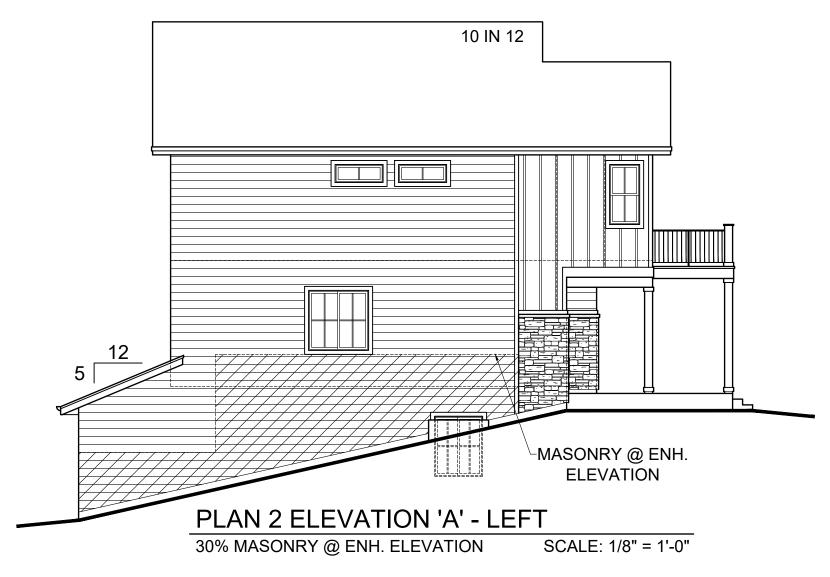
WESTMINSTER,

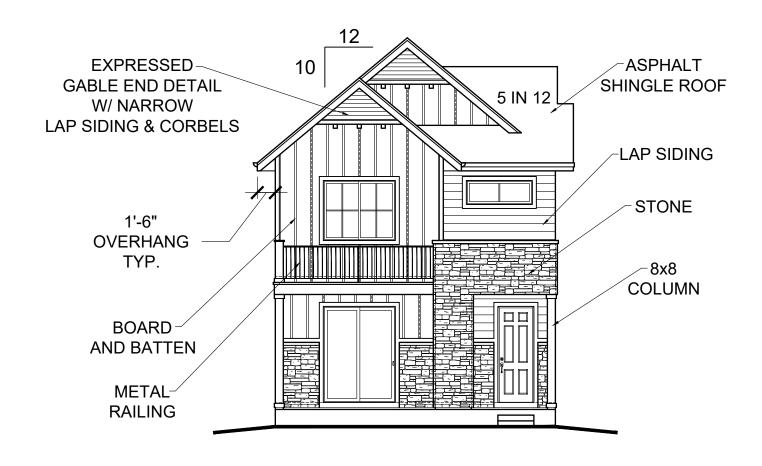
S

OFFICIAL DEVELOPMENT PLAN

# UPLANDS - FILING NO. 2 - BLOCK 1 A PLANNED UNIT DEVELOPMENT

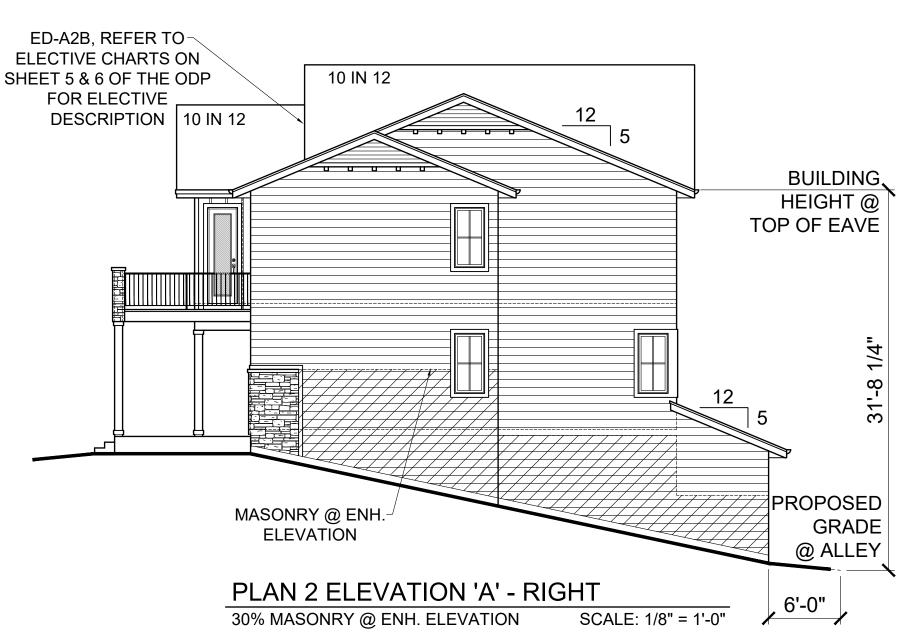
IN THE CITY OF WESTMINSTER
COUNTY OF ADAMS, STATE OF COLORADO
SHEET 71 OF 87

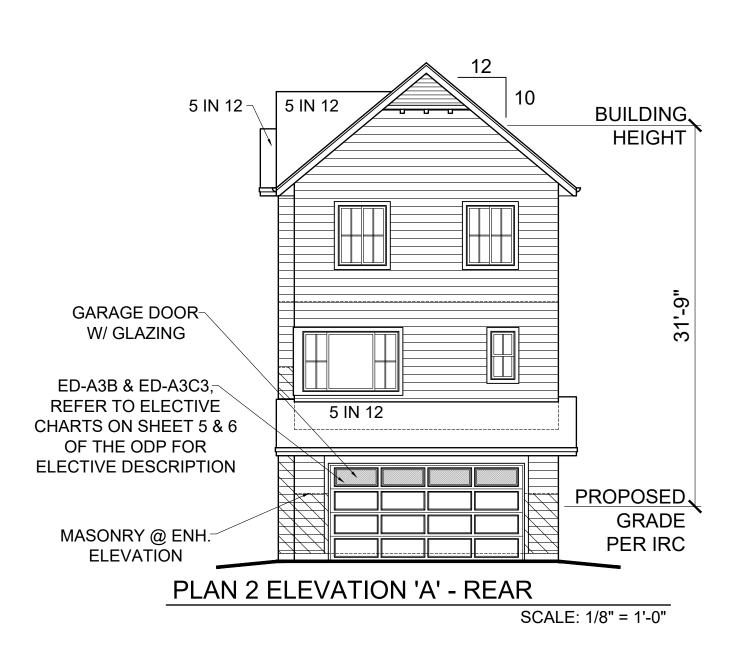




### PLAN 2 ELEVATION 'A' - FRONT

30% MASONRY PROVIDED AT FRONT SCALE: 1/8" = 1'-0"







# LANDS FILING NO. 2 BLOCK 1 OFFICIAL DEVELOPMENT PLAN

OFFICIAL DEVELOPMENT PLAN PREPARED: 01.26.2023

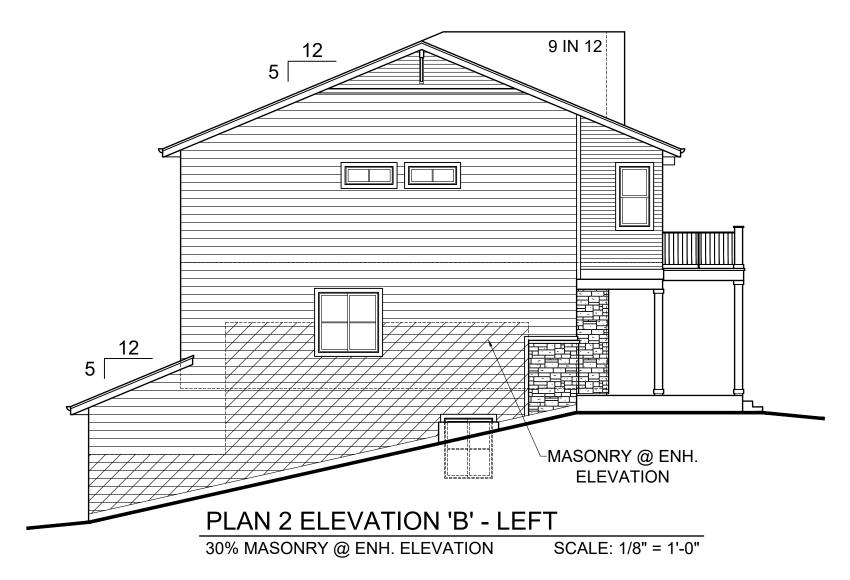
R E V I S I O N S SUB-02: 04.13.23 SUB-03: 06.07.23

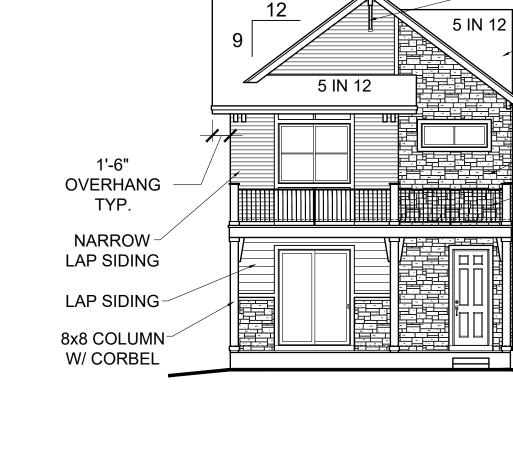
PLAN 2 ELEVATION 'A'

OF 87

# UPLANDS - FILING NO. 2 - BLOCK 1 A PLANNED UNIT DEVELOPMENT

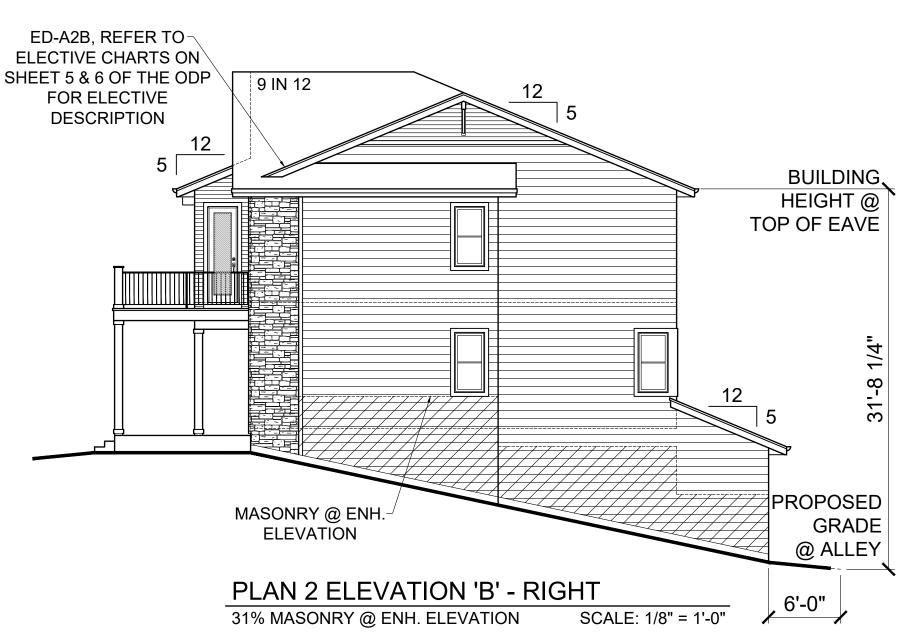
IN THE CITY OF WESTMINSTER COUNTY OF ADAMS, STATE OF COLORADO SHEET 72 OF 87

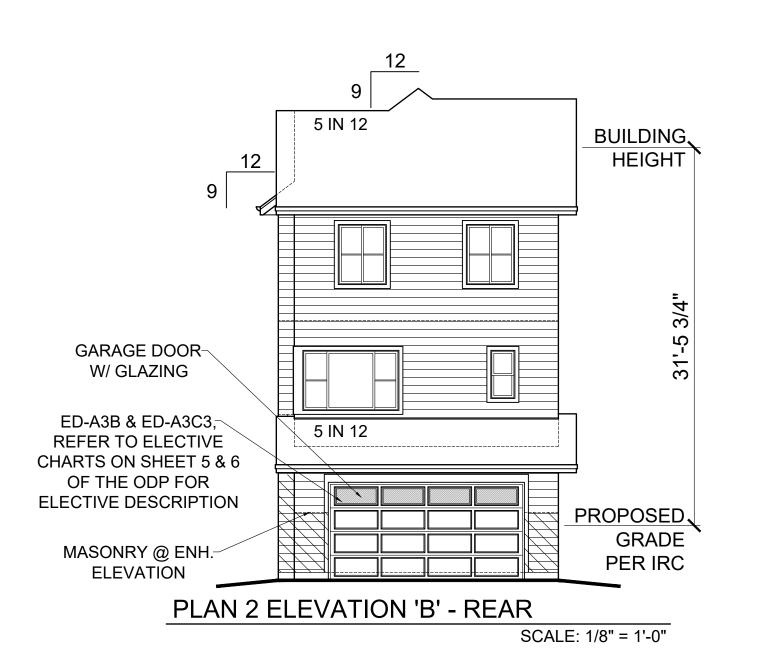


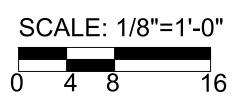


### PLAN 2 ELEVATION 'B' - FRONT

50% MASONRY PROVIDED AT FRONT SCALE: 1/8" = 1'-0"







 $\overline{\phantom{a}}$ BLOCK 2 9 FILING ANDS

Godden|Sudik ARCHITECTS SEE WHAT COULD BE 303.455.4437 www.goddensudik.com 5975 S. Quebec Street Suite 250

Centennial, CO 80111

S

**GABLE END BRACKET** 

-ASPHALT SHINGLE ROOF

CORBEL

STONE

METAL

**RAILING** 

06.07.2023 DATE:

COLORADO **WESTMINSTER**, UPL

OFFICIAL DEVELOPMENT PLAN PREPARED: 01.26.2023 R E V I S I O N S SUB-02: 04.13.23 SUB-03: 06.07.23 OF 87

PLAN 2 ELEVATION 'B'

6

Godden|Sudik
ARCHITECTS
SEE WHAT COULD BE

303.455.4437

www.goddensudik.com

5975 S. Quebec Street Suite 250 Centennial, CO 80111

06.07.2023

DATE:

COLORADO

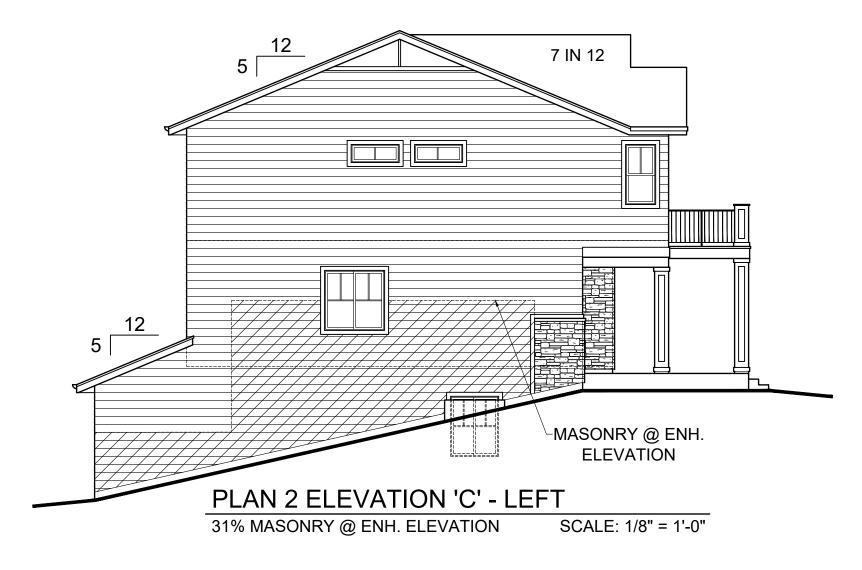
WESTMINSTER,

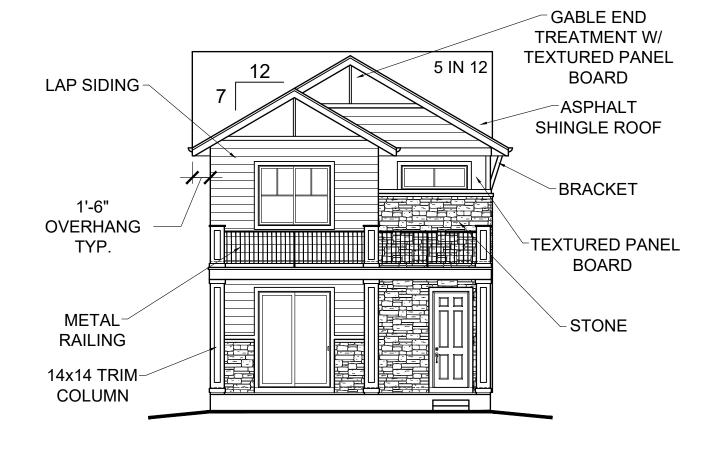
S

OFFICIAL DEVELOPMENT PLAN

# UPLANDS - FILING NO. 2 - BLOCK 1 A PLANNED UNIT DEVELOPMENT

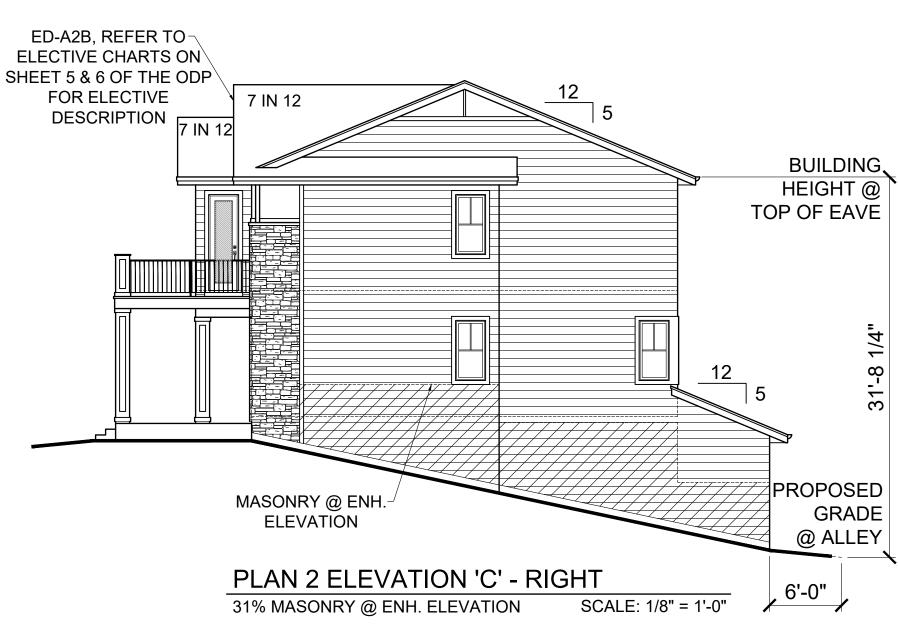
IN THE CITY OF WESTMINSTER
COUNTY OF ADAMS, STATE OF COLORADO
SHEET 73 OF 87

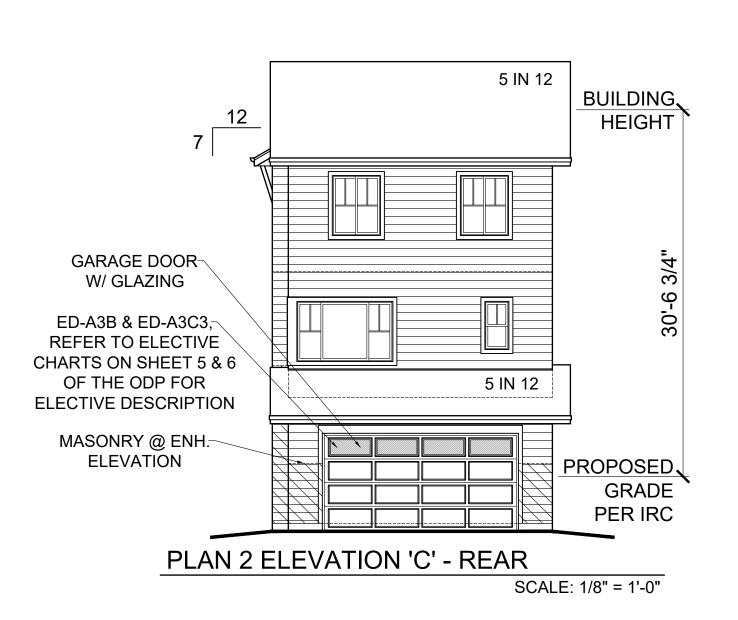


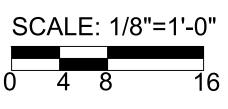


#### PLAN 2 ELEVATION 'C' - FRONT

37% MASONRY PROVIDED AT FRONT SCALE: 1/8" = 1'-0"







# UPLANDS FILING NO. 2 BLOCK 1 OFFICIAL DEVELOPMENT PLAN

OFFICIAL DEVELOPMENT PLAN PREPARED: 01.26.2023

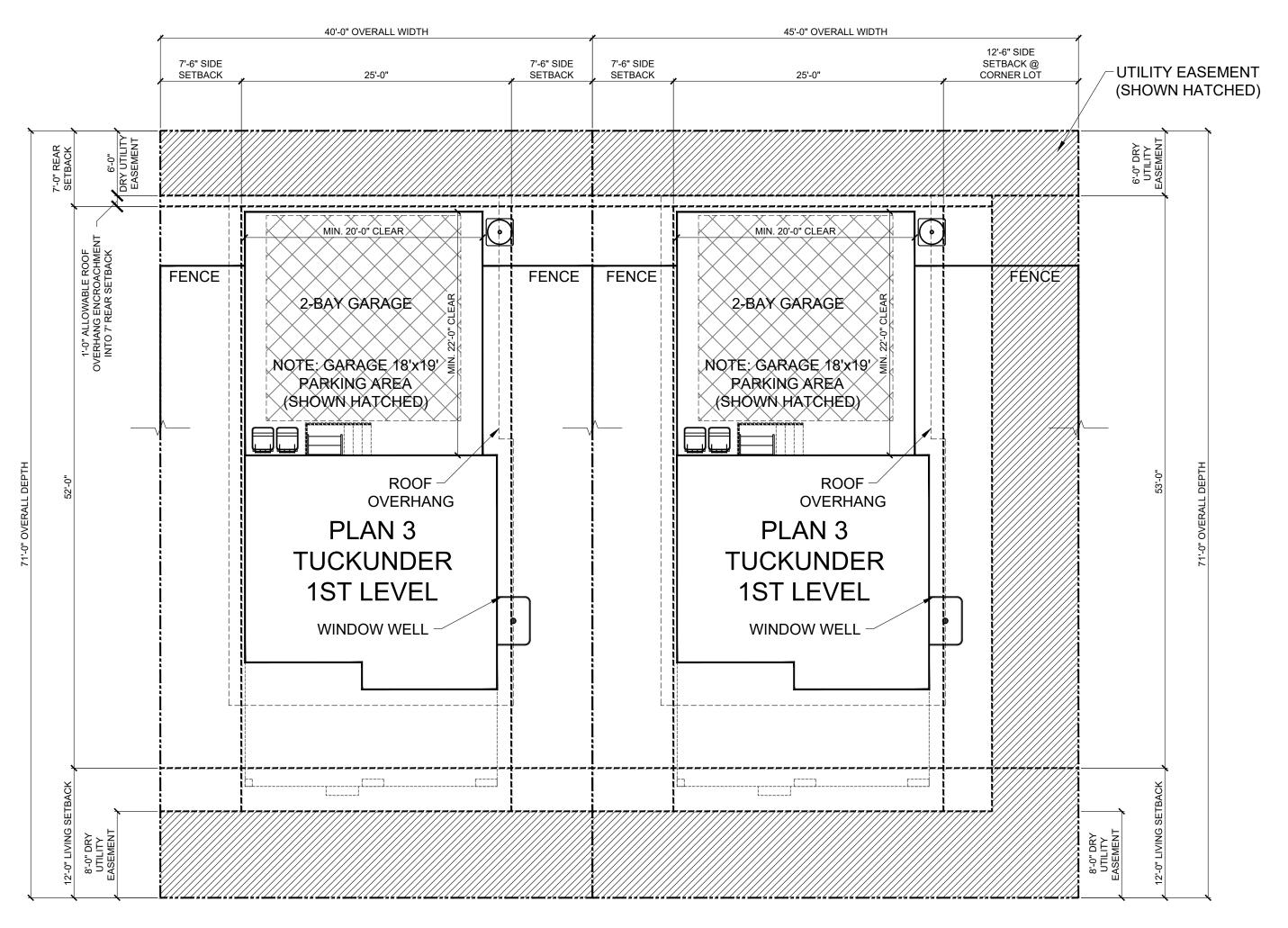
R E V I S I O N S SUB-02: 04.13.23 SUB-03: 06.07.23

PLAN 2 ELEVATION 'C'

OF 87

# UPLANDS - FILING NO. 2 - BLOCK 1 A PLANNED UNIT DEVELOPMENT

IN THE CITY OF WESTMINSTER COUNTY OF ADAMS, STATE OF COLORADO SHEET 74 OF 87



# SINGLE FAMILY TUCKUNDER LOT TYPICAL PLAN 3 - 1ST LEVEL

ELEVATION STYLE 'A' SHOWN, 'B' & 'C' SIMILAR

SCALE: 1/8" = 1'-0"

- ALL GROUND-LEVEL MECHANICAL & UTILITY EQUIPMENT & LINES SHALL BE SCREENED WITH YEAR-ROUND LANDSCAPING,
   OR WALLS THAT MATCH THE MATERIALS & COLOR OF THE BUILDINGS
- TRASH & RECYCLING BINS MUST BE STORED IN THE GARAGE OR WITHIN AN ENCLOSED REAR OR SIDE YARD.
- NO ACCESSORY STRUCTURES WILL BE ALLOWED ON THE PRIVATE LOTS AND THAT ALL ACCESSORY STRUCTURES IN THE COMMON AREA MUST BE REVIEWED AND PROVIDED VIA AN ODP AMENDMENT
- ALL SFD & SFA HOMES MUST HAVE A LEVEL 2 EV CAR CHARGING IN THE GARAGE, AND SFD HOMES WILL BE DESIGNED AS

SCALE: 1/8"=1'-0"

#### Godden|Sudik ARCHITECTS SEE WHAT COULD BE 303.455.4437 www.goddensudik.com 5975 S. Quebec Street Suite 250 Centennial, CO 80111

6

06.07.2023

DATE:

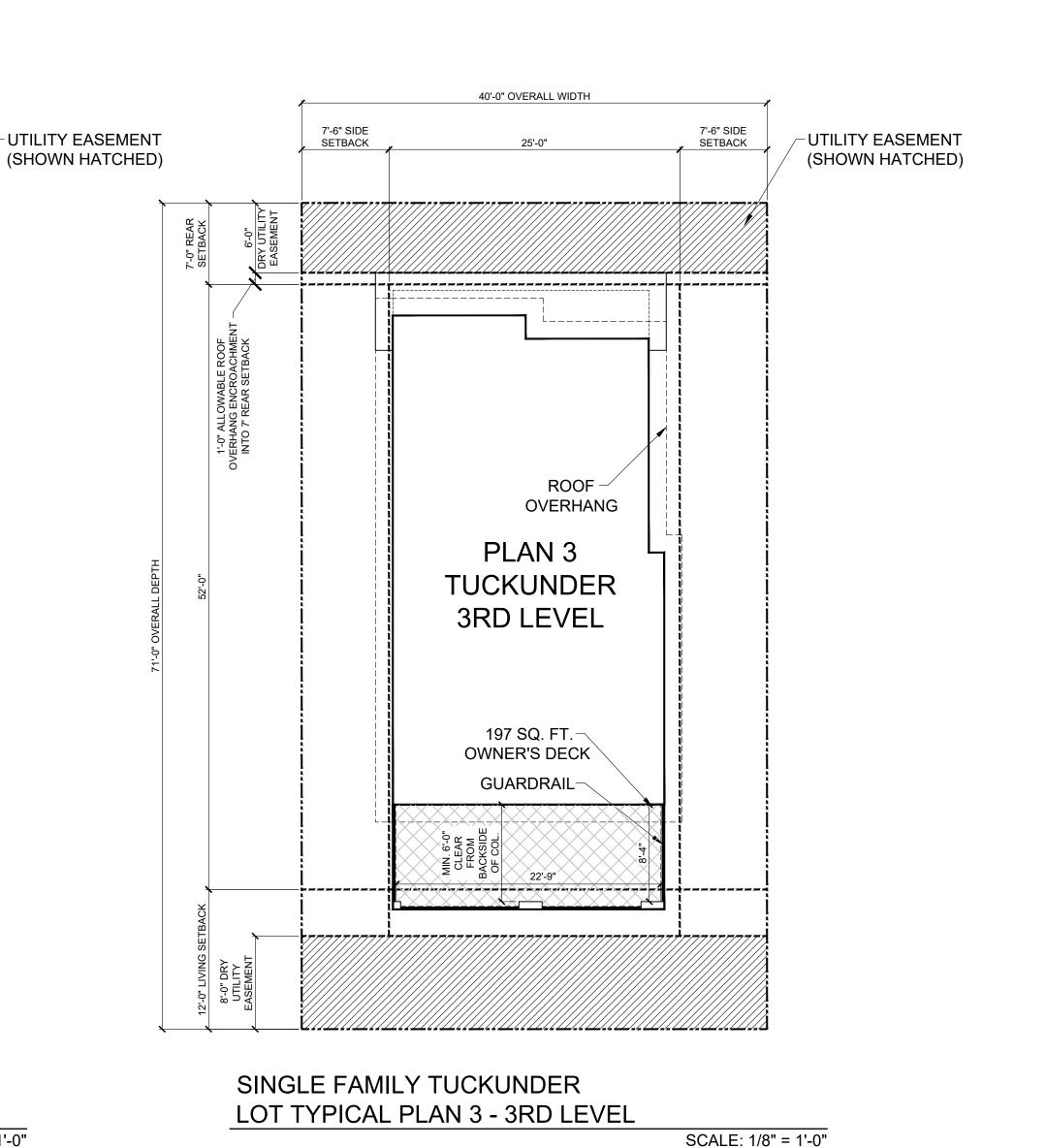
7 BLOCK 2 9 FILING ANDS

OFFICIAL DEVELOPMENT PREPARED: 01.26.2023 REVISION 8 2: 04.13.23 3: 06.07.23

OF 87 PLAN 3 LOT TYPICALS

# UPLANDS - FILING NO. 2 - BLOCK 1 A PLANNED UNIT DEVELOPMENT

IN THE CITY OF WESTMINSTER COUNTY OF ADAMS, STATE OF COLORADO SHEET 75 OF 87



ROOF -**OVERHANG** PLAN 3 **TUCKUNDER** 2ND LEVEL **GUARDRAIL** PER GRADE 223 SQ. FT. -FENCE FRONT PORCH FENCE 8'-0" DRY UTILITY ASEMENT PATH TO SIDEWALK

40'-0" OVERALL WIDTH

25'-0"

7'-6" SIDE

SETBACK

7'-6" SIDE SETBACK

SINGLE FAMILY TUCKUNDER LOT TYPICAL PLAN 3 - 2ND LEVEL

2,173 TOTAL SQ. FT. SCALE: 1/8" = 1'-0"

OUTDOOR LIVING: 420 TOTAL SQ. FT. FRONT PORCH: 223 SQ. FT. OWNER'S DECK: 197 SQ. FT.

SCALE: 1/8"=1'-0"

Godden|Sudik ARCHITECTS SEE WHAT COULD BE 303.455.4437 www.goddensudik.com

5975 S. Quebec Street Suite 250 Centennial, CO 80111

06.07.2023

DATE:

7

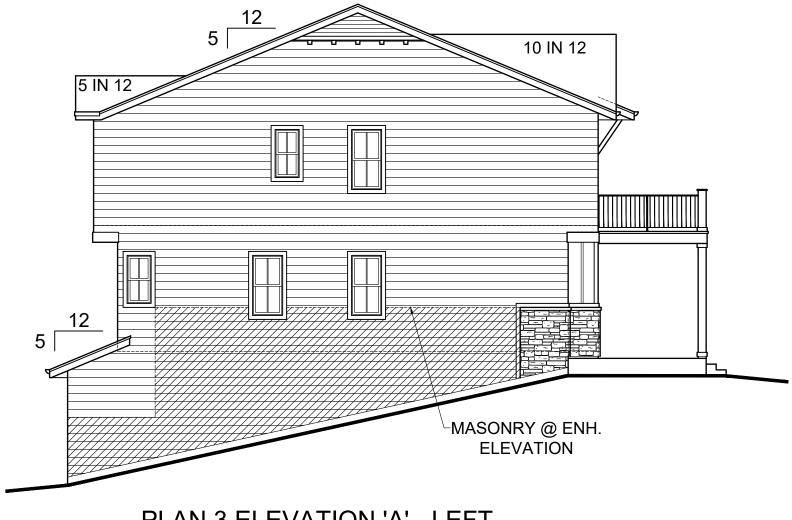
BLOCK 2 9 FILING ANDS

OFFICIAL DEVELOPMENT PLAN PREPARED: 01.26.2023 R E V I S I O N S SUB-02: 04.13.23 SUB-03: 06.07.23

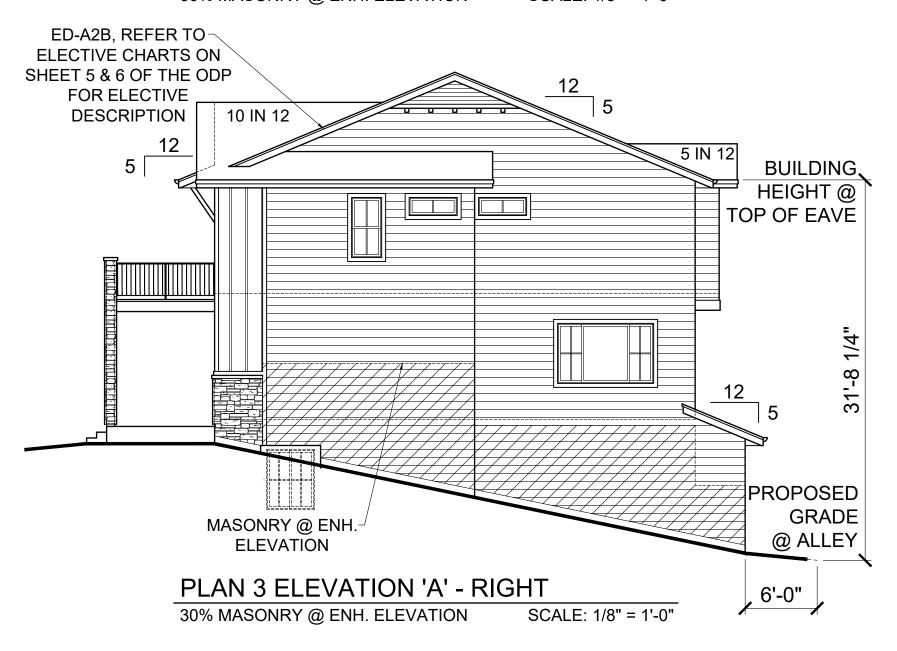
75 OF 87 PLAN 3 LOT TYPICALS

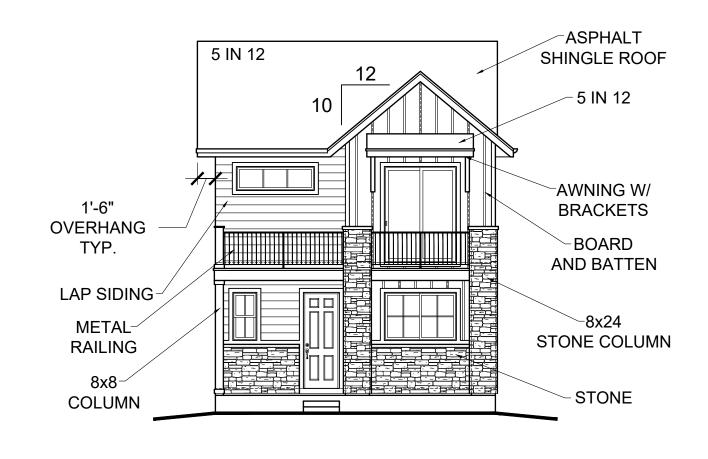
# UPLANDS - FILING NO. 2 - BLOCK 1 A PLANNED UNIT DEVELOPMENT

IN THE CITY OF WESTMINSTER
COUNTY OF ADAMS, STATE OF COLORADO
SHEET 76 OF 87



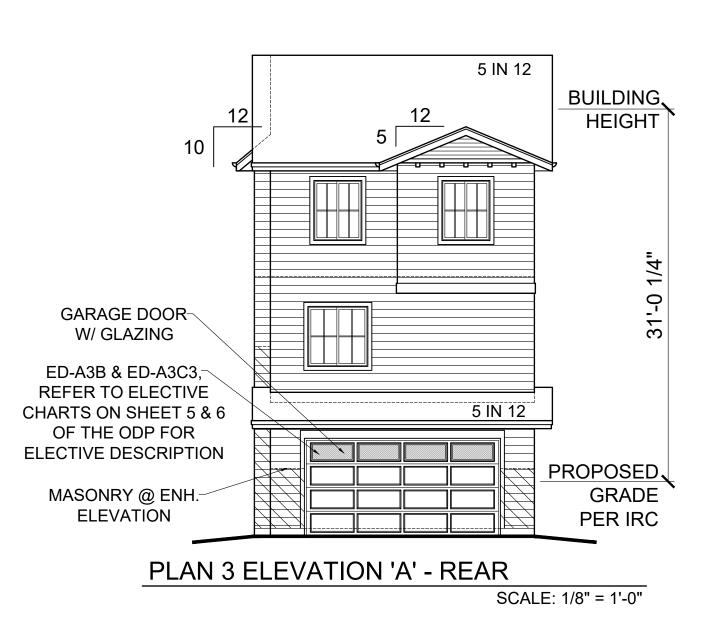


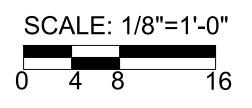




## PLAN 3 ELEVATION 'A' - FRONT

34% MASONRY PROVIDED AT FRONT SCALE: 1/8" = 1'-0"





# Godden|Sudik ARCHITECTS SEE WHAT COULD BE 303.455.4437 www.goddensudik.com 5975 S. Quebec Street Suite 250 Centennial, CO 80111

UPLANDS

 $\overline{\phantom{a}}$ 

DATE:

06.07.2023

UPLANDS FILING NO. 2 BLOCK

OFFICIAL DEVELOPMENT PLAN

OFFICIAL DEVELOPMENT PLAN
PREPARED: 01.26.2023

R E V I S I O N S

SUB-02: 04.13.23

SUB-03: 06.07.23

76 OF 87 PLAN 3 ELEVATION 'A'

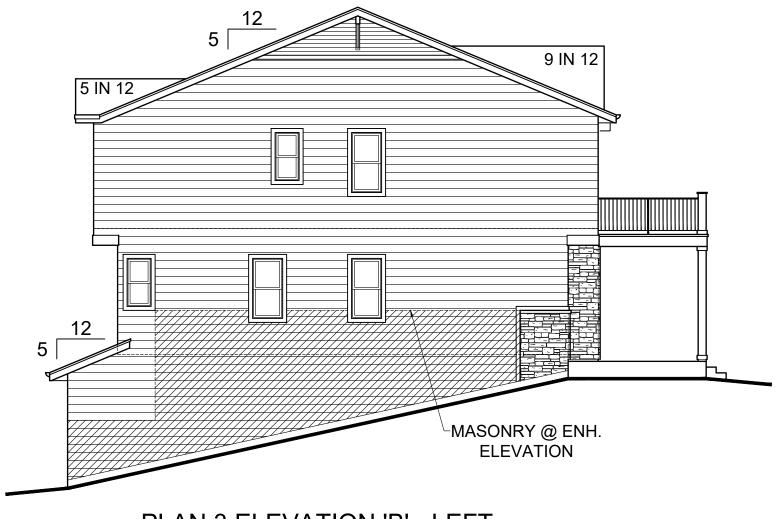
# UPLANDS - FILING NO. 2 - BLOCK 1 A PLANNED UNIT DEVELOPMENT

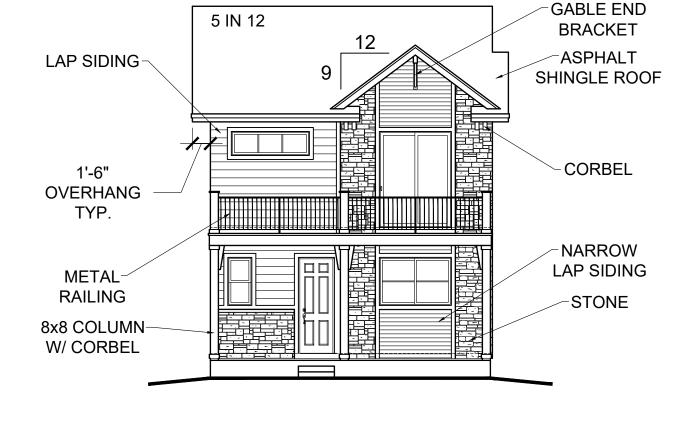
IN THE CITY OF WESTMINSTER COUNTY OF ADAMS, STATE OF COLORADO SHEET 77 OF 87

@ ALLEY

6'-0"

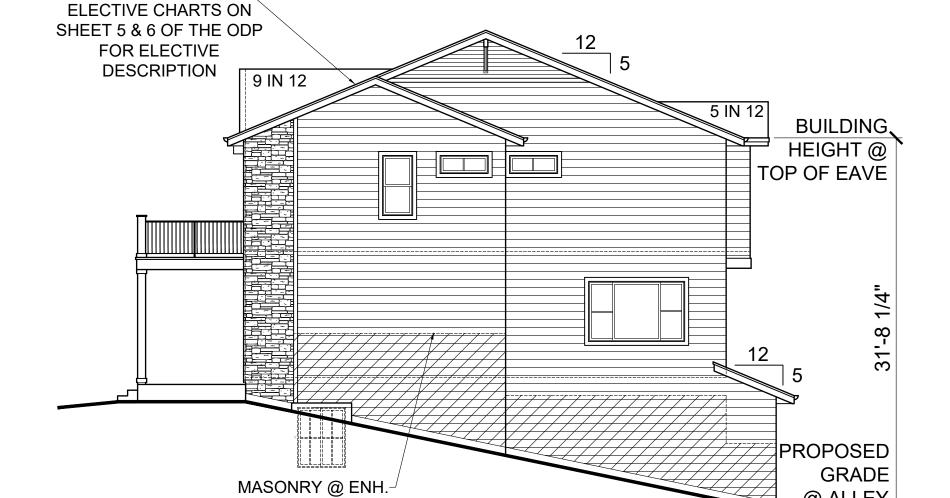
SCALE: 1/8" = 1'-0"





#### PLAN 3 ELEVATION 'B' - LEFT 30% MASONRY @ ENH. ELEVATION SCALE: 1/8" = 1'-0"

ED-A2B, REFER TO

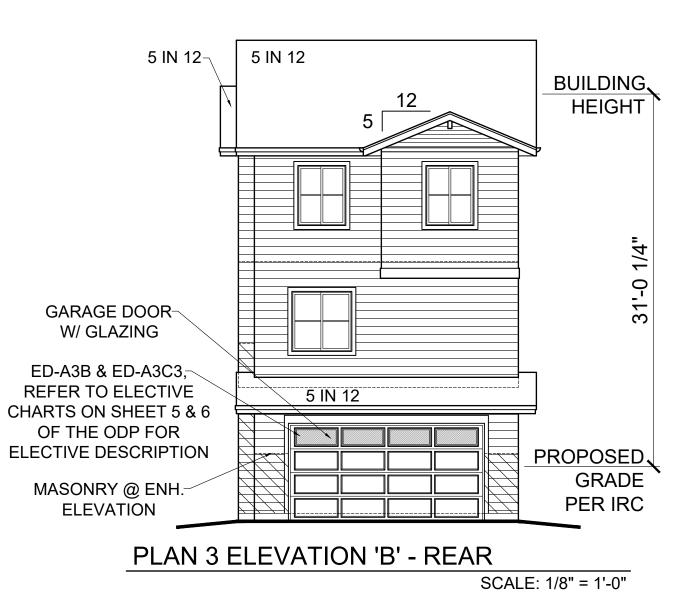


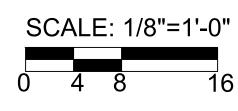
**ELEVATION** 

PLAN 3 ELEVATION 'B' - RIGHT

31% MASONRY @ ENH. ELEVATION

#### PLAN 3 ELEVATION 'B' - FRONT 42% MASONRY PROVIDED AT FRONT SCALE: 1/8" = 1'-0"





# $\overline{\phantom{a}}$ BLOCK 2 9 FILING ANDS

Godden|Sudik ARCHITECTS SEE WHAT COULD BE 303.455.4437 www.goddensudik.com 5975 S. Quebec Street Suite 250 Centennial, CO 80111 S

06.07.2023

DATE:

OFFICIAL DEVELOPMENT PLAN PREPARED: 01.26.2023 R E V I S I O N S SUB-02: 04.13.23 SUB-03: 06.07.23 OF 87

PLAN 3 ELEVATION 'B'

Godden|Sudik
ARCHITECTS
SEE WHAT COULD BE

303.455.4437

www.goddensudik.com

5975 S. Quebec Street Suite 250 Centennial, CO 80111

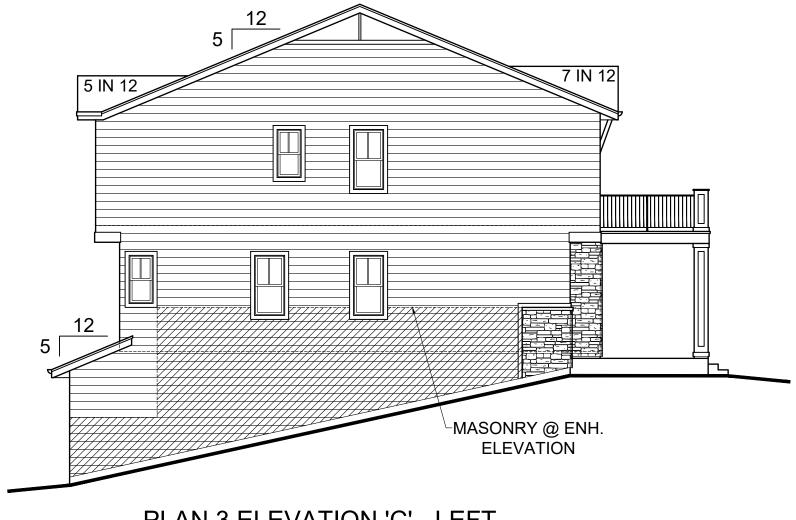
06.07.2023

DATE:

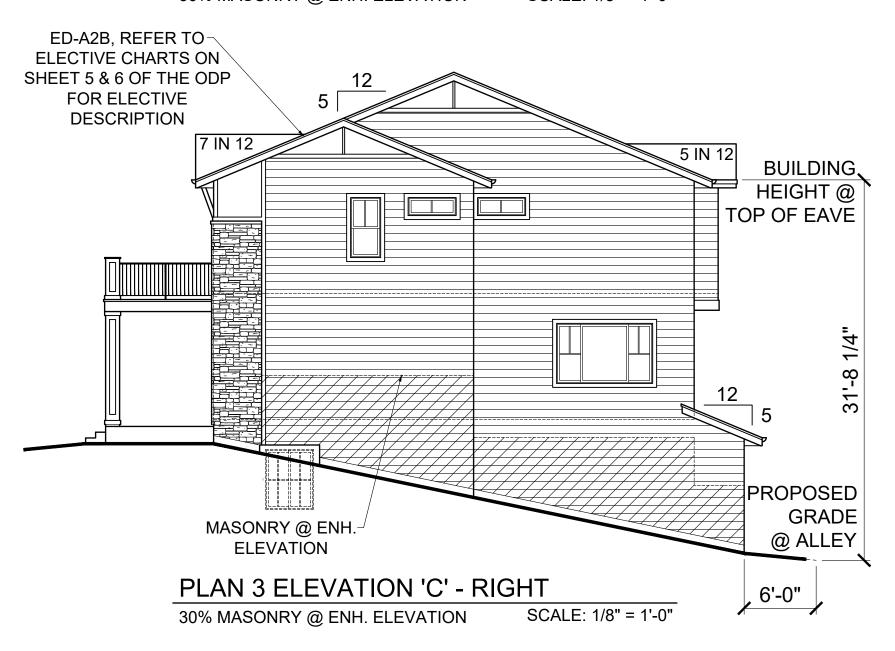
OFFICIAL DEVELOPMENT PLAN

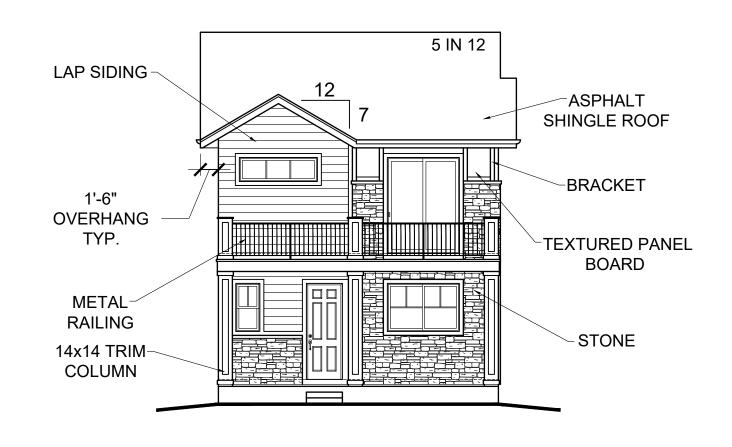
# UPLANDS - FILING NO. 2 - BLOCK 1 A PLANNED UNIT DEVELOPMENT

IN THE CITY OF WESTMINSTER
COUNTY OF ADAMS, STATE OF COLORADO
SHEET 78 OF 87



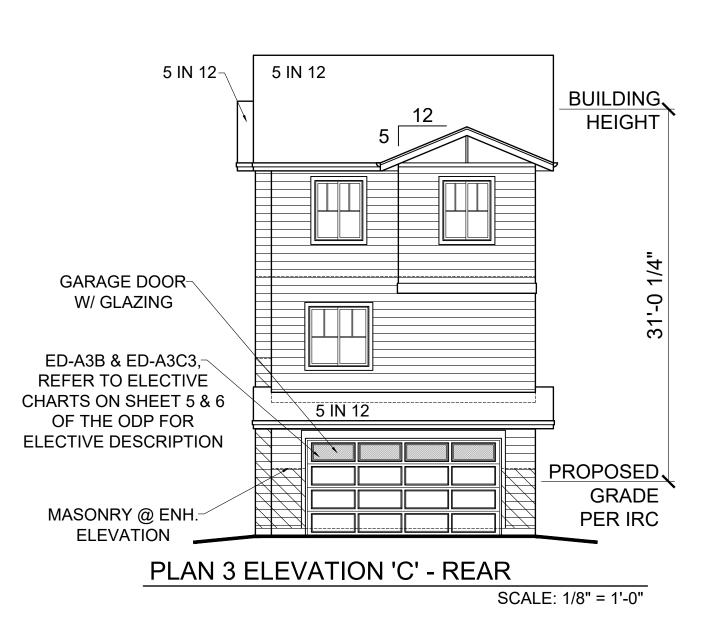
# PLAN 3 ELEVATION 'C' - LEFT 30% MASONRY @ ENH. ELEVATION SCALE: 1/8" = 1'-0"





### PLAN 3 ELEVATION 'C' - FRONT

48% MASONRY PROVIDED AT FRONT SCALE: 1/8" = 1'-0"



SCALE: 1/8"=1'-0" 0 4 8 16

# 1 WUPLANDS

# UPLANDS FILING NO. 2 BLOCK OFFICIAL DEVELOPMENT PLAN

OFFICIAL DEVELOPMENT PLAN
PREPARED: 01.26.2023

R E V I S I O N S

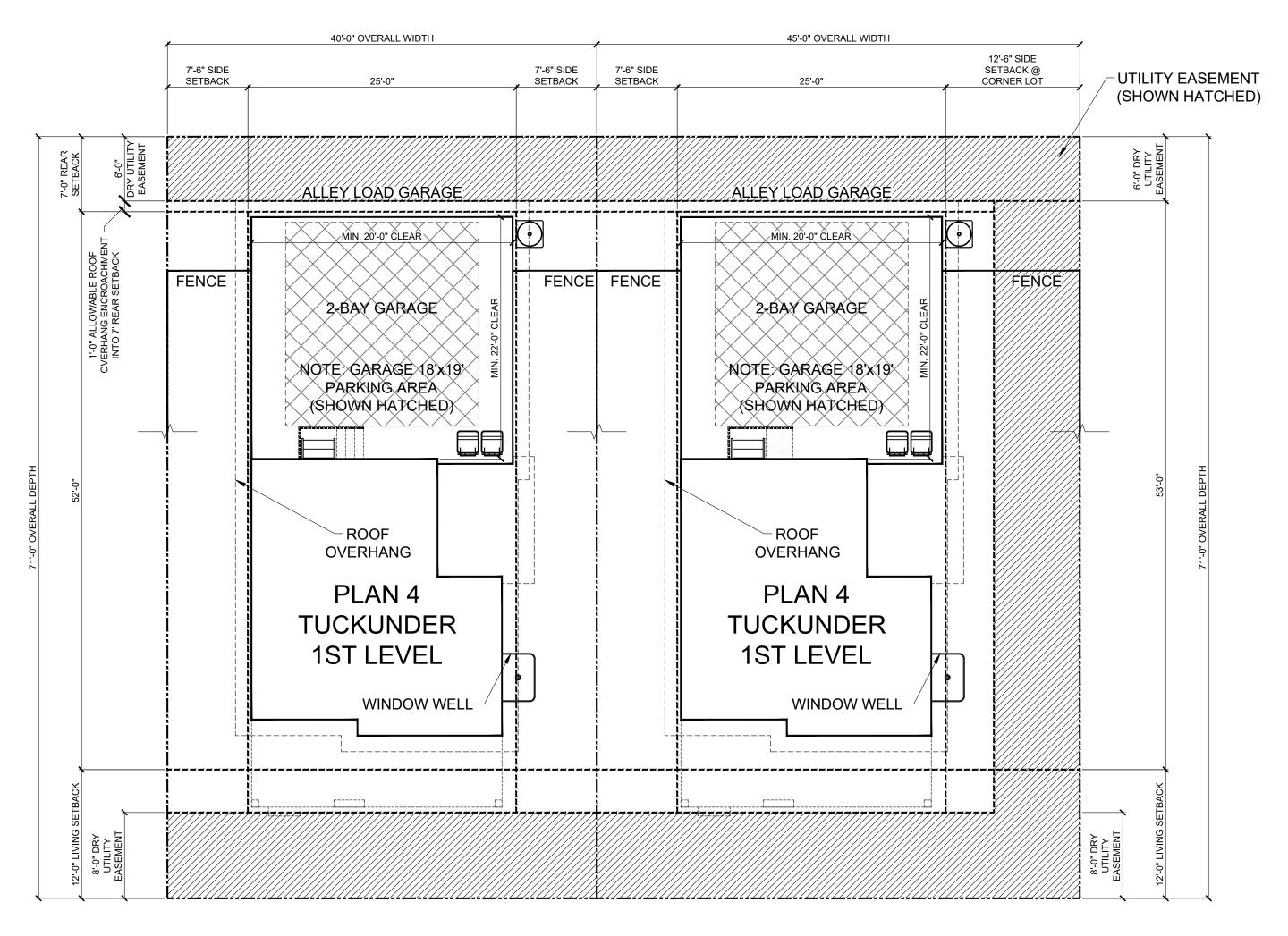
SUB-02: 04.13.23

SUB-03: 06.07.23

78 OF 87 PLAN 3 ELEVATION 'C'

# UPLANDS - FILING NO. 2 - BLOCK 1 A PLANNED UNIT DEVELOPMENT

IN THE CITY OF WESTMINSTER COUNTY OF ADAMS, STATE OF COLORADO SHEET 79 OF 87



# SINGLE FAMILY TUCKUNDER LOT TYPICAL PLAN 4 - 1ST LEVEL

ELEVATION STYLE 'A' SHOWN, 'B' & 'C' SIMILAR

SCALE: 1/8" = 1'-0"

- ALL GROUND-LEVEL MECHANICAL & UTILITY EQUIPMENT & LINES SHALL BE SCREENED WITH YEAR-ROUND LANDSCAPING,
  OR WALLS THAT MATCH THE MATERIALS & COLOR OF THE BUILDINGS
   TRASH & RECYCLING BINS MUST BE STORED IN THE GARAGE OR WITHIN AN ENCLOSED REAR OR SIDE YARD.
   NO ACCESSORY STRUCTURES WILL BE ALLOWED ON THE PRIVATE LOTS AND THAT ALL ACCESSORY STRUCTURES IN THE
  COMMON AREA MUST BE REVIEWED AND PROVIDED VIA AN ODP AMENDMENT
- 4. ALL SFD & SFA HOMES MUST HAVE A LEVEL 2 EV CAR CHARGING IN THE GARAGE, AND SFD HOMES WILL BE DESIGNED AS

SCALE: 1/8"=1'-0"

6 Godden|Sudik ARCHITECTS SEE WHAT COULD BE 303.455.4437 www.goddensudik.com 5975 S. Quebec Street Suite 250 Centennial, CO 80111

06.07.2023

DATE:

BLOCK 2 9 FILING ANDS

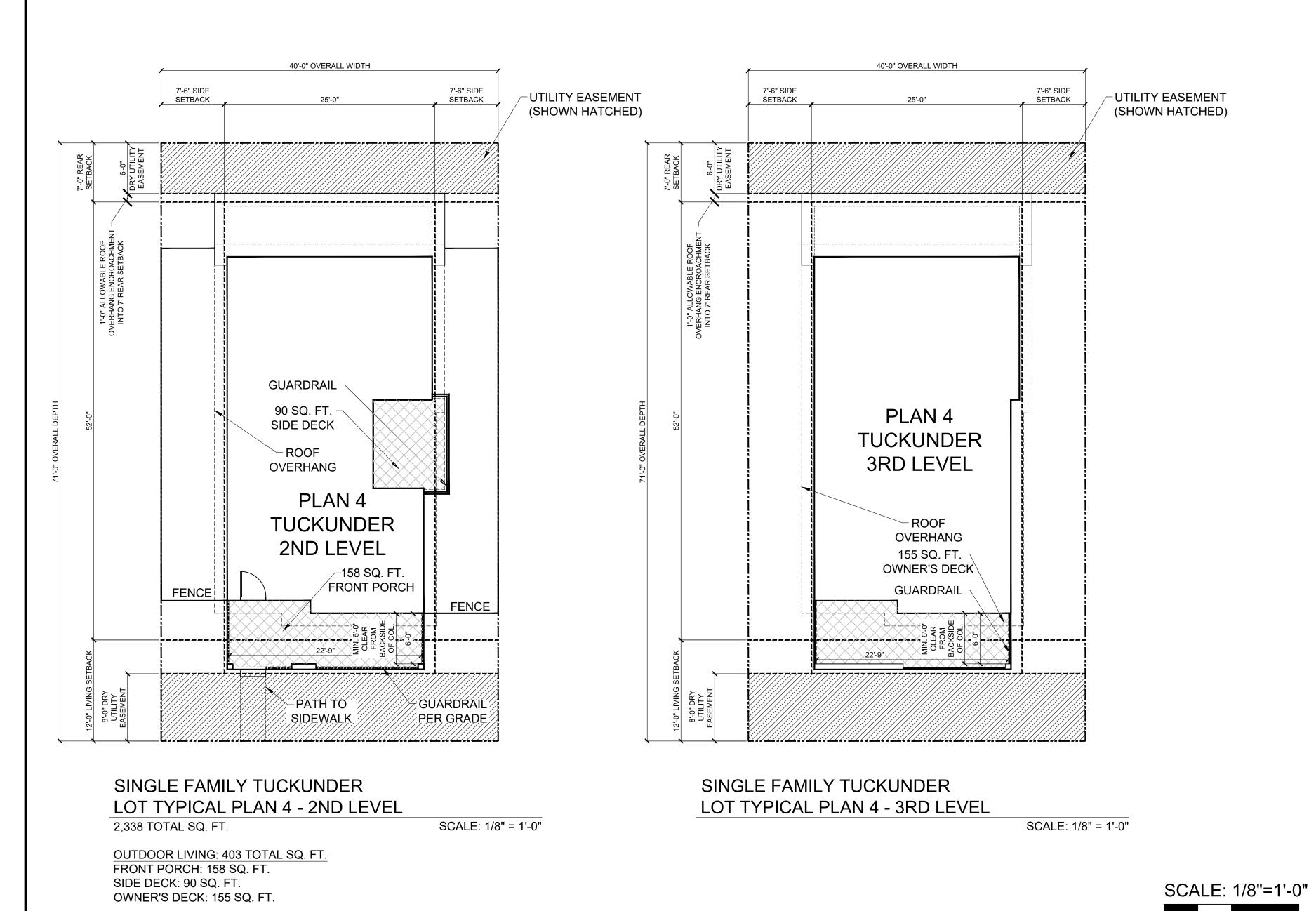
 $\overline{\phantom{a}}$ 

OFFICIAL DEVELOPMENT PREPARED: 01.26.2023 R E V I S I O N S SUB-02: 04.13.23 SUB-03: 06.07.23

OF 87 PLAN 4 LOT TYPICALS

# UPLANDS - FILING NO. 2 - BLOCK 1 A PLANNED UNIT DEVELOPMENT

IN THE CITY OF WESTMINSTER COUNTY OF ADAMS, STATE OF COLORADO SHEET 80 OF 87



6 Godden|Sudik ARCHITECTS SEE WHAT COULD BE 303.455.4437

www.goddensudik.com 5975 S. Quebec Street Suite 250 Centennial, CO 80111

06.07.2023

DATE:

 $\overline{\phantom{a}}$ 

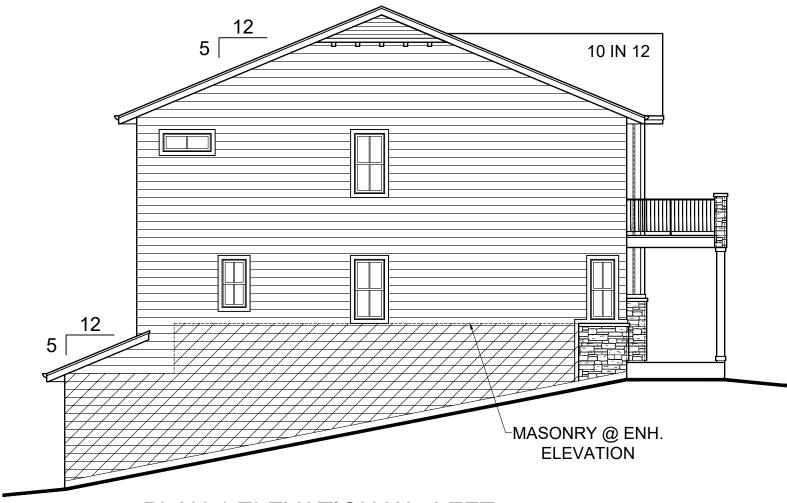
BLOCK 2 9 FILING ANDS

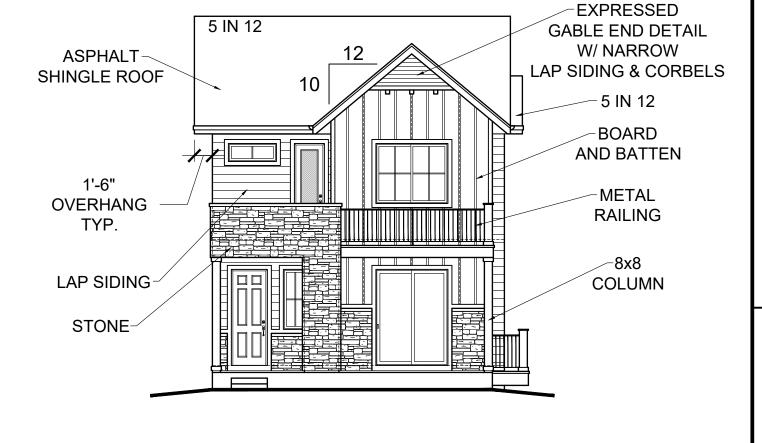
OFFICIAL DEVELOPMENT PLAN PREPARED: 01.26.2023 R E V I S I O N S SUB-02: 04.13.23 SUB-03: 06.07.23 OF 87

PLAN 4 LOT TYPICALS

# UPLANDS - FILING NO. 2 - BLOCK 1 A PLANNED UNIT DEVELOPMENT

IN THE CITY OF WESTMINSTER COUNTY OF ADAMS, STATE OF COLORADO SHEET 81 OF 87



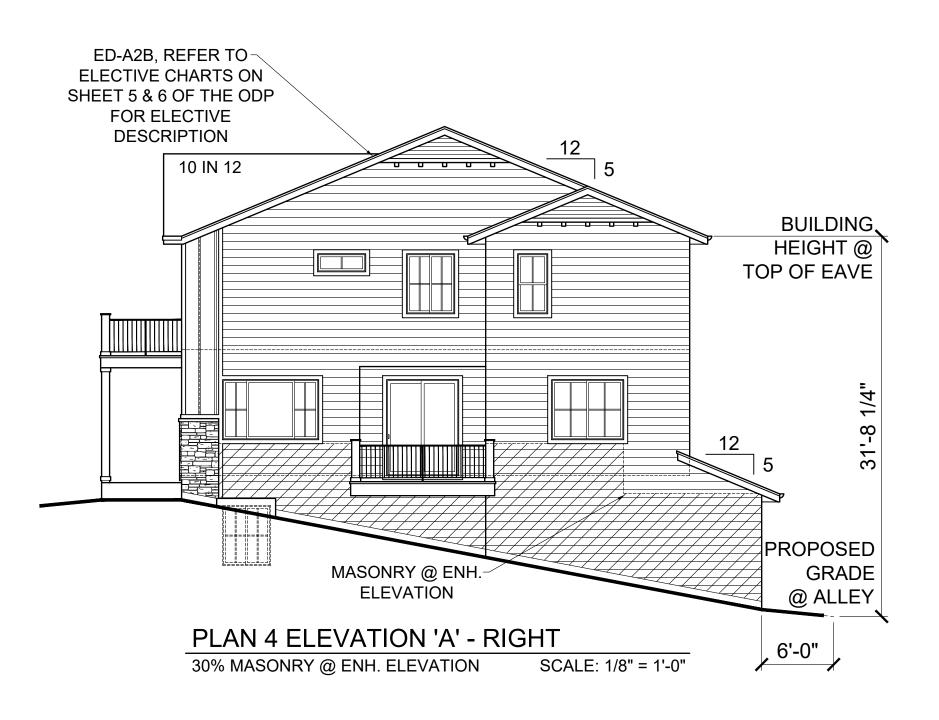


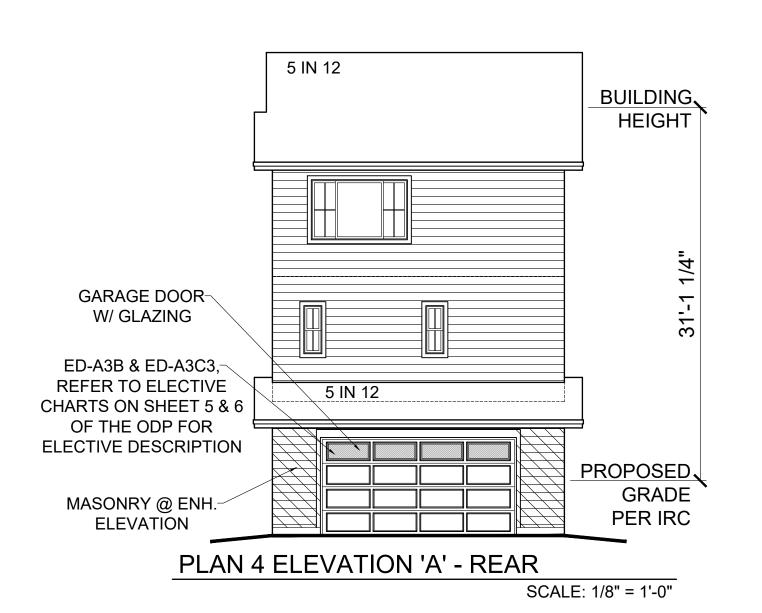
#### PLAN 4 ELEVATION 'A' - LEFT 30% MASONRY @ ENH. ELEVATION

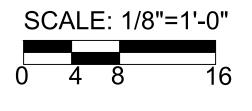
SCALE: 1/8" = 1'-0"

#### PLAN 4 ELEVATION 'A' - FRONT

31% MASONRY PROVIDED AT FRONT SCALE: 1/8" = 1'-0"







#### Godden|Sudik ARCHITECTS SEE WHAT COULD BE 303.455.4437 www.goddensudik.com 5975 S. Quebec Street Suite 250 Centennial, CO 80111

S

06.07.2023

DATE:

COLORADO

 $\overline{\phantom{a}}$ BLOCK AN 2 9 FILING ANDS

OFFICIAL DEVELOPMENT PLAN PREPARED: 01.26.2023 R E V I S I O N S SUB-02: 04.13.23 SUB-03: 06.07.23

81 OF 87 PLAN 4 ELEVATION 'A'

Godden|Sudik ARCHITECTS SEE WHAT COULD BE

303.455.4437

www.goddensudik.com

5975 S. Quebec Street Suite 250 Centennial, CO 80111

06.07.2023

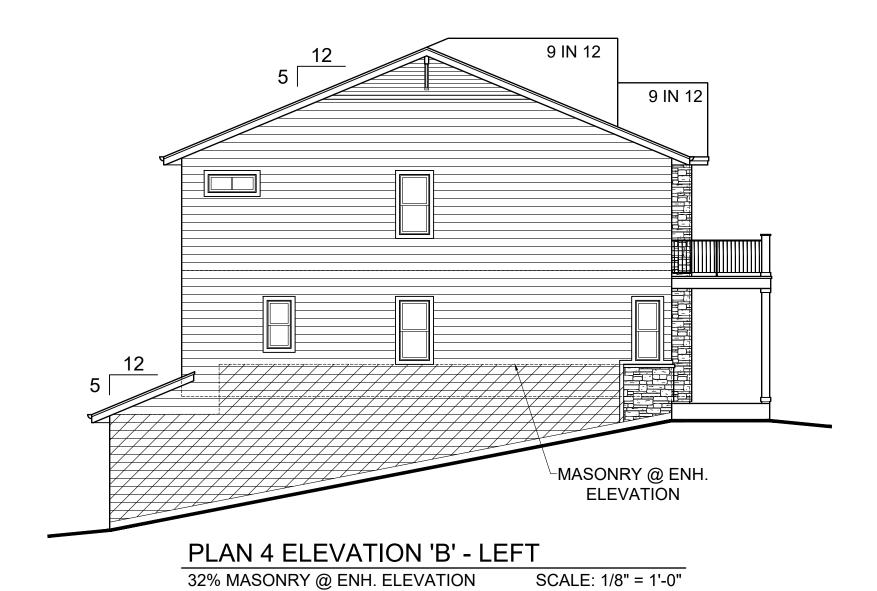
DATE:

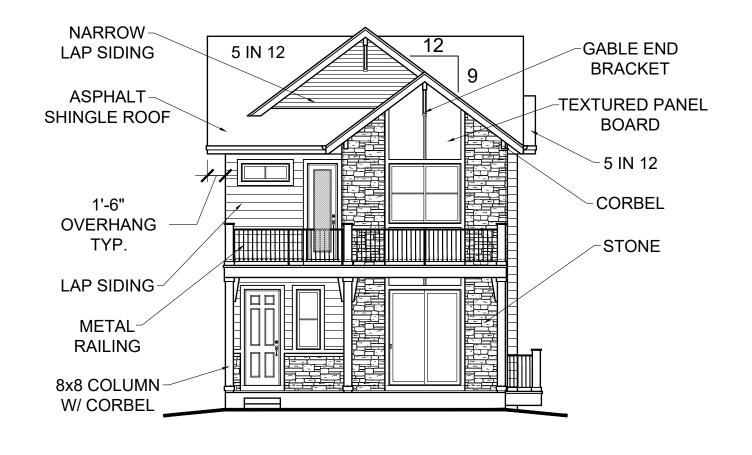
S

#### OFFICIAL DEVELOPMENT PLAN

# UPLANDS - FILING NO. 2 - BLOCK 1 A PLANNED UNIT DEVELOPMENT

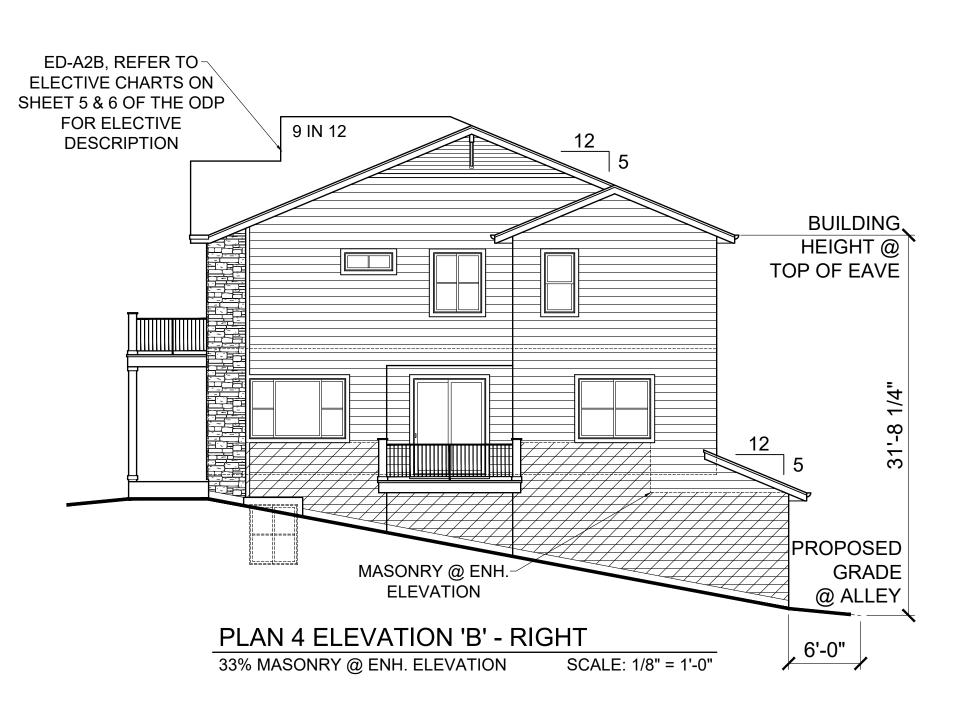
IN THE CITY OF WESTMINSTER COUNTY OF ADAMS, STATE OF COLORADO SHEET 82 OF 87

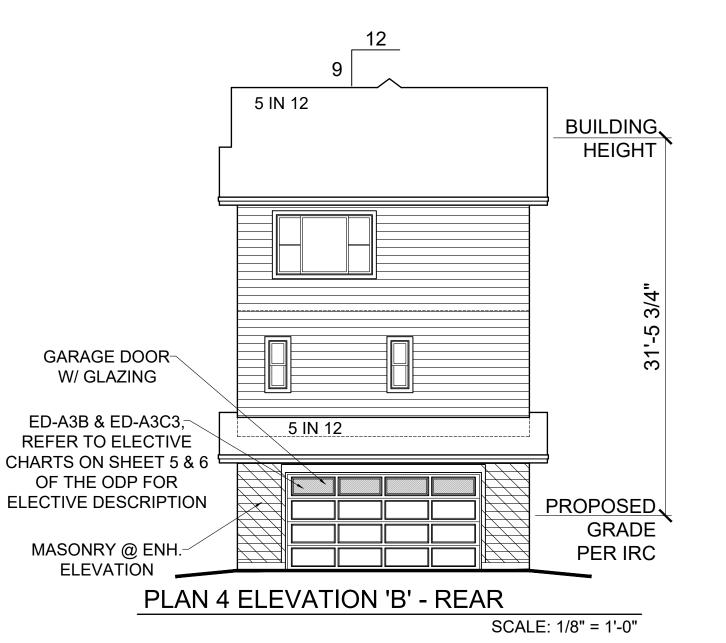


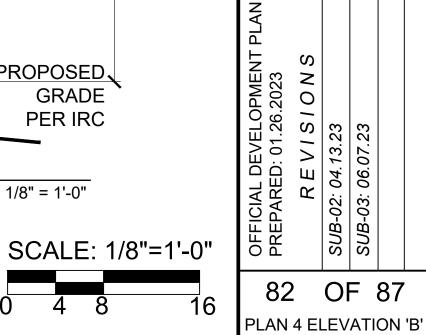


#### PLAN 4 ELEVATION 'B' - FRONT

41% MASONRY PROVIDED AT FRONT SCALE: 1/8" = 1'-0"







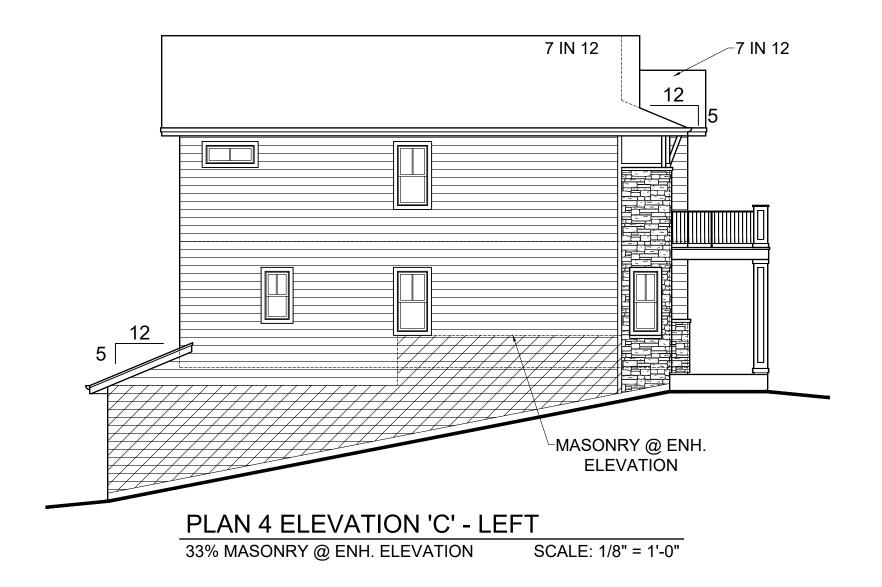
# $\overline{\phantom{a}}$ BLOCK 2 9 FILING ANDS

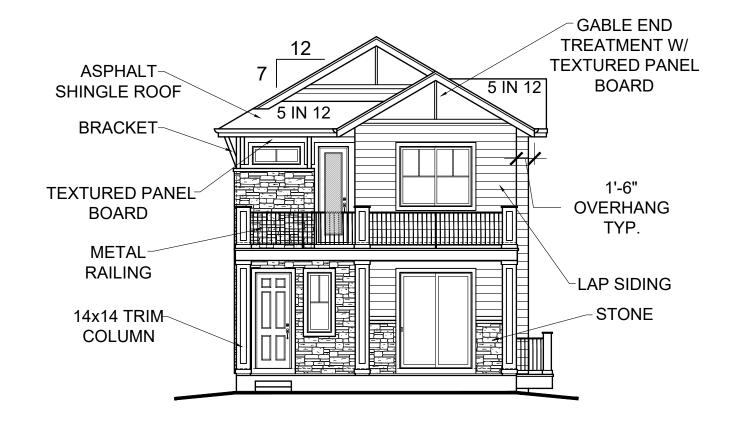
R E V I S I O N S SUB-02: 04.13.23 SUB-03: 06.07.23

OF 87

# UPLANDS - FILING NO. 2 - BLOCK 1 A PLANNED UNIT DEVELOPMENT

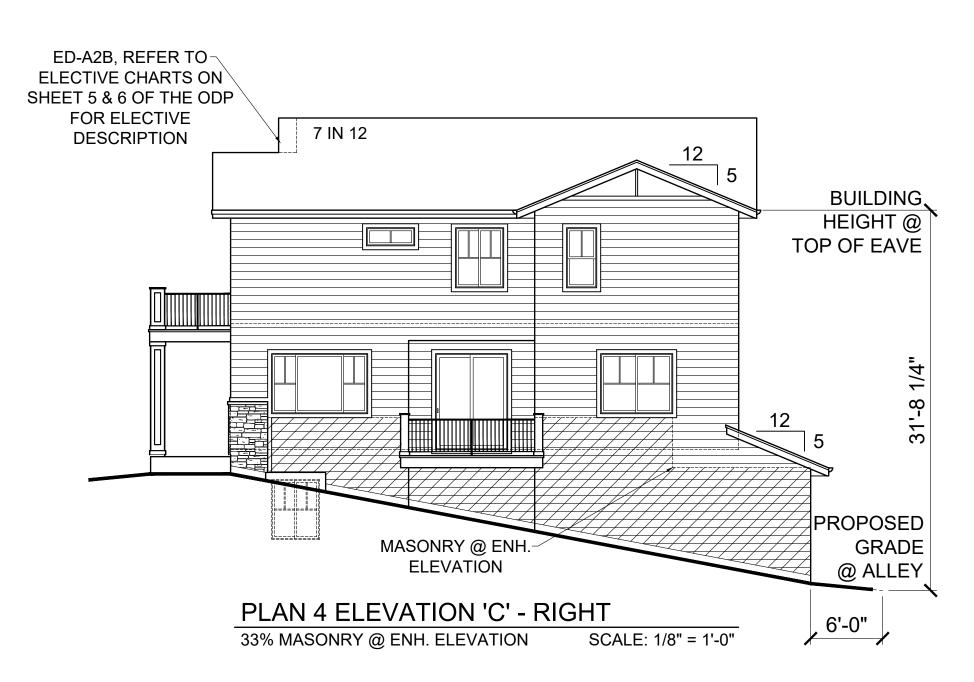
IN THE CITY OF WESTMINSTER COUNTY OF ADAMS, STATE OF COLORADO SHEET 83 OF 87

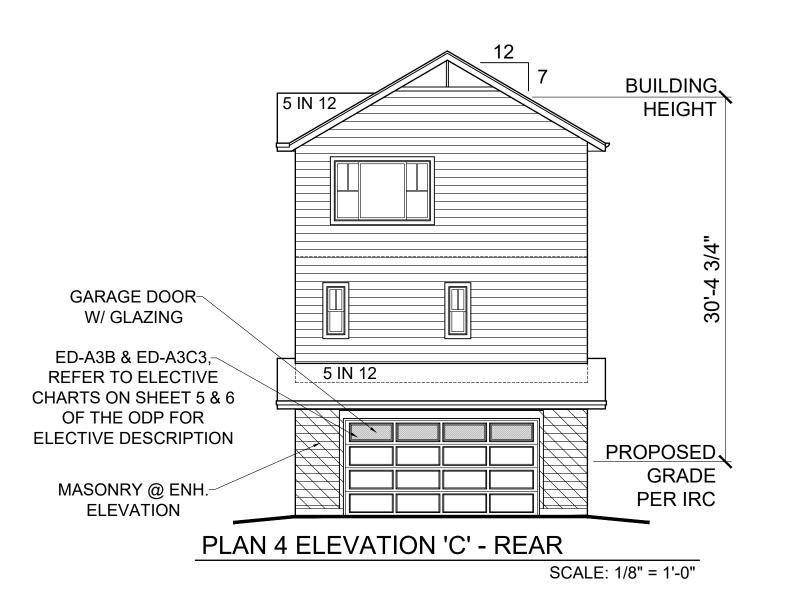




#### PLAN 4 ELEVATION 'C' - FRONT

33% MASONRY PROVIDED AT FRONT SCALE: 1/8" = 1'-0"





SCALE: 1/8"=1'-0"

# $\overline{\phantom{a}}$ BLOCK 2 9 FILING ANDS

Godden|Sudik ARCHITECTS SEE WHAT COULD BE 303.455.4437 www.goddensudik.com 5975 S. Quebec Street Suite 250 Centennial, CO 80111

S

06.07.2023 DATE:

AN COLORADO **WESTMINSTER**, D

OFFICIAL DEVELOPMENT PLAN PREPARED: 01.26.2023 R E V I S I O N S SUB-02: 04.13.23 SUB-03: 06.07.23

OF 87 PLAN 4 ELEVATION 'C'

# UPLANDS - FILING NO. 2 - BLOCK 1 A PLANNED UNIT DEVELOPMENT

IN THE CITY OF WESTMINSTER COUNTY OF ADAMS, STATE OF COLORADO SHEET 84 OF 87



63 SUNSET DR. BAILEY, CO 80421 303.242.1572

06.07.2023

DATE:

**— BLOCK** 

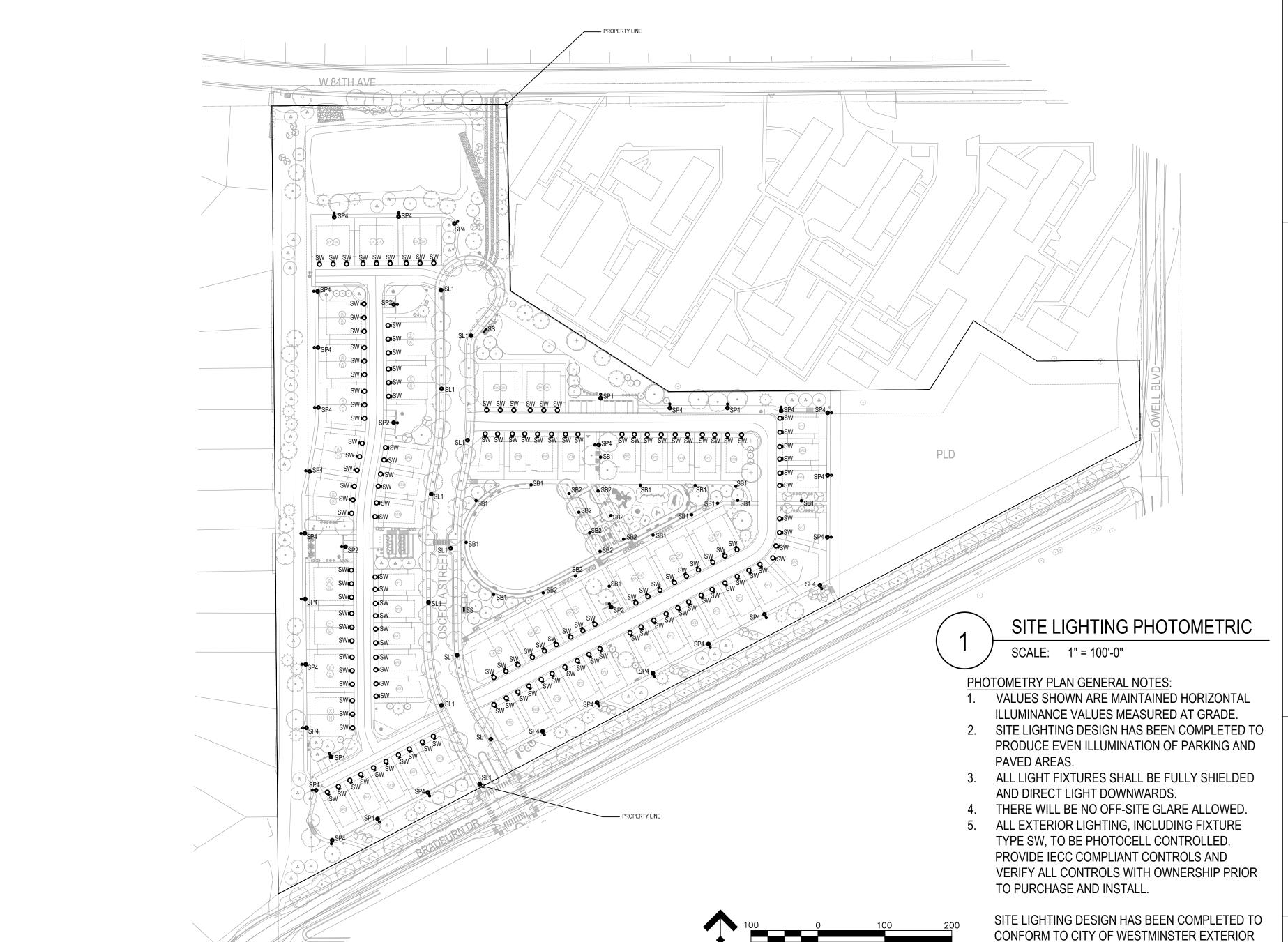
COLORADO 2 FILING **WESTMINSTER**, ANDS

OFFICIAL DEVELOPMENT PLAN PREPARED: 01.26.2023 R E V I S I O N S SUB-02: 04.13.23 SUB-03: 06.07.23

LIGHTING STANDARDS

SCALE IN FEET

84 OF 87 **PHOTOMETRIC** 



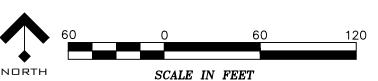
STUDIO LIGHTNING

63 SUNSET DR. BAILEY, CO 80421 303.242.1572

#### OFFICIAL DEVELOPMENT PLAN

# UPLANDS - FILING NO. 2 - BLOCK 1 A PLANNED UNIT DEVELOPMENT

IN THE CITY OF WESTMINSTER COUNTY OF ADAMS, STATE OF COLORADO **SHEET 85 OF 87** 



LIGHTING CALCULATION STATISTICS SUMMARY:	

	AVERAGE	MAXIMUM	MINIMUM	MAX/MIN	AVG/MIN
OVERALL SITE:	1.0fc	4.8fc	0.0fc	NA	NA
OSCEOLA STREET (LOCAL):	1.1fc	1.8fc	0.3fc	6:1	3.7:1

PROPERTY LINE

#### SITE LIGHTING PHOTOMETRIC

SCALE: 1" = 60'-0"

#### PHOTOMETRY PLAN GENERAL NOTES:

- VALUES SHOWN ARE MAINTAINED HORIZONTAL ILLUMINANCE VALUES MEASURED AT GRADE.
- 2. SITE LIGHTING DESIGN HAS BEEN COMPLETED TO PRODUCE EVEN ILLUMINATION OF PARKING AND PAVED AREAS.
- ALL LIGHT FIXTURES SHALL BE FULLY SHIELDED AND DIRECT LIGHT DOWNWARDS.
- THERE WILL BE NO OFF-SITE GLARE ALLOWED.
- ALL EXTERIOR LIGHTING, INCLUDING FIXTURE TYPE SW, TO BE PHOTOCELL CONTROLLED. PROVIDE IECC COMPLIANT CONTROLS AND VERIFY ALL CONTROLS WITH OWNERSHIP PRIOR TO PURCHASE AND INSTALL.

SITE LIGHTING DESIGN HAS BEEN COMPLETED TO CONFORM TO CITY OF WESTMINSTER EXTERIOR LIGHTING STANDARDS

DATE:

06.07.2023

 $\overline{\phantom{a}}$ BLOCK 2 9

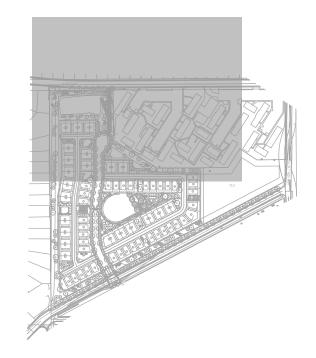
FILING

**WESTMINSTER**,

1S10N 23

R E V I S SUB-02: 04.13.23 SUB-03: 06.07.23

85 OF 87 **PHOTOMETRIC** 



**KEY MAP** SCALE: NTS

MATCHLINE

000 00 1.2 +6.12 0.3 0.1 0.0 0.0 0.0 1.0 1.0 0.4 0.4 0.4 SW

SW 100 | 0.4 | 0.3 | 0.7

SW 60 | +0.4 | +0.2 | +0.5 | +0.6 | +0.0 | +0.0 | +0.0 | +0.0

# UPLANDS - FILING NO. 2 - BLOCK 1 A PLANNED UNIT DEVELOPMENT

IN THE CITY OF WESTMINSTER COUNTY OF ADAMS, STATE OF COLORADO

63 SUNSET DR. BAILEY, CO 80421

SITE LIGHTING PHOTOMETRIC

VALUES SHOWN ARE MAINTAINED HORIZONTAL ILLUMINANCE VALUES MEASURED AT GRADE. 2. SITE LIGHTING DESIGN HAS BEEN COMPLETED TO

PRODUCE EVEN ILLUMINATION OF PARKING AND

3. ALL LIGHT FIXTURES SHALL BE FULLY SHIELDED

THERE WILL BE NO OFF-SITE GLARE ALLOWED. ALL EXTERIOR LIGHTING, INCLUDING FIXTURE TYPE SW, TO BE PHOTOCELL CONTROLLED. PROVIDE IECC COMPLIANT CONTROLS AND

VERIFY ALL CONTROLS WITH OWNERSHIP PRIOR

SITE LIGHTING DESIGN HAS BEEN COMPLETED TO CONFORM TO CITY OF WESTMINSTER EXTERIOR

AND DIRECT LIGHT DOWNWARDS.

TO PURCHASE AND INSTALL.

LIGHTING STANDARDS

SCALE: 1" = 60'-0"

PAVED AREAS.

PHOTOMETRY PLAN GENERAL NOTES:

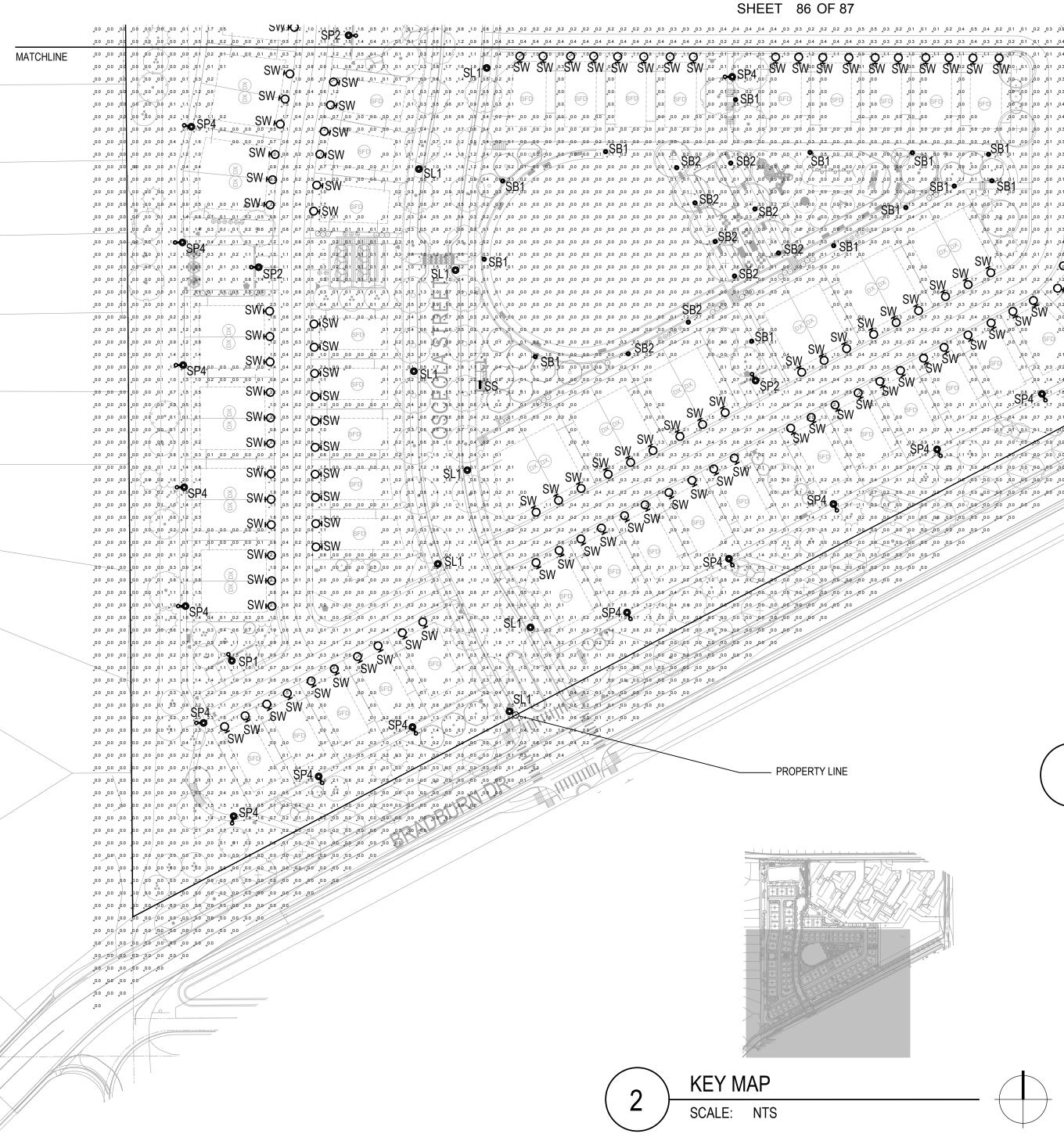
UPLANDS

BLOCK 2 ANDS

OFFICIAL DEVELOPMENT PLAN PREPARED: 01.26.2023 S

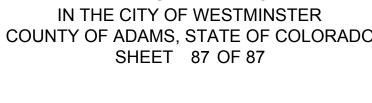
R E V I S I O N S SUB-02: 04.13.23 SUB-03: 06.07.23

86 OF 87 **PHOTOMETRIC** 



# UPLANDS - FILING NO. 2 - BLOCK 1 A PLANNED UNIT DEVELOPMENT

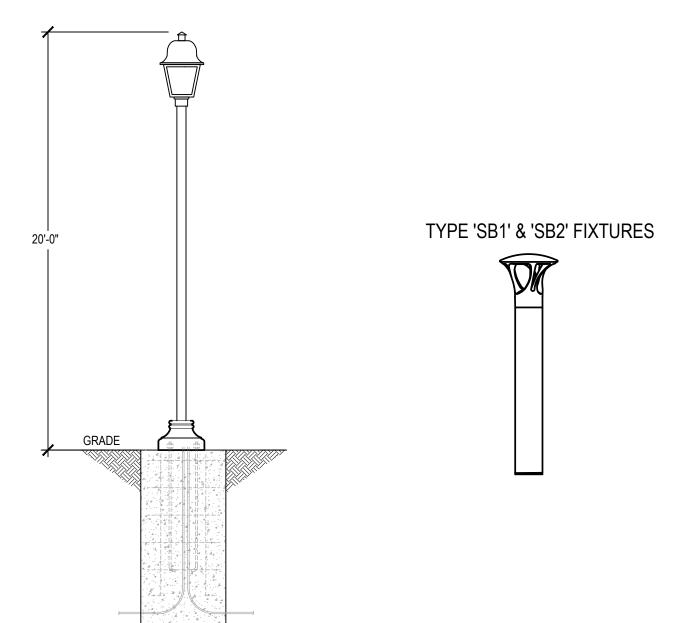
IN THE CITY OF WESTMINSTER COUNTY OF ADAMS, STATE OF COLORADO



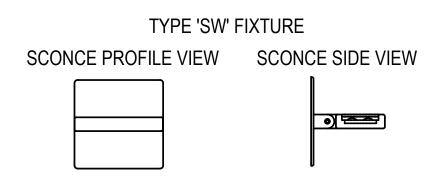
TYPE 'SS' FIXTURE

SIDE VIEW

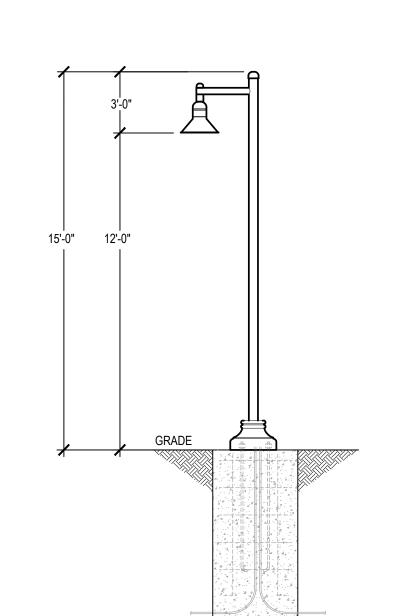
PROFILE VIEW



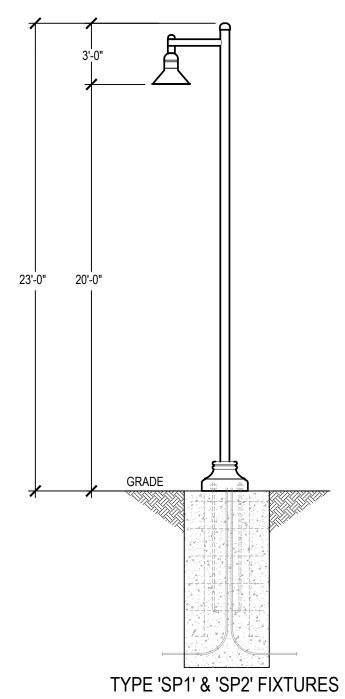
Symbol	Label	General Description	Mounting Height	Color	Catalog Number	Lamp	LLF	Watts	SHIELDING
		BOLLARD	3'-0" AFG	BLACK	INVUE	LED	1.00	11W	FULL CUTOFF
0	SB1	WALKWAYS			ABB-B1-LED-36-D1-A-BK				
SB2		BOLLARD	3'-0" AFG	BLACK	INVUE	LED	1.00	16W	FULL CUTOFF
	SB2	WALKWAYS			ABB-B1-LED-36-D1-S-BK				
		STREETLIGHT	20'-0" AFG	BLACK	GE	LED	0.70	54W	FULL CUTOFF
$\bigcirc$	SL1	LOCAL STREETS			EPST-02-06-B-40-X-A- BLCK				
<u> </u>		SITE POLE	20'-0" AFG	BLACK	INVUE	LED	1.00	52W	FULL CUTOFF
SP1	SP1	PARKING LOTS			EMM-E02-LED-E1-T3-SR- SN-BK-7030-VA6109				
$\bigcirc$		SITE POLE	20'-0" AFG	BLACK	INVUE	LED	1.00	52W	FULL CUTOFF
SP2	SP2	PARKING LOTS			EMM-E02-LED-E1-T4-SR- SN-BK-7030-VA6109				
<u> </u>		SITE POLE	12'-0" AFG	BLACK	INVUE	LED	1.00	25W	FULL CUTOFF
9	SP4	WALKWAYS			EMM-E01-LED-E1-T2-SR- SN-BK-7030-VA6109				
		SOLAR STRIP LIGHT	10'-0" AFG	WHITE	SOLAR PATH	LED	1.00	12W	FULL CUTOFF
SS	SS	MAIL KIOSKS			SP-XL-A-1-X-12W-3-30K- X-WH-X				
		WALL SCONCE	8'-0" AFG	BLACK	LUMIERE	LED	1.00	8.5W	FULL CUTOFF
Q	SW	ENTRIES			303-W1-LEDB1-3000- UNV-T4-DIM10-BK				



TYPE 'SL1' FIXTURE



TYPE 'SP4' FIXTURE





06.07.2023

DATE:

**—** 

BLOCK 2 ANDS

OFFICIAL DEVELOPMENT PLAN PREPARED: 01.26.2023 R E V I S I O N S SUB-02: 04.13.23 SUB-03: 06.07.23

87 OF 87 LIGHTING



#### APPLICATION FOR OFFICIAL DEVELOPMENT PLAN

UPLANDS FILING NO. 2, BLOCK 1 (PLANNING AREA B(1))

Detailed Summary of Conformance with Standards for Approval

City of Westminster Planning Commission and City Council July 25, 2023 and September 11, 2023

[Seeking approval of an Official Development Plan for Uplands Filing No. 2, Block 1 (Uplands Planning Area B(1))]

Section 11-5-15, W.M.C. sets forth the applicable standards that the City Council must consider when reviewing an application for approval of an Official Development Plan. This summary addresses how the proposed Official Development Plan for Uplands Filing No. 2, Block 1 (Uplands Planning Area B(1)) meets these standards of approval.

**1.** Section 11-5-15(A)(1), W.M.C. provides the following condition of approval: "The plan is in conformance with all City Codes, ordinances, and policies."

The proposed Official Development Plan (ODP) meets this standard because it is in conformance with all City Codes, ordinances and policies, including the 2013 Comprehensive Plan (as Amended in 2015), the 2040 Comprehensive Plan, the 2017 Housing Needs assessment and the WMC Title XI Land Development and Growth Procedures, except as noted and justified in 11-4-15(A)(4) below. Please find detailed explanations below of how the proposed ODP is in conformance with each of the following:

- 2013 Comprehensive Plan (As Amended in 2015) the proposed ODP is consistent with the vision, policies and intent of the 2013 Comprehensive Plan, as Amended in 2015 (the '2013 Comp Plan').
  - Vision and Guiding Principles the 2013 Comp Plan includes an overall vision and guiding principles to provide a foundation for development in Westminster, including the following specific principles listed below:
    - Comprehensive, Integrated Parks and Open Space System

The proposed ODP is in compliance with this guiding principle because it complies with the park and open space requirements outlined in the Uplands PDP. The PDP includes specific requirements for the 4% publicly accessible private parks and open space, Public Land Dedication (PLD), preservation of View Corridors as well as the City's general goals of a great and connected trail system. The proposed ODP includes an 8% publicly accessible private park, provides 2.376 acres of public land dedication at the northwest corner of Lowell Boulevard and Bradburn Drive, preserves the View Corridor to the south of Bradburn and provides the sidewalk and trail network outlined in the PDP.

Balanced Housing Mix

The proposed ODP is in compliance with this guiding principle because it complies with the Uplands PDP. The PDP includes a principle that Uplands include a range of complementary uses and intensities, providing diverse housing types and sizes to meet the individual character of each parcel and its context. The proposed ODP provides for-sale attached and detached homes that are designed to meet the individual character of the site as well as create a transition in density from the single-family detached homes to the north and west to the multi-family homes to the northeast.

Environmental Stewardship and Water Resource Management Program

The proposed ODP is in compliance with this guiding principle because it complies with the sustainability requirements outlined in the PDP. The PDP requires all SFD homes comply with EnergyStar and WaterSense, all SFD and SFA homes feature Level 2 EV car charging in the garage and all SFD homes with traditional roofs be designed as 'solar ready'. All three of these requirements are met with the proposed ODP, along with SFA homes complying with Energy Star and WaterSense. Further, the proposed landscape plan includes high water turf areas covering approximately 7% of the neighborhood (limited to active play areas), compared to the 20% coverage allowed in the City's landscape

regulations. All tree lawns consist of low water use shrub material and native seed instead of high-water use turf. The landscape design is focused on creating pollinator corridors throughout the site by way of species section and linked green spaces.

#### Land Use Goals and Policies

■ LU-G-7 – Provide opportunities for a range of housing types and affordability to accommodate all incomes, lifestyle and age groups within the City.

The proposed ODP is in compliance with this goal because it complies with the Uplands PDP, which provides a range of attainable housing types and affordability across the full Uplands master plan. Specific to Planning Area B(1), the proposed ODP provides a mix of single-family attached and single-family detached homes, within the limits defined in the PDP.

■ LU-P-1 – Ensure land uses are consistent with the Comprehensive Plan Land Use Diagram in Figure 2-2 and land use classifications in Section 2.2.

The proposed ODP is in compliance with this policy because it complies with the Uplands PDP, which establishes densities and land use classifications in compliance with the 2013 Comp Plan. The 2013 Comprehensive Plan designates the planning area as R-5 Residential, which is intended to provides single family residences (detached and attached), duplexes, patio homes, townhomes and condominiums.

	2013 Comp Plan	Uplands PDP	PA-B(1) ODP
Allowed Uses	SFD	SFD	SFD
	SFA	SFA	SFA (paired
	Duplexes		homes)
	Patio Homes		,
	Townhomes		
	Condominiums		

■ LU-P-3 – Ensure that new development is consistent with minimum and maximum intensities and densities for development. Residential densities are calculated using the gross acreage of the site, excluding land area within 100-year flood plains.

The proposed ODP is in compliance with this policy because it complies with the Uplands PDP, which establishes densities and land use classifications in compliance with the 2013 Comp Plan. The 2013 Comprehensive Plan designates the planning area as R-5 Residential, which allows up to 5.0 dwelling units per gross acre.

	2013 Comp Plan	Uplands PDP	PA-B(1) ODP
Maximum	5.0 du/ac	5.0 du/ac	4.97 du/ac
Density			

 LU-P-4 – Ensure that adequate infrastructure and public services are available for new development. Evaluate the impact of new development to the City's future water supply, considering land use, intensity and proposed conservation measures.

The proposed ODP is in compliance with this policy because it complies with the Uplands PDP (and associated Master Utility Study and Phase I Drainage Report), which established the infrastructure and public services needed for development. The proposed ODP provides the required improvements (either within this ODP or the master infrastructure CDs currently in City review). These improvements include:

- Strengthening and enhancing the existing water network
- Strengthening and enhancing the existing sanitary sewer network
- Providing sufficient drainage improvements to route, treat and attenuate stormwater run-off from this neighborhood and adjacent land. Additional drainage improvements are provided, reducing the amount of runoff seen in the existing condition.
- o Transportation and Circulation Goals and Policies
  - T-P-8 Require new development to provide traffic improvements necessary to accommodate trips generated by the project without significantly reducing existing levels of service on affected roadways.

The proposed ODP is in compliance with this policy because it generally complies with the Uplands PDP and Master Traffic Impact Study, which established the street sections and associated improvements needed for development. The proposed ODP provides the required improvements (either within this ODP or the master infrastructure CDs currently in City review). These improvements include:

- Additional vehicle, parking and bike lanes to existing streets
- Creation of new streets / revision to existing intersections for a more functional overall transportation network
- Creation of new sidewalks, trail connections and tree lawns
- Existing street capacities are improved and levels of services have been analyzed and meet the City's requirements and acceptance
- Disconnection of LaPlace Court from Bradburn Drive, per guidance from City staff, due to the existing intersection design not meeting current intersection safety specifications.

■ T-P-9 – Complete and enhance the pedestrian network with an interconnected system of walkways and trails, continuous sidewalks on both sides of the street and pedestrian crossings and connections between existing and new development.

The proposed ODP is in compliance with this policy because it generally complies with the Uplands PDP and Master Traffic Impact Study, which established the street sections and associated improvements needed for development. The proposed ODP includes the following trail and sidewalk improvements:

- Replacing the existing attached walk on West 84th Avenue along the B(1) frontage with a new 5-foot attached walk and tree lawn
- Adding 8-foot walks and 11-foot tree lawns on the north and south sides of Bradburn Drive
- Providing north/sidewalk connections between West 84th Avenue and Bradburn Drive through 5-foot walks and 6-foot tree lawns on the east and west sides of Osceola Street. These improvements transition to a mix of concrete and crusher fine walks that connect the cul-de-sac to West 84th Avenue within the fire access easement
- Adding internal sidewalk connections:
  - A north/south walk along the homes fronting the west property line and creating a loop between Bradburn and the north end of Osceola Street
  - An east/west walk connecting the western homes to the publicly accessible private park, including enhanced pavers and pedestrian bump-outs across Osceola Street
  - A looped network within the publicly accessible private park
  - Two east/west walks connecting Osceola Street to the public land dedication (one along the northeast property line and one just north of Bradburn Drive)
  - Minor internal connections
- Although not part of this ODP, walk improvements are proposed along Lowell Boulevard, which are currently under review as part of the overall Uplands infrastructure package, completing the pedestrian circulation within/around this proposed neighborhood.
- City Identity and Design
  - CID-G-11 Encourage sustainable design practices in all aspects of physical planning in the city, with a focus on site, landscape and building design.

The proposed ODP is in compliance with this goal because it complies with the sustainability requirements outlined in the PDP. The PDP requires all SFD homes comply with EnergyStar and WaterSense, all SFD and SFA homes feature Level 2 EV car charging in the garage and all SFD homes with traditional roofs be designed as 'solar ready'. All three of these requirements are met with the proposed ODP, along with SFA homes complying with Energy Star and WaterSense. Further, the proposed landscape plan includes high water turf areas covering approximately 7% of the neighborhood (limited to active play areas), compared to the 20% coverage allowed in the City's landscape regulations. All tree lawns consist of low water use shrub material and native seed instead of high-water use turf. The landscape design is focused on creating pollinator corridors throughout the site by way of species section and linked green spaces.

 CID-P-20 – Ensure that designated view corridors are integrated into planning for new development. Preservation of view corridors may require dedication of land, building or upper story setbacks and modified building orientation and placement.

The proposed ODP is in compliance with this policy because it is consistent with the view preservation design standards within the Uplands PDP, which state that view corridors identified in the Comprehensive Plan shall be preserved and that the main intent is to preserve the views that can be seen from public spaces. The neighborhood plan and building designs comply with the view corridor in Planning Area B(2), as shown in the included before/after visual renderings.

- Parks, Recreation, Libraries and Open Space
  - PRLO-P-1 As new development occurs, evaluate opportunities for development
    of new parks, facilities and programs to ensure that addition of new population in
    the city does not adversely impact the city's existing quality and level of parks,
    recreation and library services.

The proposed ODP is in compliance with this policy because it complies with the park and open space requirements outlined in the Uplands PDP. The PDP includes specific requirements for the 4% publicly accessible private parks and open space, Public Land Dedication (PLD), preservation of View Corridors as well as the City's general goals of a great and connected trail system. The proposed ODP includes an 8% publicly accessible private park, provides 2.376 acres of public land dedication at the northwest corner of Lowell Boulevard and Bradburn Drive, preserves the View Corridor to the south of Bradburn and provides the sidewalk and trail network outlined in the PDP.

 PRLO-P-4 – Ensure that all new residential development continues to contribute to the provision and maintenance of adequate parks, recreation facilities and open space to meet the needs of its new residents.

The proposed ODP is in compliance with this policy because it complies with the park and open space requirements outlined in the Uplands PDP. The PDP includes specific requirements for the 4% publicly accessible private parks and open space, Public Land Dedication (PLD), preservation of View Corridors as

well as the City's general goals of a great and connected trail system. The proposed ODP includes an 8% publicly accessible private park, provides 2.376 acres of public land dedication at the northwest corner of Lowell Boulevard and Bradburn Drive, preserves the View Corridor to the south of Bradburn and provides the sidewalk and trail network outlined in the PDP.

#### Public Utilities and Services

PU-P-2 – Ensure that new development does not result in water demand that
exceeds the city's existing water supply. Proposed developments that exceed the
water demand associated with the property's Comprehensive Plan land use
designation will be evaluated on a case-by-case basis to ensure the city's water
supply is not impacted.

The proposed ODP is in compliance with this policy, because it complies with the Uplands PDP (and associated Master Utility Study and Phase I Drainage Report), which established the infrastructure and public services needed for development. During the PDP review, Water Supply had been budgeted for this project (at an even higher density) since the 2013 Comprehensive Plan was adopted. At time of initial application in 2018, the City provided the proposed Uplands project with a water budget of 778 Acre Feet. The initial water usage studies as reviewed by City engineering staff show that the Uplands project as designed will beat that water budget by roughly 18%.

■ PU-P-15 – Require new development to provide any needed storm drains and drainage facility improvements or expansions to the City's drainage system.

The proposed ODP is in compliance with this policy because it complies with the Uplands PDP (and associated Phase I Drainage Report), which established the infrastructure and public services needed for development. The proposed ODP provides the required improvements (either within this ODP or the master infrastructure CDs currently in City review). These improvements include providing sufficient drainage improvements to route, treat and attenuate stormwater run-off from this neighborhood and adjacent land. Additional drainage improvements are provided, reducing the amount of runoff seen in the existing condition.

• 2040 Comprehensive Plan – the proposed ODP is consistent with the vision, cornerstones, goals and policies of the 2040 Comprehensive Plan (the '2040 Comp Plan').

#### Cornerstones

 Healthy Places – Westminster has a built environment that embraces the outdoors through a comprehensive, integrated parks and open space system.

The proposed ODP is in compliance with this cornerstone because it complies with the park and open space requirements outlined in the Uplands PDP. The PDP includes specific requirements for the 4% publicly accessible private parks and open space, Public Land Dedication (PLD), preservation of View Corridors as well as the City's general goals of a great and connected trail system. The proposed ODP includes an 8% publicly accessible private park, provides 2.376

acres of public land dedication at the northwest corner of Lowell Boulevard and Bradburn Drive, preserves the View Corridor to the south of Bradburn and provides the sidewalk and trail network outlined in the PDP.

 Great Neighborhoods – Westminster has a strong sense of local pride in our well—designed and attractive neighborhoods.

The proposed ODP is in compliance with cornerstone because it complies with the Uplands PDP. The PDP includes a principle that Uplands include a range of complementary uses and intensities, providing diverse housing types and sizes to meet the individual character of each parcel and its context. The proposed ODP provides for-sale attached and detached homes that are designed to meet the individual character of the site as well as create a transition in density from the single-family detached homes to the north and west to the multi-family homes to the northeast. The ODP further complies with this cornerstone with a neighborhood plan that is designed around a publicly accessible private park and adjacent public land dedication with pedestrian-friendly building designs that activate the proposed circulation improvements.

 Great Neighborhoods – Westminster provides a balanced mix of housing opportunities, for a range of incomes, age groups, and lifestyle choices.

The proposed ODP is in compliance with this cornerstone because it complies with the Uplands PDP, which provides a range of attainable housing types and affordability across the full Uplands master plan. Specific to Planning Area B(1), the proposed ODP provides a mix of single-family attached and single-family detached homes which are attainable by design, within the limits defined in the PDP.

 Managed Growth – Westminster responsibly manages water and natural resources, prioritizing environmental stewardship and understanding feasibility of infrastructure and resource availability.

The proposed ODP is in compliance with this cornerstone, because it complies with the Uplands PDP (and associated Master Utility Study and Phase I Drainage Report), which established the infrastructure and public services needed for development. During the PDP review, Water Supply had been budgeted for this project (at an even higher density) since the 2013 Comprehensive Plan was adopted. At time of initial application in 2018, the City provided the proposed Uplands project with a water budget of 778 Acre Feet. The initial water usage studies as reviewed by City engineering staff show that the Uplands project as designed will beat that water budget by roughly 18%.

Additionally, the proposed ODP complies with the sustainability requirements outlined in the PDP. The PDP requires all SFD homes comply with EnergyStar and WaterSense, all SFD and SFA homes feature Level 2 EV car charging in the garage and all SFD homes with traditional roofs be designed as 'solar ready'. All three of these requirements are met with the proposed ODP, along with SFA homes complying with Energy Star and WaterSense. Further, the proposed landscape plan includes high water turf areas covering approximately 7% of the neighborhood (limited to active play areas), compared to the 20% coverage

allowed in the City's landscape regulations. All tree lawns consist of low water use shrub material and native seed instead of high-water use turf. The landscape design is focused on creating pollinator corridors throughout the site by way of species section and linked green spaces.

- Utility and Resources Goals and Policies
  - Goal UR-4 Protect the community from adverse folding and pollution impacts of runoff with efficient and progressive stormwater manager practices.

The proposed ODP is in compliance with this goal because it complies with the Uplands PDP (and associated Phase I Drainage Report), which established the infrastructure and public services needed for development. The proposed ODP provides the required improvements (either within this ODP or the master infrastructure CDs currently in City review). These improvements include providing sufficient drainage improvements to route, treat and attenuate stormwater run-off from this neighborhood and adjacent land. Additional drainage improvements are provided, reducing the amount of runoff seen in the existing condition.

- o Land Use and Development Goals and Policies
  - Goal LU-1 Achieve a balance of uses win the City, including employment, residential, cultural, destination attractions, and retail, as well as a full range of amenities necessary to support a vibrant and resilient community.
    - 1.1 Ensure land uses and zoning districts are consistent with the Land Use Diagram in Map 3-2 and land use character types in Section 3.2.

The proposed ODP is in compliance with this goal because it complies with the established densities and land use classifications found in the 2040 Comp Plan. The 2040 Comprehensive Plan designates the planning area as Residential Low Density, which allows up to 5.0 dwelling units per gross acre. This designation provides primarily for single-family detached residences and paired homes. The proposed ODP further complies with this goal through the creation of a publicly accessible private park and dedication of adjacent public land, which provides a local amenity to help support a vibrant and resilient community.

	2040 Comp Plan	Uplands PDP	PA-B(1) ODP
Maximum	5.0 du/ac	5.0 du/ac	4.97 du/ac
Density			
Primary Uses	SFD	SFD	SFD
-	Paired Homes	SFA	SFA (paired
			homes)

 Goal LU-6 – Encourage sustainable design practices and construction in all aspects of physical planning in the city, with a focus on site, landscape, and building design.

The proposed ODP complies with this goal because it complies with the sustainability requirements outlined in the PDP. The PDP requires all SFD homes

comply with EnergyStar and WaterSense, all SFD and SFA homes feature Level 2 EV car charging in the garage and all SFD homes with traditional roofs be designed as 'solar ready'. All three of these requirements are met with the proposed ODP, along with SFA homes complying with Energy Star and WaterSense. Further, the proposed landscape plan includes high water turf areas covering approximately 7% of the neighborhood (limited to active play areas), compared to the 20% coverage allowed in the City's landscape regulations. All tree lawns consist of low water use shrub material and native seed instead of high-water use turf. The landscape design is focused on creating pollinator corridors throughout the site by way of species section and linked green spaces.

- Goal LU-9 Maintain the city's high-quality design and development character.
  - 9.1 Promote excellence in site planning, architecture, and the design of landscaping, lighting and signage in all types of development by means of design standards for each type of use.

The proposed ODP complies with this goal because it complies with the guiding principles established in the Uplands PDP and outlined in below in 11-5-5(A)(3).

Additionally, the proposed ODP complies with the Residential Design Standards. WMC 11-7-4(d) references these standards, noting they are 'intended to establish quality appearance, compatibility of character, variety of design, and enhanced community values. In addition to minimum criteria, electives are also associated with points, of which a minimum number must be chosen to further enhance sound residential planning, architectural quality and landscape design.' The proposed plan meets the minimum criteria, except as noted and justified in 11-4-15(A)(4) below. Finally, the proposed plan exceeds the minimum elective points to further enhance sound residential planning.

- o Transportation, Mobility, and Connections Goals and Policies
  - 1.4 Create and enhance a safe and accessible pedestrian network that ensures walkability and connectivity within the city and to adjacent communities.

The proposed ODP is in compliance with this goal because it generally complies with the Uplands PDP and Master Traffic Impact Study, which established the street sections and associated improvements needed for development. The proposed ODP includes the following trail and sidewalk improvements:

- Replacing the existing attached walk on West 84th Avenue along the B(1) frontage with a new 5-foot attached walk and tree lawn
- Adding 8-foot walks and 11-foot tree lawns on the north and south sides of Bradburn Drive
- Providing north/sidewalk connections between West 84th Avenue and Bradburn Drive through 5-foot walks and 6-foot tree lawns on the east and west sides of Osceola Street. These improvements transition to a mix

of concrete and crusher fine walks that connect the cul-de-sac to West 84th Avenue within the fire access easement

- Adding internal sidewalk connections:
  - A north/south walk along the homes fronting the west property line and creating a loop between Bradburn and the north end of Osceola Street
  - An east/west walk connecting the western homes to the publicly accessible private park, including enhanced pavers and pedestrian bump-outs across Osceola Street
  - A looped network within the publicly accessible private park
  - Two east/west walks connecting Osceola Street to the public land dedication (one along the northeast property line and one just north of Bradburn Drive)
  - Minor internal connections
- o Health, Wellness, and Community Services
  - 1.2 Encourage design options that allow community gathering spaces in central locations in support of the Neighborhood Unit concept that are capable of supporting cultural and recreation activities appropriate to the area.
  - 2.1 Promote the development of park facilities that encourage pedestrian and bicycle access, provide a range of services and meets the needs of a variety of all ages and abilities.
  - 4.1 Provide easy and safe access to the city's open space and trail network.

The proposed ODP is in compliance with these goals because it complies with the park and open space requirements outlined in the Uplands PDP. The PDP includes specific requirements for the 4% publicly accessible private parks and open space, Public Land Dedication (PLD), preservation of View Corridors as well as the City's general goals of a great and connected trail system. The proposed ODP includes an 8% publicly accessible private park, provides 2.376 acres of public land dedication at the northwest corner of Lowell Boulevard and Bradburn Drive, preserves the View Corridor to the south of Bradburn and provides the sidewalk and trail network outlined in the PDP.

Further, the proposed ODP includes a park that is centrally located, has a flexible design layout to accommodate a variety of activities and is connected to the adjacent neighborhood and larger community through a variety of bike and pedestrian connections.

Housing and Neighborhoods Goals and Policies

1.1 – Design new neighborhoods with an easily accessible focal point, such as a
park or civic spaces that provides a unique identity and opportunities for
community gathering.

The proposed ODP is in compliance with this goal because it includes a park that is centrally located, has a flexible design layout to accommodate a variety of activities and is connected to the adjacent neighborhood and larger community through a variety of bike and pedestrian connections.

- 3.1 Continue to provide a variety of neighborhood types with a diversity of housing choices.
- 3.2 Blend 'missing middle' housing types within other types of development to ensure neighborhoods that are resilient over time to demographic changes.
- 3.3 Support diverse housing opportunities to serve a range of household sizes, compositions and needs.

The proposed ODP is in compliance with these goals because it complies with the Uplands PDP, which provides a range of attainable housing types and affordability across the full Uplands master plan. Specific to Planning Area B(1), the proposed ODP provides a mix of single-family attached and single-family detached homes, within the limits defined in the PDP.

- Goal HN-6 Preserve views to the mountains, natural amenities and scenic skylines from the public realm.
  - 6.2 Ensure views designated on Map 7-2 are integrated into planning for new development. This may include dedication of land, setbacks, height restrictions, modified building orientation or placement on a lot.

The proposed ODP is in compliance with this goal because it is consistent with the view preservation design standards within the Uplands PDP, which state that view corridors identified in the Comprehensive Plan shall be preserved and that the main intent is to preserve the views that can be seen from public spaces. The neighborhood plan and building designs comply with the view corridor in Planning Area B(2), as shown in the included before/after visual renderings.

- 2017 Housing Needs Assessment the proposed ODP is consistent with the findings and recommendations of the 2017 Housing Needs Assessment.
  - Demographics
    - As of the date of this study, post-college aged millennials (ages 25-34) account for 16% of the City's population and this demographic is projected to grow substantially. Since 2010, the influx of millennials has driven the regional rental market (as seen in the recent construction of apartment units in Downtown Westminster).
    - "Accommodating a variety of housing choices and price points...will be important for the City's success in attracting new residents, workers and employers." (Source: Housing Needs Study, City of Westminster, 2017)

The proposed ODP is consistent with these findings because it complies with the Uplands PDP, which provides a range of attainable housing types and affordability across the full Uplands master plan. Specific to Planning Area B(1), the proposed ODP provides a mix of for sale single-family attached and single-family detached homes, within the limits defined in the PDP. The proposed homes achieve a more compact development pattern that creates homes that are more attainably priced than the larger lot developments that currently exist in Westminster.

#### Housing Profile and Affordability

- The study notes a 24% increase in income required to purchase a home at the median sales prices while the increase in median owner income was only 14%.
- "Coupled with a decline in inventory since 2005, the ability for residents in Westminster to become homeowners has dropped." (Source: Housing Needs Study, City of Westminster, 2017)

The proposed ODP is consistent with these findings because it brings additional for sale homes at a density and housing type that is limited in the City's existing housing stock. This helps two-fold – it creates a greater increase in supply while creating options for reducing the amount of land each homeowner needs to purchase, thereby lowering the overall relative cost.

### Development Trends and Housing Stock

- The study references a recent market assessment, which projected the "need for 9,500 residential units between now and 2032 to accommodate projected population growth." (Source: Housing Needs Study, City of Westminster, 2017)
- The existing Comprehensive Plan projects construction of 5,500 residential units on vacant land and redevelopment of underutilized land.
- The study states "to accommodate expected growth, the City's residential unit distribution will need to shift slightly toward high density and mixed use residential, both rental and for sale…" (Source: Housing Needs Study, City of Westminster, 2017)

#### Recommendations

- The study suggests a two-pronged approach to help address one of the recommendations of the report "increase the diversity of housing available for purchase":
  - "add residential housing products and build community in older neighborhoods through infill" and
  - "enable greater diversity offered by new construction" (Source: Housing Needs Study, City of Westminster, 2017)

The proposed ODP supports and addresses these recommendations by establishing a neighborhood that adds residential housing products and enables greater diversity offered by new construction. As previously explained, the proposed plan includes a mix of single-family attached and single-family detached homes that are designed to meet the individual character of the site as well as create a transition in density from the single-family detached homes to the north and west to the multi-family homes to the northeast. They are laid out in a more compact development pattern that is more attainably priced than larger lot development that currently exists in Westminster.

The PDP also requires all SFD homes comply with EnergyStar and WaterSense, all SFD and SFA homes feature Level 2 EV car charging in the garage and all SFD homes with traditional roofs be designed as 'solar ready'. All three of these requirements are met with the proposed ODP, along with SFA homes complying with Energy Star and WaterSense. Further, the proposed landscape plan includes high water turf areas covering approximately 7% of the neighborhood (limited to active play areas), compared to the 20% coverage allowed in the City's landscape regulations. All tree lawns consist of low water use shrub material and native seed instead of high-water use turf. The landscape design is focused on creating pollinator corridors throughout the site by way of species section and linked green spaces.

- Title XI Land Development and Growth Procedures the proposed ODP is consistent with the General Provisions of PUD Zone Districts.
  - o 11-4-7(B) PUD Planned Unit Development District General Provisions As described in the City Code, the PUD District "is intended to reflect maximum design freedom to make the best use of topography and land features and to permit the developer an opportunity to more fully utilize the physical characteristics of the site through the reduction of lot sizes and the absence of setback and bulk restrictions; to provide for diversification and flexibility in housing types, housing prices, and overall design; to encourage innovative development of smaller parcels of land that have been passed over; to encourage mixed-use developments, including uses such as residential, office, and commercial; and to encourage higher quality development than possible under traditional standard zoning regulations". The PUD general provisions in the City Code additionally state that "it is the intent that property will be developed with a unified design providing continuity between the various elements".

The proposed ODP complies with the framework established in the PDP, which utilizes the physical characteristics of the site to provide diversification and flexibility in housing types, housing prices and overall design. The PDP created a unified design that provides continuity between all five parcels while reflecting the unique characteristics of each parcel.

The proposed ODP depicts the development standards found in the Westminster Municipal Code, the approved PDP, the Design Standards for Single-Family Attached and the Design Standards for Single-Family Detached, except as noted and justified in 11-4-15(A)(4) below. The exceptions align with the intent of the PUD District and are justified through that intent as well as adopted City plans and policies.

# Attachment 3

**2.** Section 11-5-15(A)(2), W.M.C. provides the following condition of approval: "The plan is in conformance with an approved Preliminary Development Plan or the provisions of the applicable zoning district, if other than Planned Unit Development (PUD).

The proposed Official Development Plan meets this standard. As shown in the table below, the plan is in conformance with the approved Preliminary Development Plan.

	Uplands PDP	Uplands PA-B(1) ODP
Land Use	Residential (SFD alley-loaded, SFA alley-loaded)	Residential (SFD alley-loaded, SFA alley-loaded)
Maximum Unit Count, Type	82 maximum units (including maximum 68 SFD, 82 SFA)	82 proposed units (including 38 SFD, 44 SFA)
Access	Two allowed on Bradburn	As requested by City Staff, one access is proposed on Bradburn, secondary fire access is proposed at W 84 <sup>th</sup> Avenue
Public Land Dedication	Required at NW corner of Lowell Boulevard and Bradburn Drive	2.376 acres provided at NW corner of Lowell Boulevard and Bradburn Drive; plat dedicating this outlot and all other PLD outlots is currently under review with the City
Maximum Building Height	40-feet	32-feet, 2-inches
Private Parks	Minimum 4%, must be publicly accessible	8% provided with blanket public access easement
Neighborhood Structure	Intended to provide convenient routes to on-site destinations and links to the greater community and regional street and trail systems. Street system will discourage high-speed through traffic, while allowing bike and pedestrian shortcuts.	The proposed pedestrian circulation network provides missing and/or improved perimeter improvements (along W 84 <sup>th</sup> Avenue, Bradburn Drive and Lowell Boulevard) and internal improvements connecting existing and future residents to the public land dedication, the publicly accessible private park as well as to the regional sidewalk network. It further provides an internal looped network within the neighborhood for additional connections. Street sections include on-street parking to slow traffic and enhanced paving / bump outs are provided at key

		pedestrian crossings along Osceola Street. Osceola Street terminates in a cul-de-ac to prevent cut through traffic.
Architectural Character	Uplands is a relatively dense infill neighborhood featuring a diverse mix of housing options on a variety of lot types. The goal of Uplands is to be a high quality, cohesive and diverse community featuring a mix of traditional and transitional architectural styles with a focus on natural materials and crafted textures and patterns.	The proposed SFD and SFA homes include a diverse mix of farmhouse, craftsman and transitional architecture styles. Each style meets the City's antimonotony criteria with purposeful roof forms / lines / profiles and distinctly different entry treatments utilizing a variety of materials. All homes have secondary exterior materials, gable details and decorative window trim on all four sides, meeting the City's 360 architecture requirement.
Landscape Character	Landscape character throughout the Uplands community will utilize xeric principles in accordance with City of Westminster regulations. Turf shall be limited and the use of native seed and/or wildflower mixes is encouraged where appropriate. Emphasis shall be put on providing ample pollinator habitats and corridors and utilizing a planting palette that is rooted in agriculture. The landscape design should be texturally rich and utilize creative interpretations of aginspired patterning throughout the landscape. Scenic views should be incorporated throughout the site where applicable.  Edges and streetscapes within the Uplands community are designed to connect to the existing Westminster community with inviting trails, views, streetscape and permeable edges.	The landscape design for the proposed ODP utilizes xeric principles. Turf is limited to only those areas designated as active play areas. Tree lawns consist of native seed and xeriscape planting rather than traditional tree lawns. Pollinator corridors are woven through the plan along with trail connections. Minimum landscape requirements are exceeded within the proposed plan.  The proposed plant palette utilizes low water use species and plants that are rooted in agriculture with orchard-like fruit trees and pollinators.  The proposed landscape complies with the view corridor in Planning Area B(2), as shown in the included before/after visual renderings.  Streetscapes are designed with permeable edges through a connected system of sidewalks

		and trails and plant material that is open and inviting.	
Sustainability	All SFD homes will comply with Energy Star and WaterSense.	All SFD and SFA homes will comply with Energy Star and WaterSense.	
	All SFD and SFA homes with garages will feature Level 2 EV car charging in the garage.  All SFD homes with traditional roofs will be designed as 'solar-ready' for the future installation of rooftop photovoltaic systems.	All SFD and SFA homes with garages will feature Level 2 EV car charging in the garage, as noted on the architectural sheets.  All SFD homes with traditional roofs will be designed as 'solarready' for the future installation of rooftop photovoltaic systems, as noted on the architectural sheets.	
Perimeter Setbacks	Vary, see PDP sheet 8.	All perimeter building and parking setbacks are met, see ODP Sheet 2.	
Street Sections	Vary, see PDP sheets 21-26.	Generally in conformance, as described in 11-5-15(A)(13) below.	
Phasing Plan	Lists various public improvements required with development of PA-B(1).	Generally in conformance, as described in 11-5-15(A)(13) below and 11-5-15(A)(16) below.	

**3.** Section 11-5-15(A)(3), W.M.C. provides the following condition of approval: "The plan exhibits the application of sound, creative, innovative, or efficient planning and design principles."

The proposed ODP meets this standard because it is in conformance with the approved PDP, the Design Standards for Single-Family Attached and the Design Standards for Single-Family Detached, except as noted and justified in 11-4-15(A)(4) below. The plan also exhibits the application of sound, creative, innovative and efficient planning and design principles.

Uplands is guided by the following planning principles:

- Compact, walkable development with emphasis on connectivity between development parcels
- Preservation of key view corridors
- Perimeter setback considerations for adjacent properties and pedestrian landscape improvements
- Public land dedication and private park locations to complement proposed uses and road network
- A centrally located Village Center, which includes a mix of uses centered around the community's feature park
- A range of complementary uses and intensities, providing diverse housing types and sizes to meet the individual character of each parcel and its context

The proposed ODP includes the following, in compliance with the above principles:

- A compact neighborhood that improves upon the walkability of the overall area, including connecting existing and future residents to the adjacent public land dedication, the publicly accessible private park as well as to the regional sidewalk network. It further provides an internal looped network within the neighborhood for additional connections.
- A neighborhood plan and building designs that comply with the view corridor in Planning Area B(2), as shown in the included before/after visual renderings.
- A neighborhood plan that complies with the perimeter building and parking setbacks established in the Westminster Municipal Code, the PDP and the Residential Design Standards.
- A neighborhood plan that considers and embraces the public land dedication to the east, by
  providing pedestrian connection for existing and future residents and homes that 'front' on the
  future park. Additionally, the inclusion of an approximately 1.5 acre publicly accessible park
  central to the neighborhood that also includes pedestrian connections for existing and future
  residents.
- Perimeter improvements to provide regional connections to the future Village Center location in Planning Area A(8).
- A neighborhood plan that considers the individual character of the parcel and its context, while providing housing types and sizes new to this community:

- The plan meets or exceeds perimeter setback requirements, including a 57' setback to the shared property line to the west.
- Fence and landscape improvements between the proposed neighborhood and adjacent uses (single family to the west, multi-family to the northeast).
- Building types that work with the existing grades to minimize the need for cut, fill and retaining walls.
- O Home types (single family detached and paired homes) that provide a transition between the existing single family to the west and multi-family to the northeast.
- Lot sizes that provide diverse housing types, housing prices and overall design to provide new for-sale 'missing middle' housing options with reduced water use for Westminster residents while increasing publicly accessible public spaces and maintaining view corridors.

Additionally, the proposed ODP complies with the Residential Design Standards. WMC 11-7-4(d) references these standards, noting they are 'intended to establish quality appearance, compatibility of character, variety of design, and enhanced community values. In addition to minimum criteria, electives are also associated with points, of which a minimum number must be chosen to further enhance sound residential planning, architectural quality and landscape design.' The proposed plan meets the minimum criteria, except as noted and justified in 11-4-15(A)(4) below. Finally, the proposed plan exceeds the minimum elective points to further enhance sound residential planning.

**4.** Section 11-5-15(A)(4), W.M.C. provides the following condition of approval: "For plans in PUD zones, any exceptions from standard code requirements or limitations are warranted by virtue of design or special amenities incorporated in the development proposal and are clearly identified on the Official Development Plan."

The proposed Official Development Plan (ODP) meets this standard because any exceptions from standard code requirements (including the City's Single-Family Detached Design Standards (DS), Single-Attached Design Standards (DS) and the Uplands Preliminary Development Plan (PDP)) are warranted by virtue of design or special amenities incorporated in the proposed ODP and are clearly identified on the proposed ODP.

These exceptions are supported by the intentional flexibility described in the City's definition of PUD zones, which gives the City the ability to update these codes and standards. These exceptions are necessary to comply with the vision for Uplands and provide much needed housing diversity within the City of Westminster. They also are consistent with best practices in neighborhood design in municipalities across the Front Range. Supporting documents include:

- 2013 Comprehensive Plan the land use designation for this planning area was amended (Ordinance 4018) in 2020 to allow for a larger variety of housing types.
- 2040 Comprehensive Plan this plan includes a cornerstone focused on providing a balanced mix of housing opportunities for a range of incomes, age groups, and lifestyle choices. It goes on to encourage sustainable design practices and to continue providing a variety of neighborhood types with a diversity of housing choices to serve a range of household sizes, compositions and needs.
- 2017 Housing Needs Assessment this study includes recommendations to accommodate a variety of housing choices and price points; building smaller homes on smaller lots to create an increase in supply while reducing the amount of land each homeowner needs to purchase thereby lower the overall costs; and enabling greater diversity offered by new construction.
- Westminster Municipal Code (WMC) the site is zoned PUD; per code, this zone district is
  intended to reflect maximum design freedom to fully utilize the physical characteristics of the
  site, to provide for diversification and flexibility in housing types, housing prices and overall
  design and to encourage higher quality development than possible under traditional standard
  zoning regulations.
- Uplands Preliminary Development Plan (PDP) the approved PDP includes planning principles that encourage compact, walkable development along with diverse housing types and sizes.

The exceptions are summarized and justified below (please refer to the detailed Official Development Plan plan set for additional details):

- 1. Off-street parking an exception to WMC 11-7-4(B)(2) and SFD Residential Design Standard 5(C)
  - o Standard SFA guest parking (1 space/3 units) and SFD guest parking (2 spaces/unit)

- Exception Uplands provides the equivalent number of required spaces through a combination of off-street surface spaces and on-street (internal local roads) parallel spaces.
- O Justification this exception does not reduce the quantity of parking spaces provided, but simply allows for these spaces to be provided through a combination of off-street surface spaces and on-street spaces. This exception is supported by the following documents:
  - 2013 Comprehensive Plan the proposed compact alley loaded homes improve upon the outdated suburban garage and vehicle-dominated home type that requires full length driveways and increases housing diversity.
  - WMC the proposed parking solution encourages 'adequate parking for land uses in Westminster without creating excess vacant parking' (11-7-4(d); provides for 'diversification and flexibility in housing types, housing prices, and overall design' (11-4-7(B)) through the use of alley-loaded homes on smaller lots and onstreet parking that adds natural friction to the street to slow traffic and encourage more pedestrian movements.
  - This exception is further supported by the parking study included within the overall ODP submittal package.
- 2. Proximity to adjacent uses (setbacks) an exception to SFA Residential Design Standard 1(C)
  - Standard permanent 35-foot landscape area shall be provided along each property line; detention areas are not permitted in this area
  - Exception Uplands provides the required detention pond within the 35-foot setback.
  - Justification this exception only applies to the detention pond; all perimeter building and parking setbacks are met for the neighborhood. Stormwater detention needs to be at the lowest point of elevation to be fully functional. Due to the existing topographic of the site (steeply sloping down to 84<sup>th</sup>), the pond cannot be located within the neighborhood and effectively capture on-site runoff. Landscaping is provided in both the detention pond and landscape buffer south of 84<sup>th</sup> Avenue, meeting the intent of providing compatible land uses and maintaining aesthetic quality. This exception is supported by the following document:
    - WMC the exception permits 'the developer an opportunity to more fully utilize the physical characteristics of the site through...the absence of setback and bulk restrictions' (11-4-7(B)). This pond location makes the best use of the land and allows the natural drainage to function for this neighborhood as well as improve existing drainage conditions for existing homes to the west.
- 3. Proximity to adjacent uses (screening) an exception to SFA Residential Design Standard 1(D)
  - O Standard earth berming (3 feet 6-inch minimum height) required in setback areas along public streets and between different land uses

- Exception Uplands excludes berms along public streets to promote a pedestrianfriendly and activated streetscape. Along adjacent residential uses, Uplands provides the existing and proposed fencing, topography and landscaping to create transitions.
- Justification this exception removes berms that would otherwise block the proposed homes from adjacent streets. The proposed alley-loaded home type with front doors and patios fronting the street encourages pedestrian activation along perimeter streets. The exception promotes alternative solutions for transitions to adjacent existing residential land uses:
  - SFD to west this transition is provided through an existing 6-foot screen fence along the property line. A swale is proposed along this property line, capturing the drainage from the proposed lots and diverting it to the detention pond, instead of adjacent homes' yards. Adding a berm would negate this drainage improvement. Landscaping is proposed to provide additional screening.
  - Multi-family to north a berm exists along the shared property line; this
    transition is enhanced through a 6-foot fence along the shared property line along
    with enhanced landscaping.

This exception is supported by the following document:

- WMC this exception aligns with the WMC by providing for 'diversification and flexibility in housing types...and overall design' and 'encourage higher quality development' (11-4-7(B))by activating the adjacent streets through alley-loaded pedestrian-friendly homes instead of the outdated suburban garage and vehicle-dominated home type that needs to be screened from adjacent streets. Additionally, it 'permits the developer an opportunity to more fully utilize the physical characteristics of the site through...the absence of setback and bulk restrictions' (11-4-7(B)) by allowing the existing physical conditions along with improved drainage and landscape solutions to create these transitions.
- 4. Lot size (setbacks) an exception to SFA Residential Design Standard 11(C) and SFD Residential Design Standard 10

Standards and Exceptions (vary, see table below)

	1 ( ))				
Setbacks					
	SFA		SFD		
	Design Standard	Uplands	Design	Uplands	
		Exception	Standard	Exception	
Front to living		12-feet	25-feet	12-feet	
area	25-feet	12-1661	23-1661	12-1001	
Front to porch		8-feet	14-feet	8-feet	
Side (corner)	25-feet	12.5-feet	n/a	n/a	
Rear setback	25-feet	7-feet	25-feet	7-feet	

 Justification – this exception only applies to on-lot building setbacks; all perimeter building and parking setbacks are met for the neighborhood. This exception is supported by the following documents and policies:

- 2013 Comprehensive Plan the proposed setbacks increase housing diversity, provide a density transition from existing homes and cluster housing while providing public land dedication and preserving view corridors. These reduced setbacks minimize the amount of land required to build the proposed homes and allow for larger publicly accessible private park spaces (8% provided, 4% required, elective points are only given up to 6%).
- WMC this exception aligns with the WMC by providing for 'diversification and flexibility in housing types, housing prices, and overall design' (11-4-7(B)) through the use of more compact, alley-loaded homes on smaller lots. The reduced setbacks 'encourage higher quality development' (11-4-7(B)) by activating the adjacent streets through alley-loaded pedestrian-friendly homes that engage the streets and adjacent public spaces and promote community interaction.
- Other the reduced setbacks also align with city-wide goals and policies related to water and housing. The reduced lot sizes reduce the potential irrigated area of each lot, promoting responsible water use and lowering the community's overall water footprint. Additionally, the 2017 Housing Needs Assessment identified a drop in the ability for residents to become homeowners these more compact homes on smaller lots provide new 'missing middle' housing options for Westminster residents at a lower relative cost than new SFD home on larger lots that make up much of the City's for-sale housing inventory. The needs assessment includes a recommendation to 'increase the diversity of housing available for purchase'.
- 5. Lot size (outdoor living areas) an exception to SFD Residential Design Standard 2(C)
  - Standard usable front porches and side or rear yard patios shall be required on a minimum of 50% of the approved models and residences built
  - Exception Uplands provides usable front porches and a combination of front porches, owner's decks and side decks to meet the side and rear patio requirements on 100% of SFD tuckunder homes. A minimum of 400 cumulative square feet of usable area is provided on each lot.
  - O Justification this exception applies to all proposed SFD tuckunder home types; it does not apply to other home types. The tuckunder homes absorb grade and limit the amount of retaining walls required through the neighborhood. The nature of this home type creates side yards with limited usability. Multiple levels of porches and decks totaling more than 400 SF are placed on the front elevation, which provide additional projects and recesses to the home as well as views toward open space. Additionally, Uplands is providing this alternative on 100% of the tuckunder homes, instead of the 50% required. This exception is supported by the following document:
    - WMC this exception aligns with the WMC by permitting 'the developer an opportunity to more fully utilize the physical characteristics of the site through...the absence of setbacks and bulk restrictions' (11-4-7(B)). The existing topography creates grading challenges that are best solved using tuckunder homes that can absorb grades. The intent of this standard providing private

outdoor space for homes – is met by providing alternative outdoor spaces, while best working with the existing grades.

- 6. Off-street parking setbacks an exception to SFA Residential Design Standard 11(E)
  - Standard 15-foot setback from interior property lines
  - Exception Uplands provides a minimum 4-foot setback between SFA property lines and parking lots.
  - O Justification this exception applies to the small grouped off-street parking spaces throughout the neighborhood. The design standard is intended to provide landscape buffers from larger parking lots while these are purposefully located near homes to be easily accessible by guests. A total of 18 of the proposed off-street spaces are less than 15-feet from the SFA lot lines. 14 of these 18 spaces are oriented as pull-in spaces directly adjacent and parallel to proposed garages (placing a parking use next to a parking use), negating the need for a buffer. This exception is further minimized by providing additional guest parking along internal local streets. This exception is supported by the following document:
    - WMC this exception aligns with the WMC by providing for 'diversification and flexibility...overall design' (11-4-7(B)) through the use of more compact, alley-loaded homes. The reduced setbacks 'encourage higher quality development' (11-4-7(B)) by placing parking options off alleys and near homes while activating the adjacent streets through pedestrian-friendly homes that engage the streets and adjacent public spaces and promote community interaction.
- 7. Roof design an exception to SFA Residential Design Standard 1(E)
  - O Standard roof pitch of 5 in 12 or greater on all buildings
  - Exception Uplands provides a minimum roof pitch of 4 in 12 for minor roofs on SFA homes (the 5 in 12 requirement is met on all main roofs and on all SFD homes).
  - O Justification this exception applies to the covered porch roofs and shed roofs on the SFA paired homes. The 4 in 12 pitch accommodates egress window requirements above the porches. The shed roofs (only apply to the mid-century architectural style) are a lower pitch to fit with that architectural style. This exception is supported by the following document:
    - WMC this exception aligns with the WMC by providing for 'diversification and flexibility...overall design' (11-4-7(B)) through the use of minor modifications to the roof pitch to provide bedrooms with safe egress and, in some cases, match the mid-century style of one elevation type.
- 8. Garage size an exception to SFA Residential Design Standard 2(A) and SFD Residential Design Standard 3(B)
  - o Standard minimum 22-foot depth, excluding all possible areas of stair locations

- Exception Uplands provides a minimum 22-foot depth, including all possible areas of stair locations and trash/recycling bins and other storage.
- Justification this exception applies to how garage depths are measured. While the proposed garages meet the minimum depth, up to 3 feet of the depth is utilized for stair access, for trash to be enclosed within the garage and for other storage. This leaves 19 feet of clear depth for vehicles. This exception is supported by the following document:
  - 2017 Housing Needs Assessment thoughtfully sized garages align with city-wide goals and policies related to housing. The needs assessment identified a drop in the ability for residents to become homeowners these more compact homes on smaller lots provide new 'missing middle' housing options for Westminster residents at a lower relative cost than new SFD home on larger lots that make up much of the City's for-sale housing inventory. The needs assessment includes a recommendation to 'increase the diversity of housing available for purchase'.
- 9. Exterior design elements an exception to SFD Residential Design Standard 2(D)
  - O Standard windows of a minimum width of 5 feet that project a minimum of 16 feet from the front façade shall be required on 50% of more of all units within a streetscape
  - Exception in place of bay or box windows, Uplands provides multiple plane breaks and gable end treatments.
  - Justification in keeping with current design trends, a variety of roof and wall plane breaks and multiple materials are included on all front elevations. Front porches and decks contribute to additional plane relief. Each home includes exterior materials such as siding, textured panel board, trim and masonry. Gabled treatments of textured panel board, brackets, corbels and narrow lap siding are provided at all gables. These design trends create more dynamic architecture and streetscape solutions than a bay or box window would achieve. Additionally, varying the overall massing of each home creates a more intriguing streetscape than a monotonous bay or box window. Finally, Uplands exceeds the maximum point threshold for alley-loaded garages. Points are awarded for providing alley-loaded garages on 75% of homes; Uplands is providing 100%. This exception is supported by the following document:
    - WMC this exception aligns with the WMC by providing for 'diversification and flexibility...overall design' (11-4-7(B))by using different design techniques (variation in roof and wall place breaks, multiple materials, porches, decks and gable end treatments) to meet the intent of the design standard (to create diversity along the streetscape).
- 10. Exterior building materials (wrapped deck columns) an exception to SFD Residential Design Standard 4(B)
  - Standard all second story (of first-story walkout) decks shall include brick or stone wrapped columns when abutting streets, open space, trails and parks
  - Exception Uplands provides a variety of deck columns appropriate to the design of each front elevation on all tuckunder SFD homes.

- O Justification this exception ensures that deck columns are designed to reflect the architectural style of the homes. Due to the alley-loaded configuration of the lots and limited usability of the side yard (due to grading), most outdoor living will be placed on the front elevation with columns sized appropriately per elevation style. Column sies will be kept to a minimum to maximize the size of outdoor living areas, ranging in size from 8 inches to 24 inches and consisting of multiple materials, including wrapped panel siding, trim, corbels and masonry. The diversity of design solutions helps achieve a variety of distinct entry treatments. This exception is supported by the following document:
  - WMC this exception aligns with the WMC by providing for 'diversification and flexibility...overall design' (11-4-7(B)) by using a variety of materials and column sizes to reflect the architectural style of the home while providing additional architectural diversity along the street space.
- 11. Exterior building materials (masonry requirement) an exception to SFA Residential Design Standard 5(A)
  - Standard minimum 30% of non-window/door building surfaces of SFA homes shall be finished with masonry (brick or stone)
  - Exception Uplands provides an average of 30% masonry measured across all SFA elevations (in lieu of 30% per elevation).
  - Justification this exception allows Uplands to apply masonry where it is most impactful, especially at the front of the home. All SFA front elevations have at least 49% masonry on the non-door/window surfaces. The front elevations face highly visible corridors, including open space, parks and public roads. While still providing the same percentage overall, this exception enhances public-facing facades with no increase to overall home cost. This exception is supported by the following document:
    - WMC this exception aligns with the WMC by providing for 'diversification and flexibility in housing types, housing prices, and overall design' by using high-quality materials in a manner that empathizes the highly visible facades. This meets the intent of the design standards while providing additional architectural diversity and higher quality materials along public-facing facades.

**5.** Section 11-5-15(A)(5), W.M.C. provides the following condition of approval: "The plan is compatible and harmonious with existing public and private development in the surrounding area.".

The proposed ODP meets this standard because it is in conformance with the approved PDP, which established a framework that is compatible and harmonious with the existing public and private development in the surrounding area.

The proposed ODP depicts a neighborhood plan that considers existing public and private development in the surrounding area through the following design solutions:

- A compact neighborhood that improves upon the walkability of the overall area, including
  connecting existing and future residents to the adjacent public land dedication, the publicly
  accessible private park as well as to the regional sidewalk network.
- A neighborhood plan and building designs that comply with the view corridor in Planning Area B(2), as shown in the included before/after visual renderings.
- A neighborhood plan that complies with the perimeter building and parking setbacks established in the Westminster Municipal Code, the PDP and the Residential Design Standards.
- A neighborhood plan that considers and embraces the public land dedication to the east, by
  providing pedestrian connection for existing and future residents and homes that 'front' on the
  future park. Additionally, the inclusion of an approximately 1.5 acre publicly accessible park
  central to the neighborhood that also includes pedestrian connections for existing and future
  residents.
- A neighborhood plan that meets or exceeds perimeter setback requirements, including a 57-foot setback to the shared property line to the west.
- Fence and landscape improvements between the proposed neighborhood and adjacent uses (single family to the west, multi-family to the northeast).
- Multiple building types are utilized to reduce the extent of earthwork operations, retaining walls and stairs across the site and accommodate the existing natural terrain and steep topography. The proposed neighborhood utilizes tuckunder homes with two-story fronts and three-story alley-loaded rears to absorb grade along the side of the home using exposed foundation walls. By absorbing grade along the side of the home, retaining walls and stairs at the fronts of the homes and along the perimeter of the site are drastically reduced.
- Home types (single family detached and paired homes) that provide a transition between the existing single family to the west and multi-family to the northeast.

**6.** Section 11-5-15(A)(6), W.M.C. provides the following condition of approval: "The plan provides for the protection of the development from potentially adverse surrounding influences and for the protection of the surrounding areas from potentially adverse influence from within the development."

The proposed ODP meets this standard because it is in conformance with the approved PDP, the Design Standards for Single-Family Attached and the Design Standards for Single-Family Detached, except as noted and justified in 11-4-15(A)(4) below. The standards established for single family uses provide criteria for new developments and are intended to establish quality appearance, compatibility of character and variety of design. They refer to policies to promote an inclusive, demographically diverse citizenry in unique settings with easy access to amenities, shopping, employment and diverse integrated housing options. They include standards for land use compatibility, proximity to other land uses and buffering and offer a variety of mitigation techniques when different uses abut each other, including setbacks and landscaping.

Compliance with specific design standards that ensure the development is protected from potentially adverse surrounding influences and that the surrounding area is protected from potentially adverse influences from within the development include:

- Conformance with the Comprehensive Plan the proposed PDP is consistent with the 2013 Comprehensive Plan and 2040 Comprehensive Plan land use designations, both of which allow SFD and SFA homes up to 5 du/ac.
- Perimeter Setbacks the proposed ODP complies with all perimeter building and parking setbacks established in the Westminster Municipal Code, the PDP and the Residential Design Standards.
- View Preservation the proposed ODP is consistent with the view preservation design standards, which state that view corridors identified in the Comprehensive Plan shall be preserved and that the main intent is to preserve the views that can be seen from public spaces. The neighborhood plan and building designs comply with the view corridor in Planning Area B(2), as shown in the included before/after visual renderings.
- Drainage—significant improvements to the drainage patterns and control will be made with the proposed neighborhood. In the existing condition, stormwater and runoff from the site and Bradburn Drive sheet flow off to Shaw Heights to the west and Lowell Terrace to the north before outfalling into the existing West 84<sup>th</sup> Avenue curb and gutter. Additionally, in the existing condition, stormwater runoff from the land south of Bradburn Drive, West 82<sup>nd</sup> Avenue, LaPlace Court and the Gregory Hills Pump Station detention pond overtops the LaPlace Court and Bradburn Drive intersection toward existing lots in the Shaw Heights neighborhood. The proposed ODP utilizes underground infrastructure, inlets, curb and gutter, swales and a detention pond to route, treat and attenuate stormwater runoff from the property, Bradburn Drive, LaPlace Court and West 82<sup>nd</sup> Avenue, reducing the amount of undetained runoff to the surrounding neighborhoods. The proposed detention pond outfalls into the existing underground infrastructure at Circle Drive and West 84<sup>th</sup> Avenue, reducing the amount of runoff seen by the curb and gutter along the south side of West 84<sup>th</sup> Avenue in the existing condition.
- Circulation the proposed ODP is consistent with the circulation design standards, which describe a hierarchical network of streets that provides access to residential development but minimizes higher traffic volumes from residential development. In the proposed plan, vehicular access is limited to Bradburn Drive (a minor collector street), which keeps the proposed

neighborhood's traffic on minor collector and collector streets while minimizing cut-through traffic. The proposed street sections and trail network also comply with the PDP and enhance the pedestrian and bicycle circulation system to achieve ease of mobility. Additional road and sidewalk improvements are proposed along West 82<sup>nd</sup> Avenue, Bradburn Drive and a portion of LaPlace Court along with sidewalk improvements along the south side of West 84<sup>th</sup> Avenue. Offsite, LaPlace Court is disconnected from Bradburn Drive to address existing challenges with traffic movements and to prevent additional traffic from the proposed neighborhood being absorbed along LaPlace Court, which is a local street.

• Building Height – the proposed ODP is consistent with the design standards related to maximum building height. The design standards describe a maximum building height of three stories while the approved PDP describes a maximum building height of 40-feet. The proposed ODP includes two-story paired homes and tuckunder single family homes (two-story front elevations and three-story elevations on the alley side to best accommodate existing grade); the ODP notes a maximum height of 32-feet, 2-inches.

7. Section 11-5-15(A)(7), W.M.C. provides the following condition of approval: "The plan has no significant adverse impacts on future land uses and future development of the immediate area.

The proposed ODP meets this standard because, in compliance with the PDP, it identifies and includes substantial infrastructure improvements both within and surrounding the proposed neighborhood. These improvements will benefit future land uses, potential future development of the immediate area and the existing neighboring community. The proposed ODP does not have significant adverse impacts on existing or future land uses nor upon the future development of the immediate area.

These substantial infrastructure improvements provided by Uplands include:

- Water the proposed water improvements strengthen and enhance the existing water network. These improvements complete the water network for the area and bring it up to the latest standards and specifications. Sufficient water infrastructure and fire hydrants are provided throughout the proposed neighborhood to service and meet the required fire flow demands of the site. Two points of water connection are provided for the neighborhood to facilitate water circulation one along West 84<sup>th</sup> Avenue and one along Bradburn Drive.
- Stormwater Management / Drainage the proposed drainage improvements include underground infrastructure, inlets, curb and gutter, swales and a detention pond to route, treat and attenuate stormwater runoff from both the proposed neighborhood and adjacent land, including south of Bradburn Drive, West 82<sup>nd</sup> Avenue, LaPlace Court and the outfall from the Gregory Hills Pump Station detention pond. The proposed detention pond outfalls into the existing underground infrastructure at Circle Drive and West 84<sup>th</sup> Avenue, reducing the amount of runoff seen by the curb and gutter along the south side of West 84<sup>th</sup> Avenue in the existing condition. The proposed infrastructure is designed such that downstream infrastructure is not negatively impacted.
- Sanitary Sewer the proposed sanitary improvements strengthen and enhance the existing sanitary sewer network. These improvements complete the sanitary sewer network for the area and bring it up to the latest standards and specifications. Sufficient sanitary sewer infrastructure is provided throughout the proposed neighborhood to meet the proposed demands of the site. The sanitary sewer systems outfalls into existing infrastructure in West 84<sup>th</sup> Avenue.
- Roadways two vehicular access points are proposed for the neighborhood. One access point (to the north, along West 84<sup>th</sup> Avenue) is a dedicated emergency vehicle access that does not allow neighborhood traffic movements. The second access point is a local street connection Bradburn Drive, which runs north/south through the proposed neighborhood, terminating in a cul-de-sac. The proposed emergency vehicle access connects to the proposed cul-de-sac, providing the required two points of emergency access while eliminating the potential for cut-through traffic. The proposed local street (Osceola Street) is sufficient to meet the generated traffic demands of the proposed neighborhood. Off-site, LaPlace Court is disconnected from Bradburn Drive, per guidance from City staff, due to the existing intersection design not meeting current intersection safety specifications.

Additionally, the proposed PDP meets this standard because it is in conformance with the Comprehensive Plan and associated Design Standards, except as noted and justified in 11-4-15(A)(4) below.

**8.** Section 11-5-15(A)(8), W.M.C. provides the following condition of approval: "The plan provides for the safe, convenient, and harmonious grouping of structures, uses, and facilities and for the appropriate relation of space to intended use and structural features."

The proposed ODP meets this standard because it is in conformance with the approved PDP, the Design Standards for Single-Family Attached and the Design Standards for Single-Family Detached, except as noted and justified in 11-4-15(A)(4) above. As explained below, the plan provides for the safe, convenient, and harmonious grouping of structures, uses, and facilities and for the appropriate relation of space to intended use and structural features.

The proposed neighborhood plan was designed to work from the outside in. As stated above, the neighborhood plan complies with the approved PDP and locates public land dedication at the northwest corner of Lowell Boulevard and Bradburn Drive. Detention is located at the northwest corner of the site (the lowest point of the site) to effectively capture on-site run-off, allow the natural drainage to function for this neighborhood and improve the drainage conditions for the existing homes to the west. Perimeter building and parking setbacks were established in the PDP and Residential Design Standards and are met with this proposed design. The street network was designed to provide access to the residential uses without creating cut-through traffic between W 84<sup>th</sup> Avenue and Bradburn Drive. This creates a street network that loops internally and connects to Bradburn Drive. The proposed homes were laid out to celebrate publicly accessible and/or visible spaces – homes front streets (internal and perimeter) and parks/open spaces to keep eyes on and engage these public spaces while promoting community interaction. The proposed structures are placed on the lots to balance the incorporation of private outdoor spaces with reduced water use and home prices. The proposed lot configurations ensure each homeowner has a variety of private outdoor spaces that are usable without a focus on heavy turf usage.

**9.** Section 11-5-15(A)(9), W.M.C. provides the following condition of approval: "Building height, bulk, setbacks, lot size, and lot coverages are in accordance with sound design principles and practice.

The proposed Official Development Plan meets this standard because the building height, bulk, setbacks, lot size, and lot coverages are in accordance with sound design principles and practice, and meet the Westminster Municipal Code (WMC), Uplands PDP, the Design Standards for Single-Family Attached and the Design Standards for Single-Family Detached, except as noted and justified in 11-4-15(A)(4) above.

- Building height the maximum proposed building heights comply with the approved PDP a 40-foot maximum building height is permitted in the PDP and a 32-foot, 2-inch maximum building height (as measured per IRC) is proposed.
- Bulk, setbacks and lot size these are met except as specifically noted as exceptions. These exceptions are justified as follows:
  - Minimize impact to adjacent neighborhoods all perimeter building and parking setbacks are met for the neighborhood. While on-lot setbacks are reduced, a thoughtful transition to existing neighborhoods is provided through perimeter setbacks that are codecompliant.
  - o These exceptions are supported by the following documents and policies:
    - 2013 Comprehensive Plan the proposed setbacks increase housing diversity, provide a density transition from existing homes and cluster housing while providing public land dedication and preserving view corridors. These reduced setbacks minimize the amount of land required to build the proposed homes and allow for larger publicly accessible private park spaces (8% provided, 4% required, elective points are only given up to 6%).
    - WMC this exception aligns with the WMC by providing for 'diversification and flexibility in housing types, housing prices, and overall design' (11-4-7(B)) through the use of more compact, alley-loaded homes on smaller lots. The reduced setbacks 'encourage higher quality development' (11-4-7(B)) by activating the adjacent streets through alley-loaded pedestrian-friendly homes that engage the streets and adjacent public spaces and promote community interaction.
    - Other the reduced setbacks also align with city-wide goals and policies related to water and housing. The reduced lot sizes reduce the potential irrigated area of each lot, promoting responsible water use and lowering the community's overall water footprint. Additionally, the 2017 Housing Needs Assessment identified a drop in the ability for residents to become homeowners these more compact homes on smaller lots provide new 'missing middle' housing options for Westminster residents at a lower relative cost than new SFD home on larger lots that make up much of the City's for-sale housing inventory. The needs assessment includes a recommendation to 'increase the diversity of housing available for purchase'.

• Lot coverage – the only specific lot coverage requirement is that publicly accessible private parks and open space must cover at least 4% of the site. This requirement is exceeded –the proposed ODP provides for publicly accessible private parks and open space on 8% of the site.

**10.** Section 11-5-15(A)(10), W.M.C. provides the following condition of approval: "The architectural design of all structures is internally and externally compatible, in terms of shape, color, texture, forms, and materials."

The proposed Official Development Plan meets this standard because the standards are met, except as noted and justified in 11-4-15(A)(4) above.

- Anti-Monotony Criteria all SFD and SFA models meet two of four criteria for anti-monotony, which include different and purposeful roof forms / lines / profiles and different entry treatments. Also, all models include a diverse mix of architectural styles that help meet the overall design intent at Uplands, which include farmhouse, craftsman and transitional styles. Uplands will provide an exhibit pre-planning the home types at time of first building permit submittal to ensure the anti-monotony criteria are met. Finally, four distinct SFD models are provided to help provide a unique visual variety and a diverse streetscape.
- Exterior Design Elements exterior design and details are incorporated in the overall building form through the use of projections and recesses for all three-story SFD products. A horizontal offset of 4 foot or greater on at least 50% of models are provided on all SFD models. Also, all SFD roof slopes are at a 5:12 minimum pitch with 18-inch minimum overhanging eaves. Roof breaks occur on all models, which exceed the City's minimum requirements. Finally, all homes are designed with outdoor living areas that meet the SFD and SFA requirements, which include front porches with 80 square feet minimum usable, functional area with 6' foot minimum depth. The SFD models exceed the City's outdoor living areas requirement by providing a combination of patio/decks that total 400 square feet minimum.
- Garages all SFD and SFA models reduce the garage door's dominance on the streetscape by providing alley-loaded garages. Also, all garage doors are at least 7 feet tall and 16 feet wide with glazing in the door panels.
- Exterior Materials and Colors all SFD and SFA models include asphalt composition architectural grade roofing and a variety of high-quality wall materials including stone, siding and decorative window trim that reflect the architectural style of the model. All homes have a minimum 30% masonry on the front elevation.

**11.** Section 11-5-15(A)(11), W.M.C. provides the following condition of approval: "Fences, walls, and vegetative screening are provided where needed and as appropriate to screen undesirable views, lighting, noise, or other environmental effects attributable to the development."

The proposed Official Development Plan meets this standard because fences, walls, and vegetative screening are provided where needed and as appropriate to screen undesirable views, lighting, noise, or other environmental effects attributable to the development.

- Fences an existing 6-foot screen fence is located along the west property line, providing screening between the existing single-family and proposed paired homes. A 6-foot perimeter fence with masonry columns is proposed along the northeast property line, providing screening between the existing multi-family homes and proposed single-family detached and paired homes. Additionally, 6' privacy fences are included on each individual lot, as noted in the ODP.
- Walls no screen walls are provided. The only retaining walls provided are internal to the proposed neighborhood and are utilized to create accessible and usable amenity spaces.
- Vegetative screening vegetative screening is provided along the west and northeast property lines to provide additional screening and transition to adjacent uses. The minimum 57' building setback to the west property line includes a consistent landscape buffer between the existing and proposed homes, which consists of a variety of canopy, ornamental and evergreen trees.

The north, south and east property lines are designed to not require fences, walls or vegetative screening. These edges front public streets and public land dedication – the proposed design activates these spaces through alley-loaded pedestrian-friendly homes that engage the streets and adjacent public spaces and promote community interaction.

**12.** Section 11-5-15(A)(12), W.M.C. provides the following condition of approval: "Landscaping is in conformance with City Code requirements and City policies and is adequate and appropriate.

The proposed Official Development Plan meets this standard because the standards are met, except as noted and justified in 11-4-15(A)(4) above.

The overall landscape plan is designed to screen and/or create a transition to adjacent uses (to the northeast and west), to engage and activate public spaces (to the north, south and east) and balance the creation of community gathering and play areas with thoughtful water use.

The proposed landscape plan complies with the landscape character as described in the PDP by utilizing xeric plant material and limiting turf to only those areas designated as active play areas. All tree lawns consist of low water use shrub material and native seed instead of high-water use turf. The landscape design is focused on creating pollinator corridors throughout the site by way of species section and linked green spaces.

As noted in the ODP, the following landscape requirements are met or exceeded:

- Tree/shrub landscape requirements are met or exceeded across the whole of the neighborhood
- High water turf areas cover approximately 7% of the neighborhood (compared to the 20% allowed)
- Open play area requirement is exceeded (1% of total site area is required; 3.3% is provided).
- Playground area requirement is exceeded (0.5% of total site area is required; 1.0% is provided).
- Required landscape area is exceeded (40% of total site area is required; 43% is provided).
- Publicly accessible public park area is exceeded (4% of total site area is required; 8% is provided).

**13.** Section 11-5-15(A)(13), W.M.C. provides the following condition of approval: "Existing and proposed streets are suitable and adequate to carry the traffic within the development and its surrounding vicinity."

The proposed ODP meets this standard because, consistent with the approved PDP and Master Traffic Impact Study (TIS), the development is designed so that existing and proposed streets are suitable and adequate to carry the traffic within the development and its surrounding vicinity These design features include the following:

#### • PDP – Street Sections

- OPerimeter streets the proposed ODP includes street sections for Bradburn Drive and West 84<sup>th</sup> Avenue that are generally consistent with the PDP. The existing ROW for Bradburn Drive is 10 feet greater than a standard minor collector (as depicted in the PDP); this additional space allows for a wider tree lawn on both sides of the street. Although improvements to West 84<sup>th</sup> Avenue between Circle Drive and Lowell Boulevard are not explicitly noted in the PDP, the improvements provided with this neighborhood are in general compliance with the intent of West 84<sup>th</sup> Avenue as it exists today. The improvements include enhancements to both the existing sidewalk and tree lawn along the south side of West 84<sup>th</sup> Avenue. No further improvements are anticipated for West 84<sup>th</sup> Avenue, west of Lowell Boulevard.
- o Local streets the proposed ODP includes a local street section that is consistent with the local street section provided in the PDP.
- O Alleys the proposed ODP includes alley sections that are generally consistent with the alley sections provided in the PDP (both plans include sections with 20 foot or 26 foot pavement sections and the inclusion of 30 foot access and utility easements). The proposed minimum building to building dimension proposed in the ODP exceeds the dimension noted in the PDP in order to comply requirements provided the Westminster Fire Department to ensure aerial apparatus access to the proposed homes.

## • PDP – Phasing Plan

O To comply with the PDP Phasing Plan, two vehicular access points are proposed for the neighborhood. One access point (to the north, along West 84<sup>th</sup> Avenue) is a dedicated emergency vehicle access that does not allow neighborhood traffic movements. The second access point is a local street connection Bradburn Drive, which runs north/south through the proposed neighborhood, terminating in a cul-de-sac. The proposed emergency vehicle access connects to the proposed cul-de-sac, providing the required two points of emergency access while eliminating the potential for cut-through traffic. The proposed local street (Osceola Street) is sufficient to meet the generated traffic demands of the proposed neighborhood. Off-site, LaPlace Court is disconnected from Bradburn Drive, per guidance from City staff, due to the existing intersection design not meeting current intersection safety specifications.

## • Master Traffic Impact Study

O The traffic conformance letter submitted with the proposed ODP projects this neighborhood is in compliance with the approved Master Traffic Impact Study, such that

all PA-B(1) generated trips will be at or below the limits specified within the Master Traffic Impact Study.

**14.** Section 11-5-15(A)(14), W.M.C. provides the following condition of approval: "Streets, parking areas, driveways, access points, and turning movements are designed in a manner that promotes safe, convenient, and free traffic flow on streets without interruptions, and in a manner that creates minimum hazards for vehicles and pedestrian traffic."

The proposed Official Development Plan meets this standard because, consistent with the approved PDP, streets, parking areas, driveways, access points, and turning movements are designed in a manner that promotes safe, convenient, and free traffic flow on streets without interruptions, and in a manner that creates minimum hazards for vehicles and pedestrian traffic. These design features include the following:

- Streets as described in 11-5-15(A)(13) above, the proposed street sections are generally consistent with the street sections proposed in the approved PDP. The proposed streets include on-street parking, which adds natural friction to the street to slow traffic and encourage more pedestrian movements.
- Driveways all proposed single-family attached and single-family detached driveways are
  accessed off the alley; no direct access is provided from the local or perimeter street networks.
  This improves safety and minimizes potential conflicts between vehicles, bicycles and pedestrians
  by focusing private vehicle access points at the rear of the home and focusing bicycles and
  pedestrians at the front of the homes within the right-of-way.
- Access points the proposed access point is consistent with the access locations identified in the PDP. The PDP includes two access points off Bradburn into Planning Area B(1). The western access point (proposed Osceola Street) is located in generally the same location as found in the PDP and accommodates an aligned access point to the south for future development in Planning Area B(2). The eastern access point is part of Outlot A, identified as Public Land Dedication. This access point, if used, will be designed as part of the Public Land Dedication efforts, led by the City. The proposed ODP includes an access easement and fire lane connecting the Osceola Street cul-de-sac to West 84<sup>th</sup> Avenue. This provides the second point of access required by the Westminster Fire Department while discouraging cut-through traffic between W 84<sup>th</sup> Avenue and Bradburn, as discussed with our neighbors during the community outreach process.
- Turning movements all proposed turning movements in and out of the proposed neighborhood comply with the approved Master Traffic Impact Study.
- LaPlace Court / 82<sup>nd</sup> Avenue Off-site Improvements The off-site improvements proposed with this neighborhood include revisions to the LaPlace Court / Bradburn Drive / West 82<sup>nd</sup> Avenue intersection. With development of this neighborhood, LaPlace Court is disconnected from Bradburn Drive, per guidance from City staff, due to the existing intersection design not meeting current intersection safety specifications. The proposed off-site improvements have been designed using the latest City of Westminster Roadway Criteria, Standards, and Specifications.

**15.** Section 11-5-15(A)(15), W.M.C. provides the following condition of approval: "Pedestrian movement is designed in a manner that forms a logical, safe, and convenient system between all structures and off-site destinations likely to attract substantial pedestrian traffic."

The proposed ODP meets this standard because, consistent with the approved PDP, it includes significant pedestrian improvements that are designed to create a logical, safe and convenient system between proposed structures and off-site destinations which are likely to attract substantial pedestrian traffic.

The existing conditions around Planning Area B(1) include very limited sidewalks that do not create a logical, safe and convenient system. The 2017 Westminster Mobility Action Plan identified gaps in the sidewalk network along Lowell Boulevard and Bradburn Drive. Accordingly, the proposed ODP includes the following pedestrian improvements:

- Replacing the existing attached walk on West 84<sup>th</sup> Avenue along the B(1) frontage with a new 5foot attached walk and tree lawn
- Adding 8-foot walks and 11-foot tree lawns on the north and south sides of Bradburn Drive
- Providing north/sidewalk connections between West 84<sup>th</sup> Avenue and Bradburn Drive through 5foot walks and 6-foot tree lawns on the east and west sides of Osceola Street. These
  improvements transition to a mix of concrete and crusher fine walks that connect the cul-de-sac to
  West 84<sup>th</sup> Avenue within the fire access easement
- Adding internal sidewalk connections:
  - o A north/south walk along the homes fronting the west property line and creating a loop between Bradburn and the north end of Osceola Street
  - o An east/west walk connecting the western homes to the publicly accessible private park, including enhanced pavers and pedestrian bump-outs across Osceola Street
  - o A looped network within the publicly accessible private park
  - Two east/west walks connecting Osceola Street to the public land dedication (one along the northeast property line and one just north of Bradburn Drive)
  - Minor internal connections
- Although not part of this ODP, additional future walk improvements are proposed along Lowell Boulevard, which are currently under review as part of the overall Uplands infrastructure package, completing the pedestrian circulation within/around this proposed neighborhood.

The proposed pedestrian circulation network provides missing or improved perimeter improvements (along West 84<sup>th</sup> Avenue, Bradburn Drive and Lowell Boulevard) and internal improvements connecting existing and future residents to the public land dedication, the publicly accessible private park as well as to the regional sidewalk network. It further provides an internal looped network within the neighborhood for additional connections.

**16.** Section 11-5-15(A)(16), W.M.C. provides the following condition of approval: "Existing and proposed utility systems and storm drainage facilities are adequate to serve the development and are in conformance with the Preliminary Development Plans and utility master plans."

The proposed Official Development Plan meets this standard because it is consistent with the approved PDP, Uplands Master Utility Study and Uplands Phase I Drainage Report.


- PDP Phasing Plan, Master Utility Study and Phase I Drainage Report
  - O Water the proposed water improvements strengthen and enhance the existing water network. These improvements complete the water network for the area and bring it up to the latest standards and specifications. Sufficient water infrastructure and fire hydrants are provided throughout the proposed neighborhood to service and meet the required fire flow demands of the site and comply with the Master Utility Study. Two points of water connection are provided for the neighborhood to facilitate water circulation one along West 84<sup>th</sup> Avenue and one along Bradburn Drive.
  - Sanitary Sewer the proposed sanitary improvements strengthen and enhance the existing sanitary sewer network. These improvements complete the sanitary sewer network for the area and bring it up to the latest standards and specifications. Sufficient sanitary sewer infrastructure is provided throughout the proposed neighborhood to meet the proposed demands of the site and comply with the Master Utility Study. The sanitary sewer systems outfalls into existing infrastructure in West 84<sup>th</sup> Avenue.
  - Stormwater Management / Drainage the proposed drainage improvements include underground infrastructure, inlets, curb and gutter, swales and a detention pond to route, treat and attenuate stormwater runoff from both the proposed neighborhood and adjacent land, including south of Bradburn Drive, West 82<sup>nd</sup> Avenue, LaPlace Court and the outfall from the Gregory Hills Pump Station detention pond, per the Uplands Phase I Drainage Report. The proposed detention pond outfalls into the existing underground infrastructure at Circle Drive and West 84<sup>th</sup> Avenue, reducing the amount of runoff seen by the curb and gutter along the south side of West 84<sup>th</sup> Avenue in the existing condition. The proposed infrastructure is designed such that downstream infrastructure is both improved and not negatively impacted.

**17.** Section 11-5-15(A)(17), W.M.C. provides the following condition of approval: "The applicant is not in default or does not have any outstanding obligations to the City."

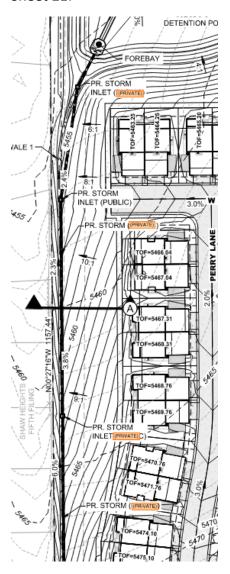
The proposed Official Development Plan meets this standard because the applicant is neither in default nor has any outstanding obligations to the City.

# Outstanding Technical Corrections for Uplands Filing 2, Block 1 ODP

### Sheet 1:



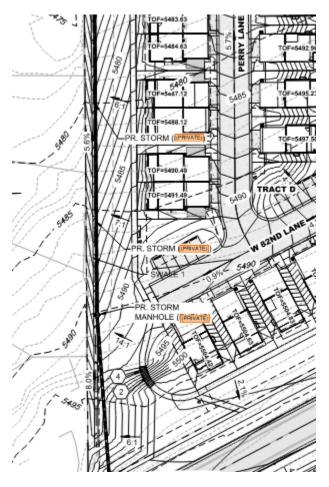
### Sheet 21:



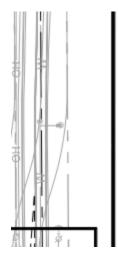
### Sheet 22:



Sheet 24:



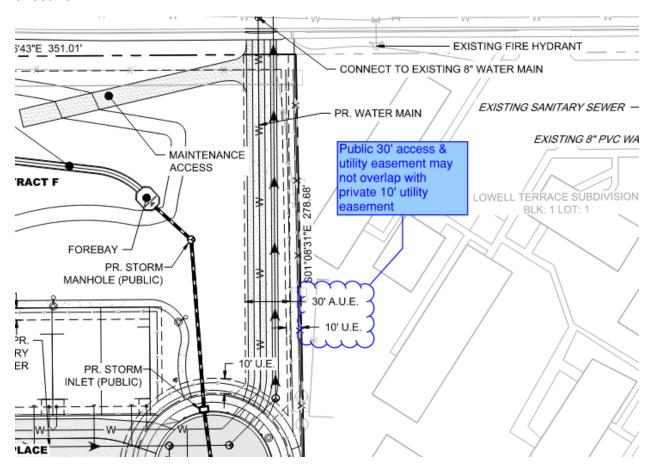
Sheet 25:



Revised multiple meter setting standard detail is attached in TRAKIT.



Sheet 26:

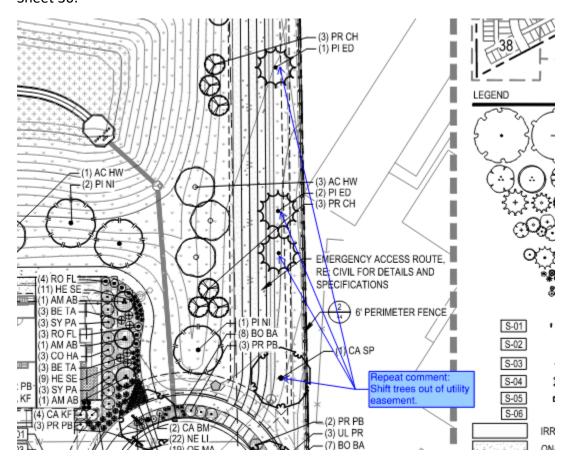


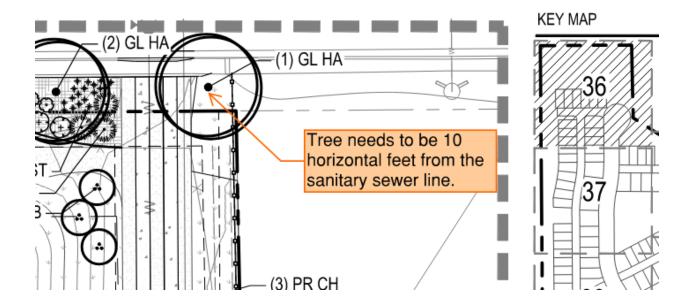
### Sheet 32:

	PLANT SCHEDULE							
Select a different species. City Forester added Gedilisa to prohibited tree list due to Thronectria	DECIDUOUS TREES CA SP CE OC SP HA GL SH GY DI QU MA QU MU UL PR	BOTANICAL NAME CATALPA SPECIOSA CELTIS OCCIDENTALIS GLEDITSIA TRIACANTHOS INERMIS 'HARVE' TM GLEDITSIA TRIACANTHOS INERMIS 'SHADEMASTER' TM GYMNOCLADUS DIOICA 'ESPRESSO' QUERCUS MACROCARPA QUERCUS MUEHLENBERGII ULMUS AMERICANA 'PRINCETON'	COMMON NAME NORTHERN CATALPA COMMON HACKBERRY NORTHERN ACCLAIM THORNLESS HONEY LOGUST SHADEMASTER LOGUST KENTUCKY COFFEETREE BURR OAK CHINKAPIN OAK AMERICAN ELM	ROOT B & B B & B	SIZE 2" CAL. 2" CAL. 3" CAL. 2" CAL 2" CAL 2" CAL 2" CAL. 3" CAL.	WATER USE LOW LOW LOW LOW LOW LOW LOW MOD		

WATER USE LOW LOW LOW LOW LOW LOW LOW MOD	QTY 18 16 18 20 20 16 11 21 TOTAL	*NOTE: 20% MIN SHADE TREES ARE INCREASED TO 3" CAL AND 20% MIN OF EVERGREEN TREES ARE INCREASED TO 8" HEIGHT.  Include a column that shows the mature height and spread of each plant listed.
WATER USE LOW VERY LOW MOD VERY LOW	QTY 42 35 27 27	

### Sheet 36:





# Attachment 5 Public Comments Received as of July 17, 2023

From: Christian Cuyler <christian.cuyler@goluminate.com>

Sent: Wednesday, March 22, 2023 4:43 PM

To: Kasza, Jacob

**Cc:** Christian Cuyler; Christian Cuyler

**Subject:** [EXTERNAL] Uplands Parcel B-1 official development question prior to

meeting (from homeowner with property connected to Uplands B-1 parcel)

Follow Up Flag: Flag for follow up

Flag Status: Completed

CAUTION: This email originated from outside of the organization. Do not click links or open attachments unless you recognize the sender and know the content is safe.

Jacob,

I received the Notice of Development Application and it is stated I can contact you before meeting with questions and thoughts; and I have many.

I am a homeowner with land that backs up to the Uplands B-1 parcel in the Shaw Heights filing 5 (8320 Auburn Lane, Westminster, CO 80031). Is the information available to the desired plan regarding the western boarder of Parcel B-1 (running north south) that is boarder by homes? I am very interested in knowing what will be developed on the other side of my fence. Is there any type of set back from the current owners in Shaw Heights like me? Or any type of new road to be created that runs this boarder that would provide me drive able access to the back of my property?

What was provided does not show a proposed location of what is to be built. Where are the single-family homes going and where are the attached homes going within the B-1 parcel? If this is an official development plan, where are the details of this plan?

I am also concerned about drainage in the area with the land having an incline as you proceed east from my lot. This would cause water from the development to flow towards my home but there appears to be no drainage currently due to the land being farmed.

I also want to know about the timeline for this development.

I am writing from my work email address; I have included a personal email address in the cc.

Thank you,

## **Christian Cuyler**

Loan Officer / Processor | NMLS#1127624

720-783-7174

720-881-5979

christian.cuyler@goluminate.com

② 8310 South Valley Highway 3rd Floor, Office 3174, Englewood, CO 80112

CONFIDENTIALITY AND SECURITY NOTICE 150953-2: THE CONTENTS OF THIS E-MAIL MESSAGE AND ANY ATTACHMENTS ARE CONFIDENTIAL AND ARE SOLELY FOR ADDRESSEE. THE INFORMATION MAY ALSO BE LEGALLY PRIVILEGED. THIS TRANSMISSION IS SENT IN TRUST, FOR THE SOLE PURPOSE OF DELIVERY TO THE INTENDED RECIPIENT. IF YOU HAVE RECEIVED THIS TRANSMISSION IN ERROR, ANY USE, REPRODUCTION OR DISSEMINATION OF THIS TRANSMISSION IS STRICTLY PROHIBITED. IF YOU ARE NOT THE INTENDED RECIPIENT, PLEASE IMMEDIATELY NOTIFY THE SENDER AND DELETE THIS MESSAGE



Apply Now

**ATTENTION BORROWERS:** PRIOR TO WIRING MONEY PLEASE CALL YOUR TITLE COMPANY/ATTORNEYS OFFICE DIRECTLY TO CONFIRM INSTRUCTIONS

From: Laura Nokes Lang <Inl@q.com>
Sent: Friday, April 28, 2023 1:56 PM

To: Kasza, Jacob

**Subject:** [EXTERNAL] Uplands development/LaPlace Court

Follow Up Flag: Follow up Flag Status: Completed

CAUTION: This email originated from outside of the organization. Do not click links or open attachments unless you recognize the sender and know the content is safe.

Dear Jacob,

I observed the webinar, virtual meeting on April 5<sup>th</sup>, 2023. I thought it was very informative. Two questions came up for me after the meeting was over, and I haven't had time, until now, to ask my questions. Perhaps you could answer them for me.

At the north end of LaPlace Court, where it intersects W. 82<sup>nd</sup> Avenue, a cul-de-sac is going to be built a little to the east on W. 82<sup>nd</sup>. I am fine with that, but I have two concerns:

- 1) I know the drainage from rain and snow melt collects at that intersection and causes a large pool of running water and ice. Is there some plan with what to do with all that water so it doesn't just collect in the cul-de-sac?
- 2) Is there any provision for pedestrian traffic to cross Bradburn Drive at the foot of the hill? We have a lot of walkers and bike riders going through here all the time, and they would be annoyed by having no good place to cross Bradburn.

Thanks for answering. I'm sorry I didn't have these questions ready for the virtual meeting.

Laura Nokes Lang



From: Zach Weir < logan0282@hotmail.com>
Sent: Friday, February 10, 2023 12:57 PM

To: Caldwell, Patrick

Cc: Kasza, Jacob; Klein, Heath

Subject: Re: [EXTERNAL] Uplands Development

Follow Up Flag: Follow up Flag Status: Completed

Thank you Patrick, Yes Heath should have my number on file. We have been dealing with this speeding issue on our streets for many years.

I actually wanted to follow up about a request for speed bumps or dips in the street. It seems there are no actual rules on the books Prohibiting speed bumps in westminster that we can find.

Could you please send over any documentation on your end Prohibiting speed bumps? Building a neighborhood of caring and communication, The residents of shaw heights are ready to move forward with a city council meeting on this issue asap.

Best Regards Zach Weir 3858 shaw blvd 720-352-3872

Sent from my T-Mobile 4G LTE Device Get Outlook for Android

From: Caldwell, Patrick < PCaldwel@CityofWestminster.us>

**Sent:** Thursday, January 26, 2023 12:16:24 PM **To:** Zach Weir < Logan0282@hotmail.com >

**Cc:** Kasza, Jacob < jpkasza@CityofWestminster.us >; Klein, Heath < hklein@CityofWestminster.us >

Subject: RE: [EXTERNAL] Uplands Development

Hi Zach,

Jacob Kasza, Senior Planner, is now the lead staff Planner for the Uplands projects and he will update you. He is copied on this email.

Heath Klein, Transportation Engineer, can provide information on any changes proposed for Shaw Boulevard. Heath is copied on this email.

Can you send your phone number so that Jacob and Heath can contact you.

### Patrick Caldwell, AICP

### **Senior Planner**

City of Westminster | Community Development Department Planning Division

<u>pcaldwel@cityofwestminster.us</u> | 303.658.2090 4800 West 92nd Avenue, Westminster, CO 80031

City Hall Hours: Monday-Friday, 8 a.m.-5 p.m.



From: Zach Weir < Logan0282@hotmail.com > Sent: Wednesday, January 25, 2023 6:39 PM

To: Caldwell, Patrick < PCaldwel@CityofWestminster.us>

**Subject:** [EXTERNAL] Uplands Development

CAUTION: This email originated from outside of the organization. Do not click links or open attachments unless you recognize the sender and know the content is safe.

Hi Patrick,

Just curious what's the status of this development. I live on Shaw blvd down the street from the main parcel and speeding on my street is our of control. We are looking forward to the new development and road changes to help slow speeders. Any info would be Great .

Thank you Zach Weir

Sent from my T-Mobile 4G LTE Device Get <u>Outlook for Android</u>