

WESTMINSTER HILLS OPEN SPACE

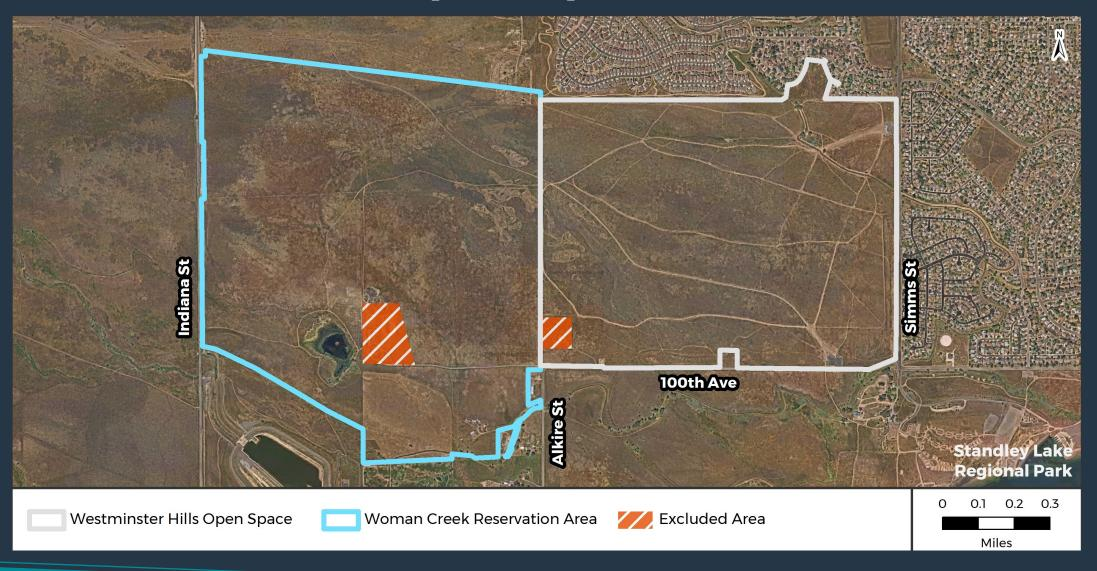
Purpose: Creating a Sustainable Management Plan



March 6, 2024



Westminster Hills Open Space (WHOS) Plan Area



Parks

- ".....land improved with recreational facilities or community buildings...designed and maintained for active recreational uses." City Code
- Open spaces will generally be open for passive public use and enjoyment,City Code





What is Open Space?

• preservation and protection of the quality of the natural environment that has given Westminster much of its character......City Code



Planning Timeline

MARCH 2023

·On-Line Survey

Conducted

Available
On-Site Visitor Surveys

APRIL 2023

- · Continued Ecological Assessment
- Continued Visitor Use
 Monitoring

JUNE 2023

- On-Site and Online Surveys Completed
- ContinuedEcologicalAssessment
- Continued VisitorUse Monitoring

AUG-SEP 2023

- Current Conditions
 Assessment Data Analysis
- Continued Ecological Assessment

Management Plan Kick-Off •Ecological Survey Begins

· Westminster Hills

Open Space Area

- Website Launch
- Visitor Use Monitoring

OCT-NOV 2023

- Current Conditions Report presented to Parks Recreation and Libraries Advisory Board
- Visitor Survey Results Available on Website

DEC 2023

- Current Conditions Assessment Data Analysis
- · Continued Ecological Assessment

JAN 2024

 Westminster Hills Restoration Plan **Open House**

FEB 2024

 Public feedback collected on the ERO **Ecological Assessment** Report2nd Public **Survey Conducted**

JUNE 2024

· Council Study Session presentation of Westminster Hills Open Space Area Management Plan

MAY 2024

- Community Action Team Meeting (May 1)
- Community Action Team Meeting (May 15) (if needed)

APRIL 2024

- · Community Action Team Meeting (Apr 3)
- Community Action Team Meeting (Apr 17)

MARCH 2024

- Team (CAT) **Applications** Available (Mar 4)
- Public meeting (March 6)
- CAT Application closes (8 am Mar 11)
- Community Advisory
 Community Advisory Team CAT Selections appointments Announced notified (Mar 13)
 - First Community Action Team CAT Meeting (Mar 20)

NEXT STEPS...

ERO Conditions Report Key Issues

WHOS popularity is straining the site's environment:


- More parking demand than spaces on busy days
- At risk wildlife
- Erosion
- Invasive Plants
- Undesignated trails
- Dog waste




ERO Conditions Assessment

- Invasive plants and erosion
- Contaminated water









ERO Conditions Assessment

- 175 tons of dog waste/year
- 1,000 lbs per "doggy bag"
- 9 250-gallon waste cans







Conditions Assessment Findings - Trails Over Time





Trail Conditions

 Ever-widening trail corridors cause erosion and impacts wildlife and native vegetation





Conditions Assessment

 391 parking violation notices have been issued in the past year









Conditions Assessment Strategies

Regulations get more protective as you move from east (Off-Leash Dog Park) to On Leash, To west No Dogs



East Side Preliminary Recommendation

Designate and manage the rest of the WHOS East side as a Passive Recreational Opportunity Area where **dogs are welcome**, but must be leashed and all hikers, bicyclists and dog walkers must remain on designated trails.

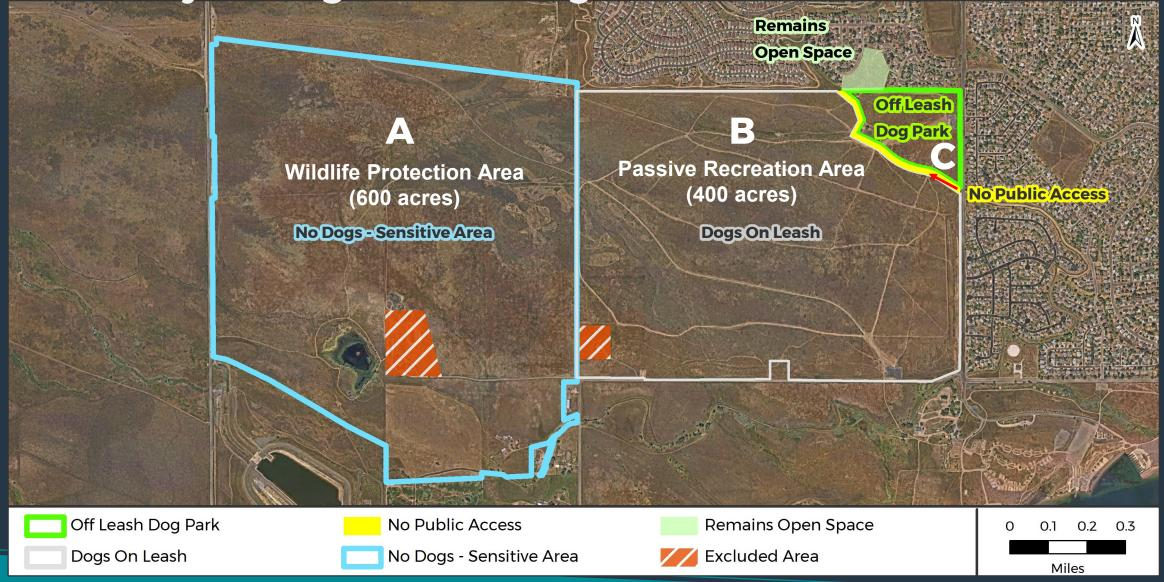


West Side Preliminary Recommendation

- Restrict recreational uses (hikers and bicyclists) to designated trails and prohibit dogs (on or offleash) in West area
- Close and revegetate all undesignated trails
- Incorporate educational and regulatory information at all trailheads
- Continue noxious weed eradication



Conditions Assessment Identified Strategies - Preliminary Management Designations





Community Identified Options

- Keep it the same: No change to size of off-leash area
- Shrink the off-leash area: Off-leash area larger than 33 acres but smaller than 400 acres
- Follow the experts' advice: Conditions Assessment recommendation of 33 aces off-leash area
- Build new dog parks: Eliminate off-leash at WHOS and distribute off-leash dog parks throughout the City



Community Options

HOW

- Consider additional parking
- Consider adding explore fee-based operations
- Convert open space to park land
- Recruit volunteers



REXT STEPS

01

Create a CAT
(application available
March 4 - March 11)

Online
the co

02

03

Online survey on the community suggestions (March 6 - March 20) CAT meets over the next 60-90 days (March – May)

04

Recommendation to City Manager (May/June) Community meeting

recommendations

05

(June)

06

Review with City Council and adjustments to ordinance/land designation as needed (June/July)



QUESTIONS?

Tomás Herrera-Mishler Director of Parks, Recreation and Libraries

email: <u>therrera@westminsterco.gov</u>

phone: 303-658-2177

